# Thames Water

### **Development Consent Order**

Application Reference Number: WWO10001

# Documents for Certification September 2014

We, Lindsay Speed and Sarah Fairbrother hereby certify that this is a true copy of the environmental statement referred to in Article 61 (1) (f) of the Thames Water Utilities Limited (Thames Tideway Tunnel) Order 2014.

Lidsay Speed

Saran Firbnither

September 2014



Thames Water Utilities Limited

# **Application for Development Consent**

Application Reference Number: WWO10001

# **Environmental Statement**


Doc Ref: **6.2.27** 

**Volume 27: Minor Works Sites figures** 

APFP Regulations 2009: Regulation **5(2)(a)** 







## **Environmental Statement**

#### List of contents

Environmenta	I Statement glossary and abbreviations
Volume 1	Introduction to the Environmental Statement
Volume 2	Environmental assessment methodology
Volume 3	Project-wide effects assessment
Volume 4	Acton Storm Tanks site assessment
Volume 5	Hammersmith Pumping Station site assessment
Volume 6	Barn Elms site assessment
Volume 7	Putney Embankment Foreshore site assessment
Volume 8	Dormay Street site assessment
Volume 9	King George's Park site assessment
Volume 10	Carnwath Road Riverside site assessment
Volume 11	Falconbrook Pumping Station site assessment
Volume 12	Cremorne Wharf Depot site assessment
Volume 13	Chelsea Embankment Foreshore site assessment
Volume 14	Kirtling Street site assessment
Volume 15	Heathwall Pumping Station site assessment
Volume 16	Albert Embankment Foreshore site assessment
Volume 17	Victoria Embankment Foreshore site assessment
Volume 18	Blackfriars Bridge Foreshore site assessment
Volume 19	Shad Thames Pumping Station site assessment
Volume 20	Chambers Wharf site assessment
Volume 21	King Edward Memorial Park Foreshore site assessment
Volume 22	Earl Pumping Station site assessment
Volume 23	Deptford Church Street site assessment
Volume 24	Greenwich Pumping Station site assessment
Volume 25	Abbey Mills Pumping Station site assessment
Volume 26	Beckton Sewage Treatment Works site assessment
Volume 27	Minor works sites assessment

This page is intentionally blank

## **Environmental Statement**

## **Volume 27 Minor work sites site assessment**

#### **List of contents**

Section 1	Introduction
Section 2	Site context
Section 3	Proposed development
Section 4	Air quality and odour
Section 5	Ecology – aquatic
Section 6	Ecology – terrestrial
Section 7	Historic environment
Section 8	Land quality
Section 9	Noise and vibration
Section 10	Socio-economics
Section 11	Townscape and visual
Section 12	Transport
Section 13	Water resources – groundwater
Section 14	Water resources – surface water
Section 15	Water resources – flood risk
V/ 1 0 0 1	

#### Volume 27 Minor work sites figures

Section 1	Plans from the Book of Plans	
OCCUOII I	I Idiis iloili liic book oi i Idiis	

Section 2 Environmental impact assessment figures

#### Volume 27 Minor work sites appendices

Appendix A	Introduction
Appendix B	Air quality and odour
Appendix C	Ecology - aquatic
Appendix D	Ecology – terrestrial
Appendix E	Historic environment
Appendix F	Land quality
Appendix G	Noise and vibration

Appendix H

Appendix I

Socio-economics

Townscape and visual

Appendix J Transport

Appendix K Water resources – groundwater

Appendix L Water resources – surface water

Appendix M Water resources – flood risk

Appendix N Development schedule

## **Environmental Statement**

## **Volume 27 Minor work sites figures**

#### List of contents

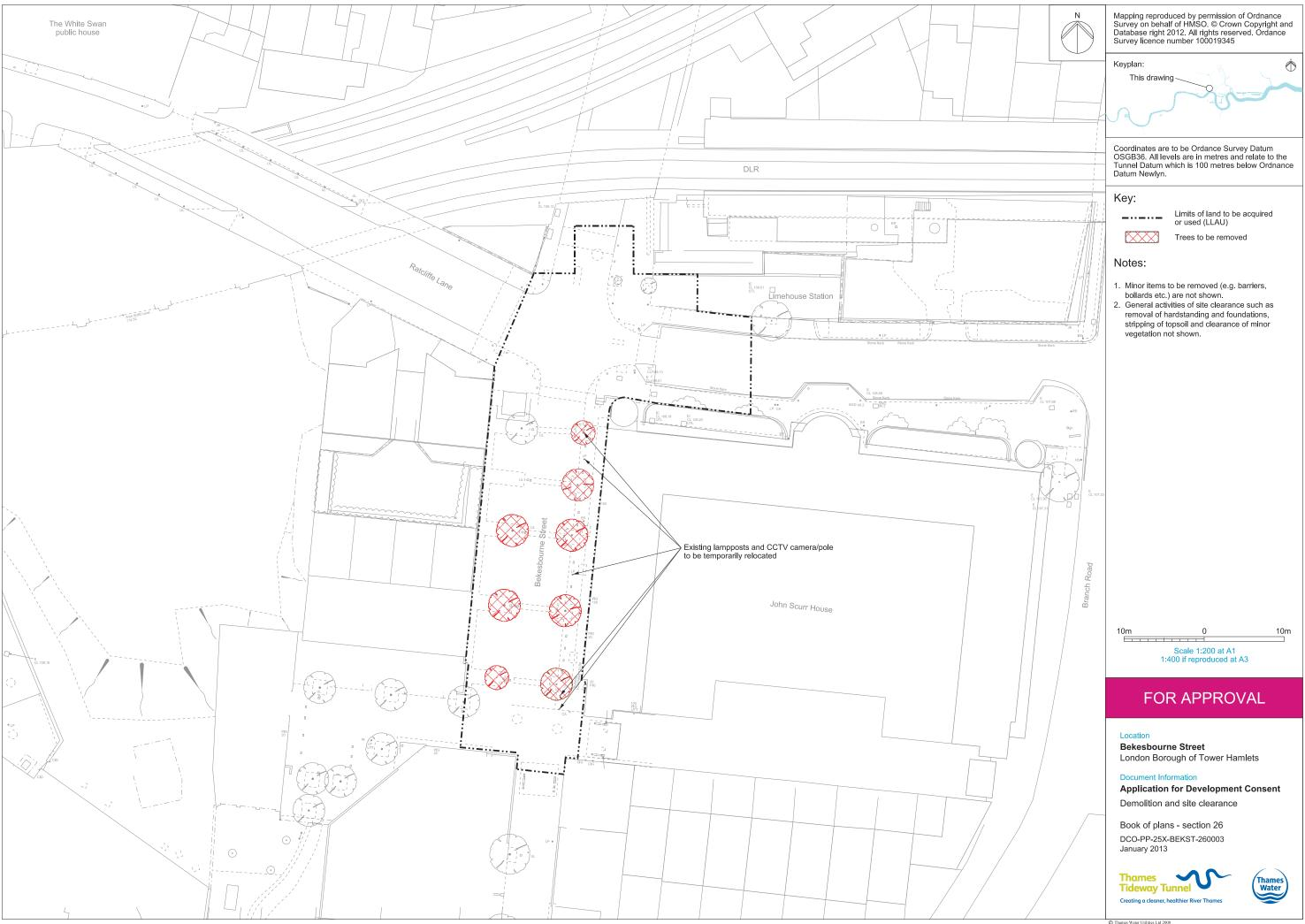
	1
Section 1: Plans from the Book of Plans	
Site works parameter plan	
Demolition and site clearance plan	
Access plan	
Proposed landscape plan	
Construction phases	
Transport - existing and construction base case highway layout	
Transport - highway layout during construction - phase 1	
Transport - highway layout during construction - phase 2	
Transport - highway layout during construction - phase 2a	
Transport - highway layout during construction - phase 2b-d	
Transport - highway layout during construction - phase 3	
Transport - permanent highway layout area 1 work	
Section 2: Environmental impact assessment figures	
	Val 07 Figure 0 4 4
Site location plan	Vol 27 Figure 2.1.1
Land use	Vol 27 Figure 2.1.2
Environmental setting	Vol 27 Figure 2.1.3
Base case and cumulative development projects	Vol 27 Figure 3.5.1
Air quality and odour - air quality monitoring sites	Vol 27 Figure 4.4.1
Air quality and odour - modelled air quality receptors	Vol 27 Figure 4.4.2
Air quality and odour - annual mean NO2 for 2010 baseline	Vol 27 Figure 4.5.1
Air quality and odour - annual mean NO2 for peak construction year base case	Vol 27 Figure 4.5.2
Air quality and odour - annual mean NO2 for peak construction year	\\ \ \ \ \ \ \ \ \ \ \ \ \ \ \ \ \ \ \
development case	Vol 27 Figure 4.5.3
Air quality and odour - annual mean NO2 Impact for peak construction year	Vol 27 Figure 4.5.4
Air quality and odour - annual mean PM10 for 2010 baseline	Vol 27 Figure 4.5.5
Air quality and odour - annual mean PM10 for peak construction year base	
case	Vol 27 Figure 4.5.6
Air quality and odour - annual mean PM10 for peak construction year	
development case	Vol 27 Figure 4.5.7
Air quality and odour - annual mean PM10 Impact for peak construction year	Vol 27 Figure 4.5.8
Terrestrial ecology - designated sites	Vol 27 Figure 6.4.1
Terrestrial ecology - Phase 1 Habitat Survey	Vol 27 Figure 6.4.2
Historic environment - historic environment features map	Vol 27 Figure 7.4.1
Noise and vibration - receptor locations	Vol 27 Figure 9.4.1

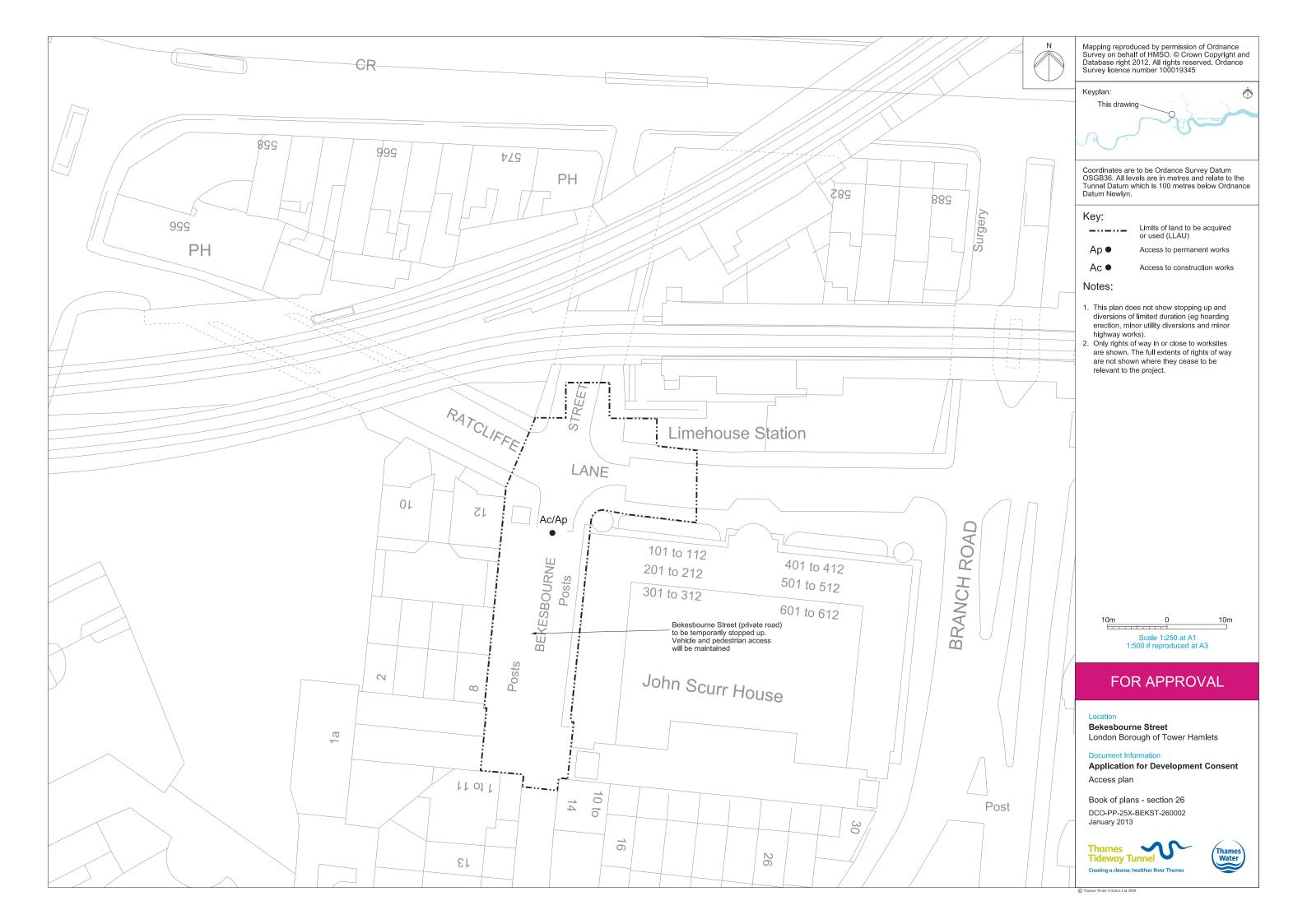
Townscape and visual - Townscape character areas	Vol 27 Figure 11.4.1
Townscape and visual – Viewpoints	Vol 27 Figure 11.4.2
Construction Traffic Routes	Vol 27 Figure 12.2.1
Site Location Plan	Vol 27 Figure 12.4.1
Pedestrian and Cycle Network	Vol 27 Figure 12.4.2
Public Transport	Vol 27 Figure 12.4.3
Parking	Vol 27 Figure 12.4.4
Survey Locations	Vol 27 Figure 12.4.5
Water resources - surface water - water quality monitoring points	Vol 27 Figure 14.4.1
Noise and vibration - noise survey locations	Vol 27 Figure G.1.

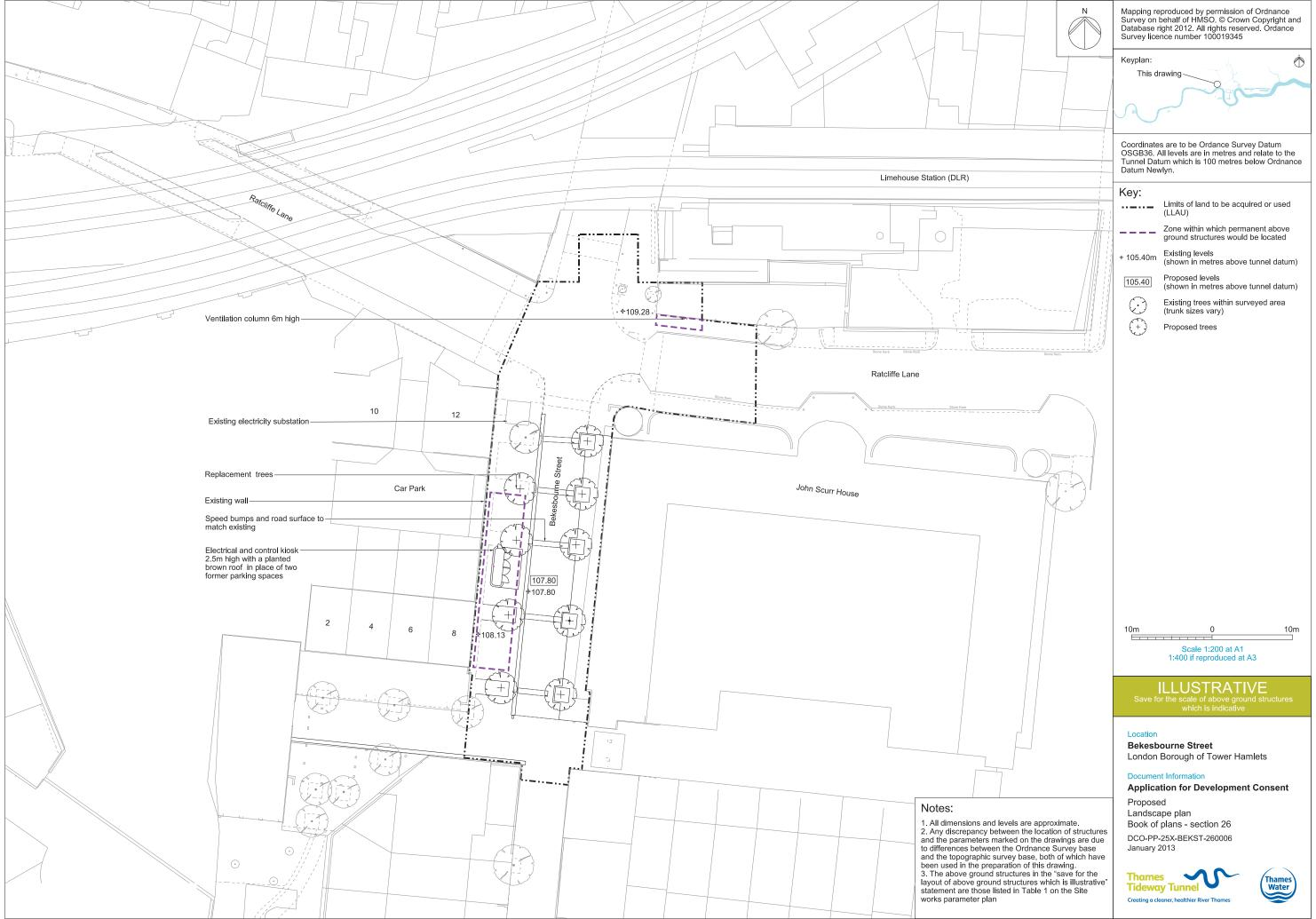
# 1 Plans from the Book of Plans

ronmental Statement		
	This page is intentionally blank	

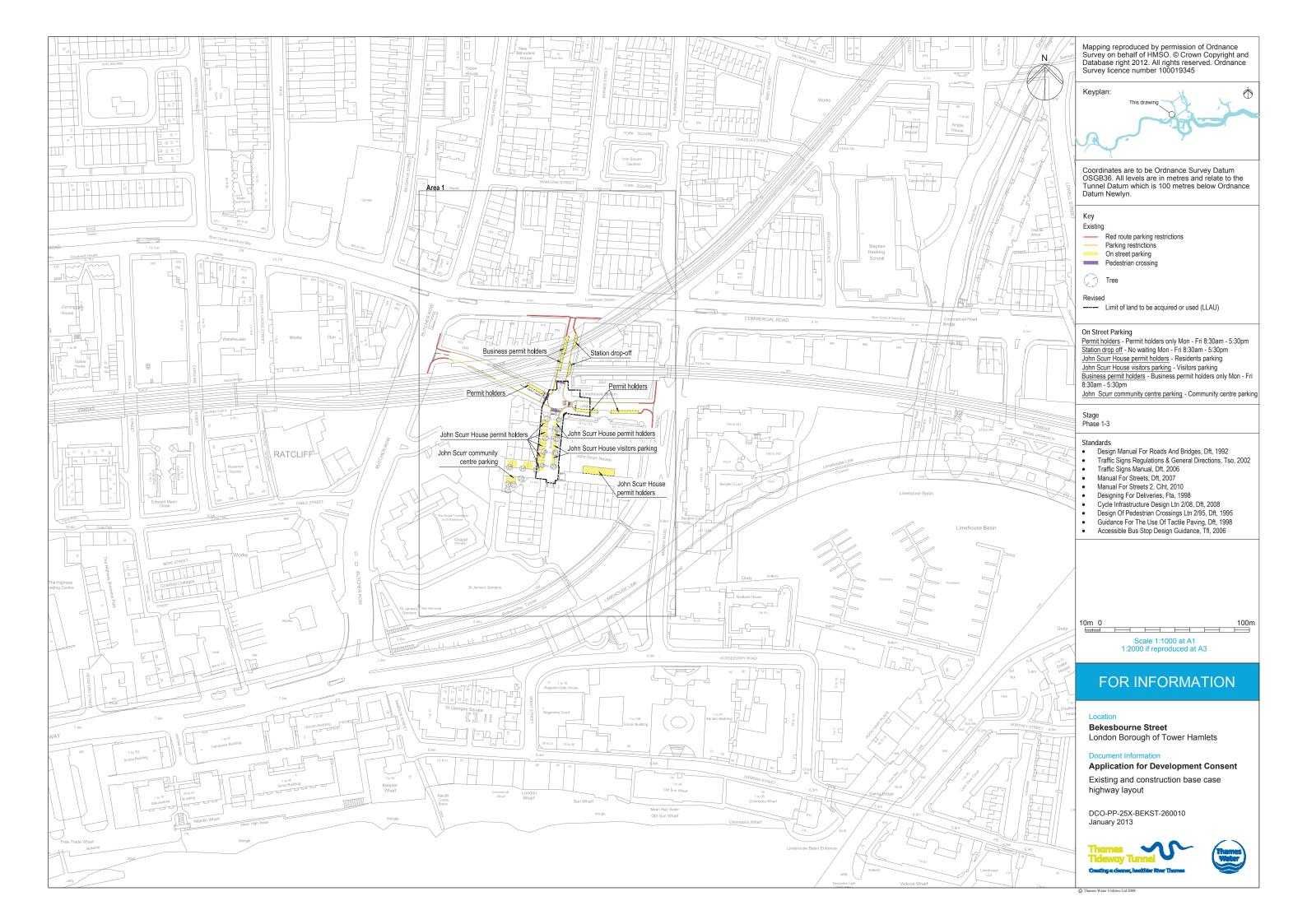


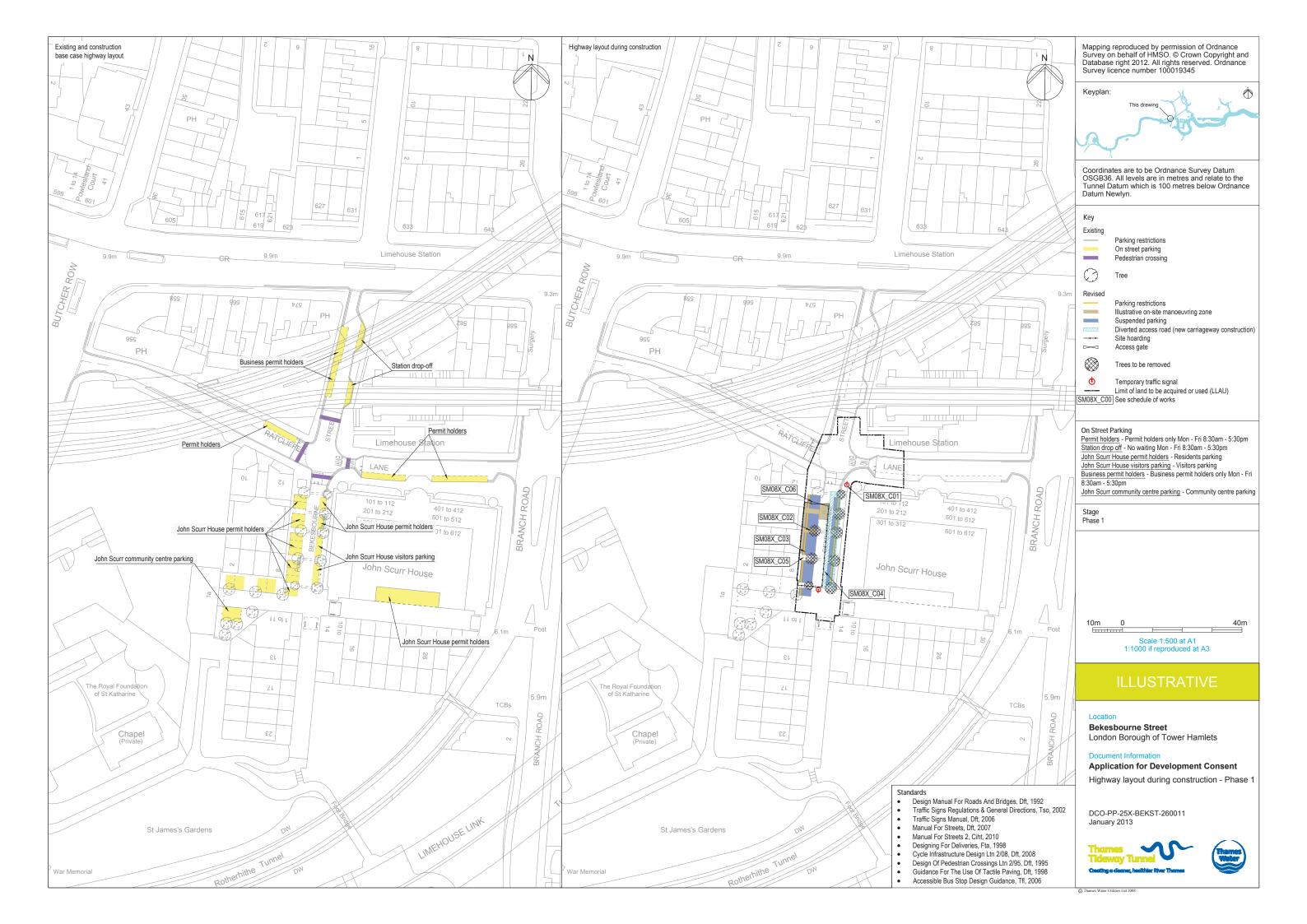


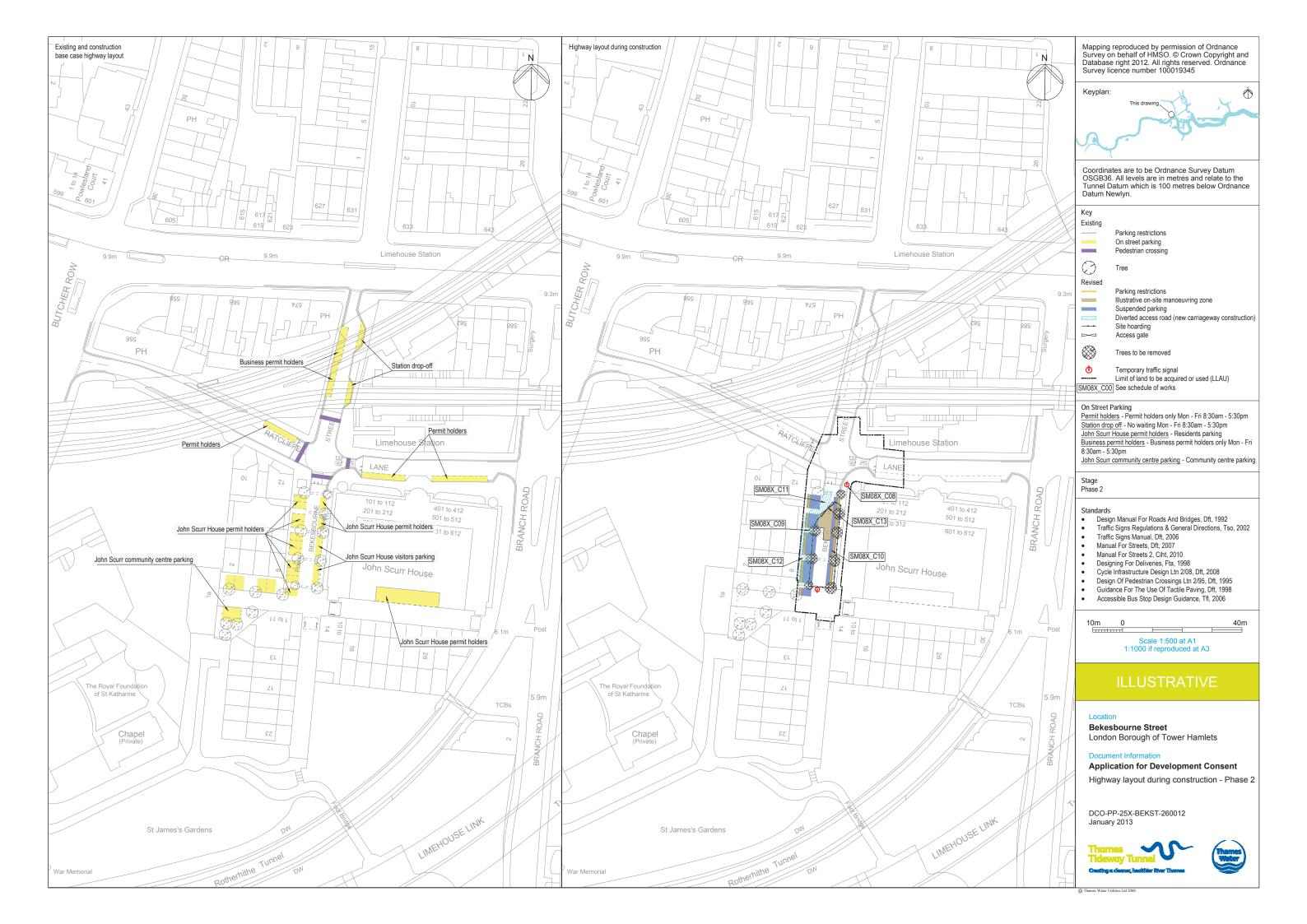


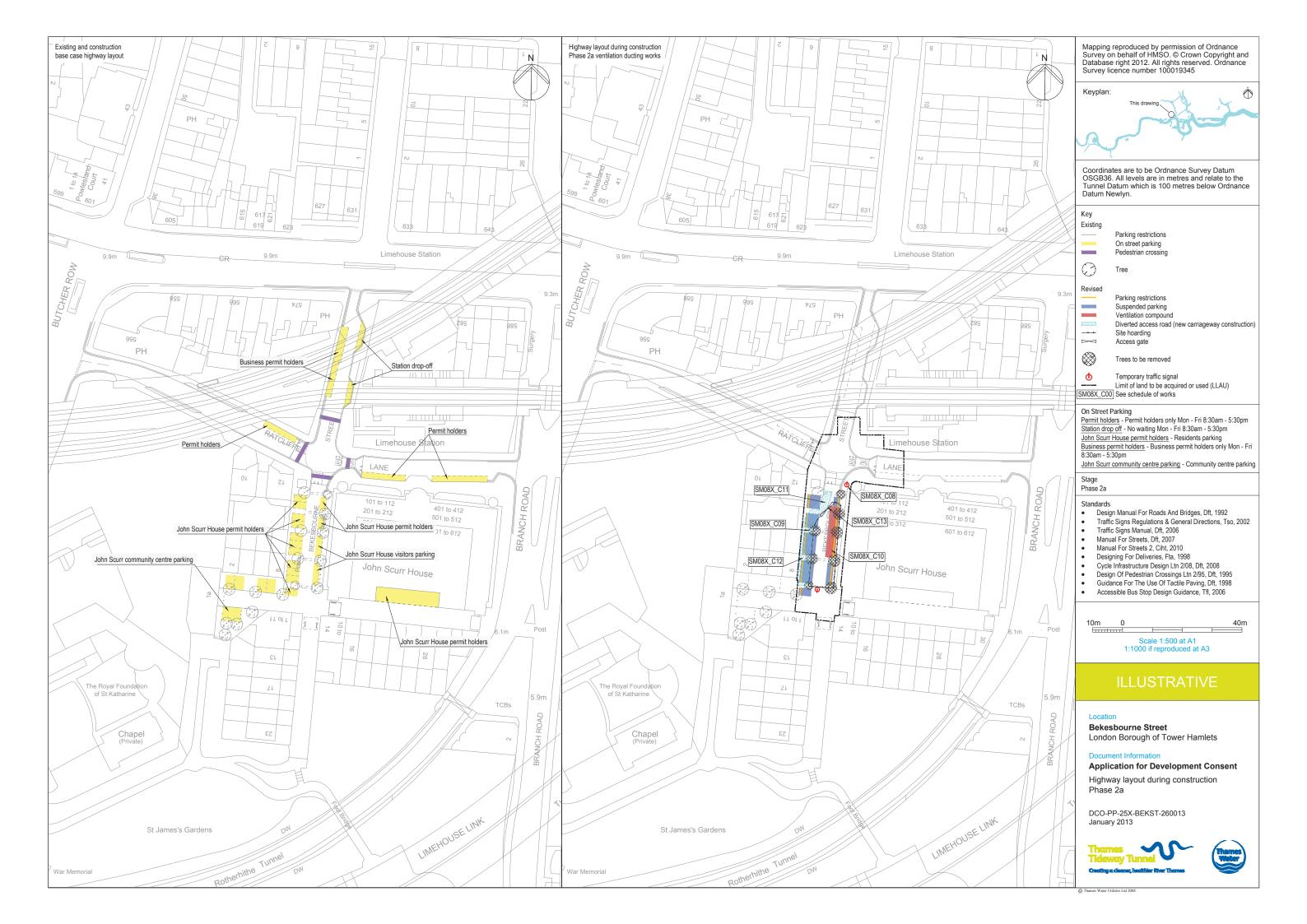


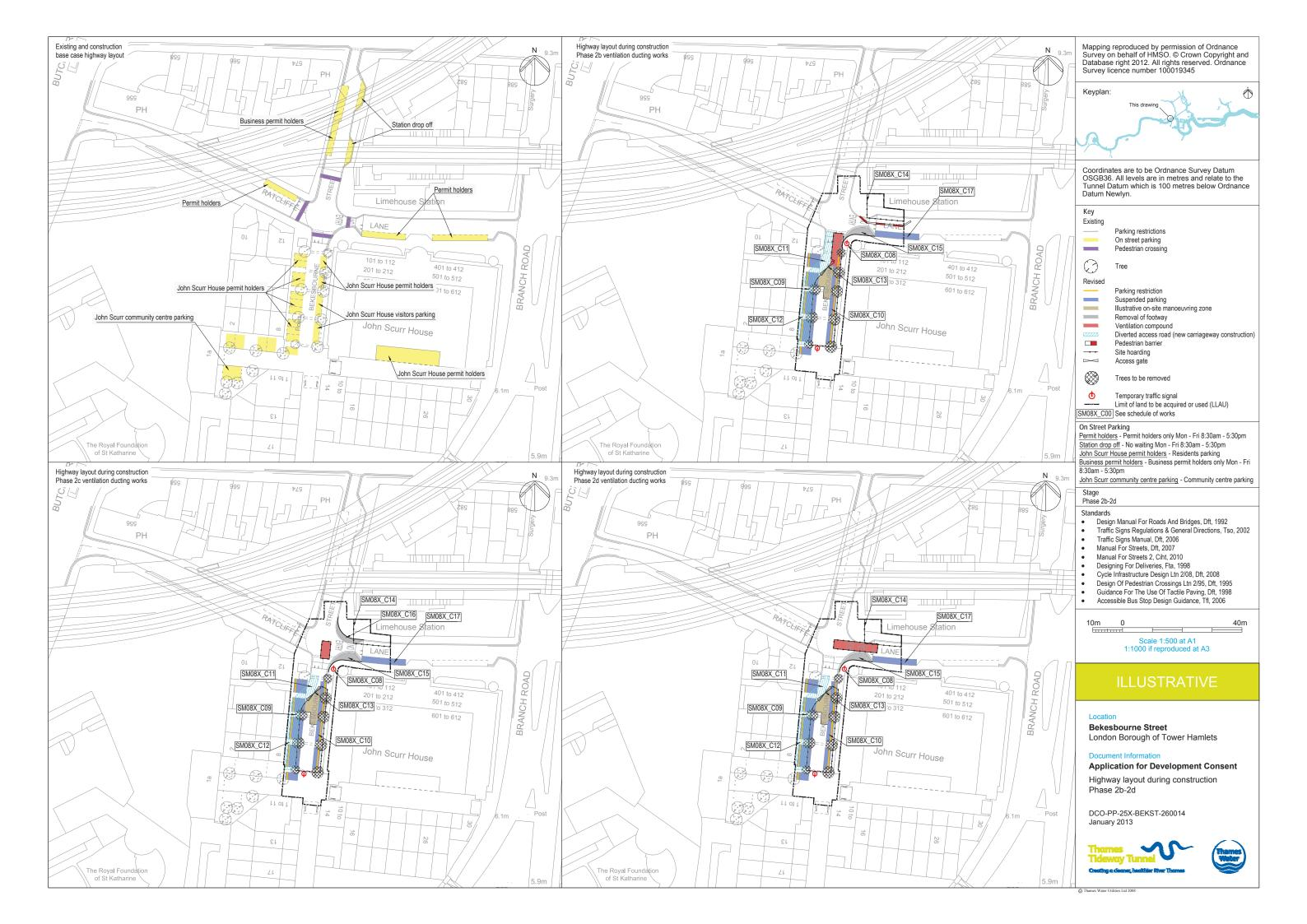


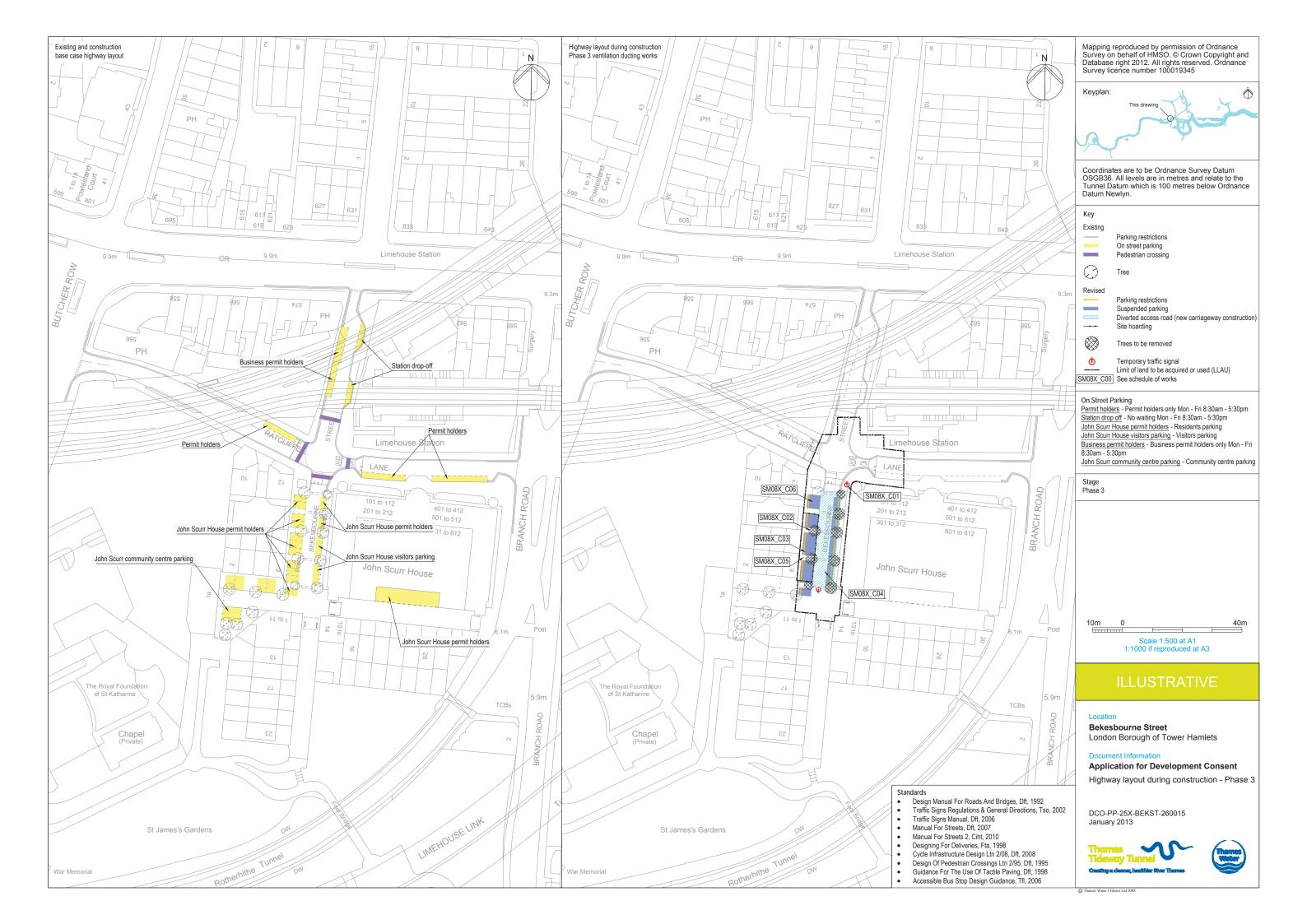


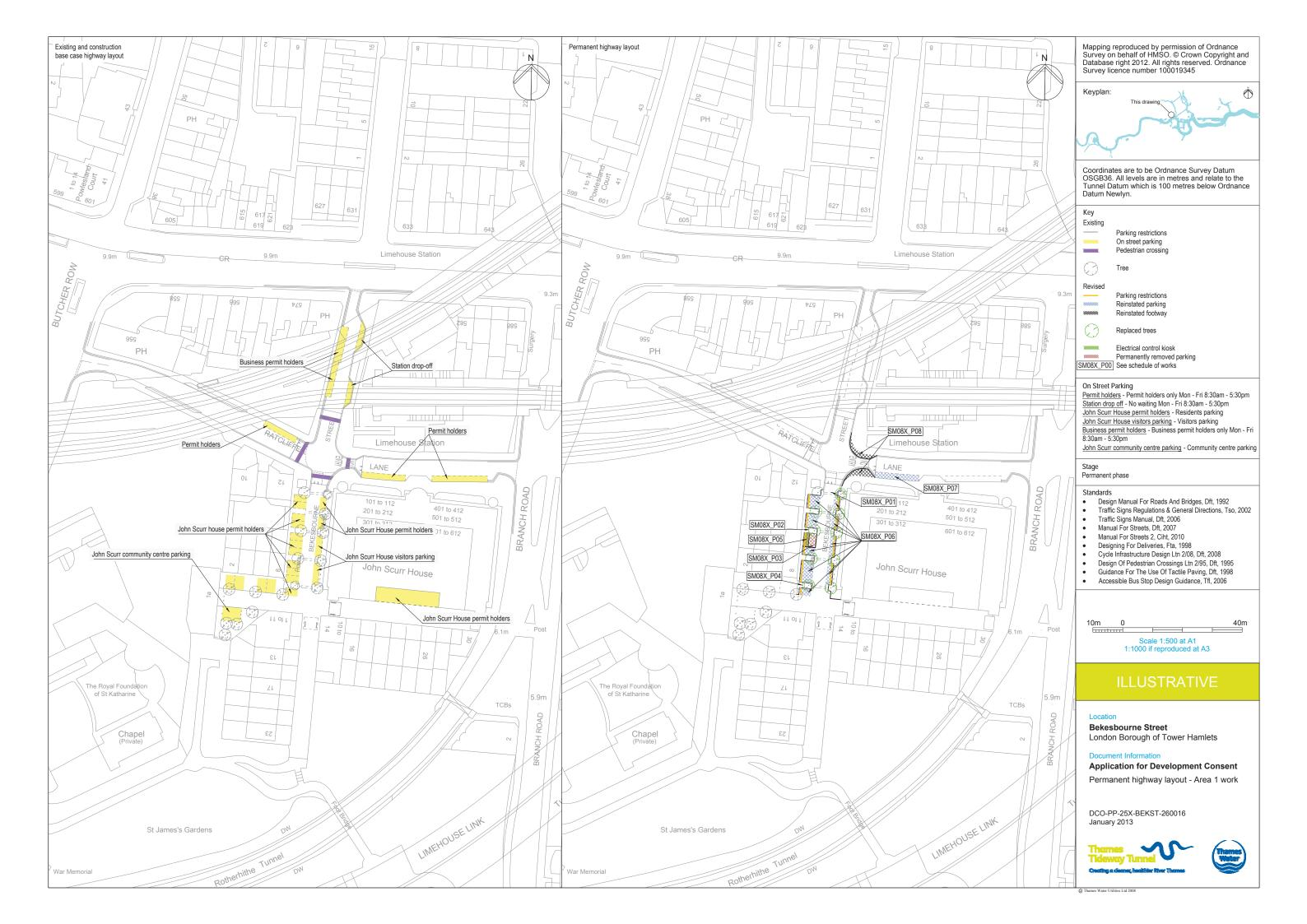






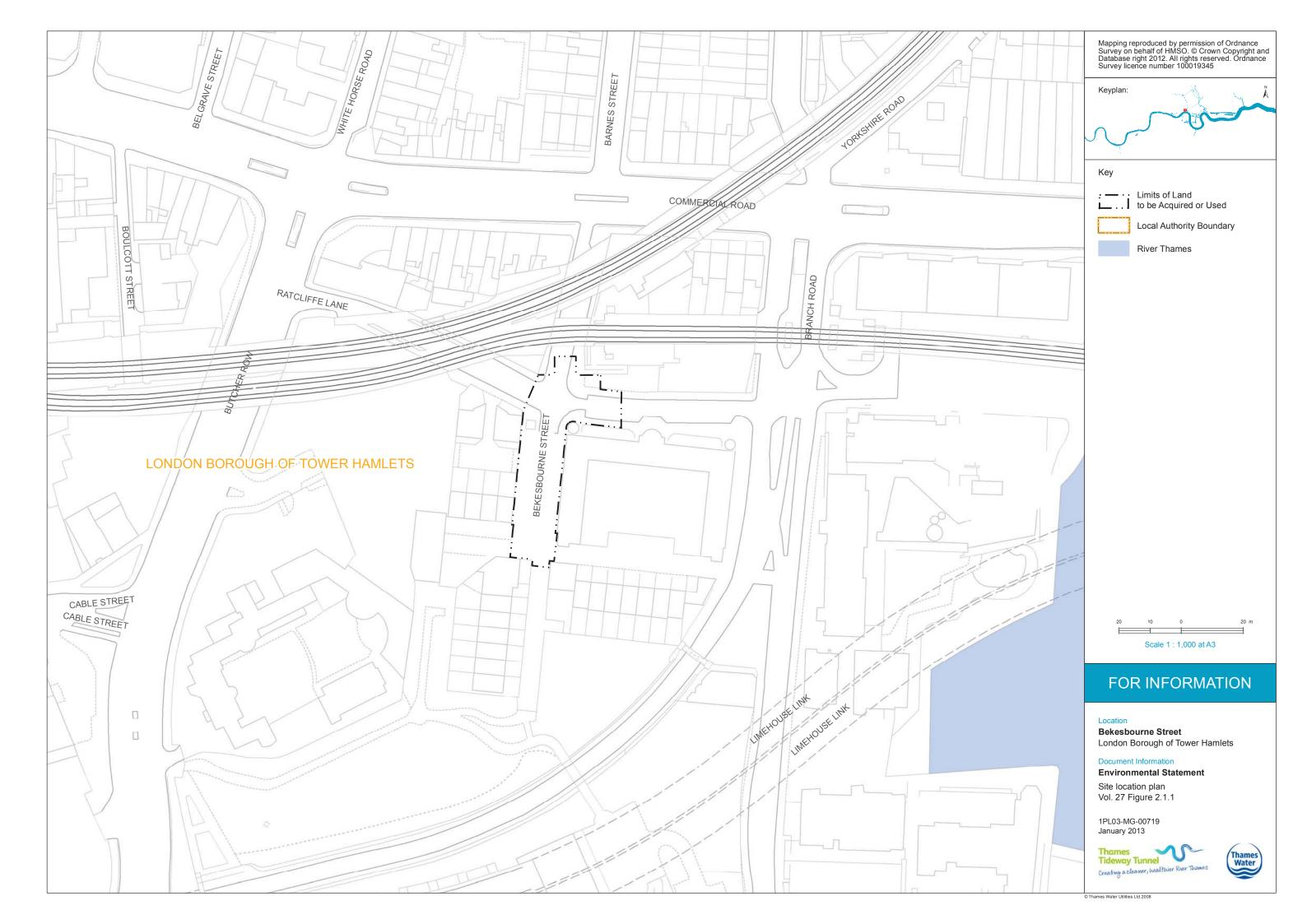




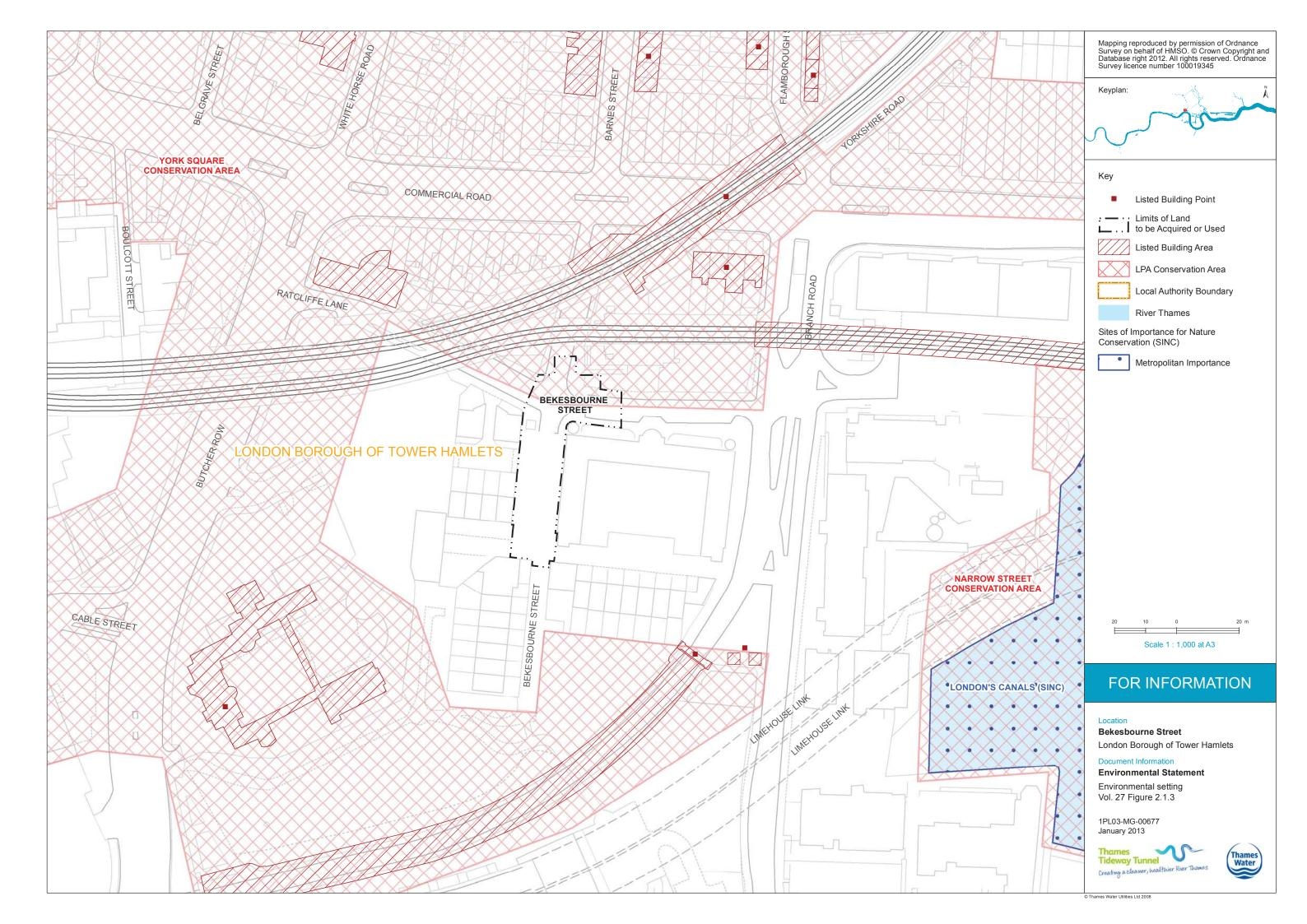


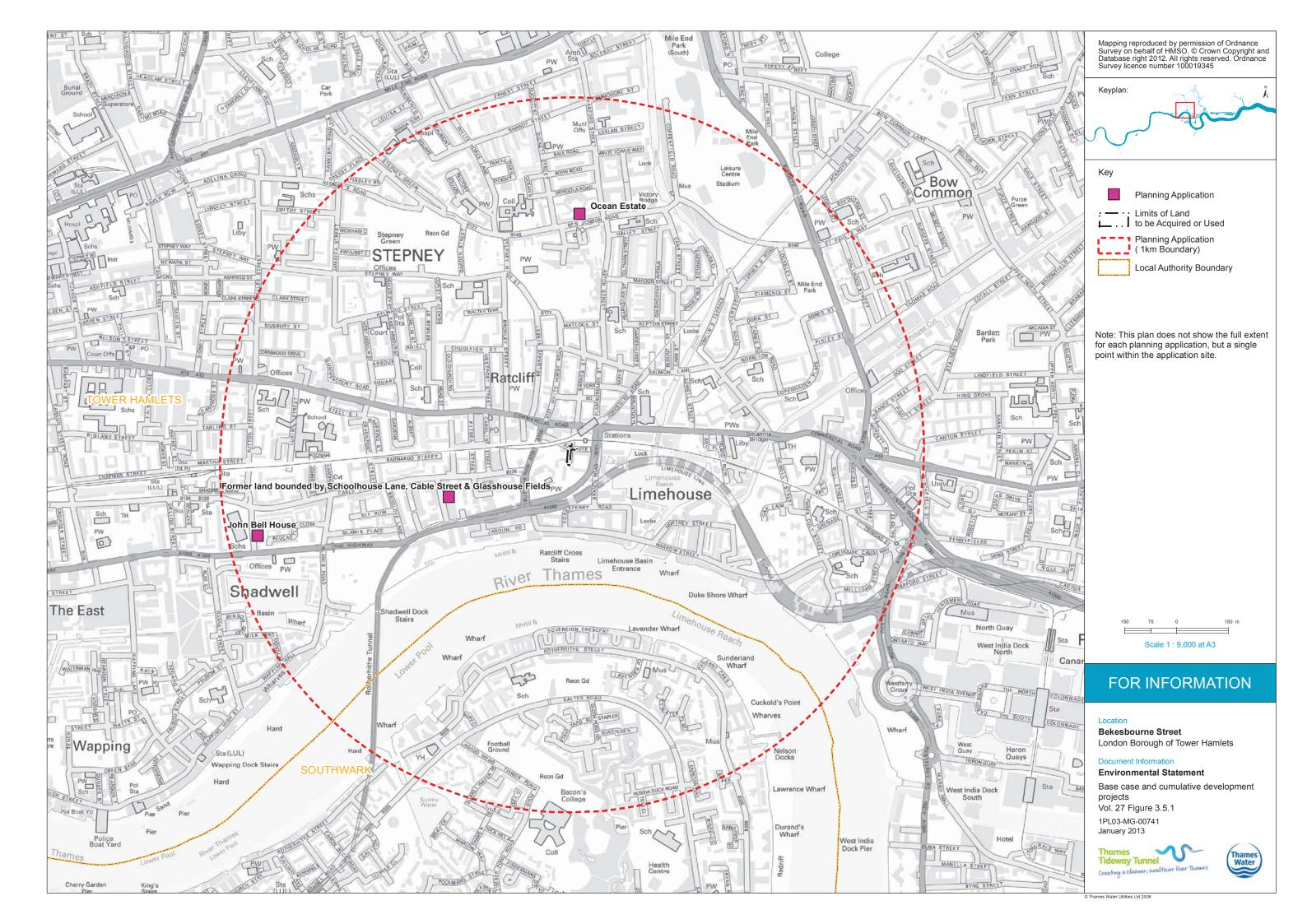
2 Environmental impact assessment figures

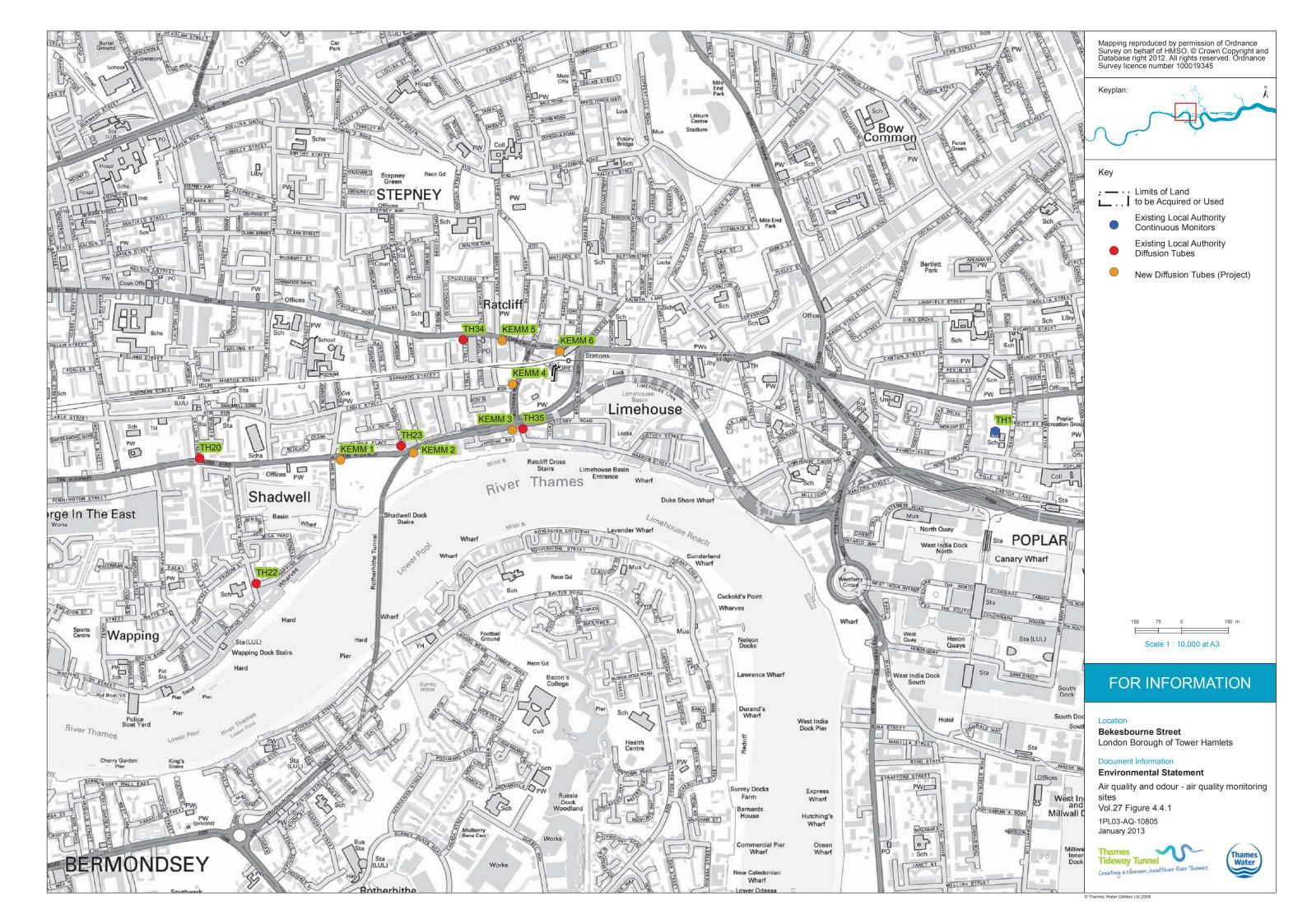
Environmental Statement		
	This page is intentionally blank	

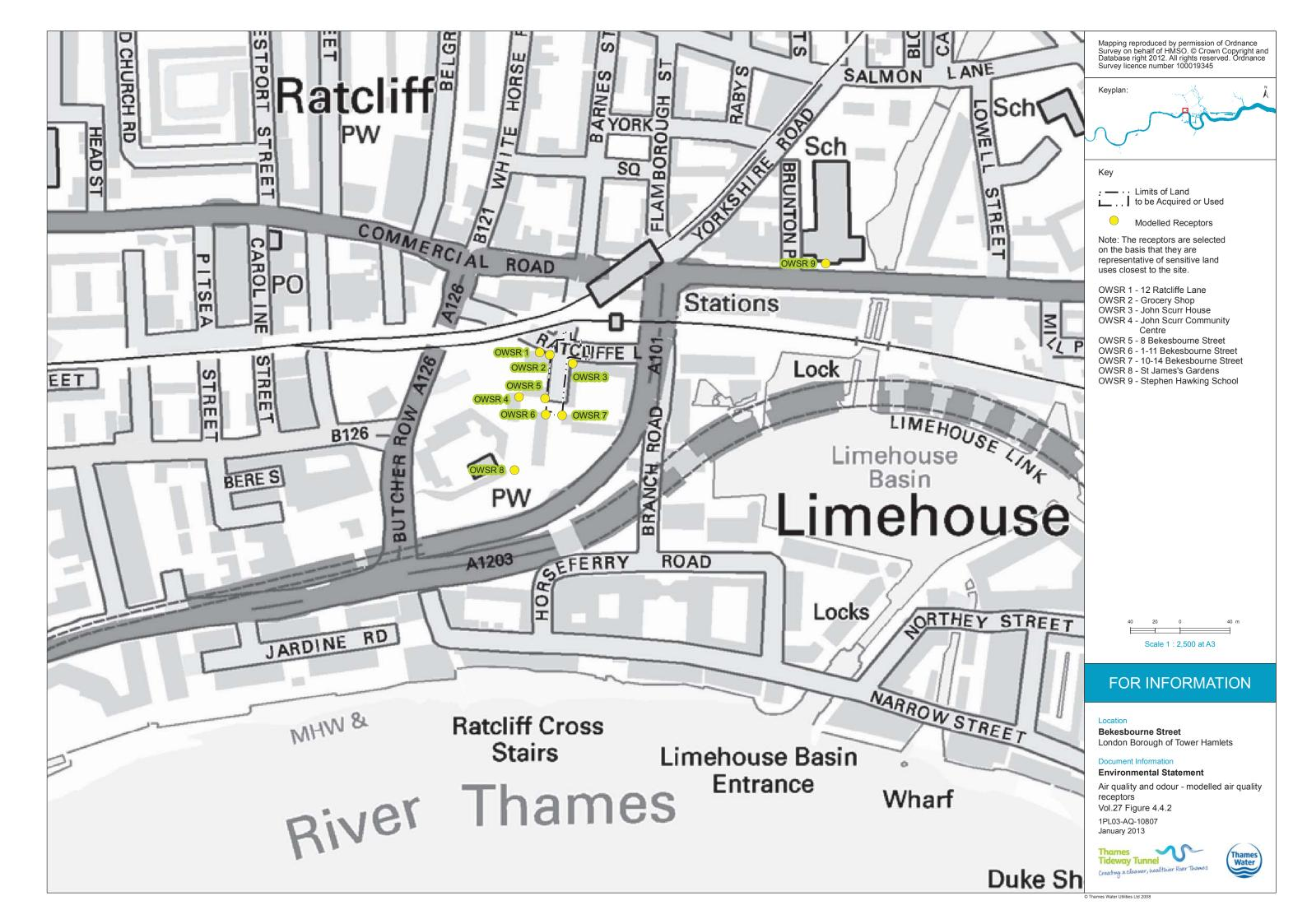


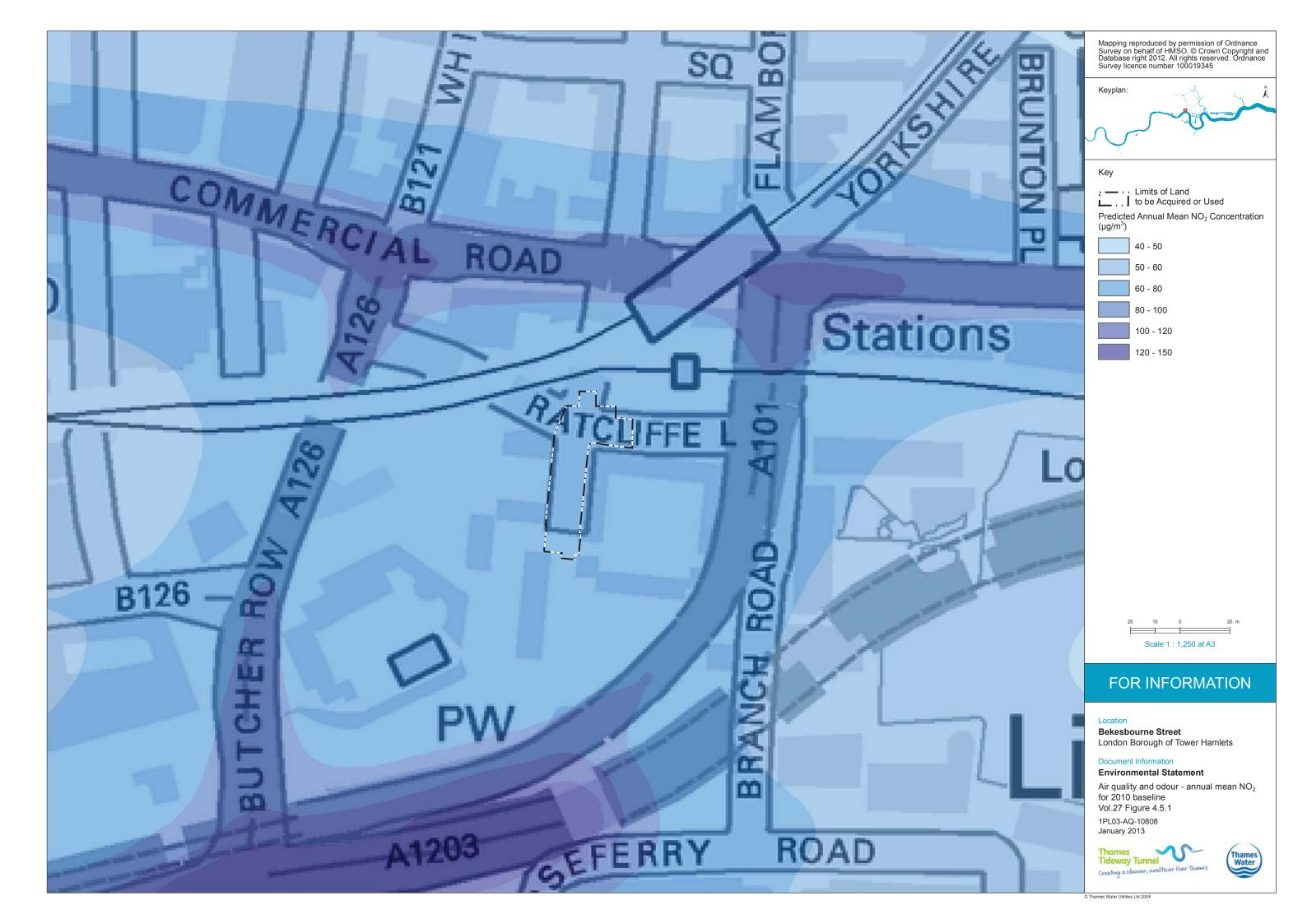


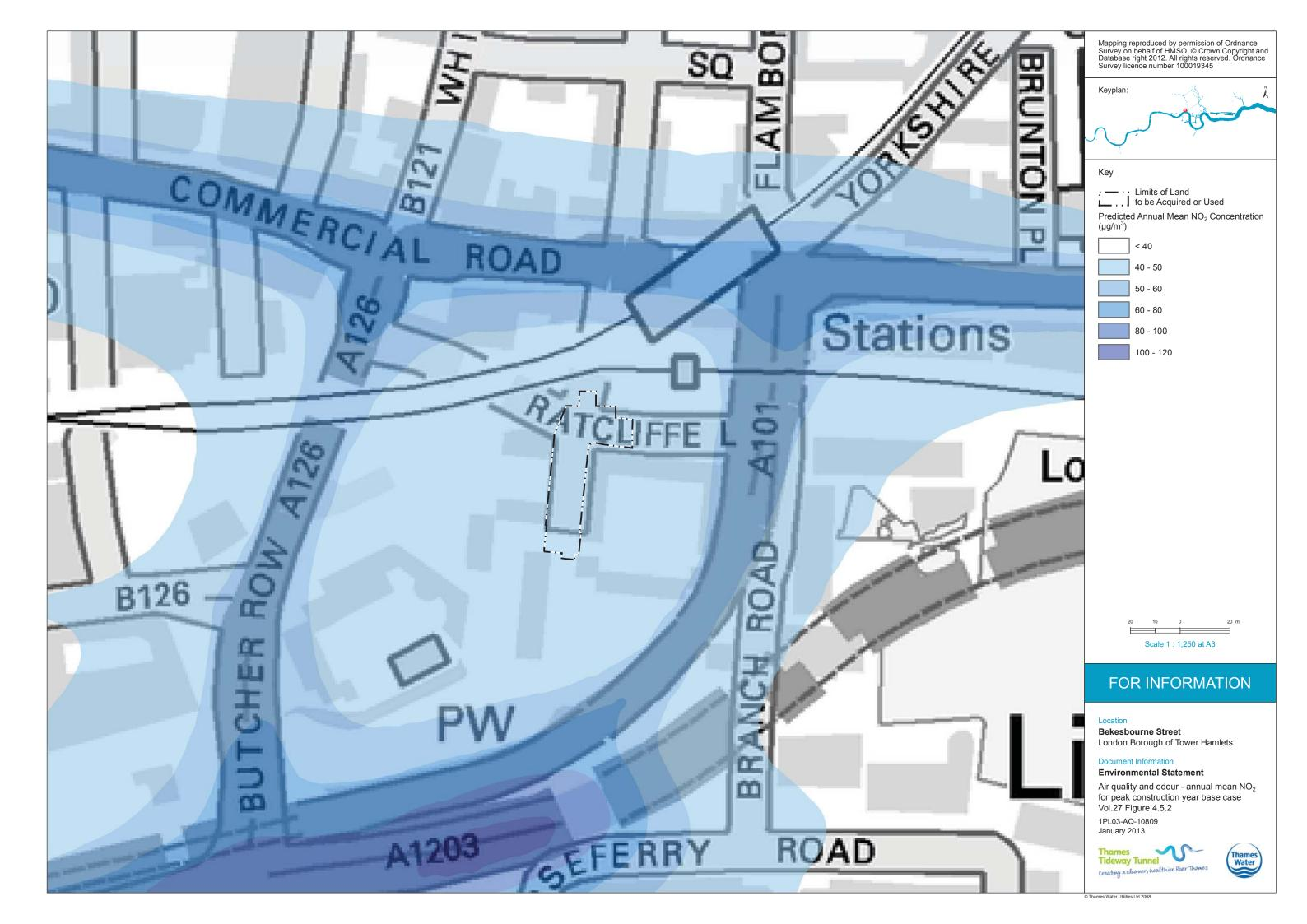


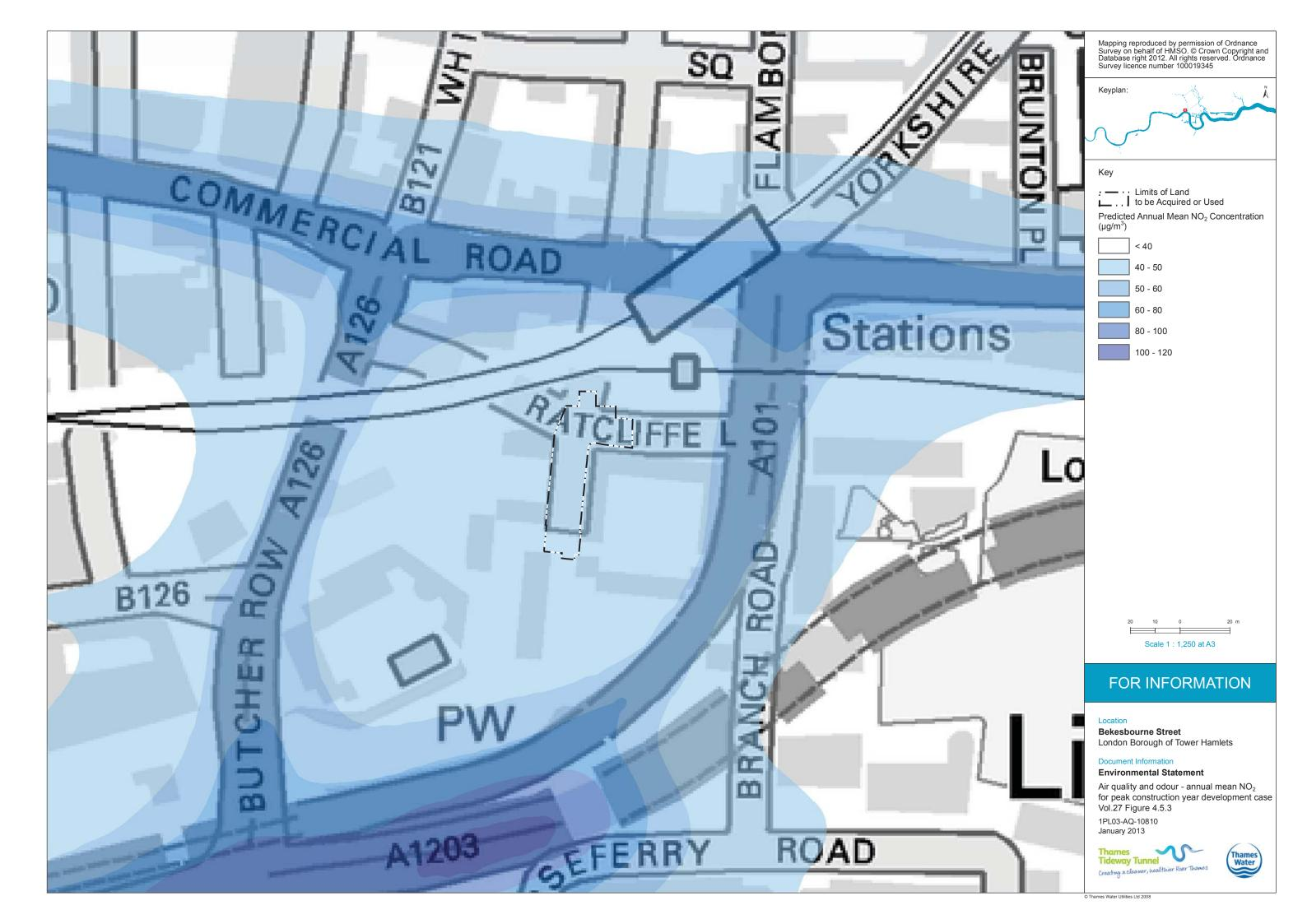


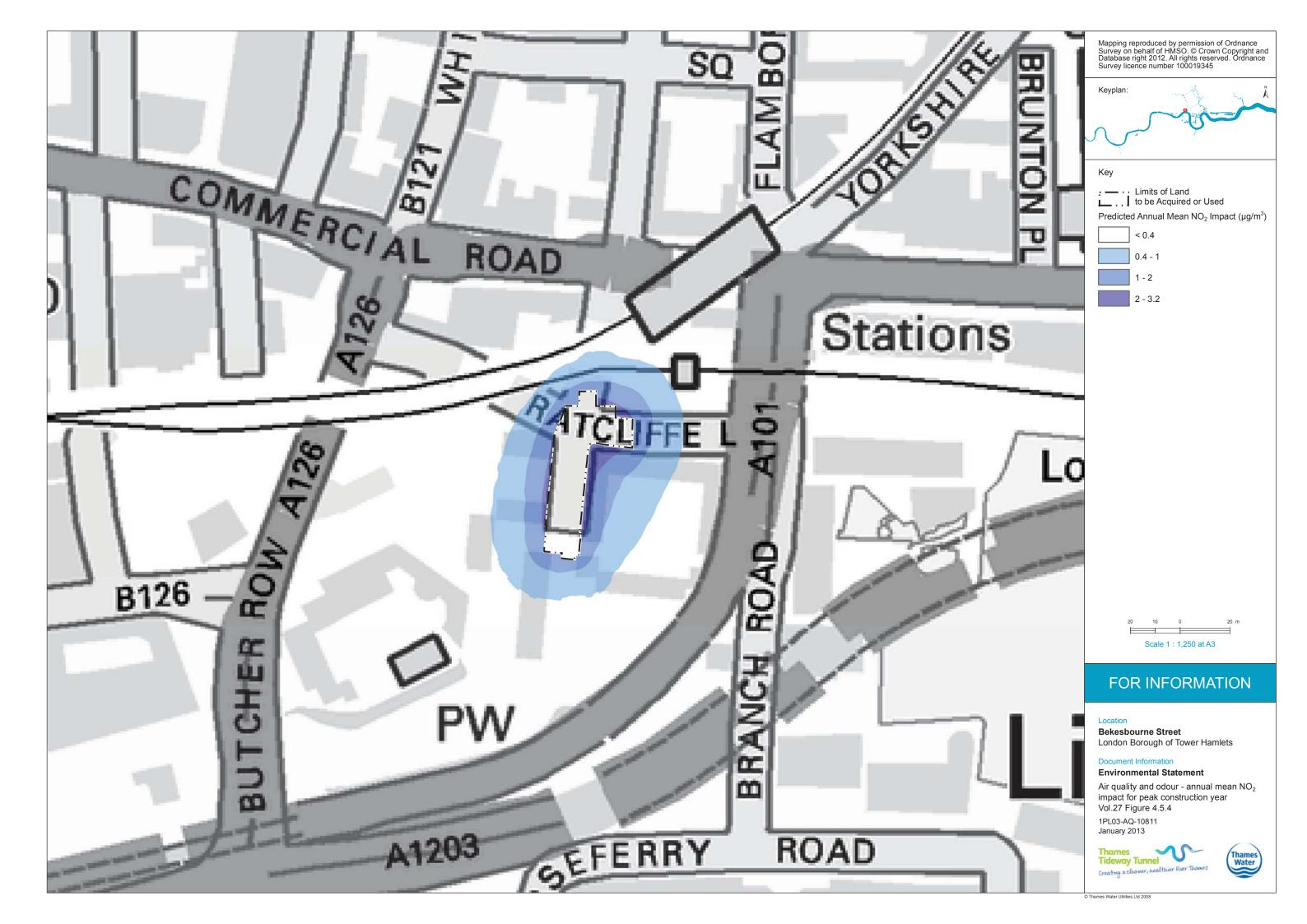


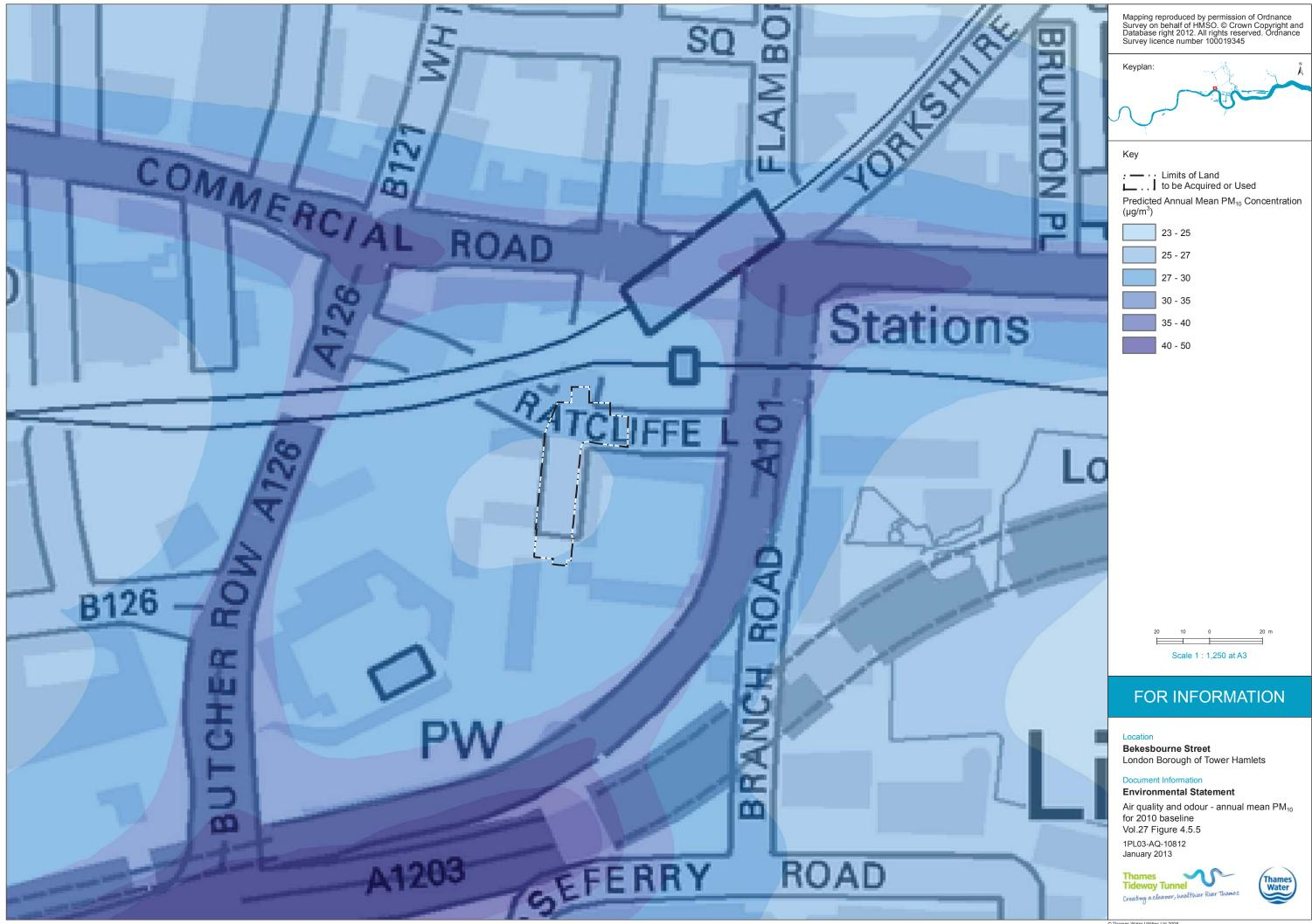


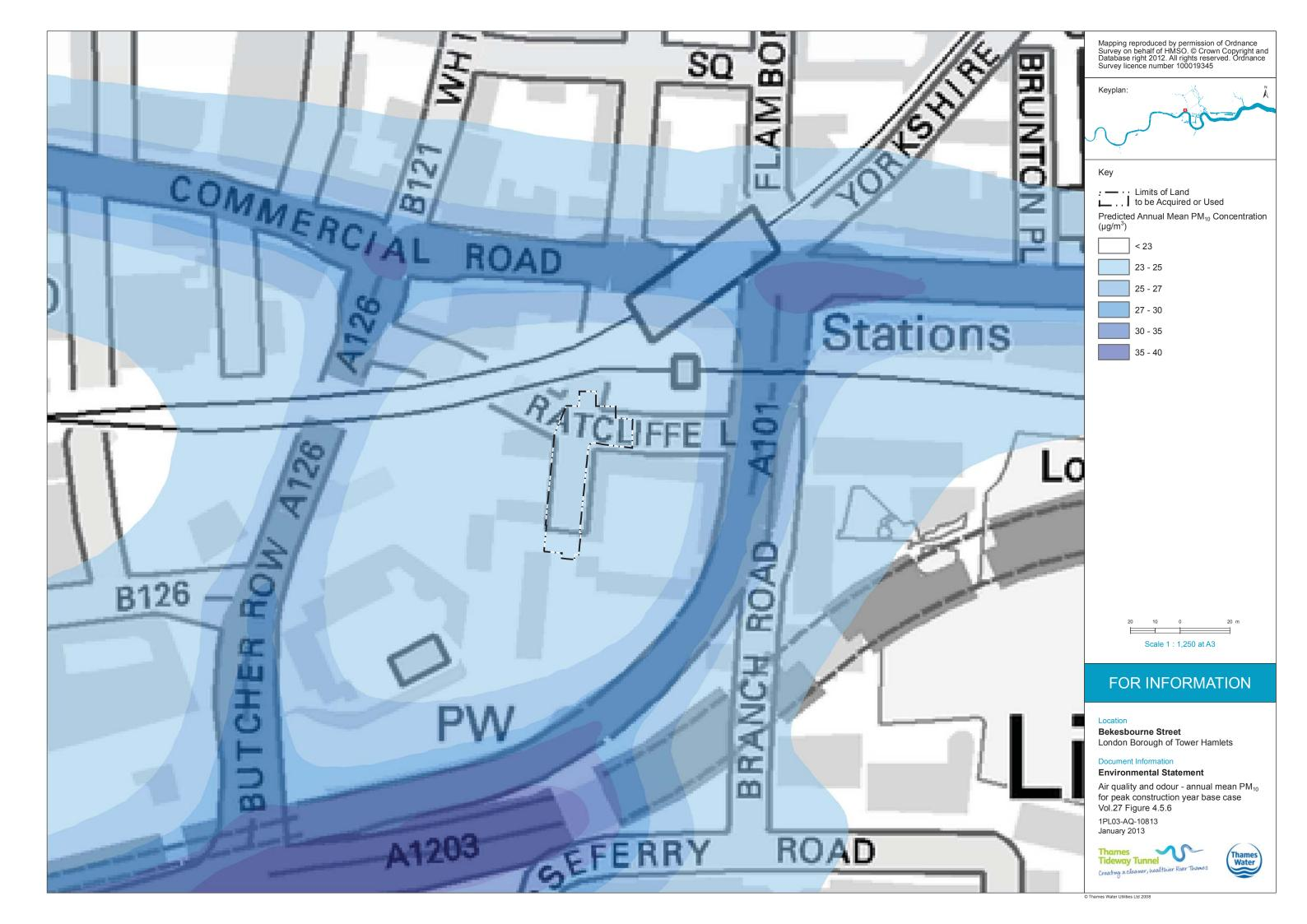


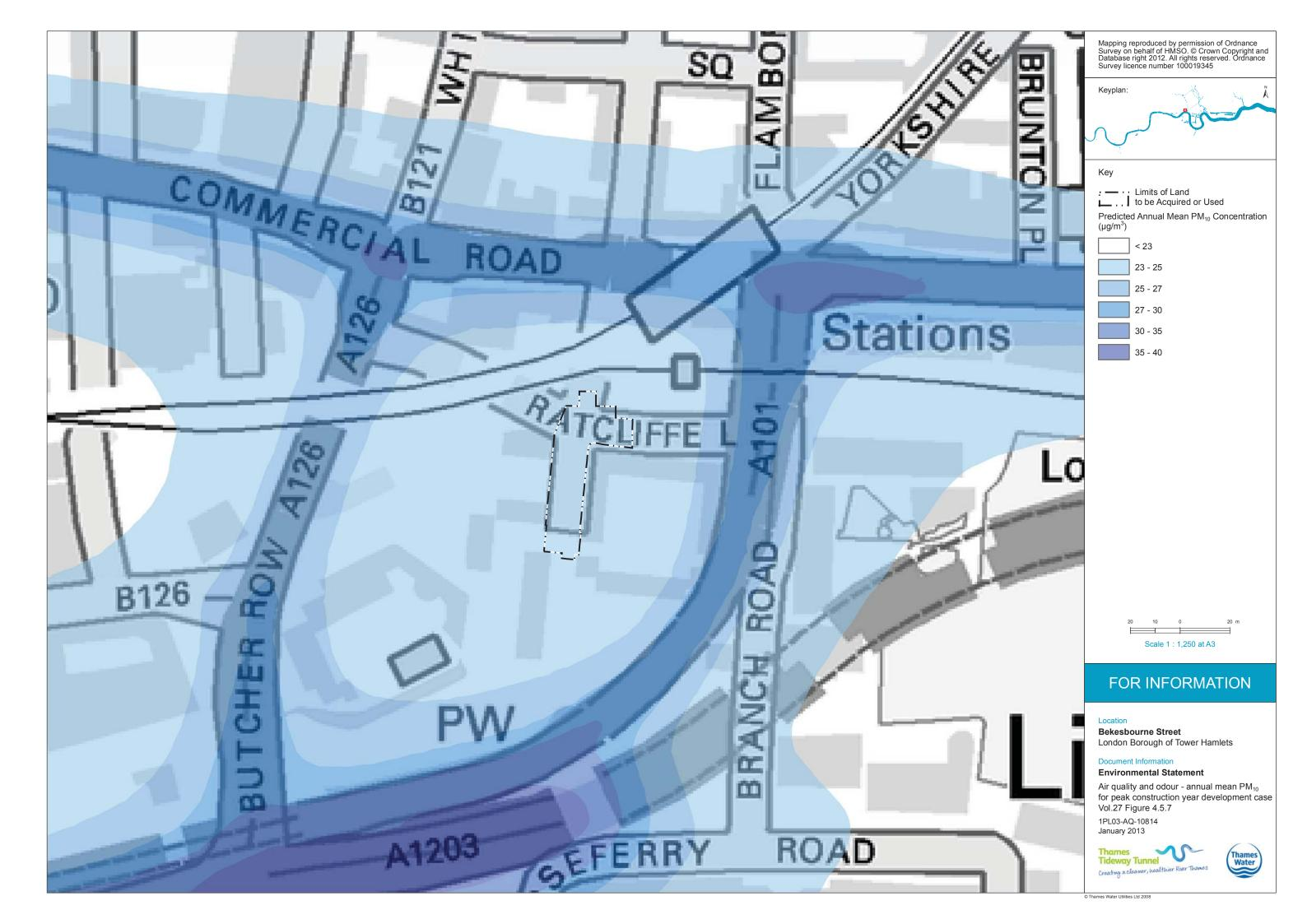


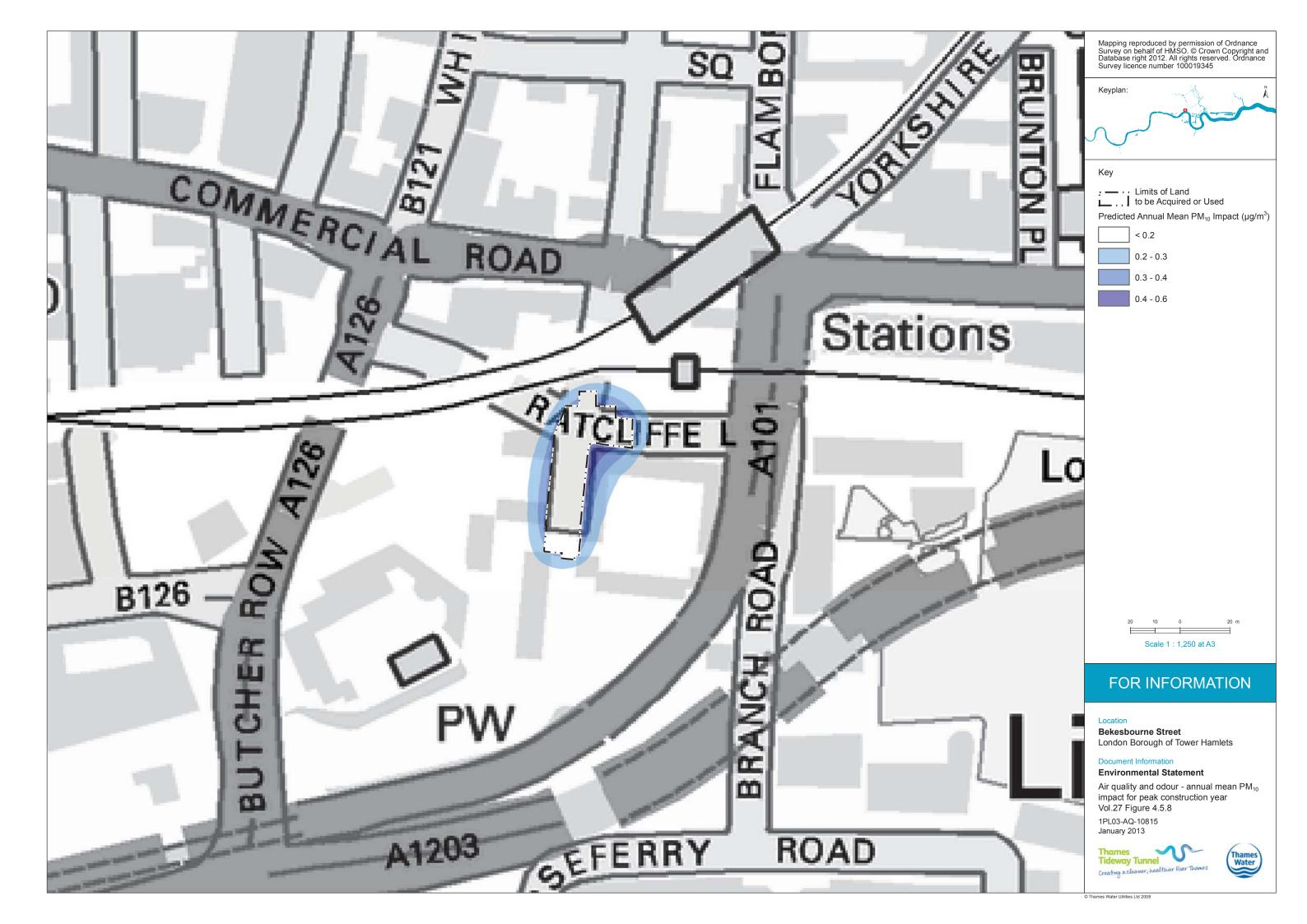


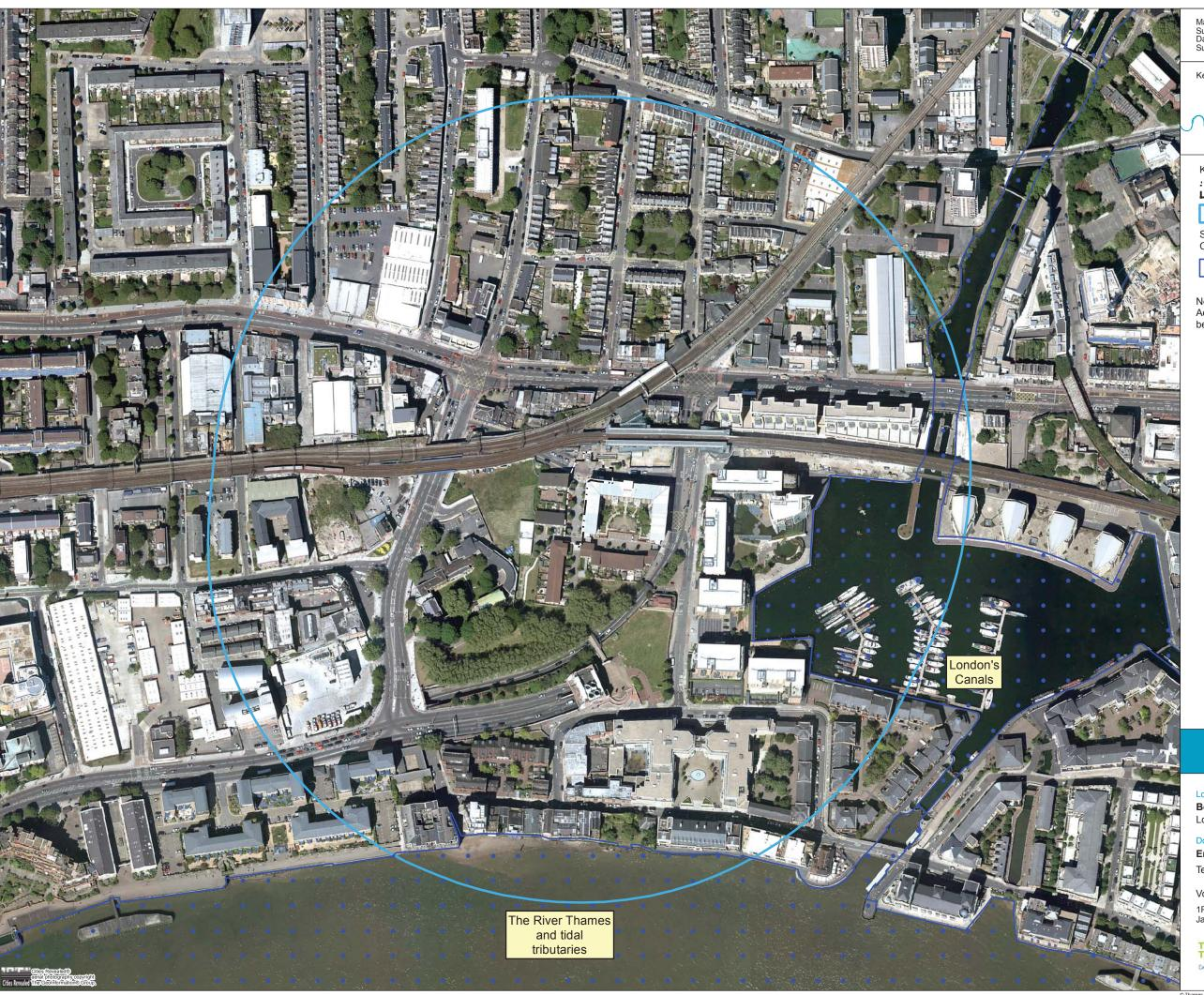












Mapping reproduced by permission of Ordnance Survey on behalf of HMSO. © Crown Copyright and Database right 2012. All rights reserved. Ordnance Survey licence number 100019345

Keyplan:

: \_\_\_\_ · Limits of Land \_\_\_\_ · \_ to be Acquired or Used

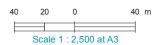


Sites of Importance for Nature Conservation (SINC)



Metropolitan Importance

Aerial Imagery taken in 2010, before assessment.



# FOR INFORMATION

### Bekesbourne Street

London Borough of Tower Hamlets

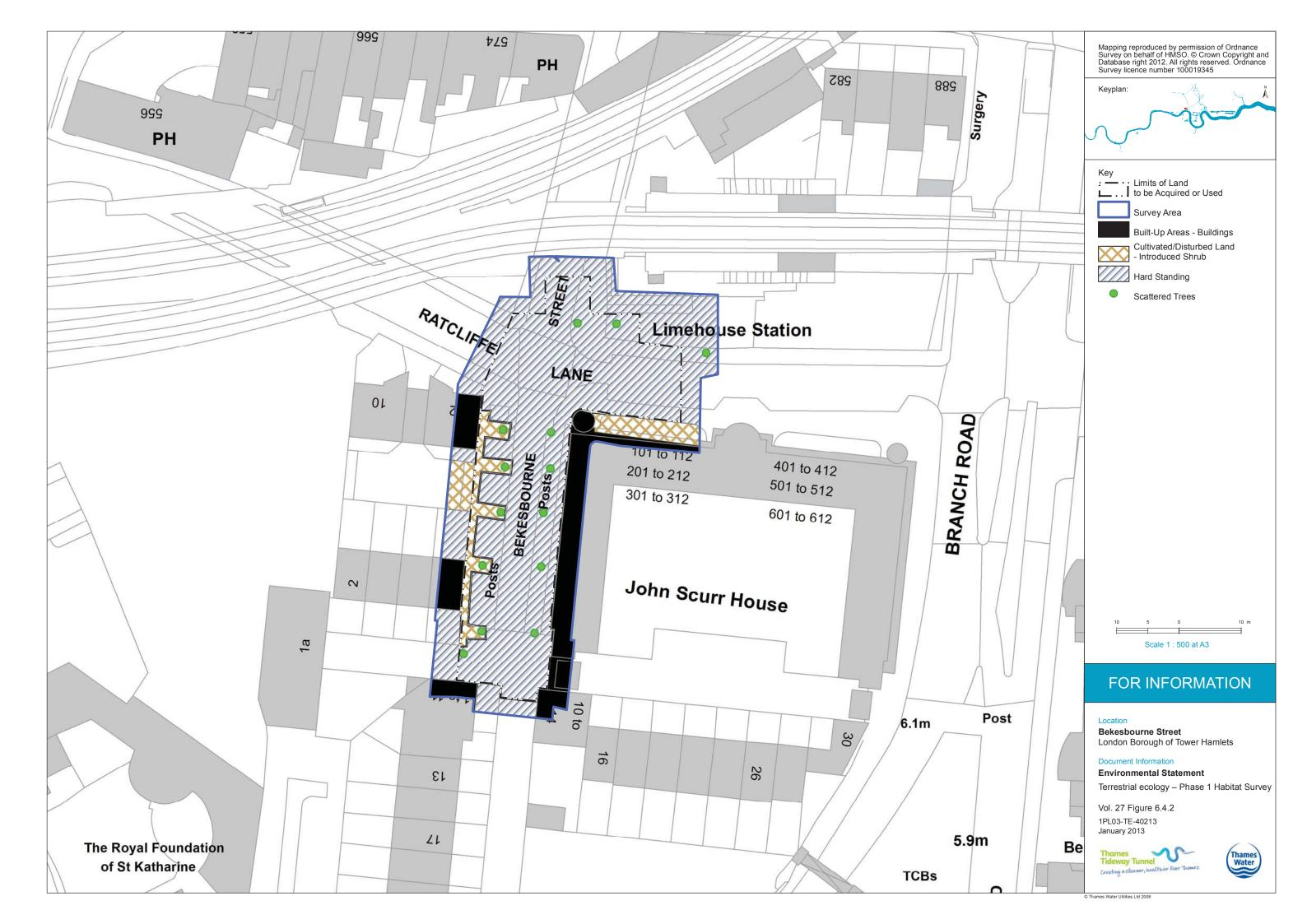
### **Environmental Statement**

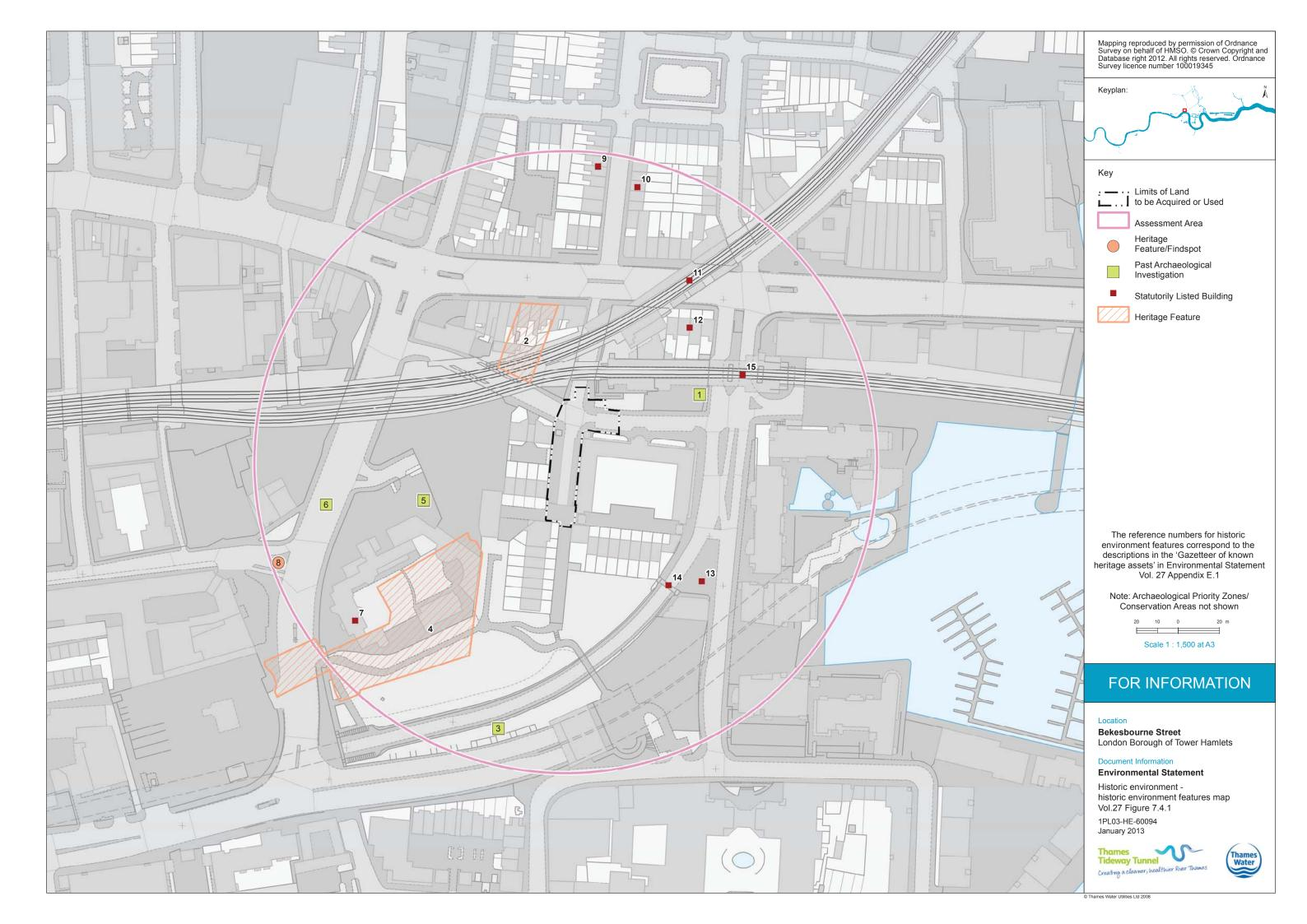
Terrestrial ecology - designated sites

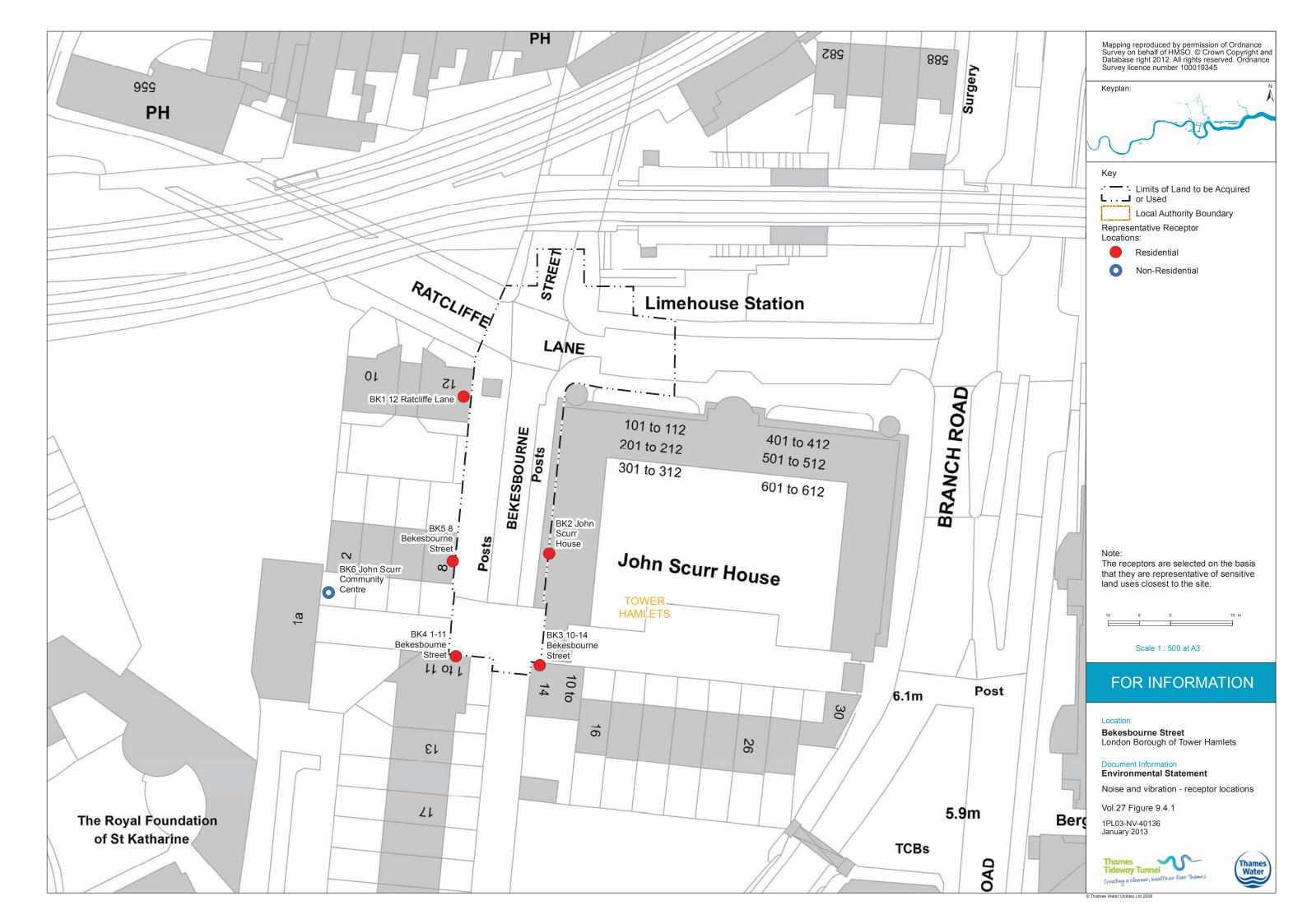
Vol. 27 Figure 6.4.1 1PL03-TE-40215 January 2013

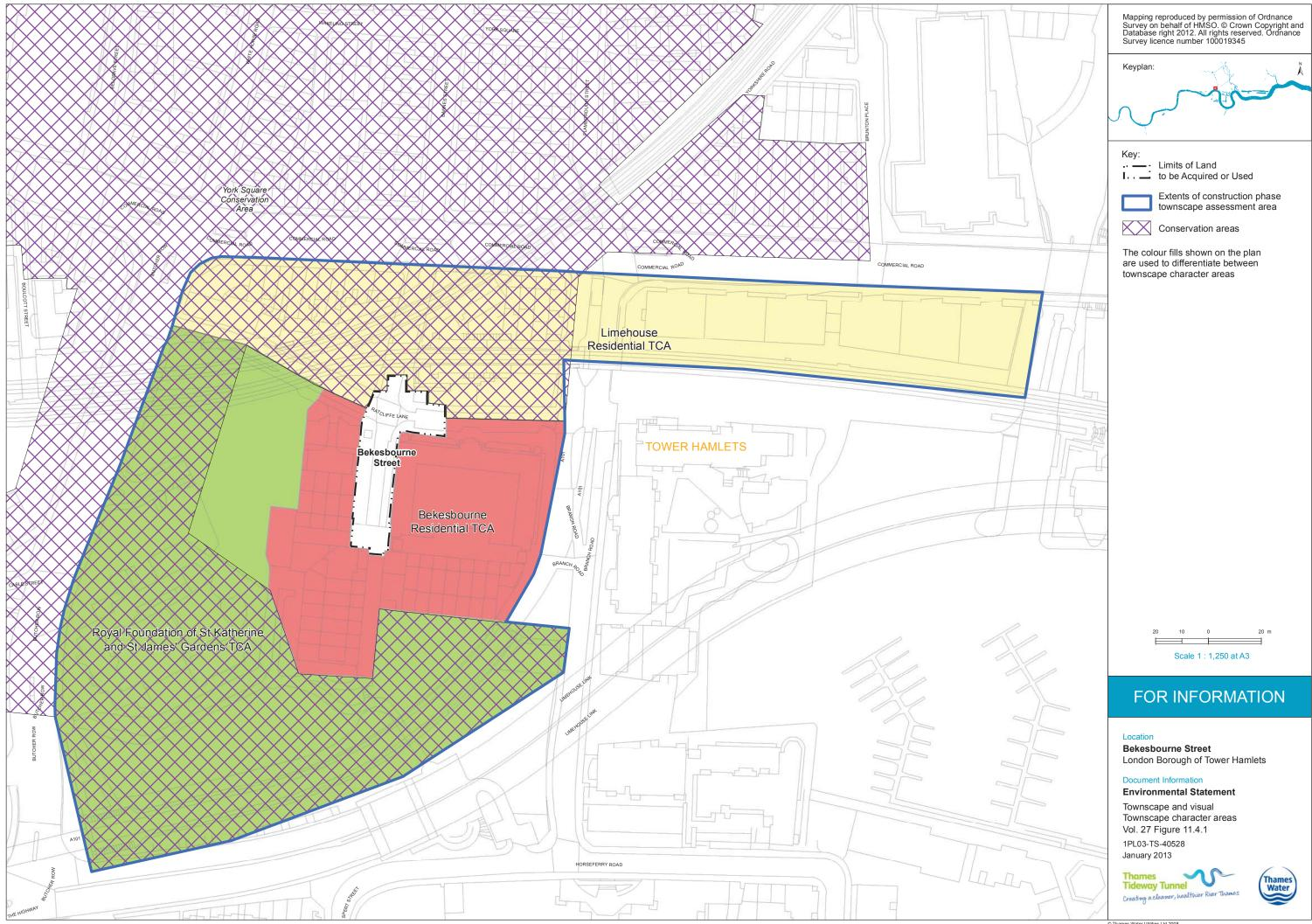


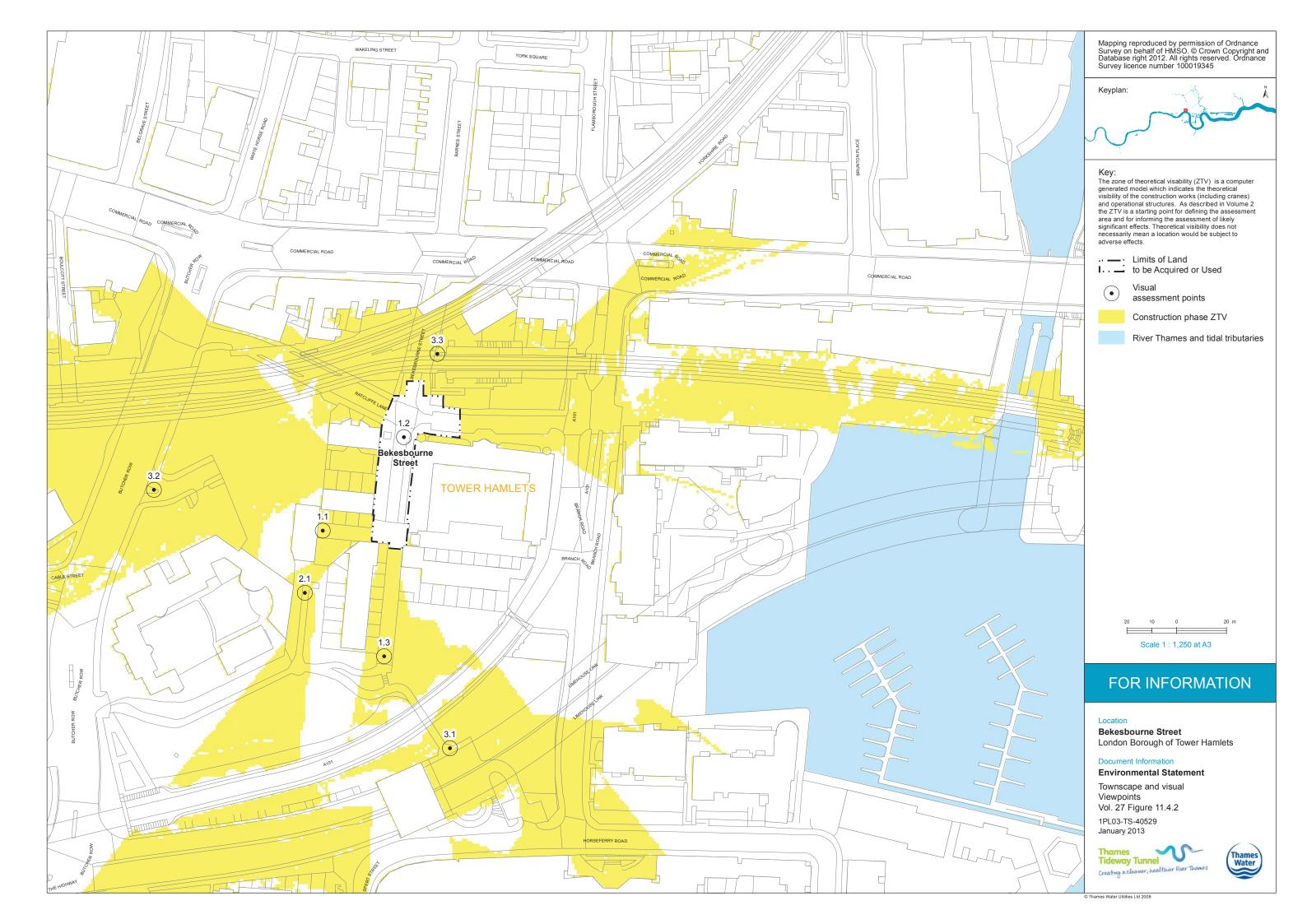


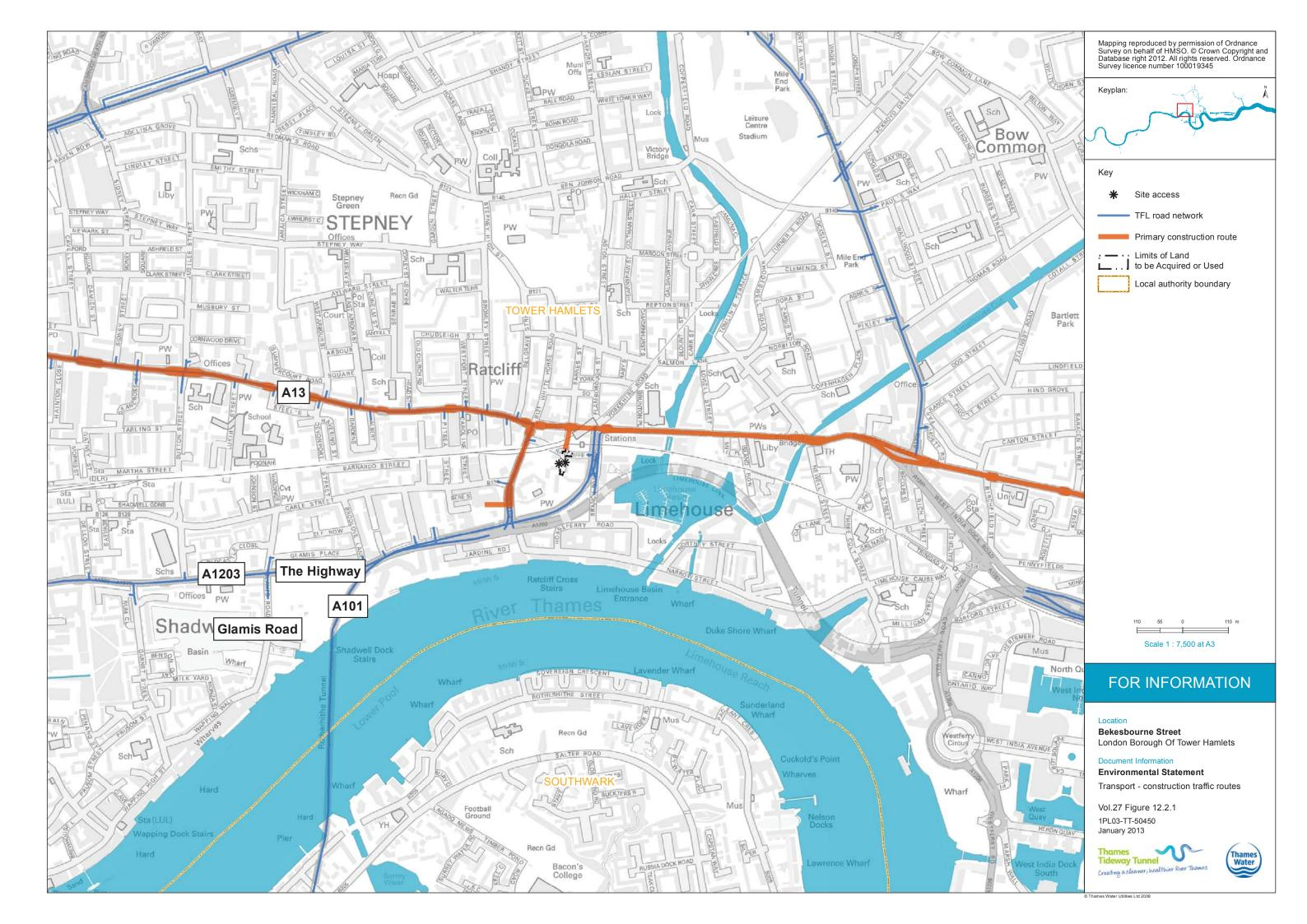


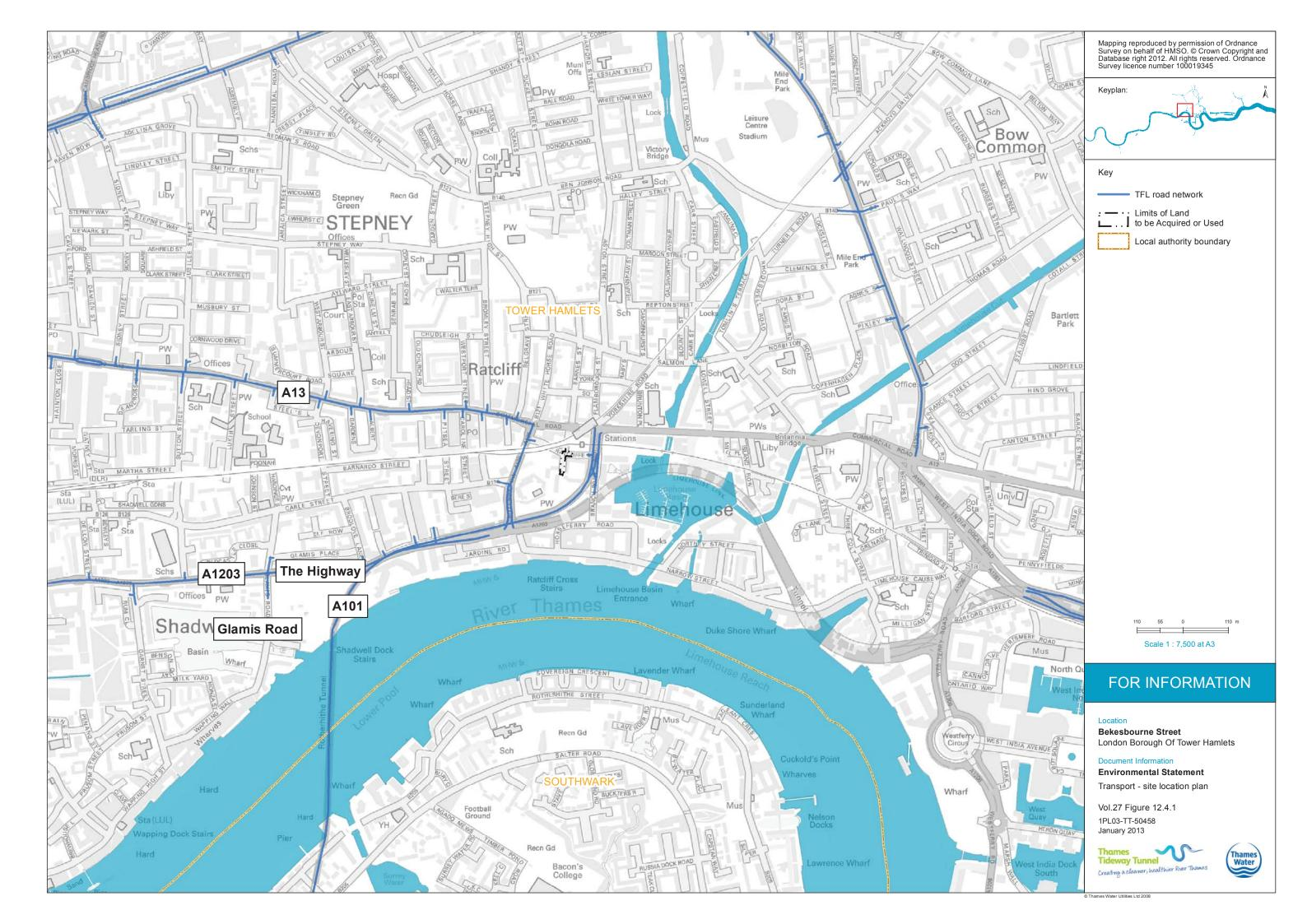


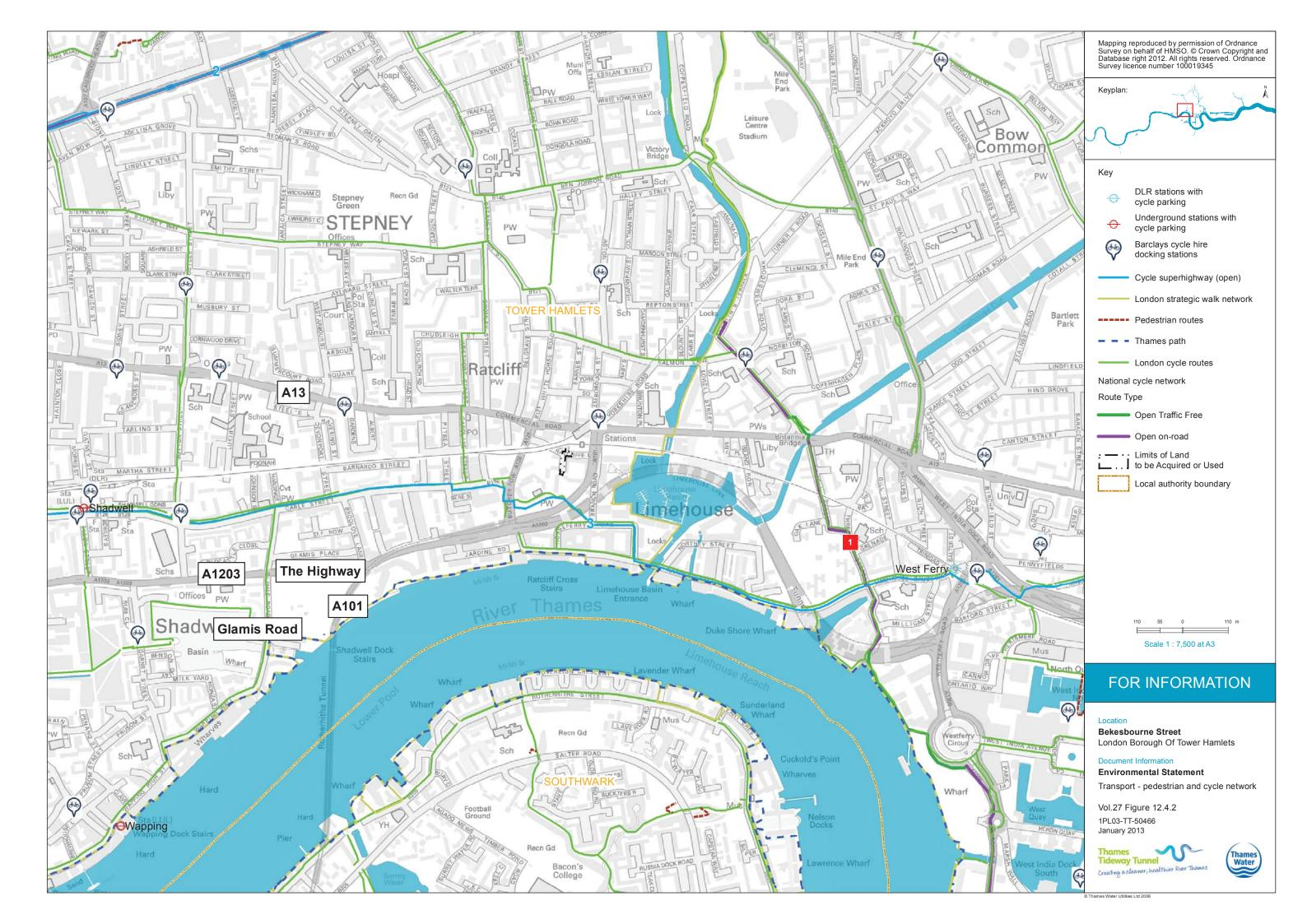


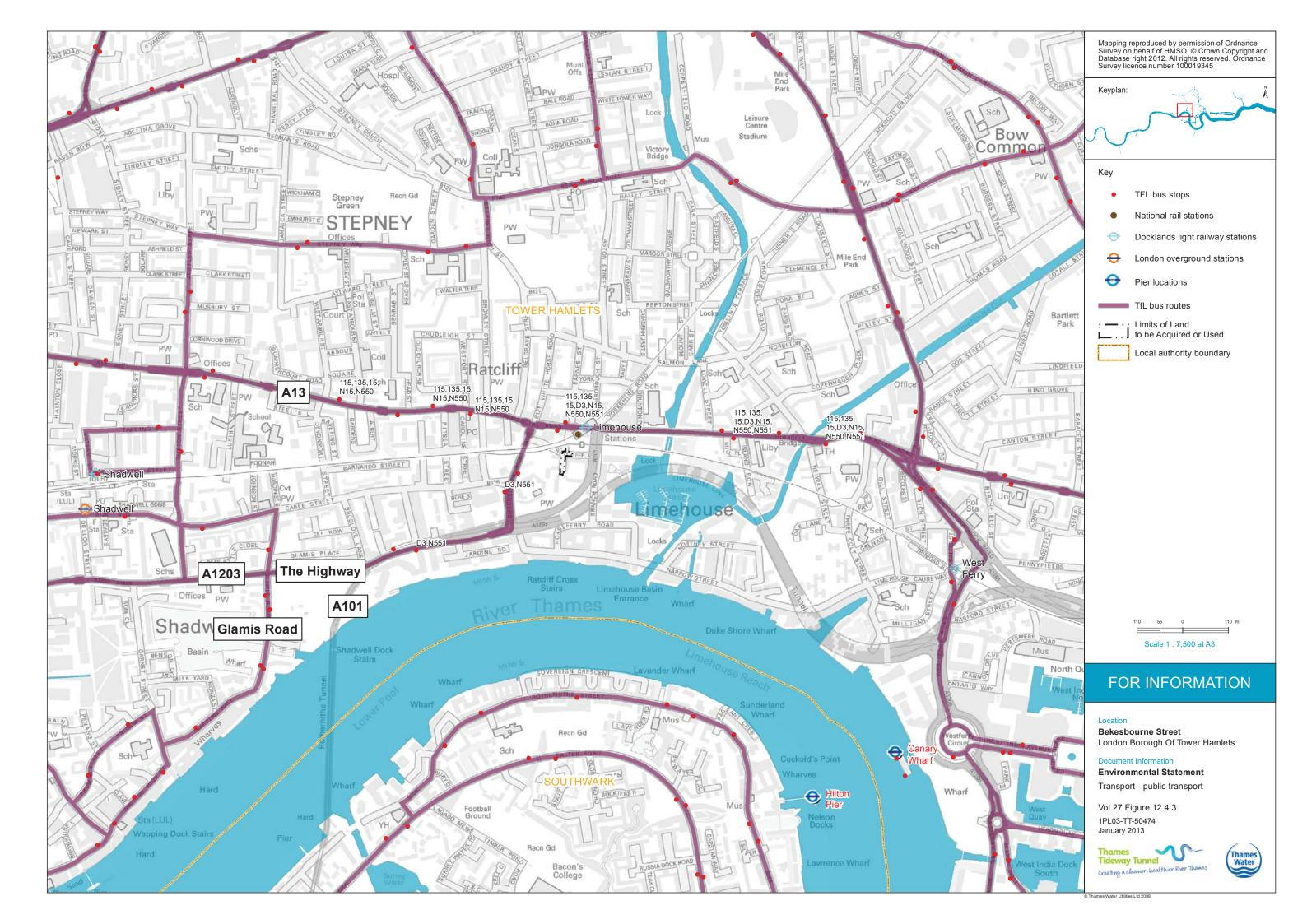


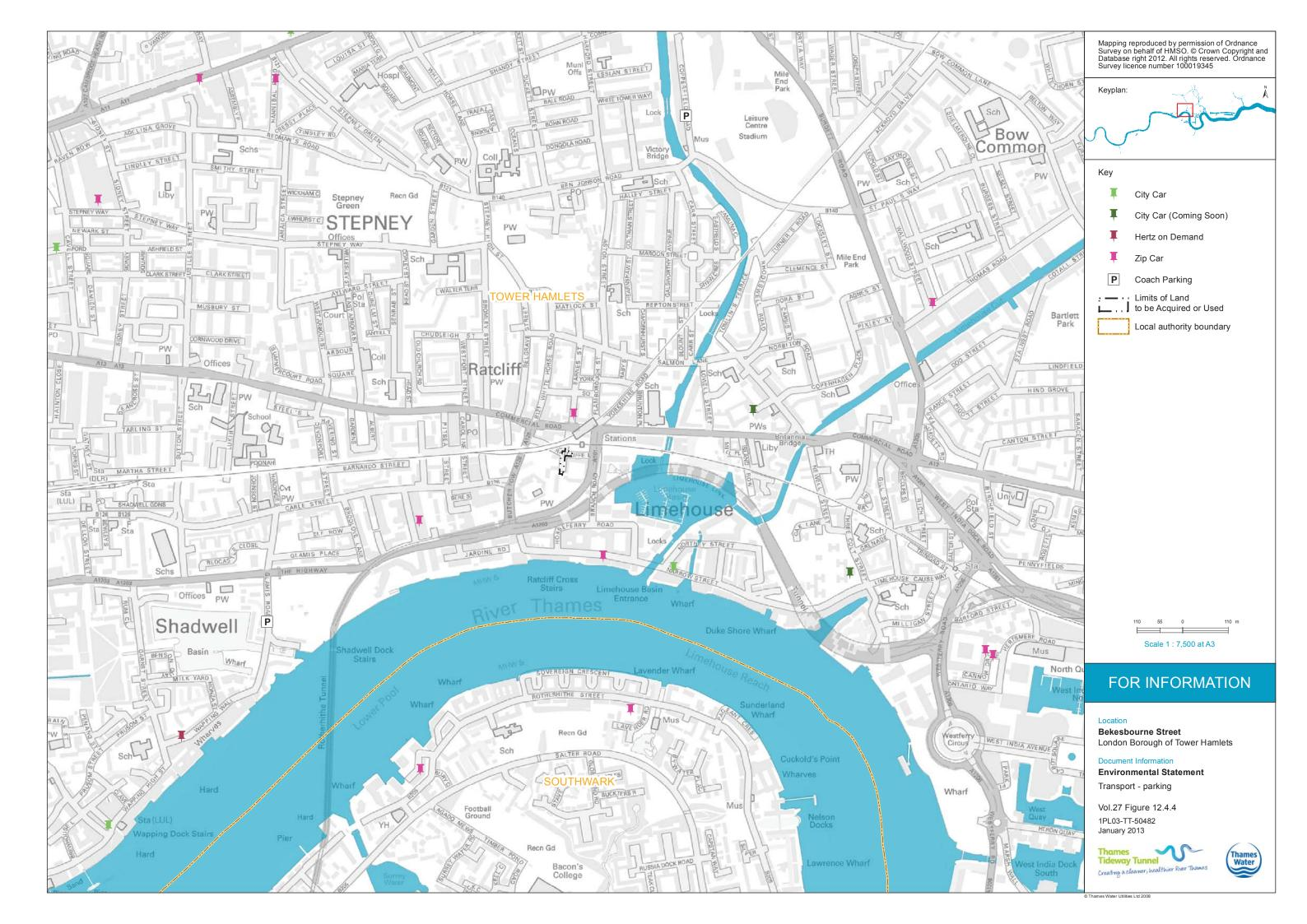


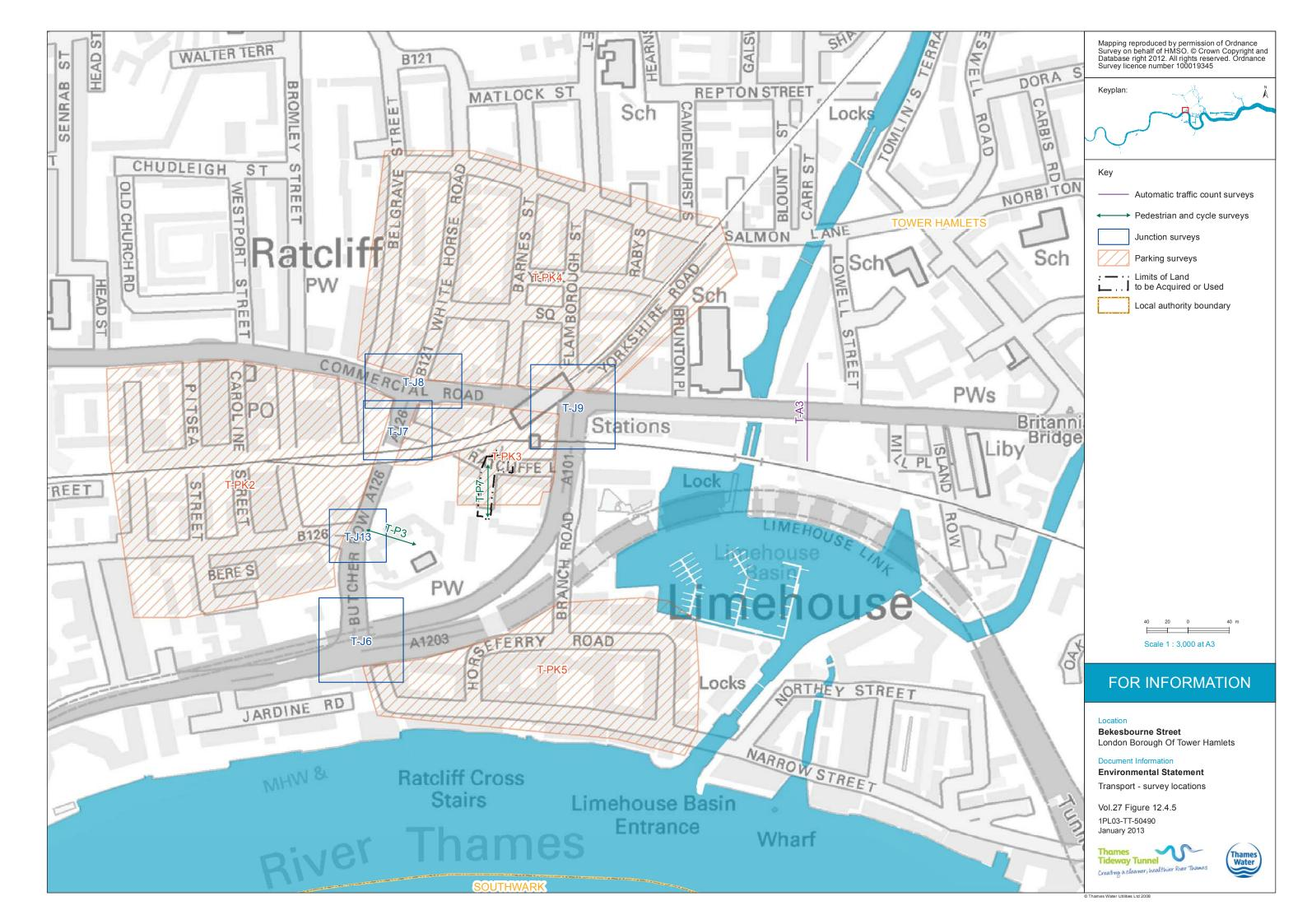


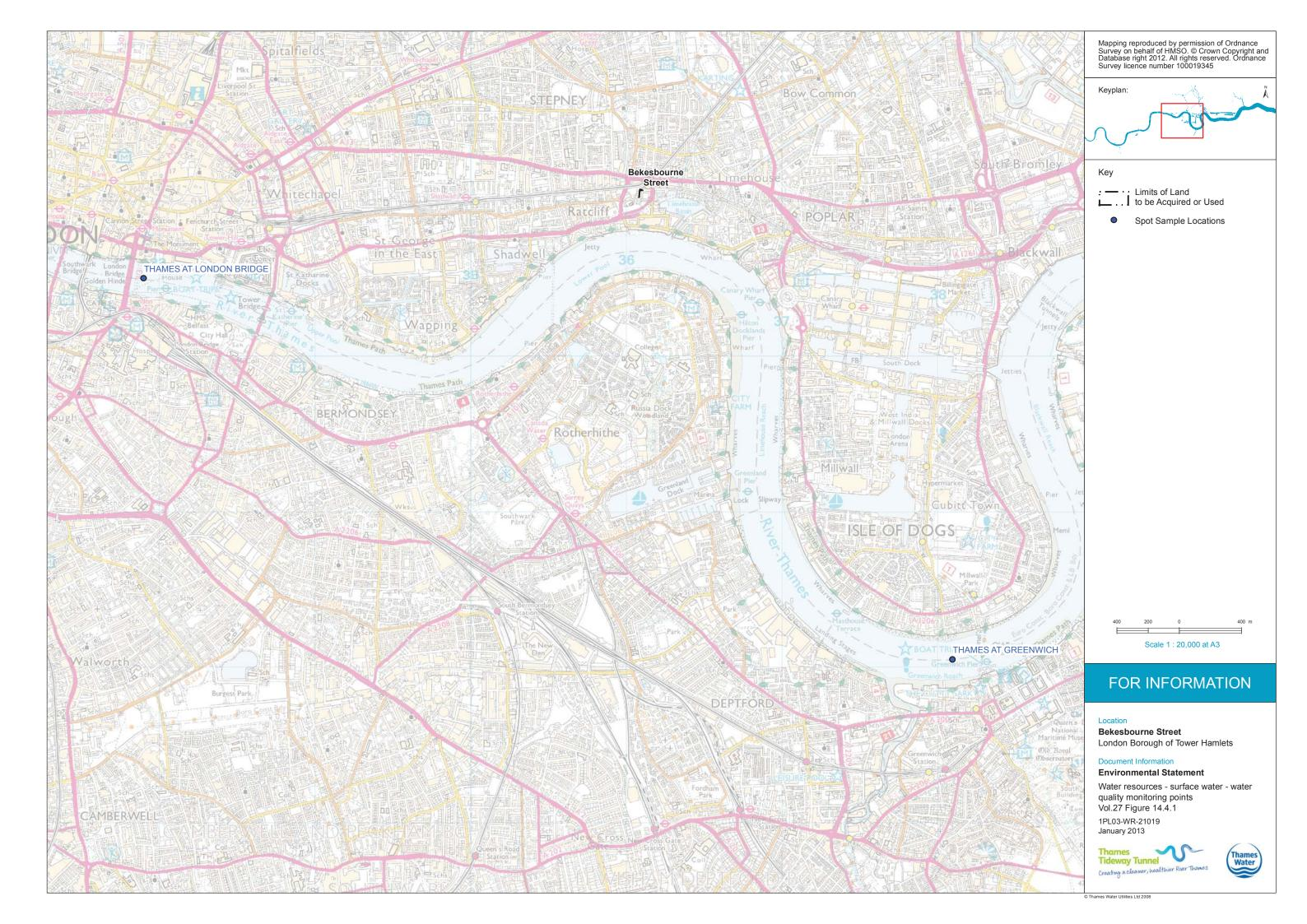


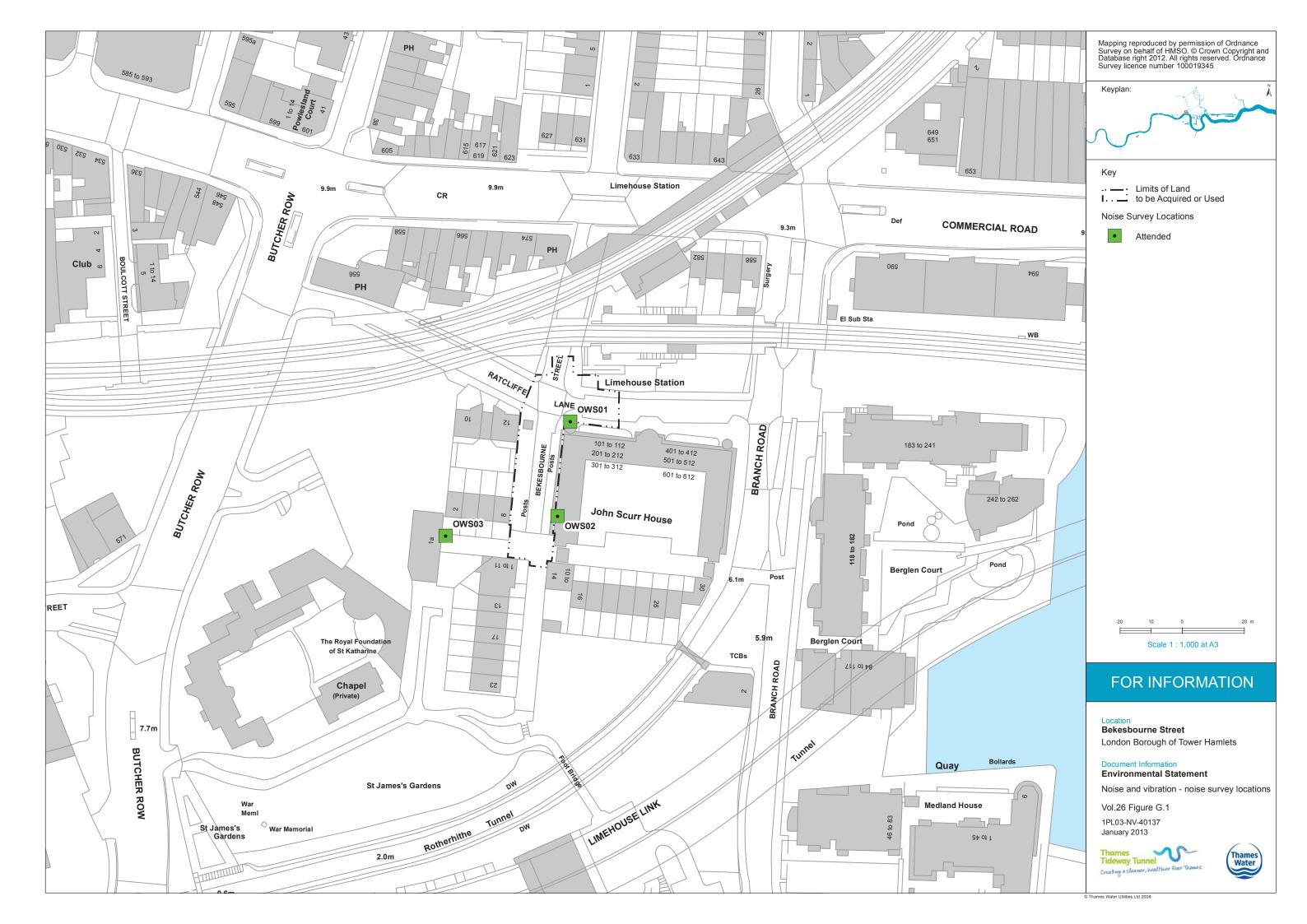















## Copyright notice

Copyright © Thames Water Utilities Limited January 2013. All rights reserved.

Any plans, drawings, designs and materials (materials) submitted by Thames Water Utilities Limited (Thames Water) as part of this application for Development Consent to the Planning Inspectorate are protected by copyright. You may only use this material (including making copies of it) in order to (a) inspect those plans, drawings, designs and materials at a more convenient time or place; or (b) to facilitate the exercise of a right to participate in the pre-examination or examination stages of the application which is available under the Planning Act 2008 and related regulations. Use for any other purpose is prohibited and further copies must not be made without the prior written consent of Thames Water.

### Thames Water Utilities Limited

Clearwater Court, Vastern Road, Reading RG1 8DB

The Thames Water logo and Thames Tideway Tunnel logo are © Thames Water Utilities Limited. All rights reserved.

