Thames Tideway Tunnel Thames Water Utilities Limited

Development Consent Order

Thames Water

September 2014

Thames
Tideway Tunn

Application Reference Number: WWO10001

Lidray Speed

Documents for Certification September 2014

We, Lindsay Speed and Sarah Fairbrother hereby certify that this is a true copy of the environmental statement referred to in Article 61 (1) (f) of the Thames Water Utilities Limited (Thames Tideway Tunnel) Order 2014.

jaran Firbuther

Thames Tideway Tunnel Thames Water Utilities Limited

Application for Development Consent

Application Reference Number: WWO10001

Environmental Statement

Doc Ref: 6.2.22 Volume 22: Earl Pumping Station figures

APFP Regulations 2009: Regulation **5(2)(a)**

Hard copy available in

Box **68** Folder **A** January 2013







Creating a cleaner, healthier River Thames

Thames Tideway Tunnel

Environmental Statement

List of contents

Environmenta	I Statement glossary and abbreviations
Volume 1	Introduction to the Environmental Statement
Volume 2	Environmental assessment methodology
Volume 3	Project-wide effects assessment
Volume 4	Acton Storm Tanks site assessment
Volume 5	Hammersmith Pumping Station site assessment
Volume 6	Barn Elms site assessment
Volume 7	Putney Embankment Foreshore site assessment
Volume 8	Dormay Street site assessment
Volume 9	King George's Park site assessment
Volume 10	Carnwath Road Riverside site assessment
Volume 11	Falconbrook Pumping Station site assessment
Volume 12	Cremorne Wharf Depot site assessment
Volume 13	Chelsea Embankment Foreshore site assessment
Volume 14	Kirtling Street site assessment
Volume 15	Heathwall Pumping Station site assessment
Volume 16	Albert Embankment Foreshore site assessment
Volume 17	Victoria Embankment Foreshore site assessment
Volume 18	Blackfriars Bridge Foreshore site assessment
Volume 19	Shad Thames Pumping Station site assessment
Volume 20	Chambers Wharf site assessment
Volume 21	King Edward Memorial Park Foreshore site assessment
Volume 22	Earl Pumping Station site assessment
Volume 23	Deptford Church Street site assessment
Volume 24	Greenwich Pumping Station site assessment
Volume 25	Abbey Mills Pumping Station site assessment
Volume 26	Beckton Sewage Treatment Works site assessment
Volume 27	Minor works sites assessment

Thames Tideway Tunnel

Environmental Statement

Volume 22 Earl Pumping Station site assessment

List of contents

Section 1	Introduction
Section 2	Site context
Section 3	Proposed development
Section 4	Air quality and odour
Section 5	Ecology – aquatic
Section 6	Ecology – terrestrial
Section 7	Historic environment
Section 8	Land quality
Section 9	Noise and vibration
Section 10	Socio-economics
Section 11	Townscape and visual
Section 12	Transport
Section 13	Water resources – groundwater
Section 14	Water resources – surface water
Section 15	Water resources – flood risk
Section 15	
Section 15	Water resources – flood risk
Section 15 Volume 22 Ear	Water resources – flood risk Pumping Station figures
Section 15 Volume 22 Earl Section 1 Section 2	Water resources – flood risk Pumping Station figures Plans from the Book of Plans
Section 15 Volume 22 Earl Section 1 Section 2	Water resources – flood risk Pumping Station figures Plans from the Book of Plans Environmental impact assessment figures
Section 15 Volume 22 Earl Section 1 Section 2 Volume 22 Earl	Water resources – flood risk Pumping Station figures Plans from the Book of Plans Environmental impact assessment figures Pumping Station appendices
Section 15 Volume 22 Earl Section 1 Section 2 Volume 22 Earl Appendix A	Water resources – flood risk Pumping Station figures Plans from the Book of Plans Environmental impact assessment figures Pumping Station appendices Introduction
Section 15 Volume 22 Earl Section 1 Section 2 Volume 22 Earl Appendix A Appendix B	Water resources – flood risk Pumping Station figures Plans from the Book of Plans Environmental impact assessment figures Pumping Station appendices Introduction Air quality and odour
Section 15 Volume 22 Earl Section 1 Section 2 Volume 22 Earl Appendix A Appendix B Appendix C	Water resources – flood risk Pumping Station figures Plans from the Book of Plans Environmental impact assessment figures Pumping Station appendices Introduction Air quality and odour Ecology - aquatic
Section 15 Volume 22 Earl Section 1 Section 2 Volume 22 Earl Appendix A Appendix B Appendix C Appendix D	Water resources – flood risk Pumping Station figures Plans from the Book of Plans Environmental impact assessment figures Pumping Station appendices Introduction Air quality and odour Ecology - aquatic Ecology – terrestrial
Section 15 Volume 22 Earl Section 1 Section 2 Volume 22 Earl Appendix A Appendix B Appendix C Appendix D Appendix E	Water resources – flood risk Pumping Station figures Plans from the Book of Plans Environmental impact assessment figures Pumping Station appendices Introduction Air quality and odour Ecology - aquatic Ecology – terrestrial Historic environment
Section 15 Volume 22 Earl Section 1 Section 2 Volume 22 Earl Appendix A Appendix B Appendix C Appendix D Appendix E Appendix F	Water resources – flood risk Pumping Station figures Plans from the Book of Plans Environmental impact assessment figures Pumping Station appendices Introduction Air quality and odour Ecology - aquatic Ecology – terrestrial Historic environment Land quality

Appendix J	Transport
Appendix K	Water resources – groundwater
Appendix L	Water resources – surface water
Appendix M	Water resources – flood risk
Appendix N	Development schedule

Thames Tideway Tunnel

Environmental Statement

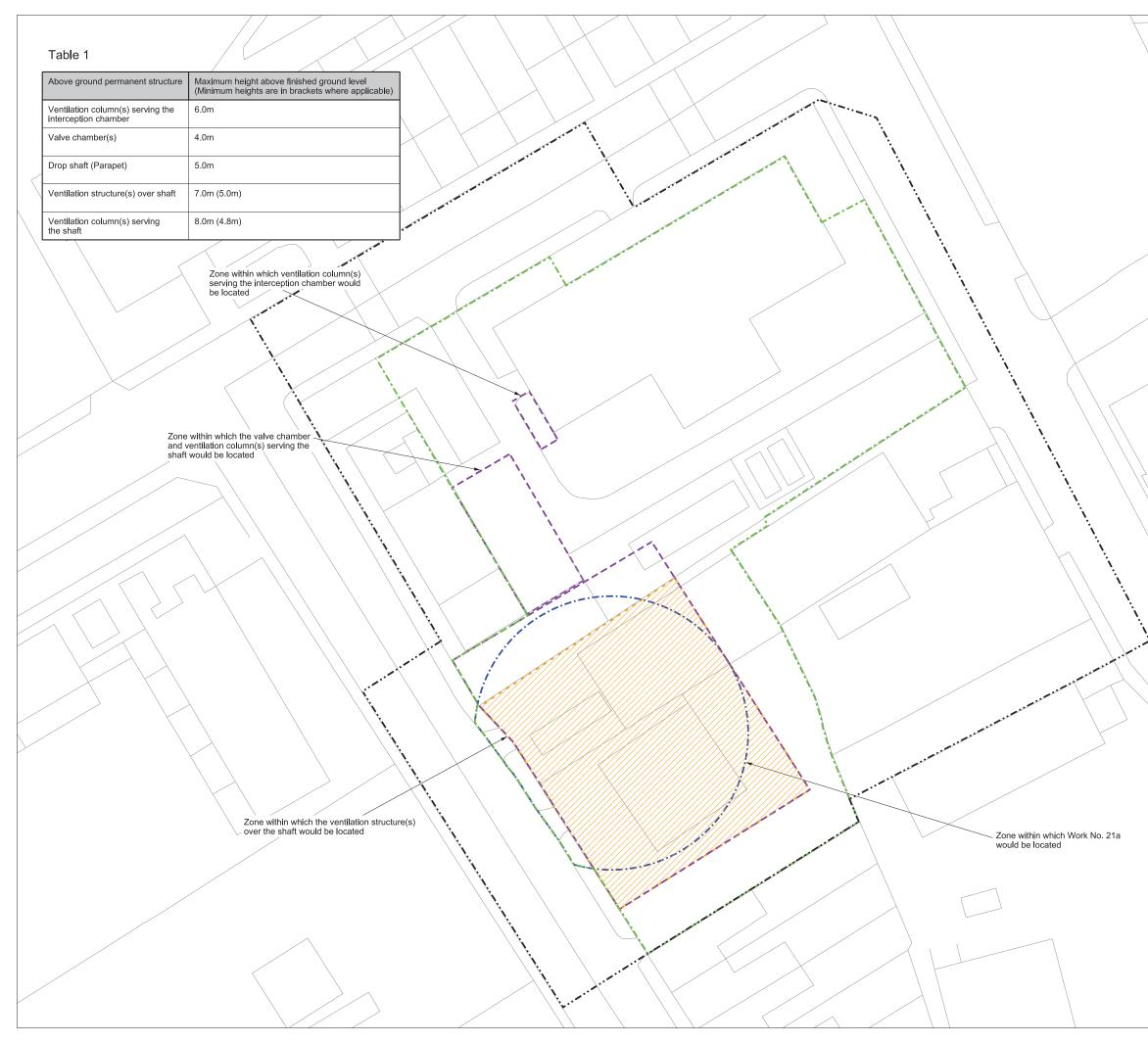
Volume 22 Earl Pumping Station figures

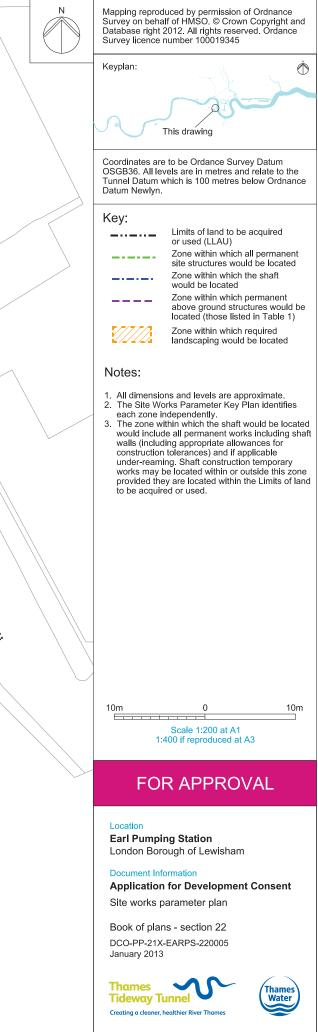
List of contents

Section 1: Plans from the Book of Plans	
Site works parameter plan	
Demolition and site clearance plan	
Access plan	
Proposed landscape plan	
Construction phases - phase 1	
Construction phases - phase 2	
Transport – existing highway layout	
Transport - highway layout during construction phase 1	
Transport - highway layout during construction phase 2	
Transport - permanent highway layout	
Section 2: Environmental impact assessment figures	
Site location plan	Vol 22 Figure 2.1.1
Land use	Vol 22 Figure 2.1.2
Environmental setting	Vol 22 Figure 2.1.3
Base case and cumulative development projects	Vol 22 Figure 3.5.1
Air quality and odour - air quality monitoring sites	Vol 22 Figure 4.4.1
Air quality and odour - H2S monitoring locations	Vol 22 Figure 4.4.2
Air quality and odour - modelled air quality receptors	Vol 22 Figure 4.4.3
Air quality and odour - annual mean NO2 for 2010 baseline	Vol 22 Figure 4.5.1
Air quality and odour - annual mean NO2 for peak construction year base case	Vol 22 Figure 4.5.2
Air quality and odour - annual mean NO2 for peak construction year	
development case	Vol 22 Figure 4.5.3
Air quality and odour - annual mean NO2 Impact for peak construction year	Vol 22 Figure 4.5.4
Air quality and odour - annual mean PM10 for 2010 baseline	Vol 22 Figure 4.5.5
Air quality and odour - annual mean PM10 for peak construction year base	
case	Vol 22 Figure 4.5.6
Air quality and odour - annual mean PM10 for peak construction year	
development case	Vol 22 Figure 4.5.7
Air quality and odour - annual mean PM10 Impact for peak construction year	Vol 22 Figure 4.5.8
Terrestrial ecology - designated sites	Vol 22 Figure 6.4.1
Terrestrial ecology - Phase 1 Habitat Survey	Vol 22 Figure 6.4.2
Terrestrial ecology - invasive plant survey	Vol 22 Figure 6.4.3
Historic environment - historic environment features map	Vol 22 Figure 7.4.1
Noise and vibration - receptor locations	Vol 22 Figure 9.4.1
Socio-economics - context plan	Vol 22 Figure 10.4.1

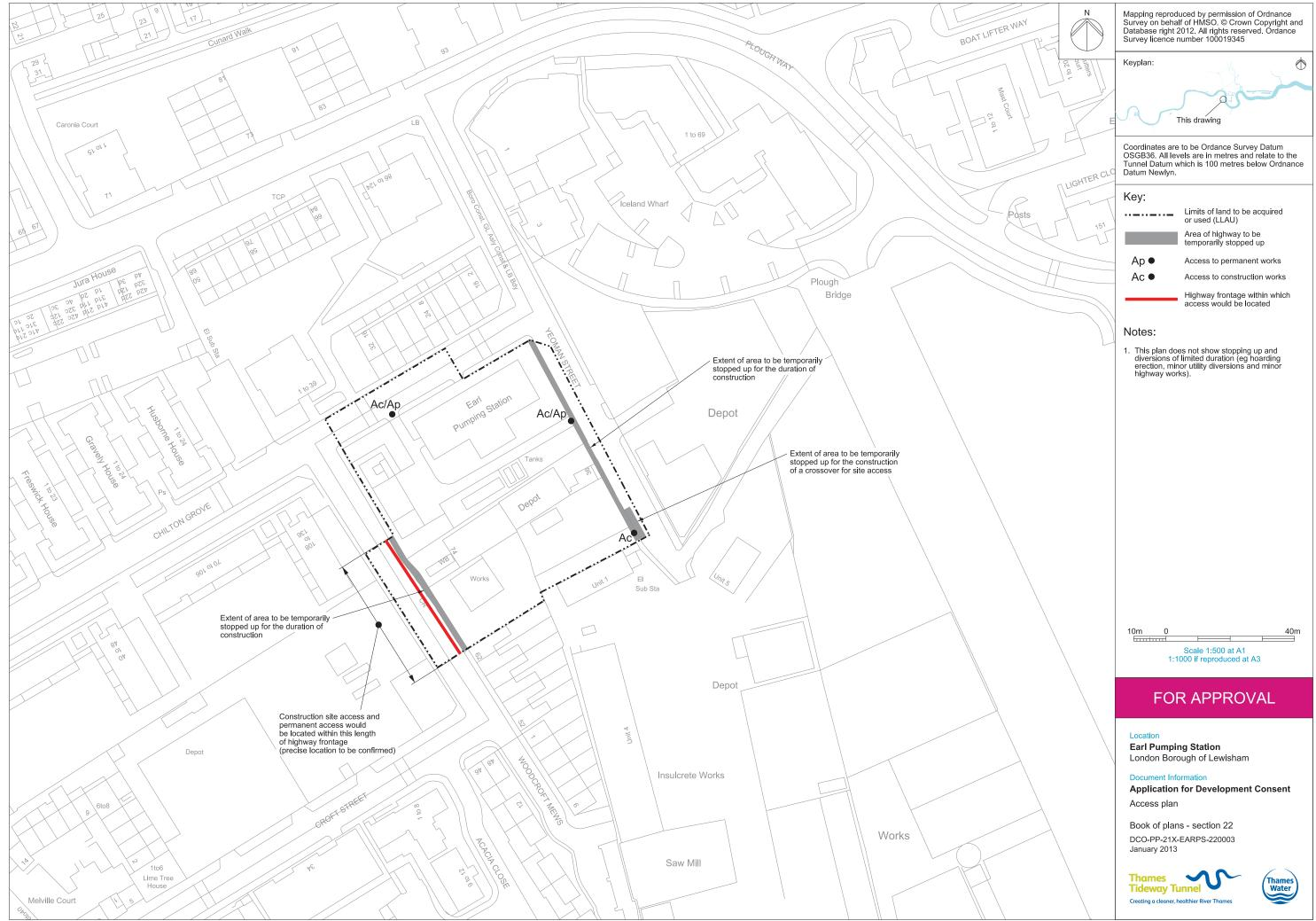
Townscape and visual - Development pattern and scale	Vol 22 Figure 11.4.1
Townscape and visual - Aerial photo showing pattern of vegetation	Vol 22 Figure 11.4.2
Townscape and visual - Open spaces	Vol 22 Figure 11.4.3
Townscape and visual - Transport routes	Vol 22 Figure 11.4.4
Townscape and visual - Townscape character areas	Vol 22 Figure 11.4.5
Townscape and visual – Viewpoints	Vol 22 Figure 11.4.6
Townscape and visual – Viewpoint 1.6 Operational phase verifiable	
photomontage	Vol 22 Figure 11.6.1
Construction Traffic Routes	Vol 22 Figure 12.2.1
Site Location Plan	Vol 22 Figure 12.4.1
Pedestrian and Cycle Network	Vol 22 Figure 12.4.2
Public Transport	Vol 22 Figure 12.4.3
Parking	Vol 22 Figure 12.4.4
Survey Locations	Vol 22 Figure 12.4.5
Baseline, Construction and Development case traffic flow (AM peak hour)	Vol 22 Figure 12.4.6
Baseline, Construction and Development case traffic flow (PM peak hour)	Vol 22 Figure 12.4.7
Water resources - groundwater - superficial geology	Vol 22 Figure 13.4.1
Water resources - groundwater - solid geology	Vol 22 Figure 13.4.2
Water resources - groundwater - monitoring locations	Vol 22 Figure 13.4.3
Water resources - groundwater - regional groundwater hydrograph	Vol 22 Figure 13.4.4
Water resources - surface water - water quality monitoring points	Vol 22 Figure 14.4.1
Flood risk – EA flood zones	Vol 22 Figure 15.3.1
Land quality - potentially contaminating land-uses	Vol 22 Figure F.1.1
Land quality - borehole locations	Vol 22 Figure F.1.2
Land quality - hazard and waste sites	Vol 22 Figure F.1.3
Noise and vibration - noise survey locations	Vol 22 Figure G.1.

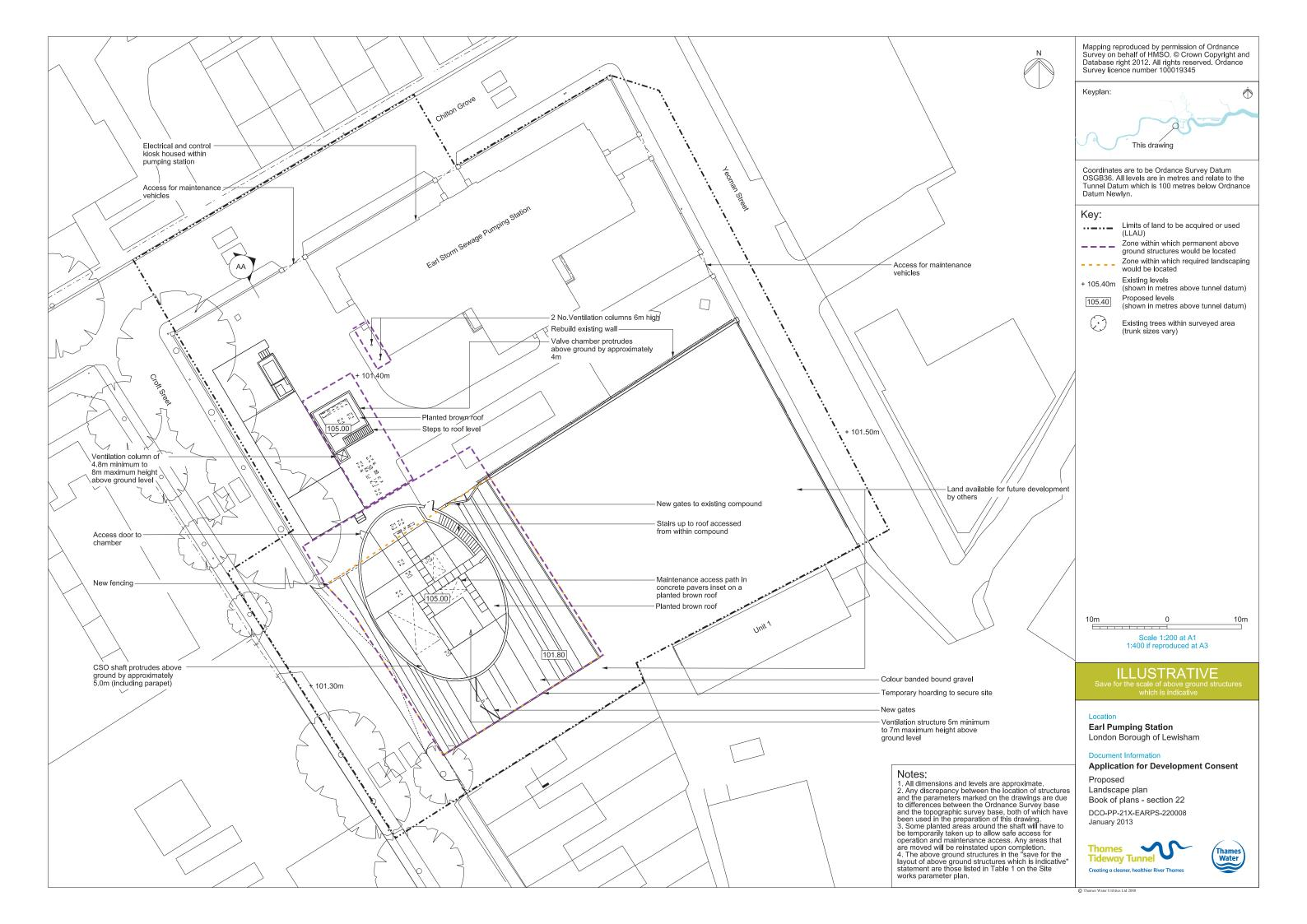
1 Plans from the Book of Plans

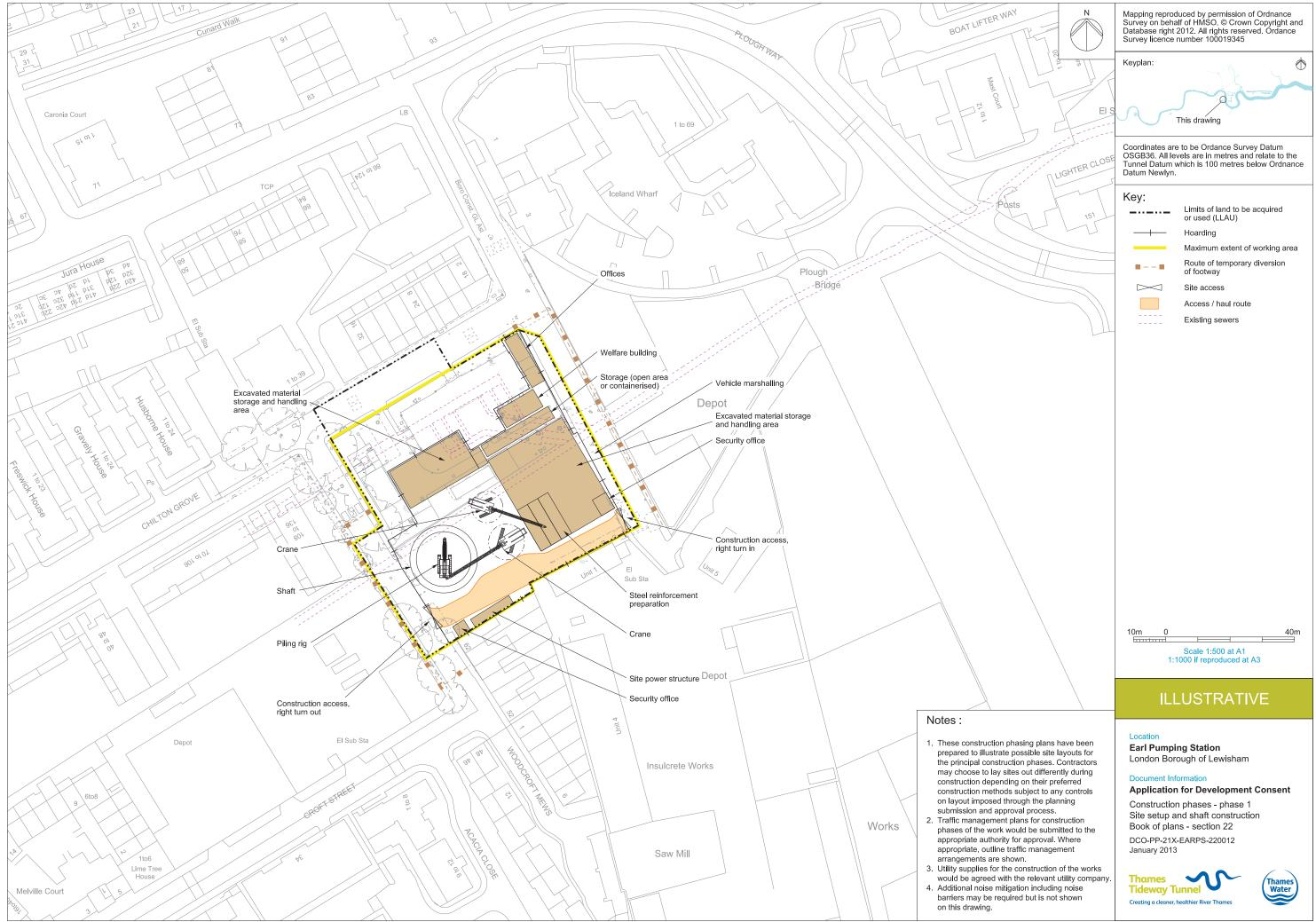


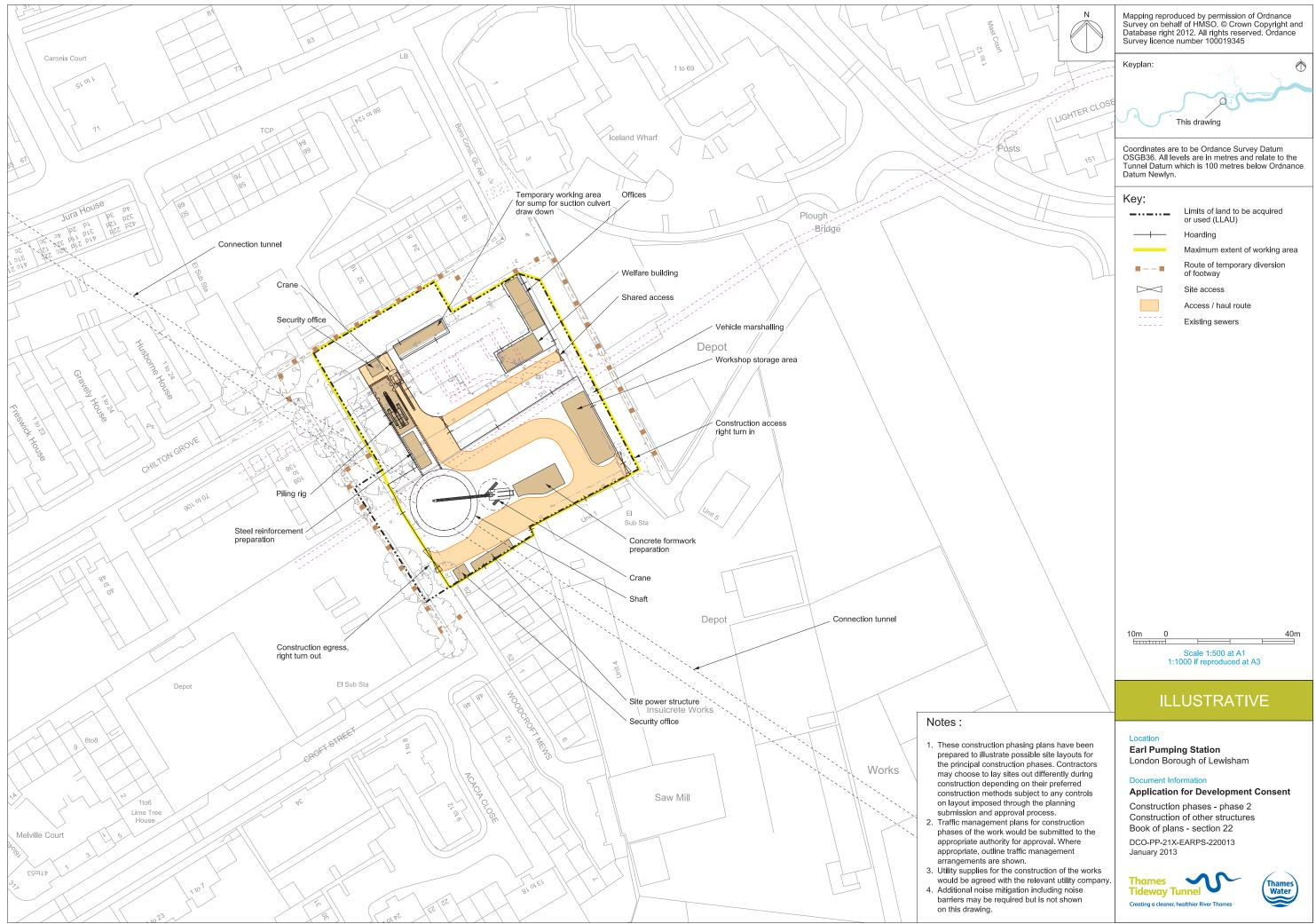


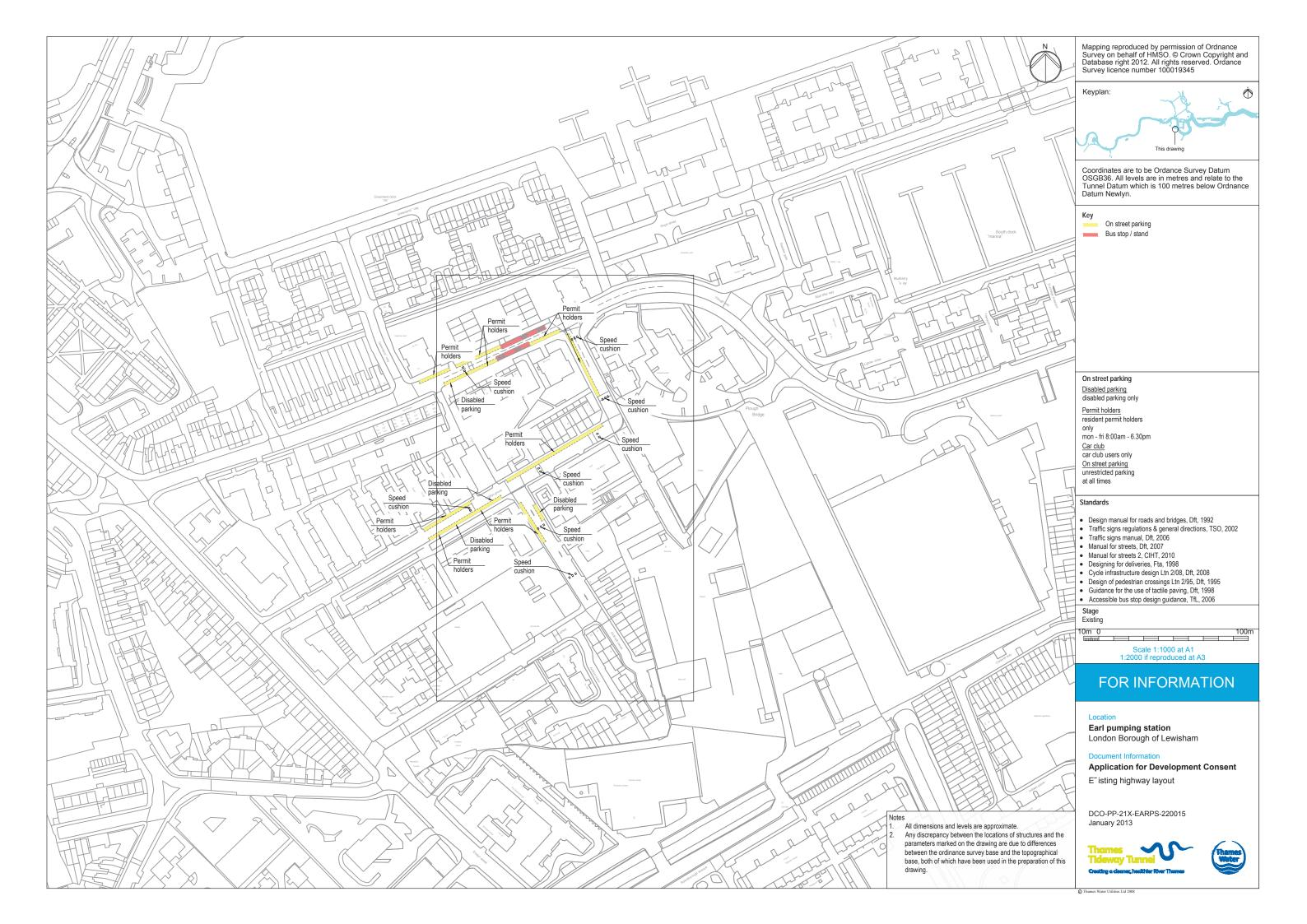


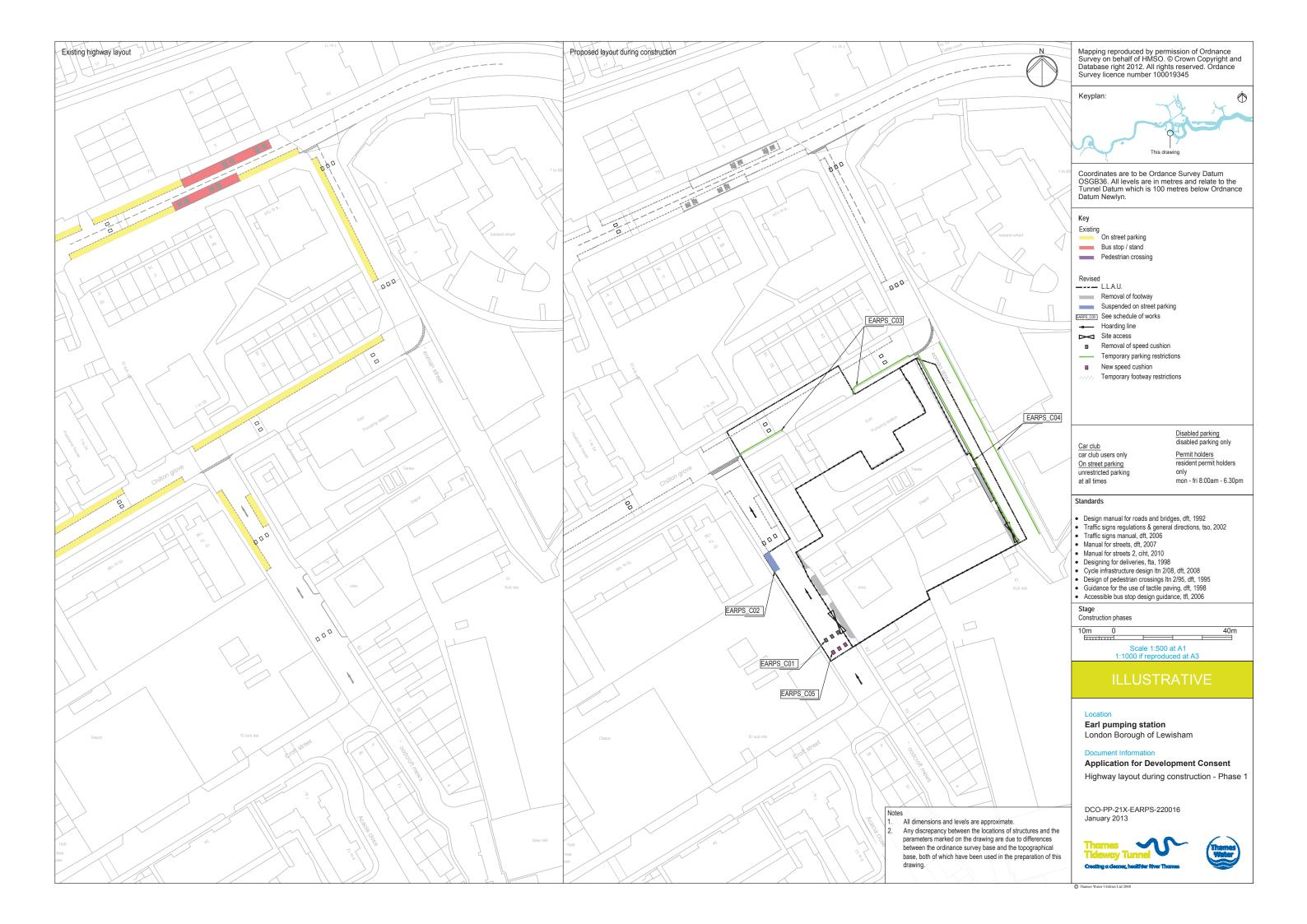


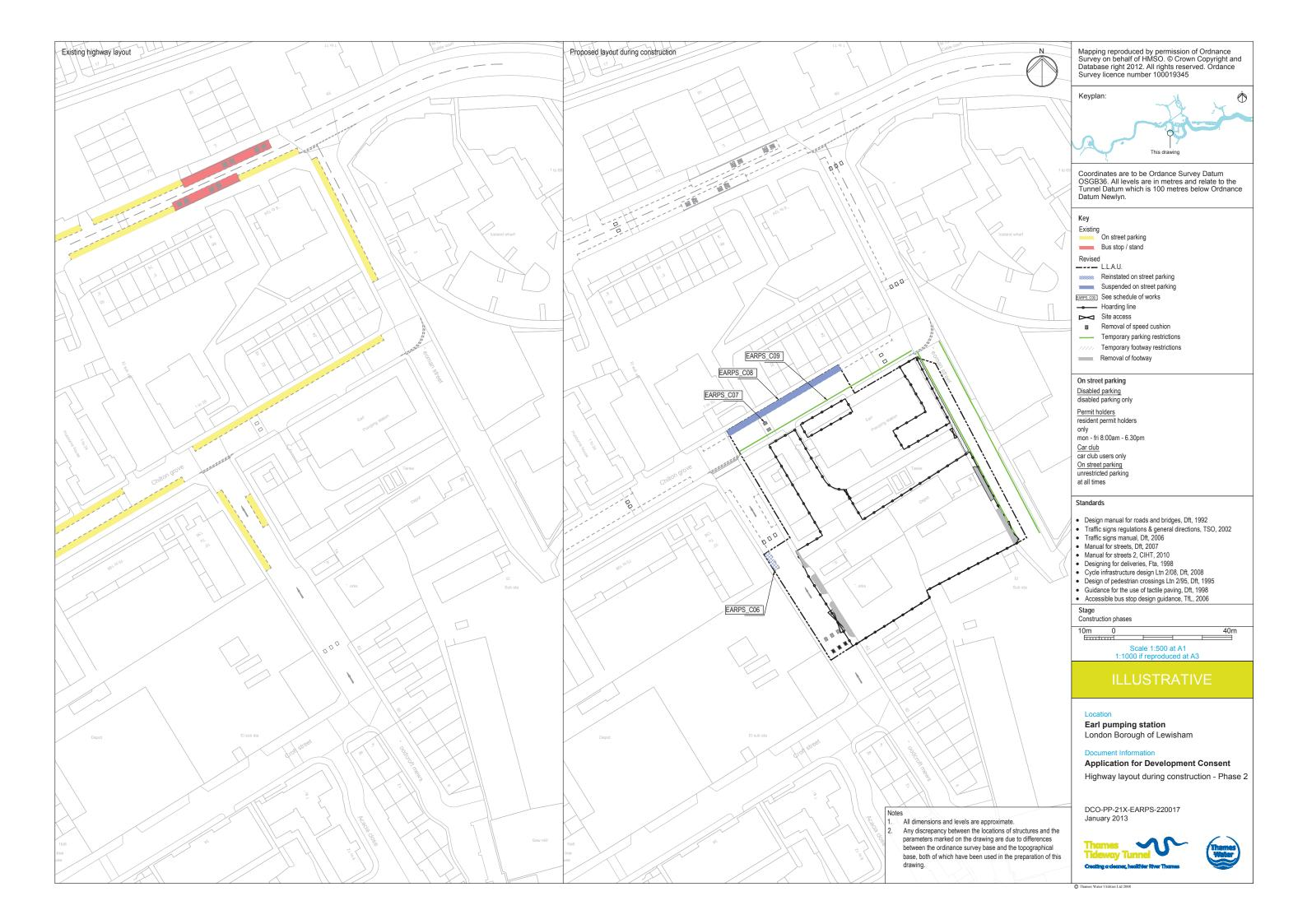


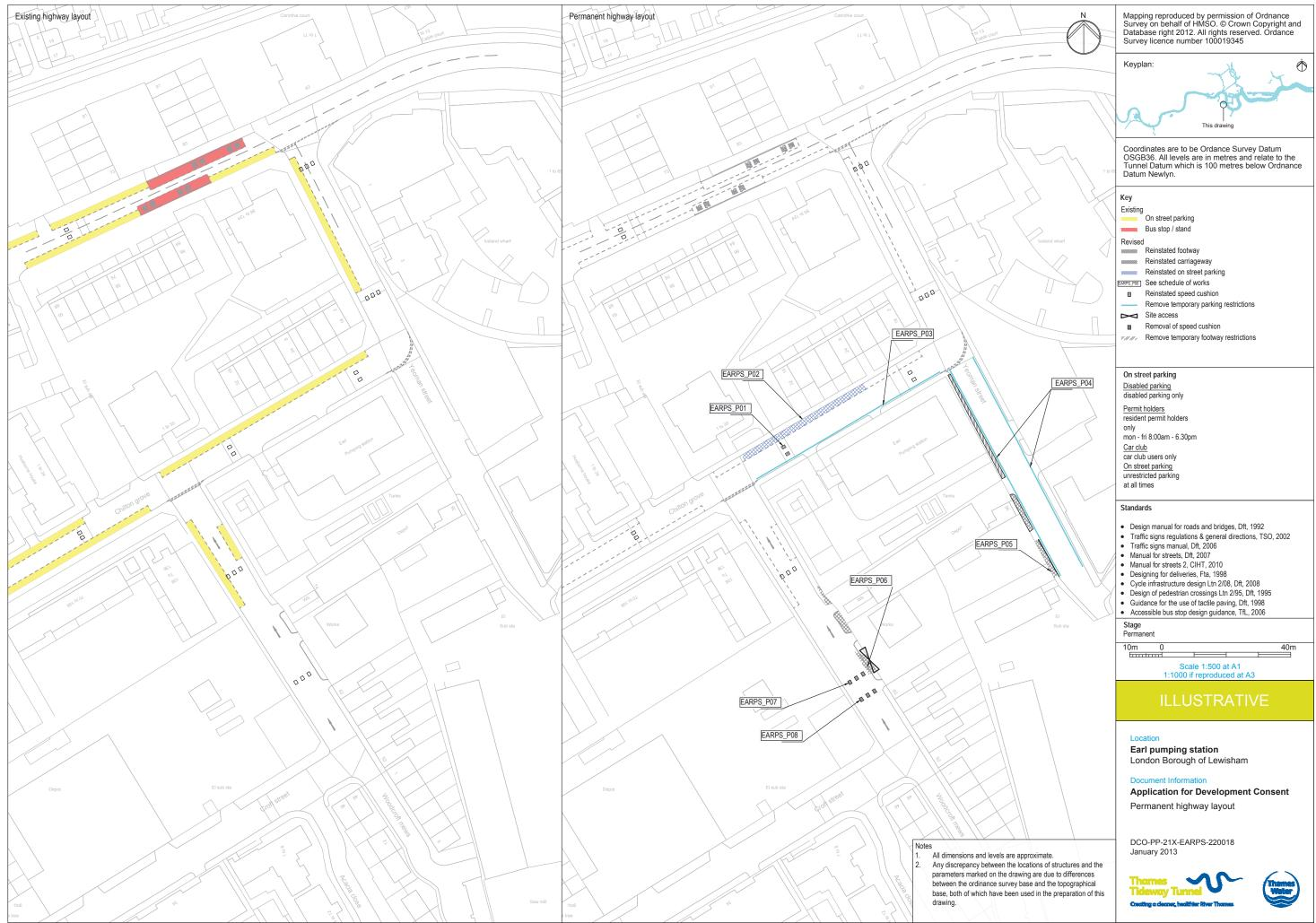






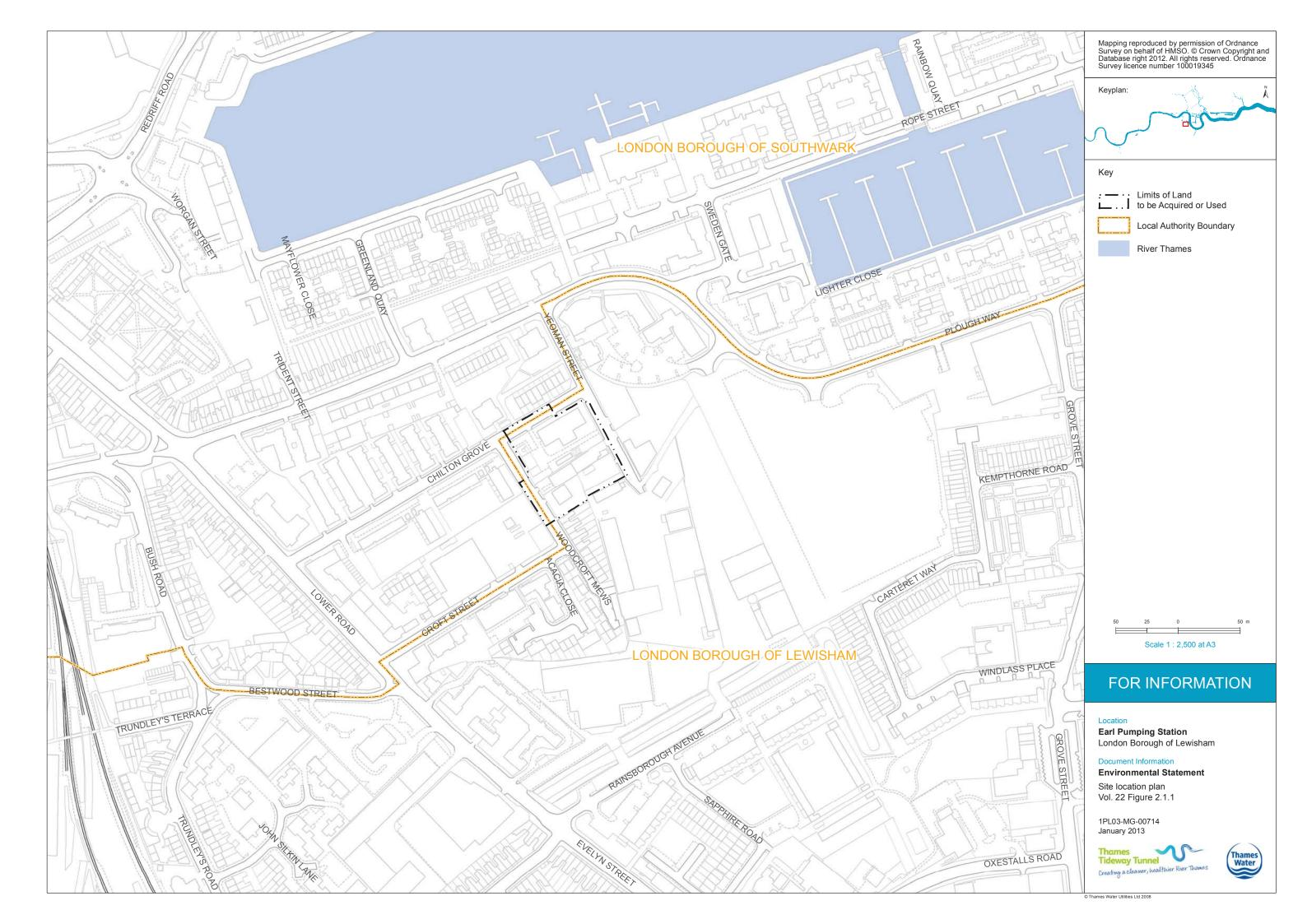




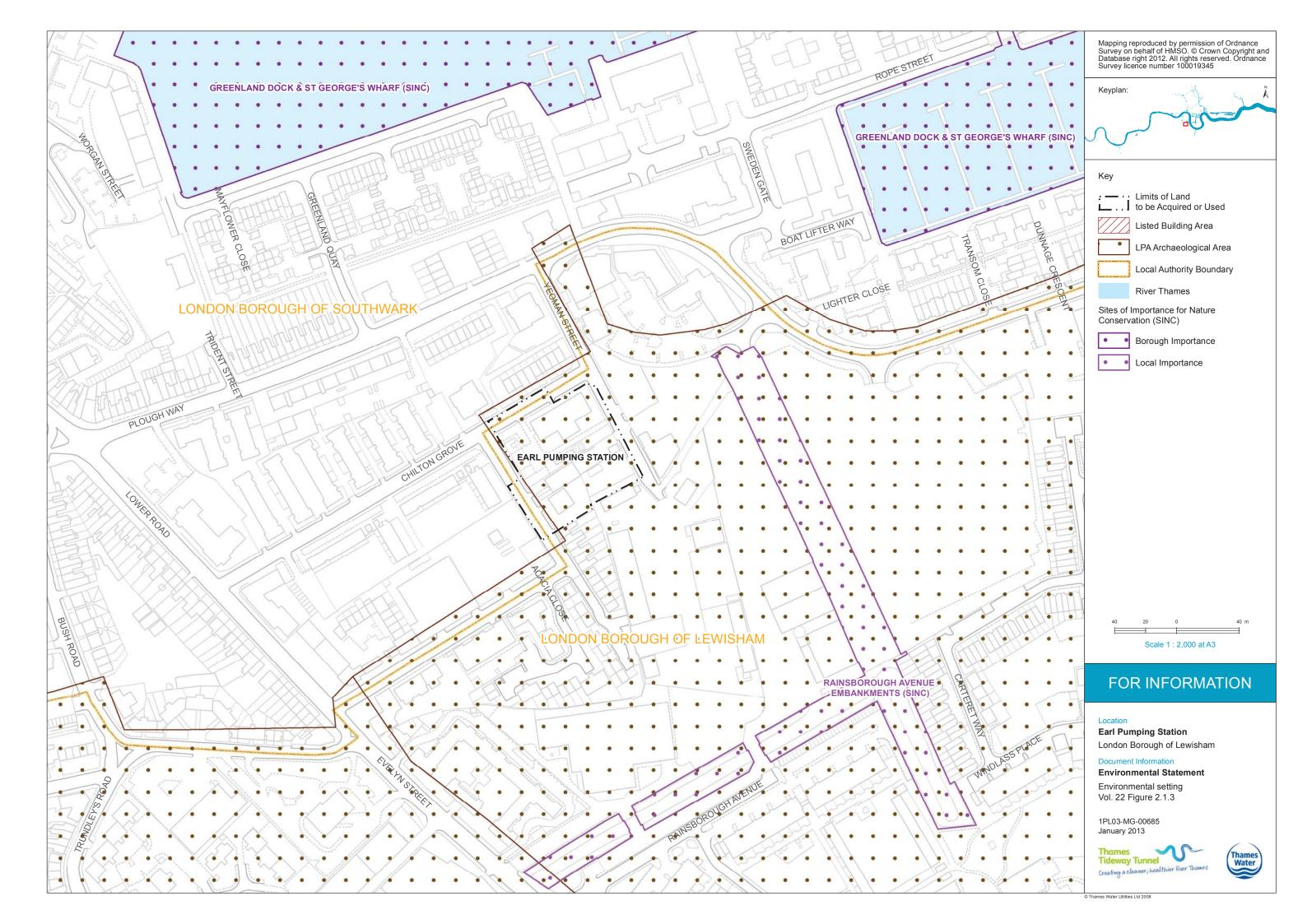


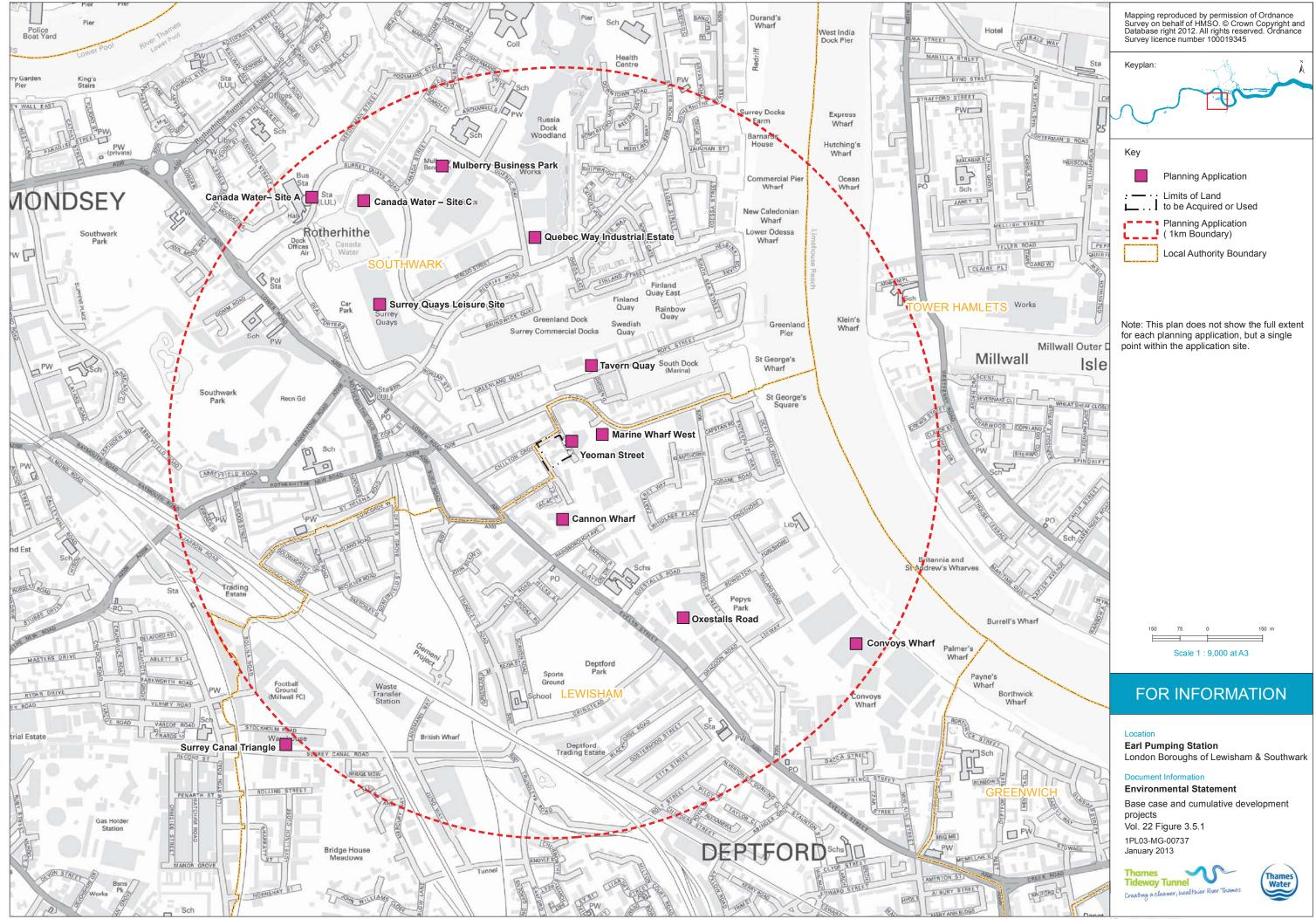
O Thames Water Utilities Ltd 2008

2 Environmental impact assessment figures

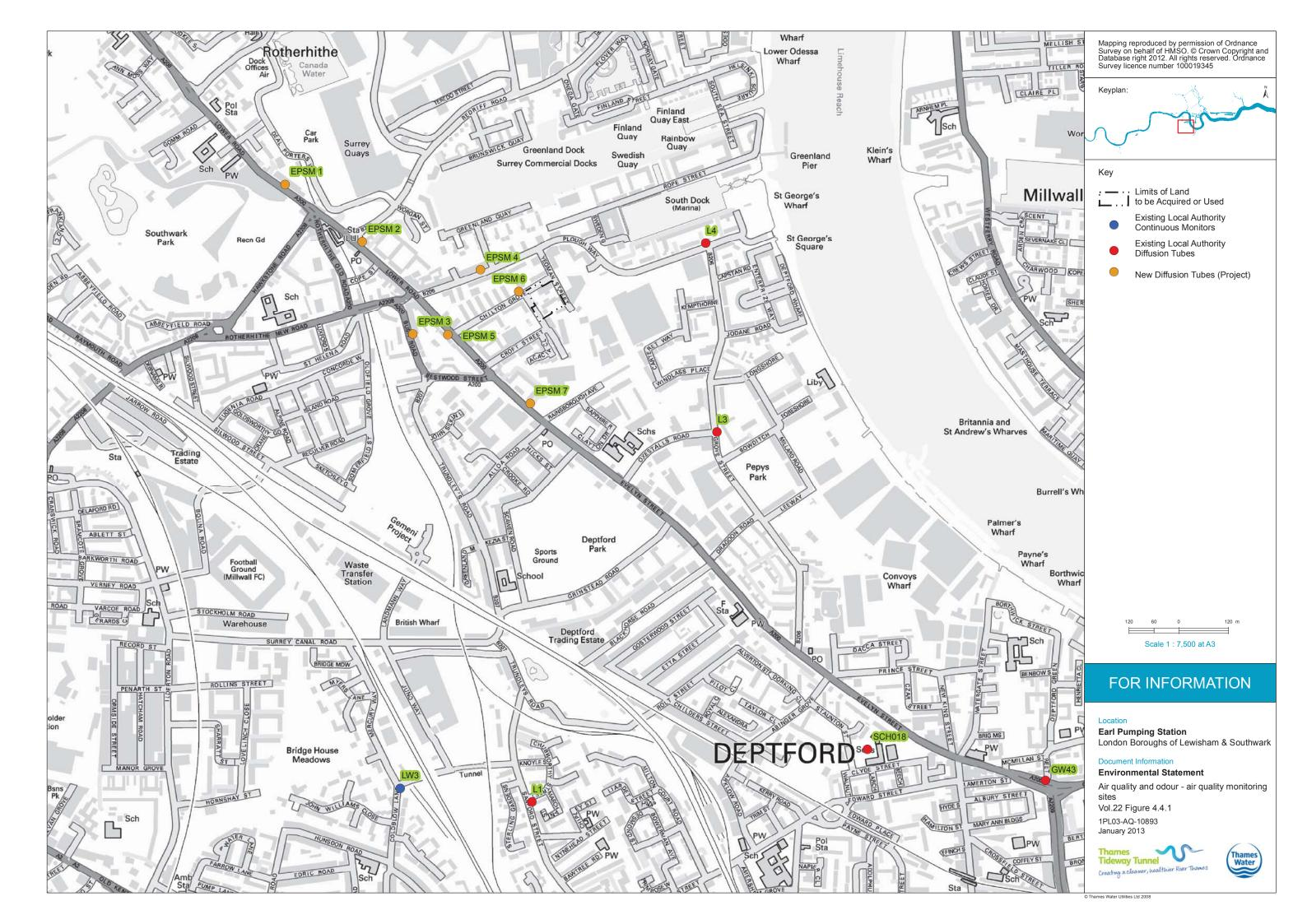






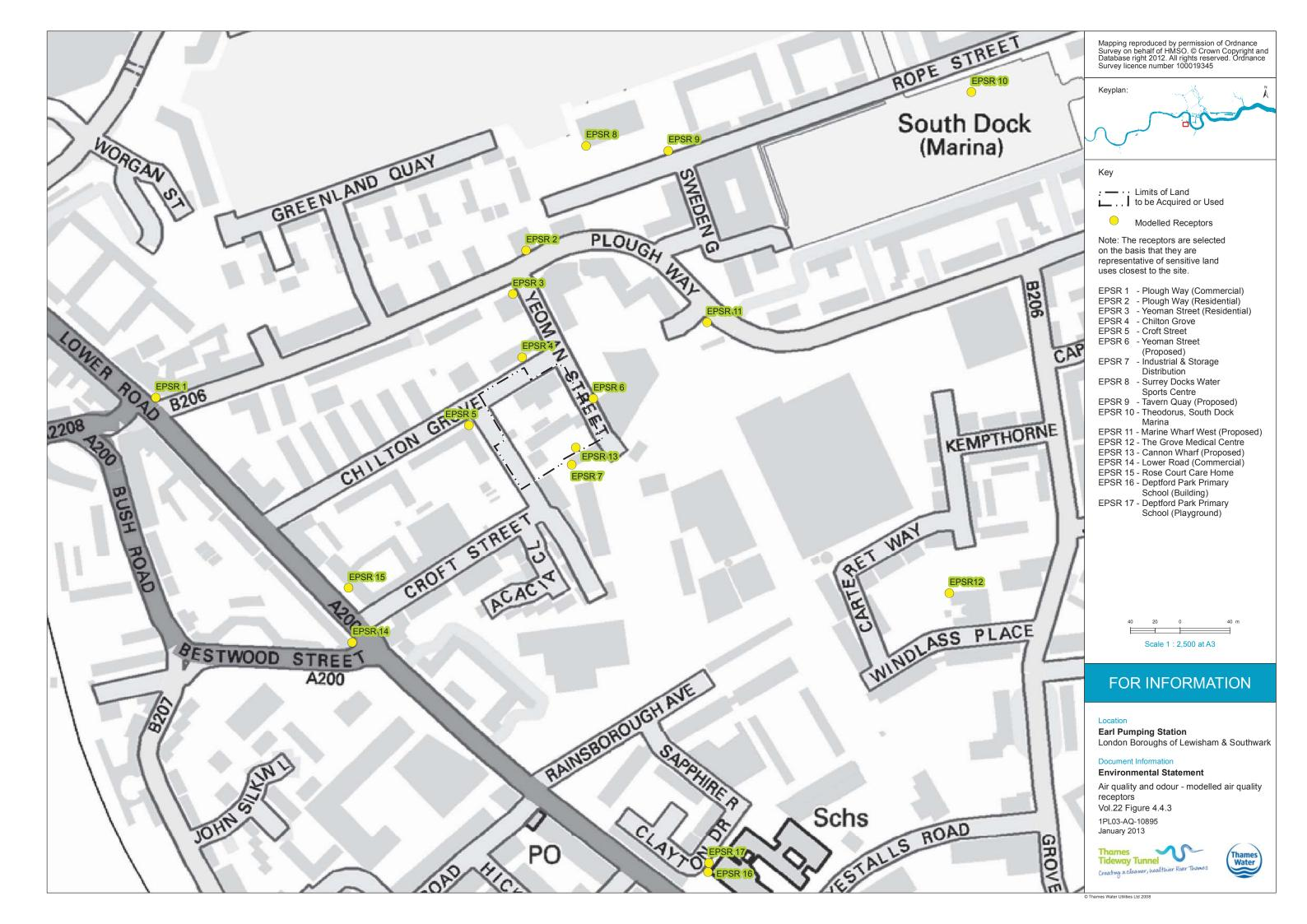


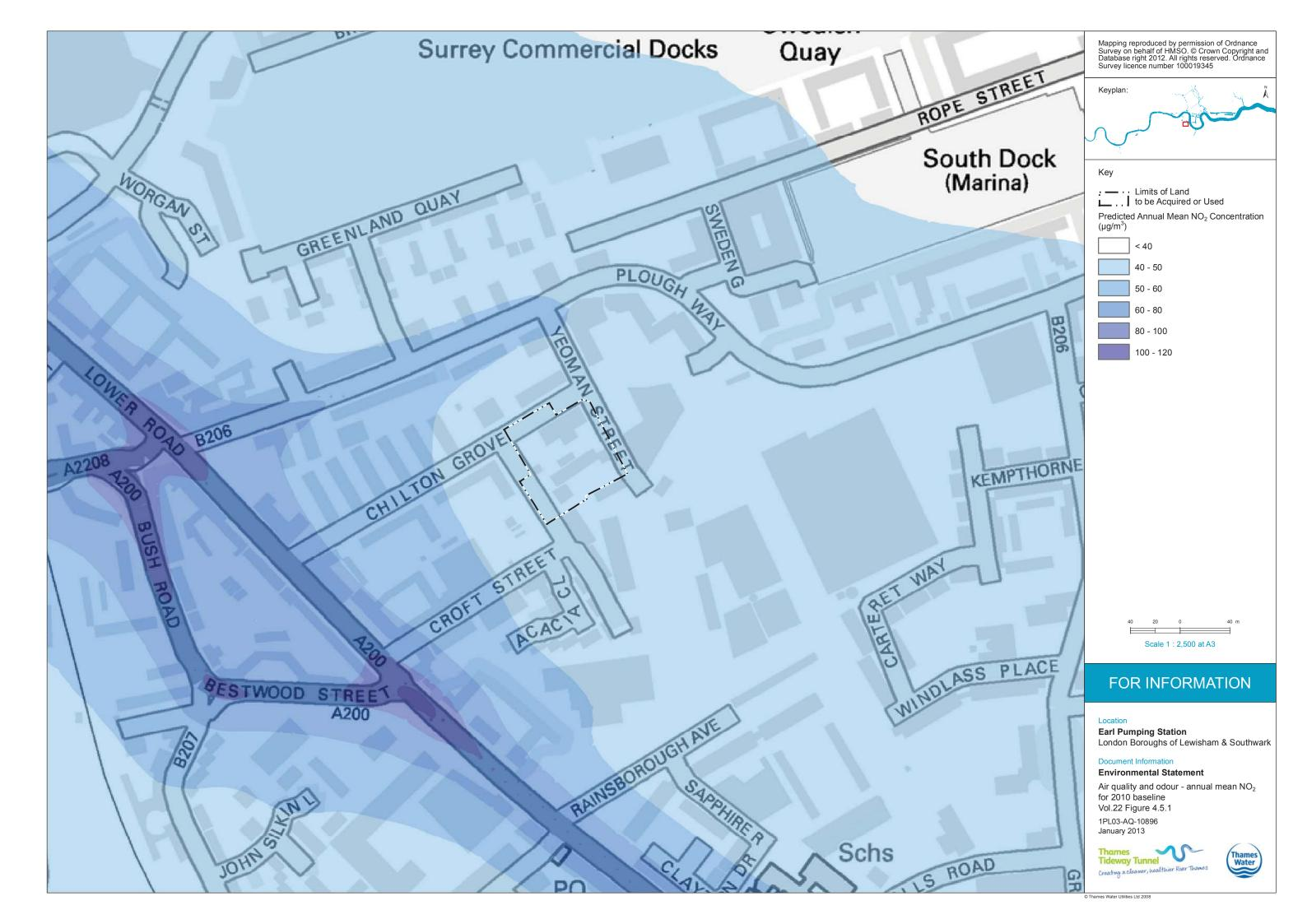
Thames Water Utilities Ltd 200

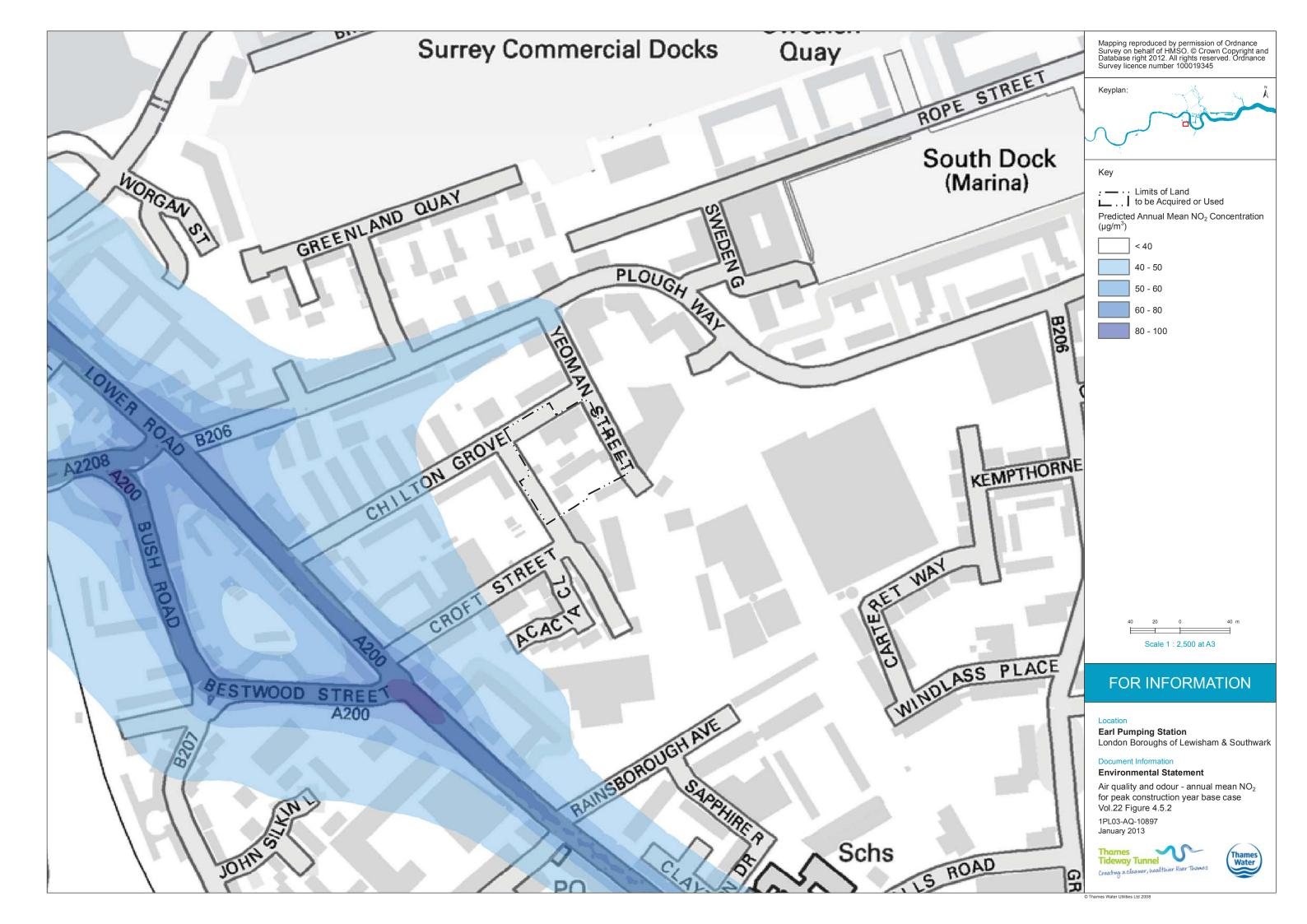


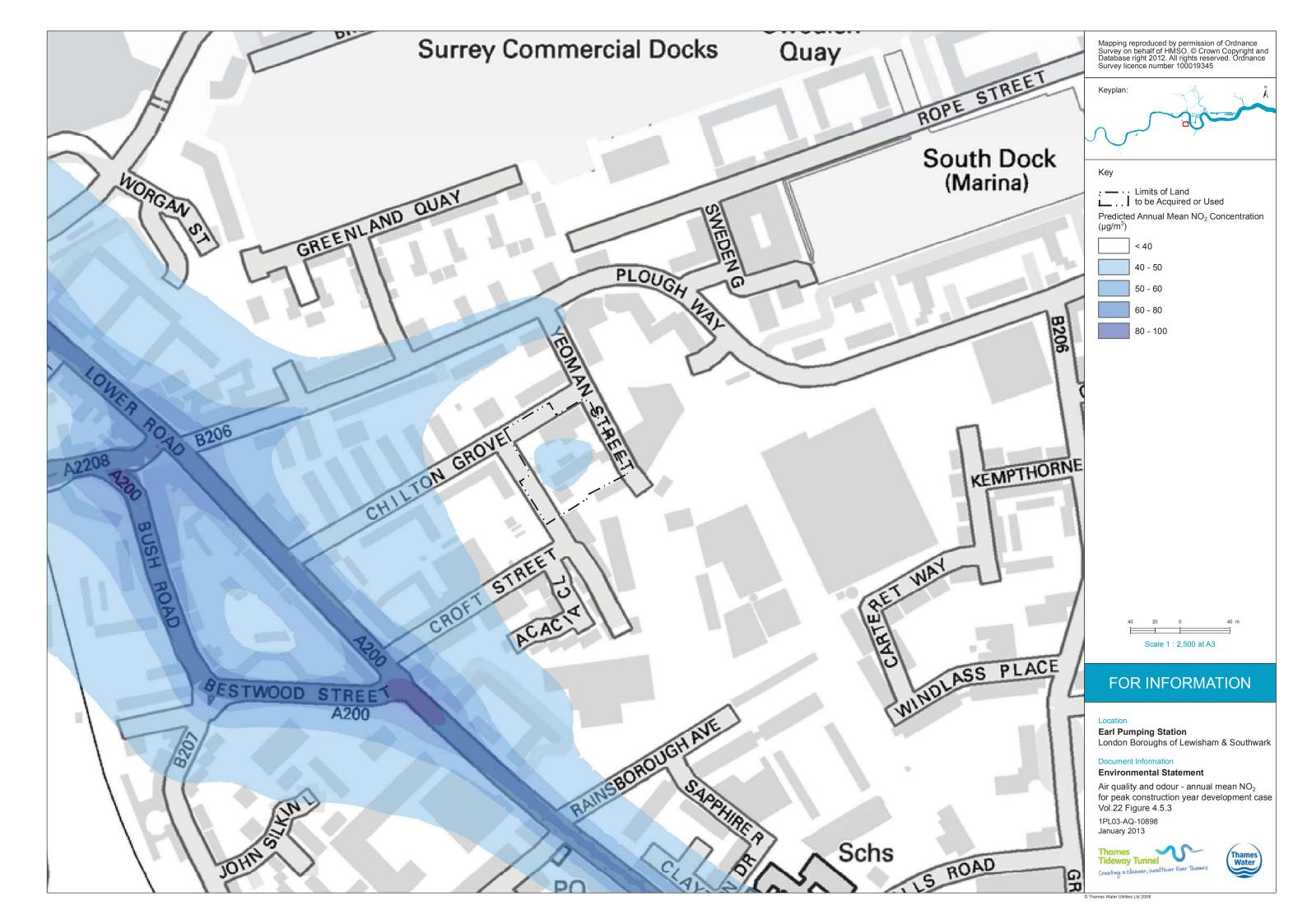


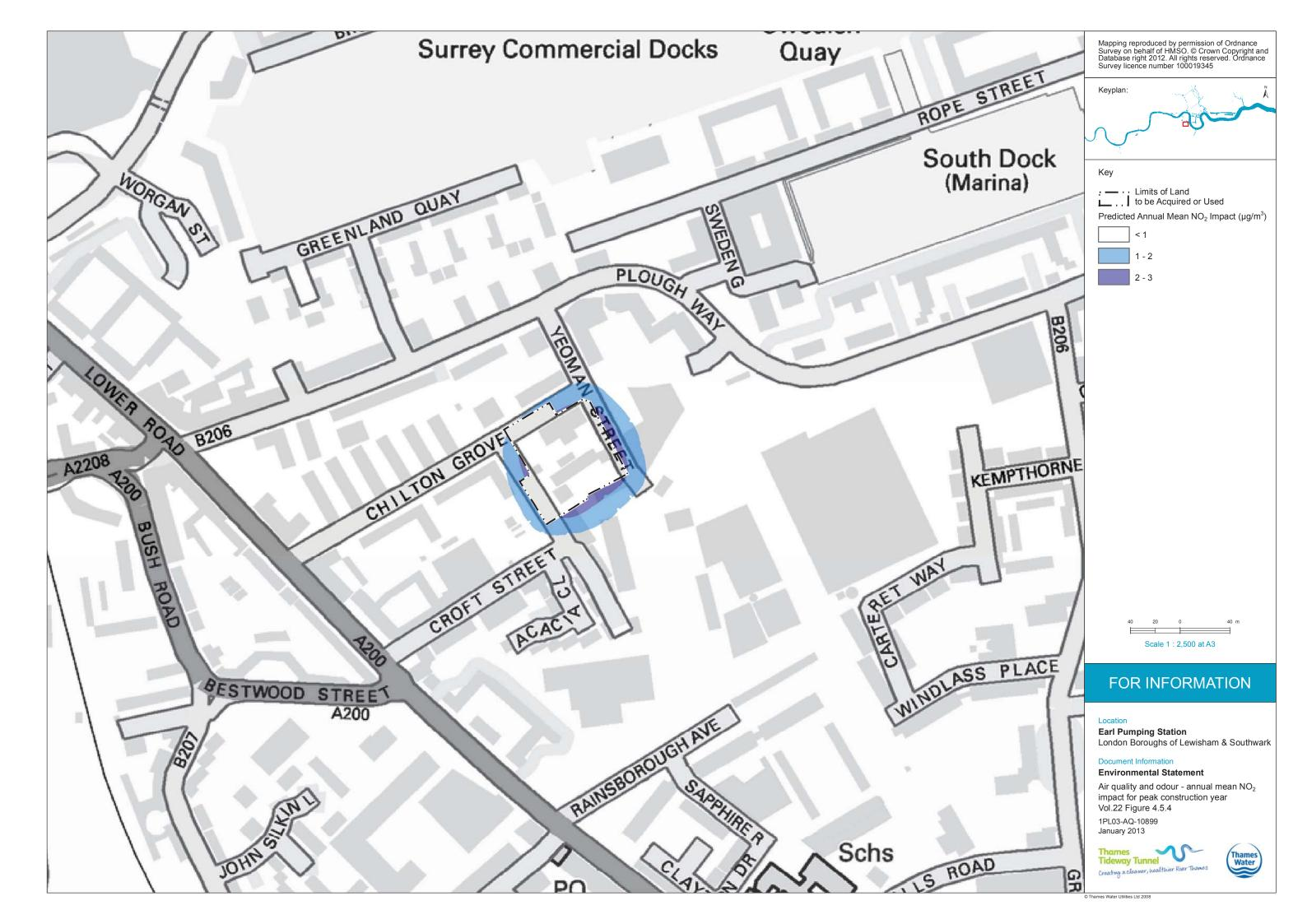
[©] Thames Water Utilities Ltd 200

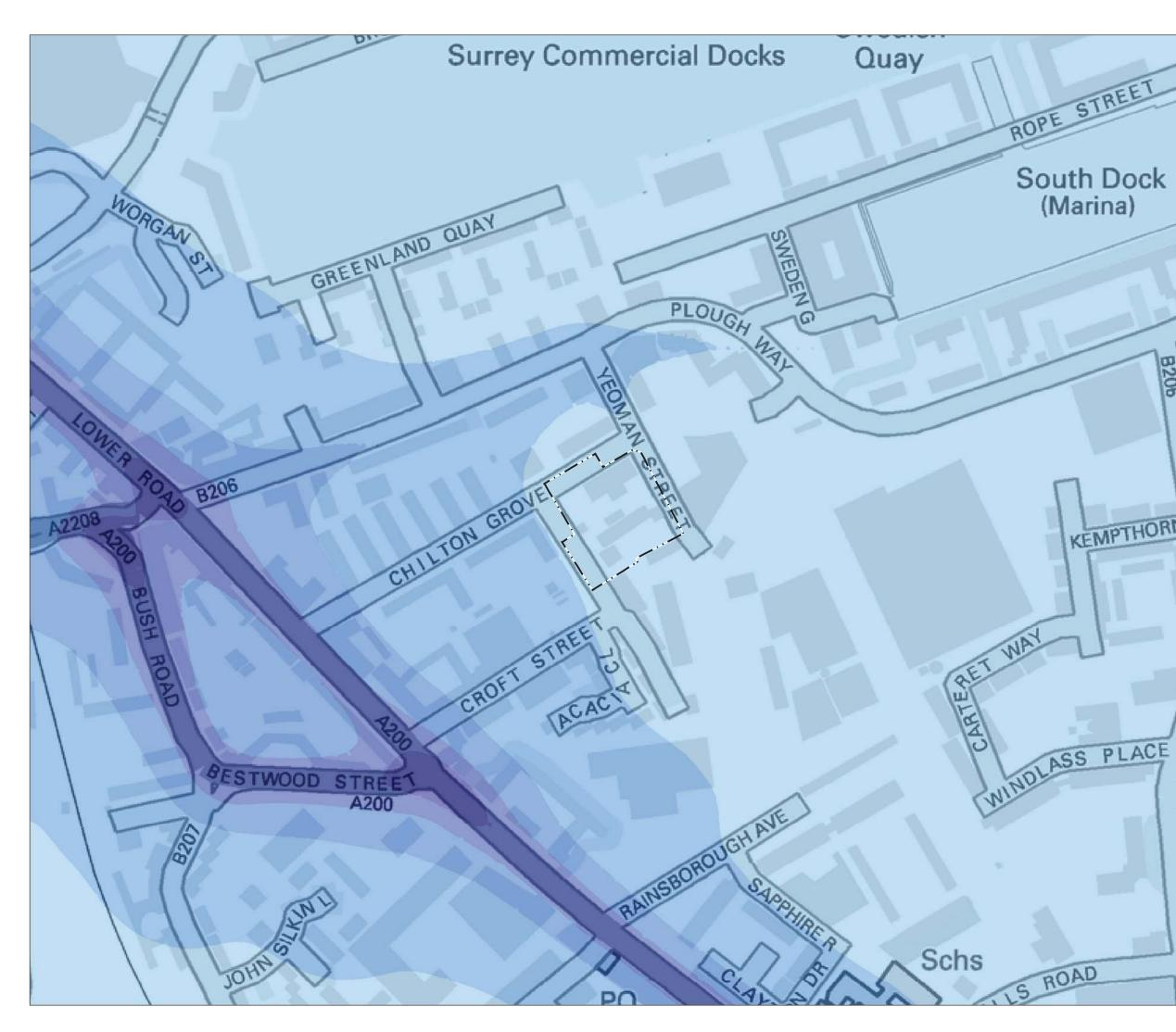


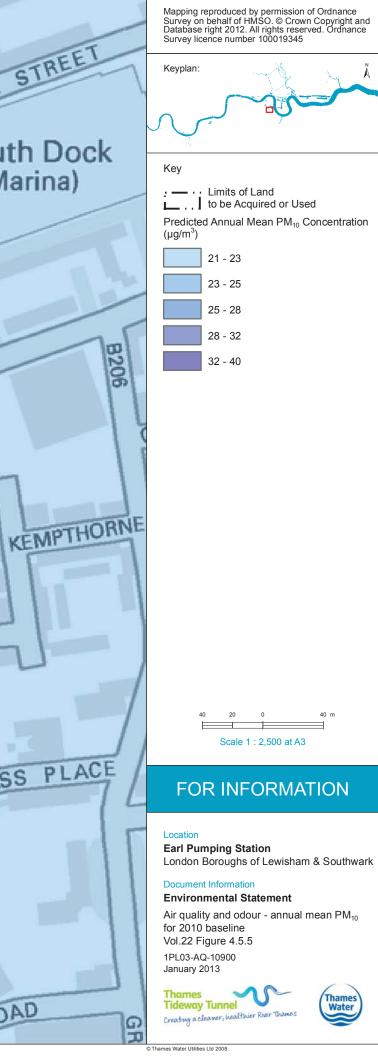


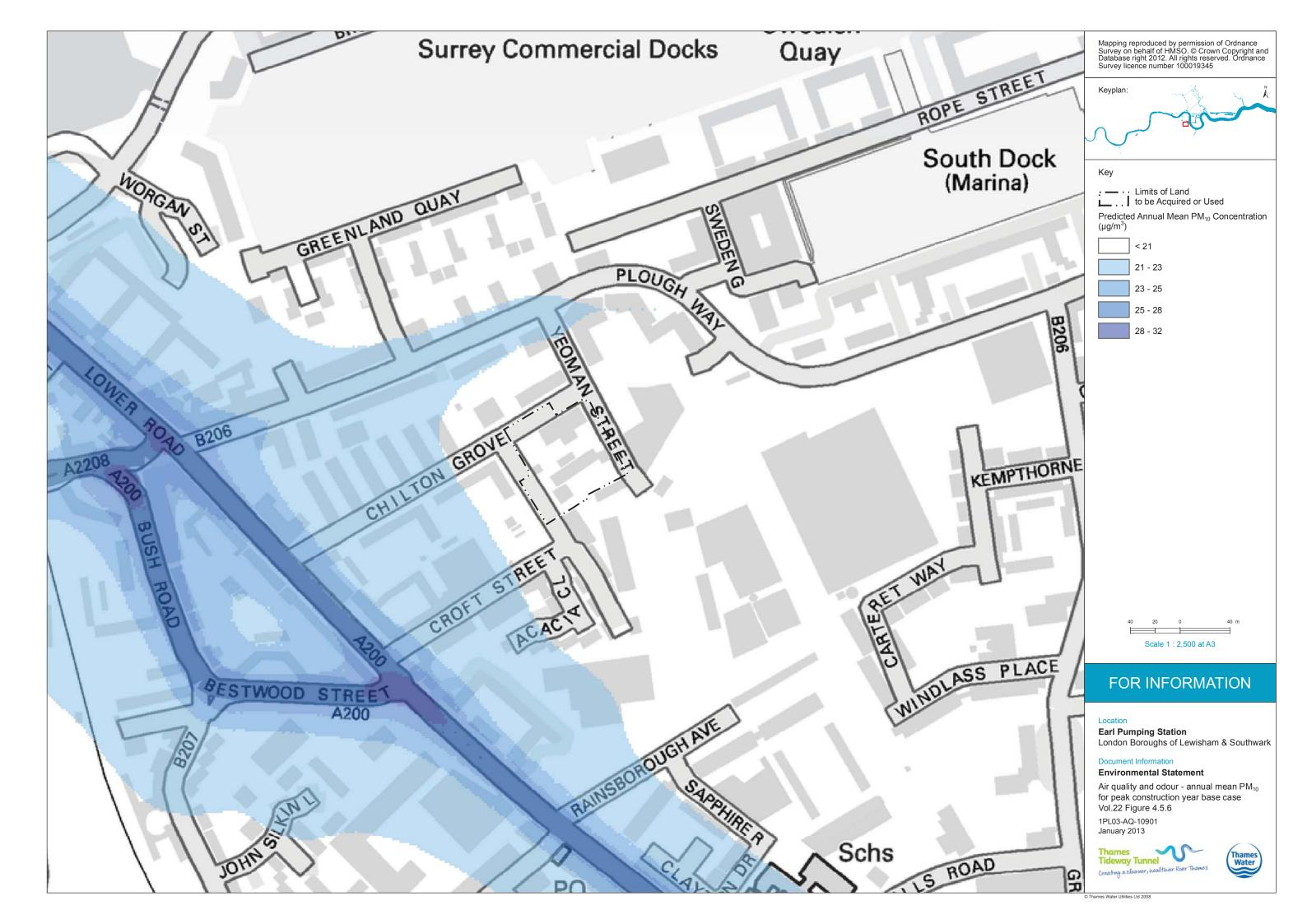


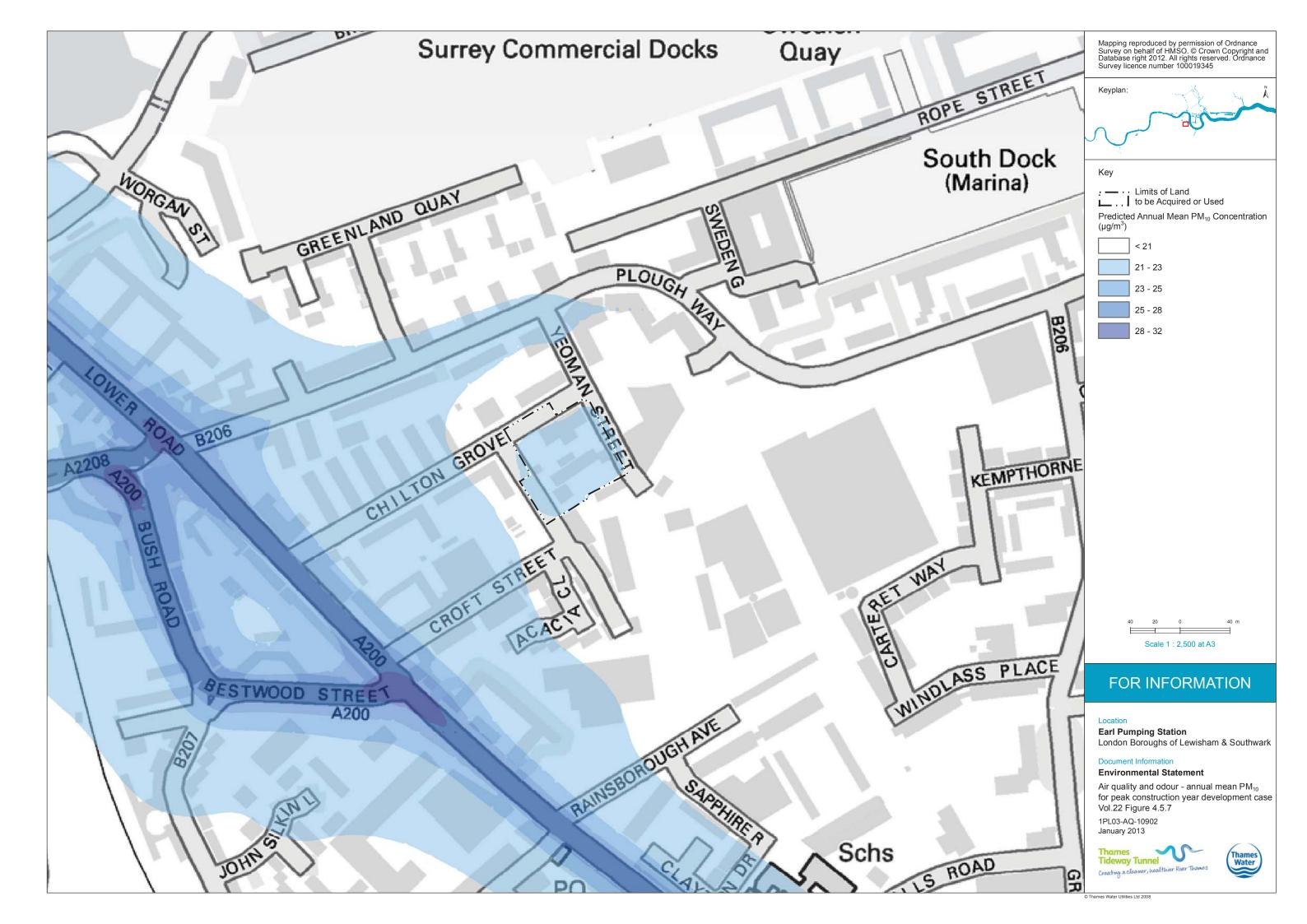


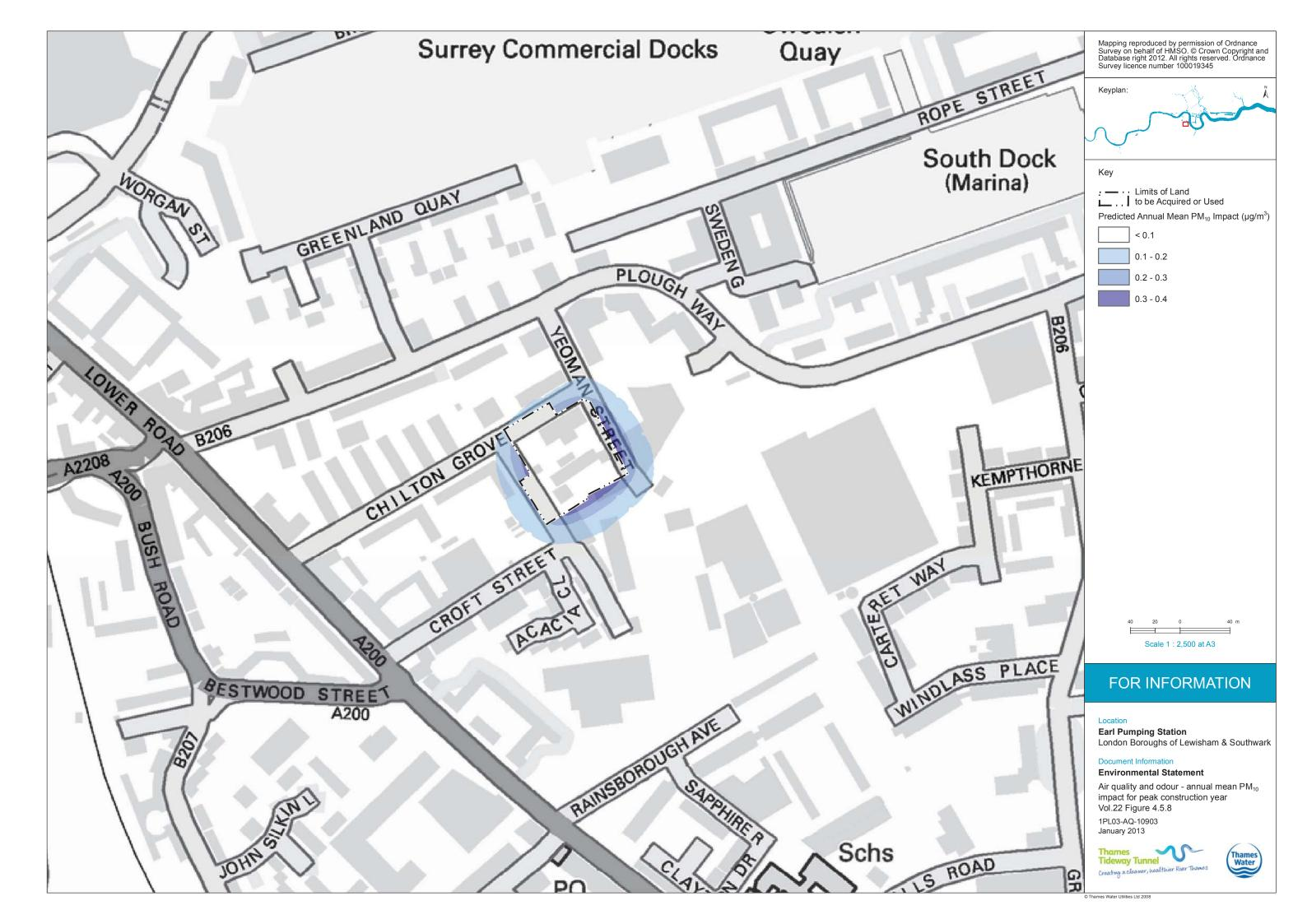


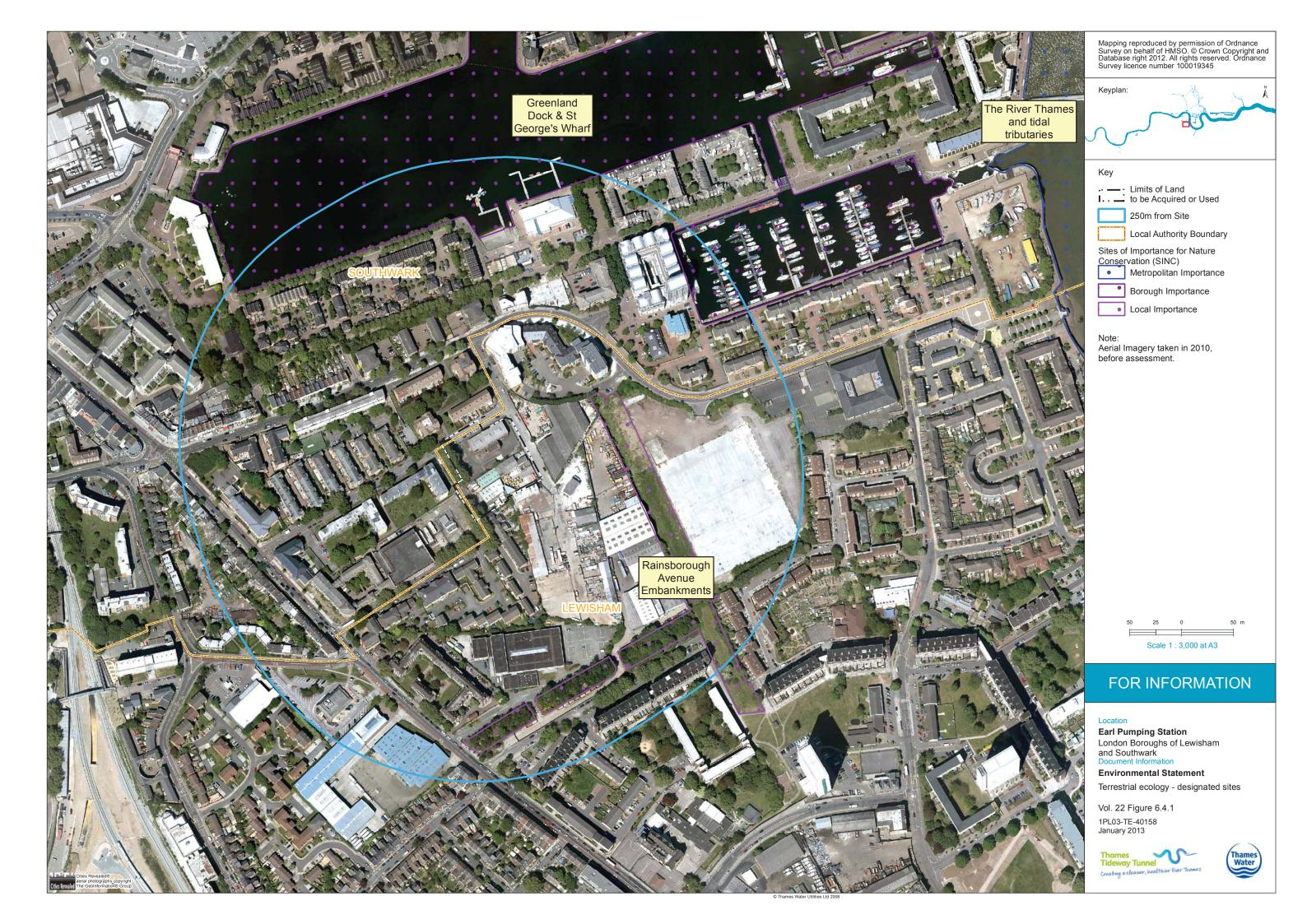


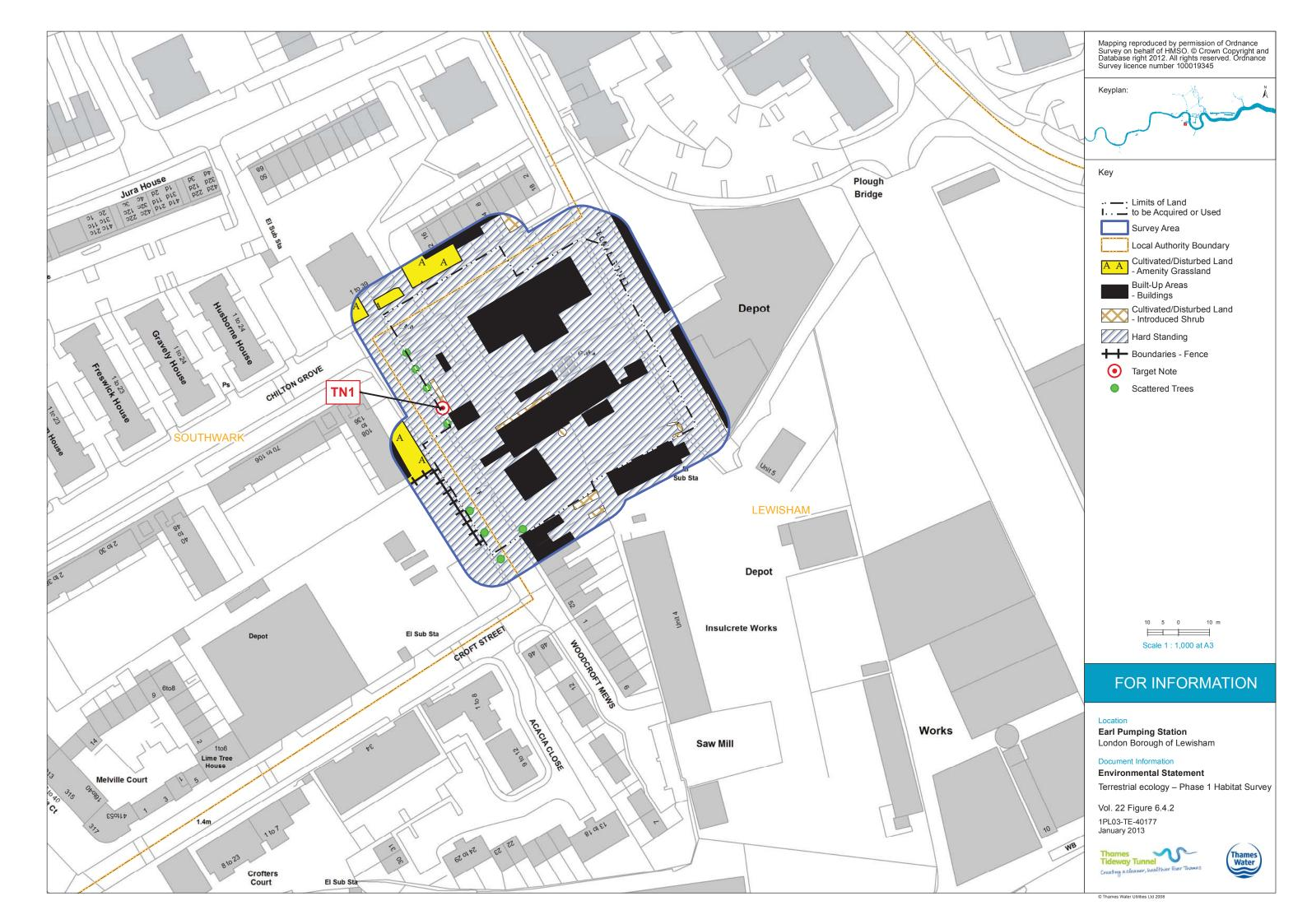


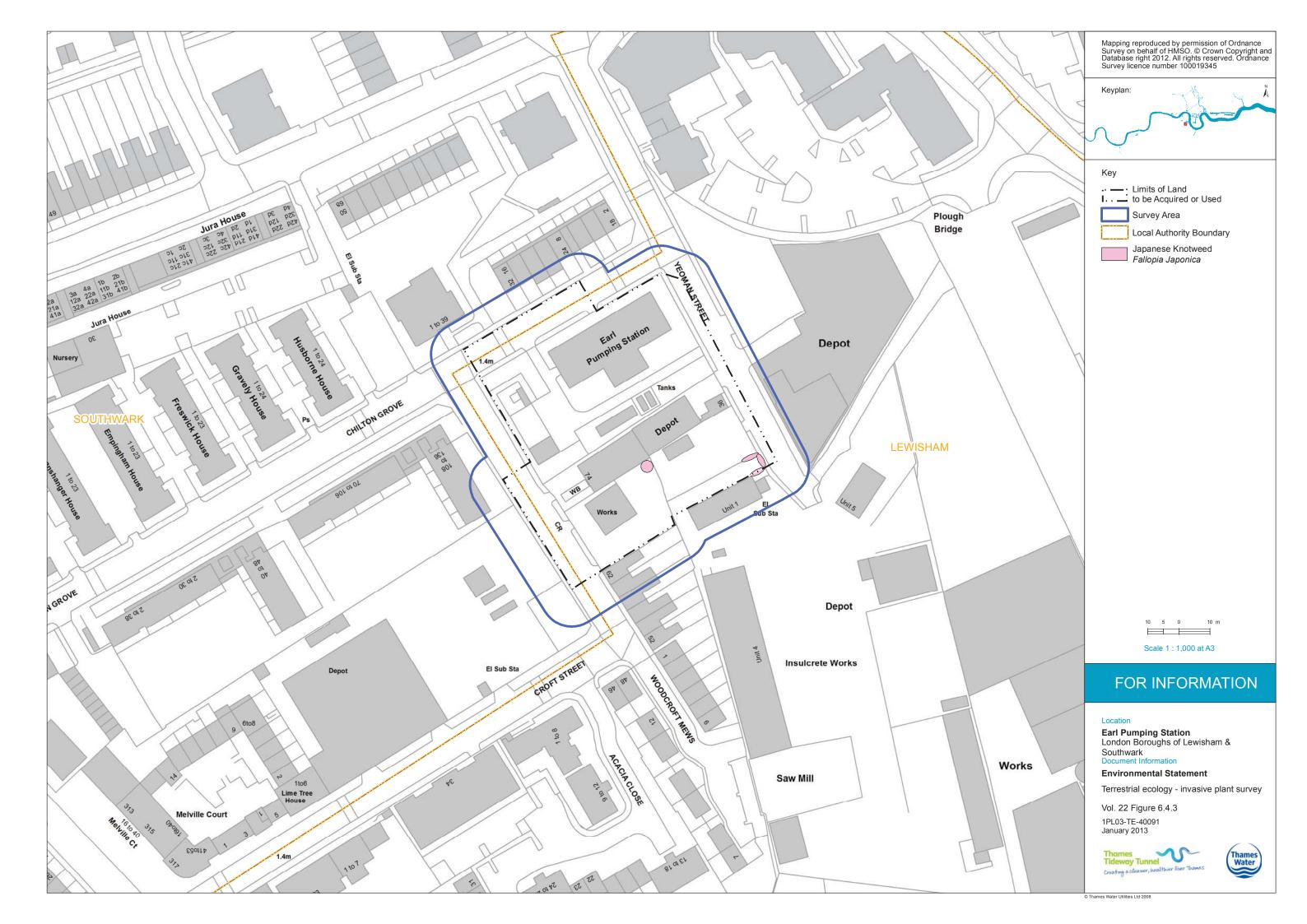


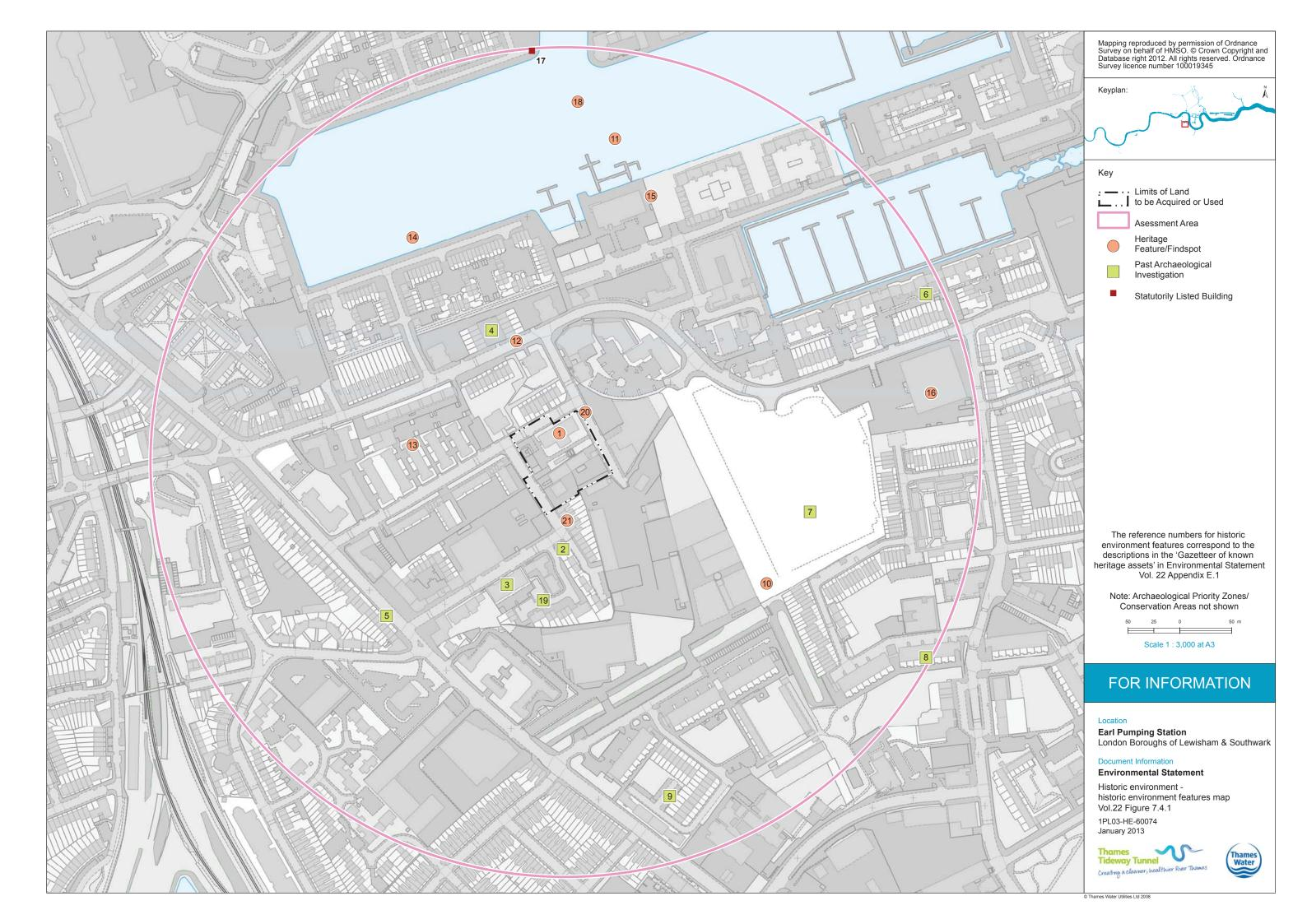


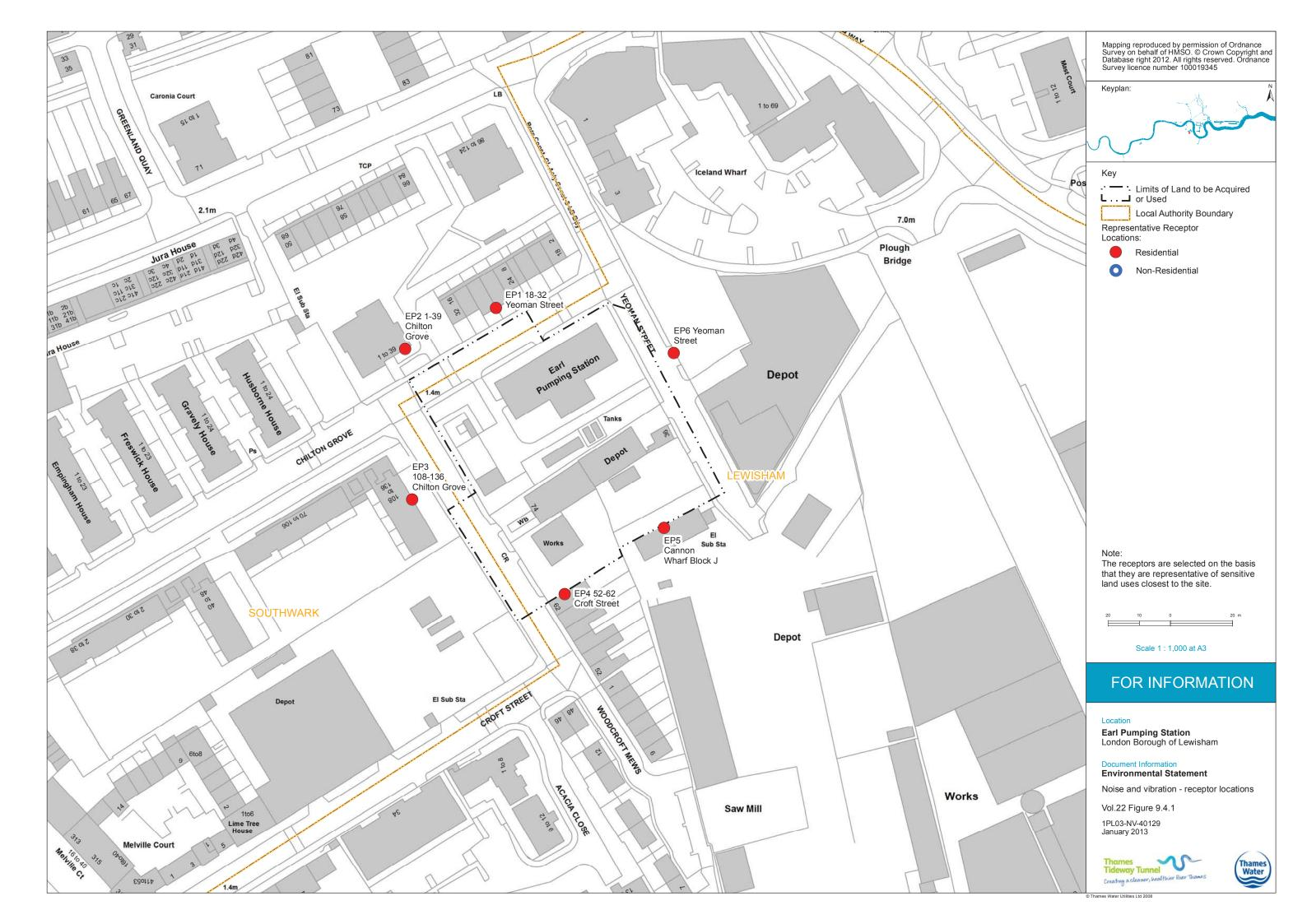


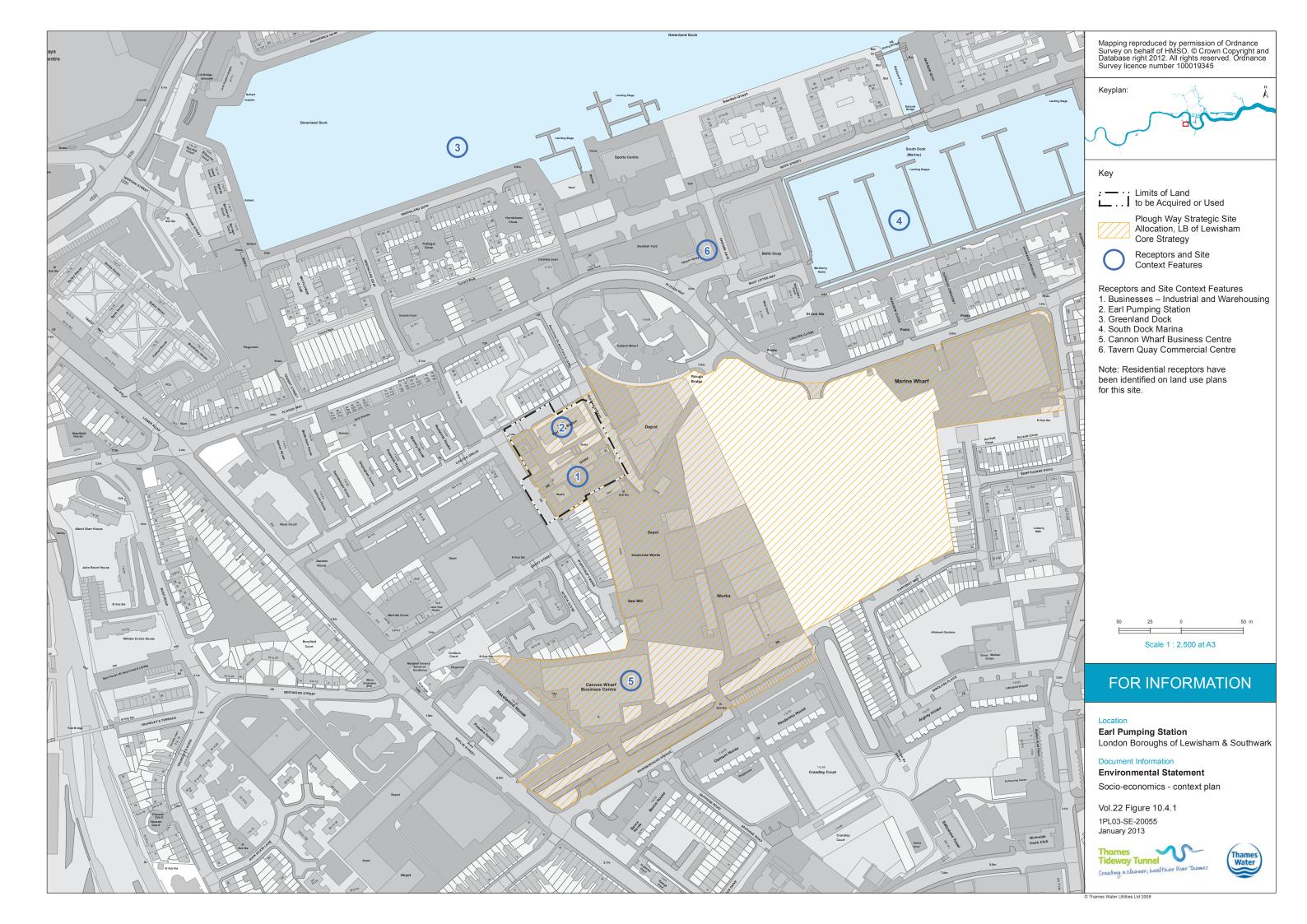


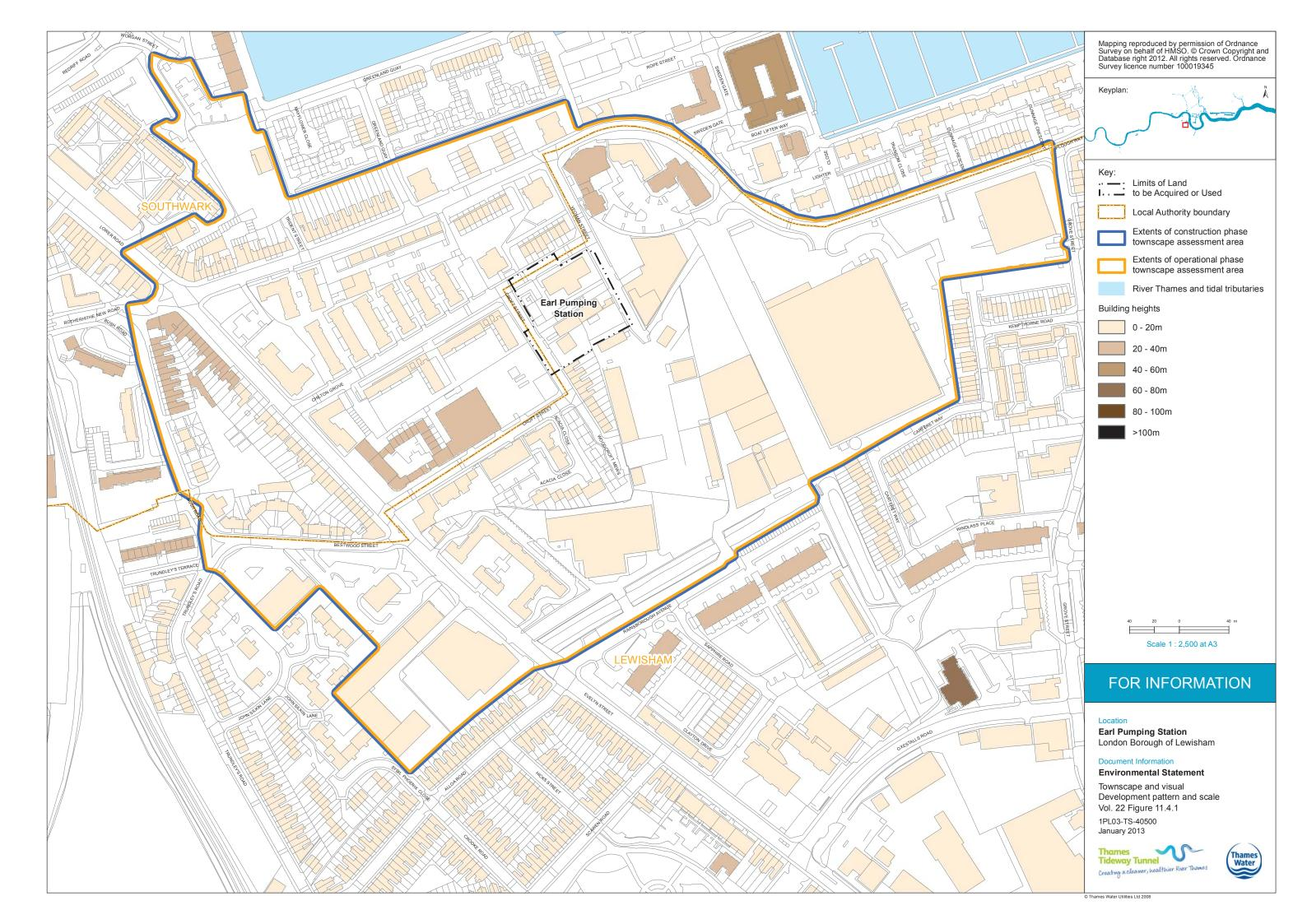




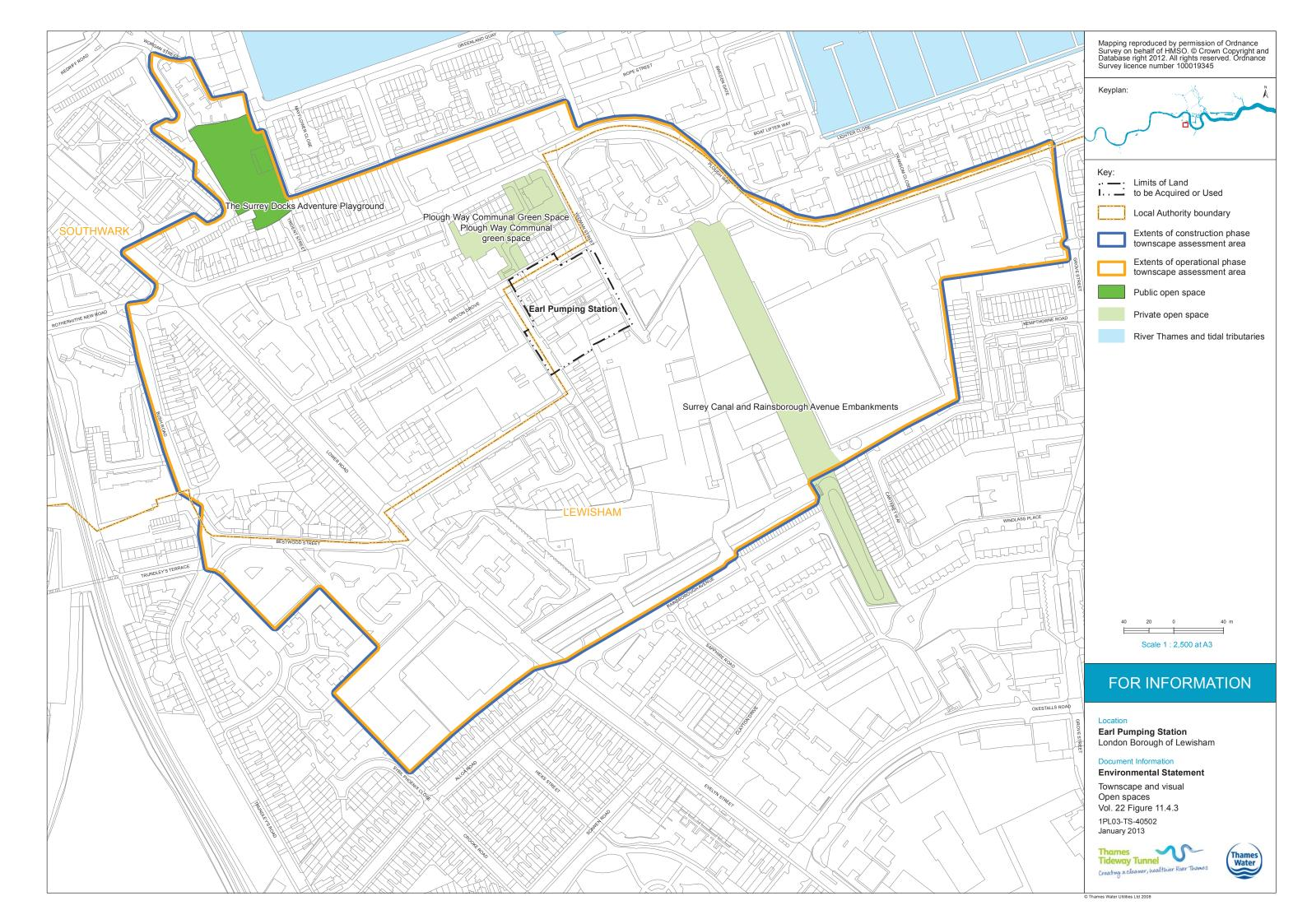


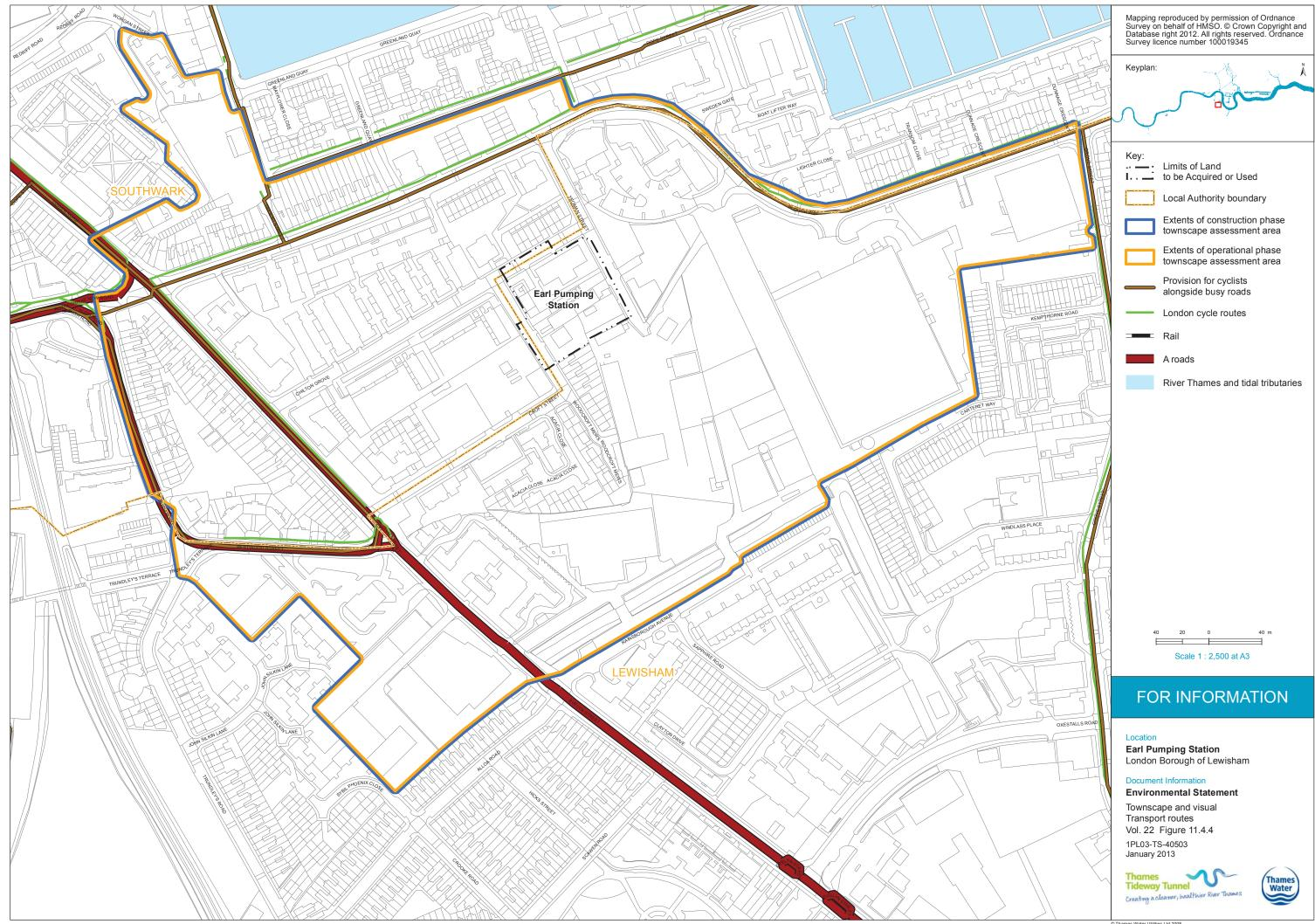


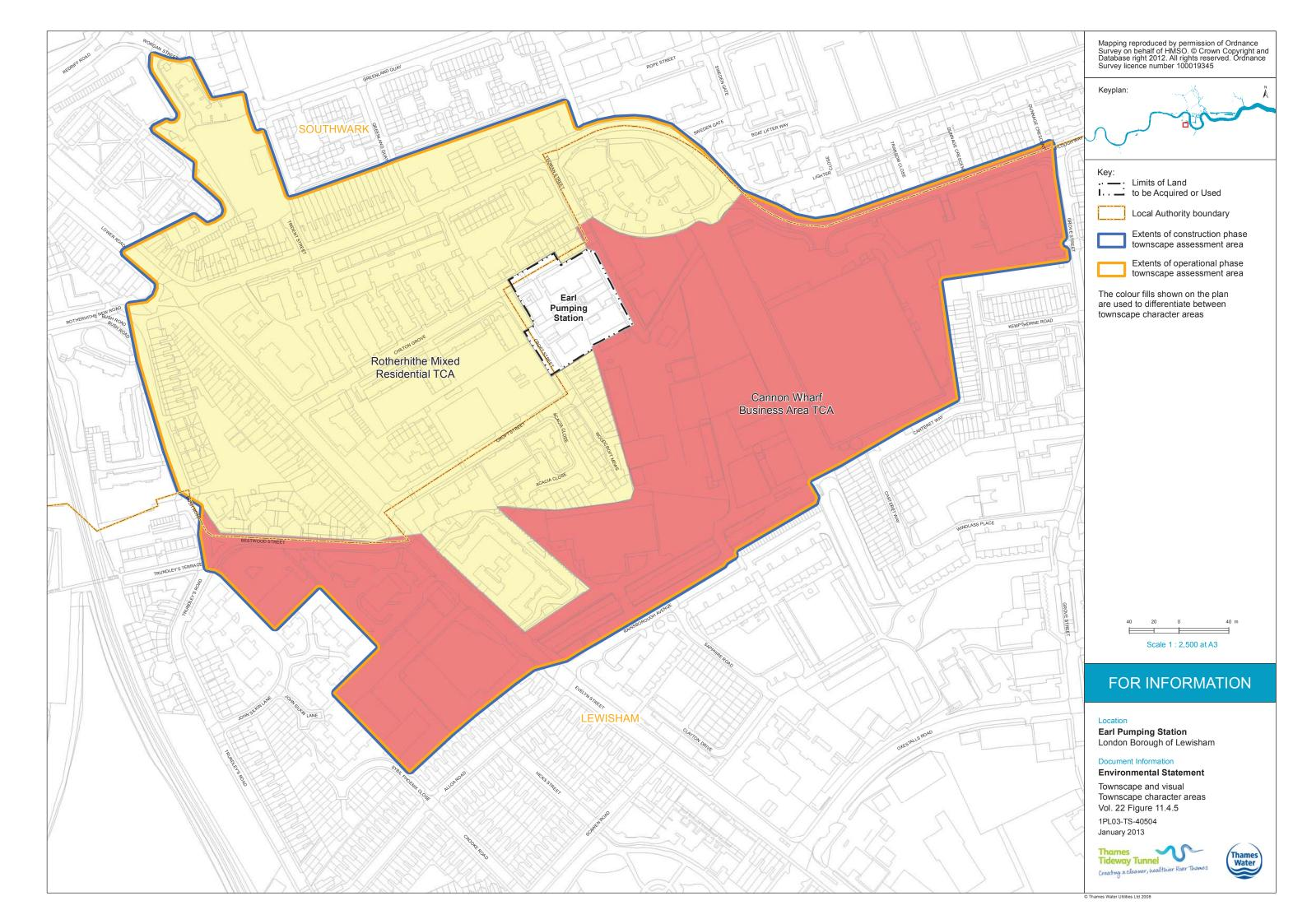


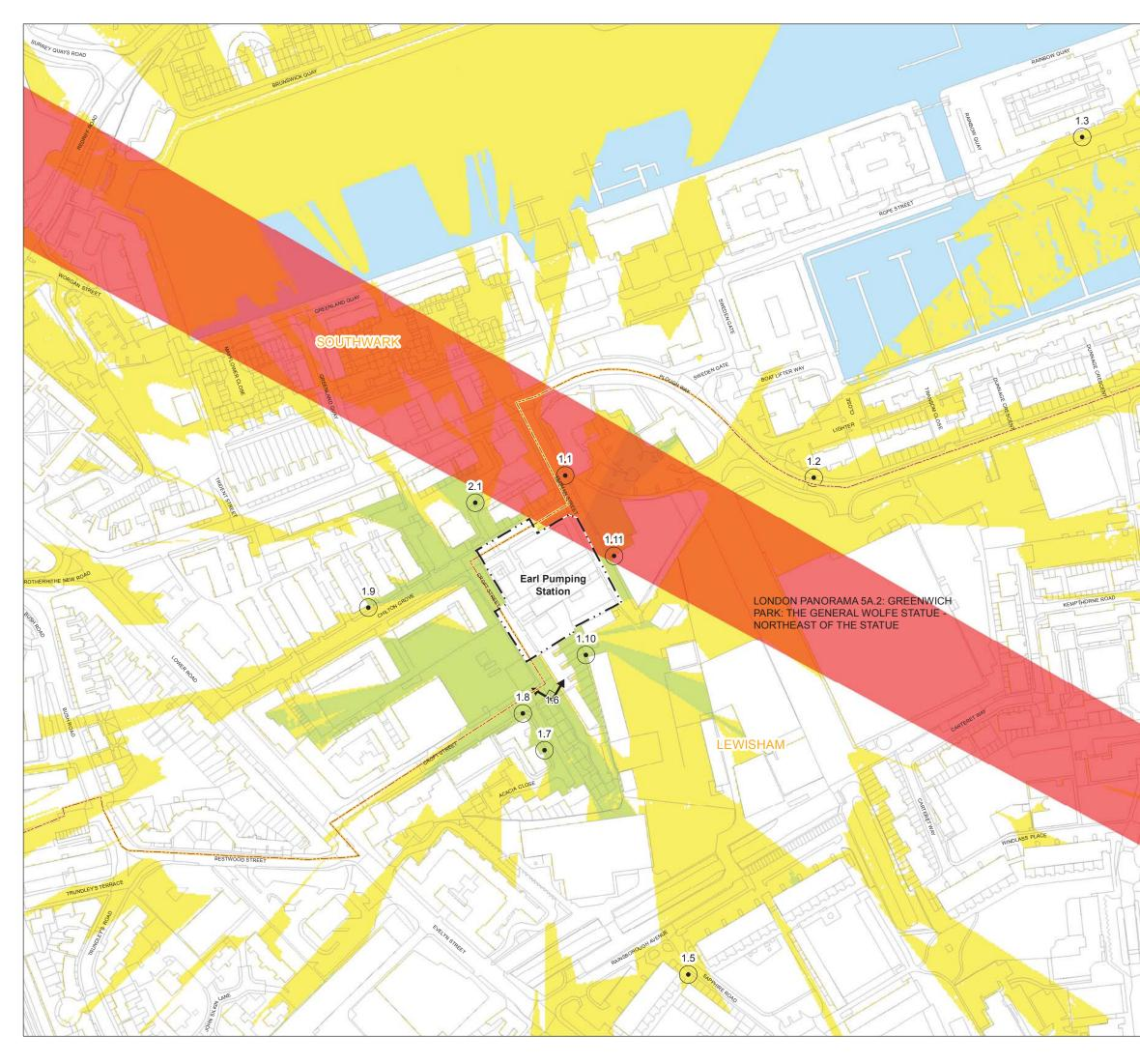


















Expanded image



- Earl Pumping Station

Operational phase verifiable photomontage



Expanded image



Brick clad shaft enclosure

- Hoardings around future possible development site

Woodcroft Mews



Mapping reproduced by permission of Ordnance Survey on behalf of HMSO. © Crown Copyright and Database right 2012. All rights reserved. Ordance Survey licence number 100019345

Ô

Keyplan:

Technical information

Location: Viewpoint 1.6: View north from residences along Woodcroft Mews Date taken: 24 March 2011 Time taken: 15.57 Focal length: 51.688mm

This verifiable photomontage shows an illustration of the site in Year 1 of operation. The layout of the proposed development may change within the zones shown on the Site works parameter plan [see volume of figures – Section 1], however the assessment of effects would be no worse than that described in the Environmental Statement Vol 22 Earl Pumping Station -Section 11 Townscape and visual.

FOR INFORMATION

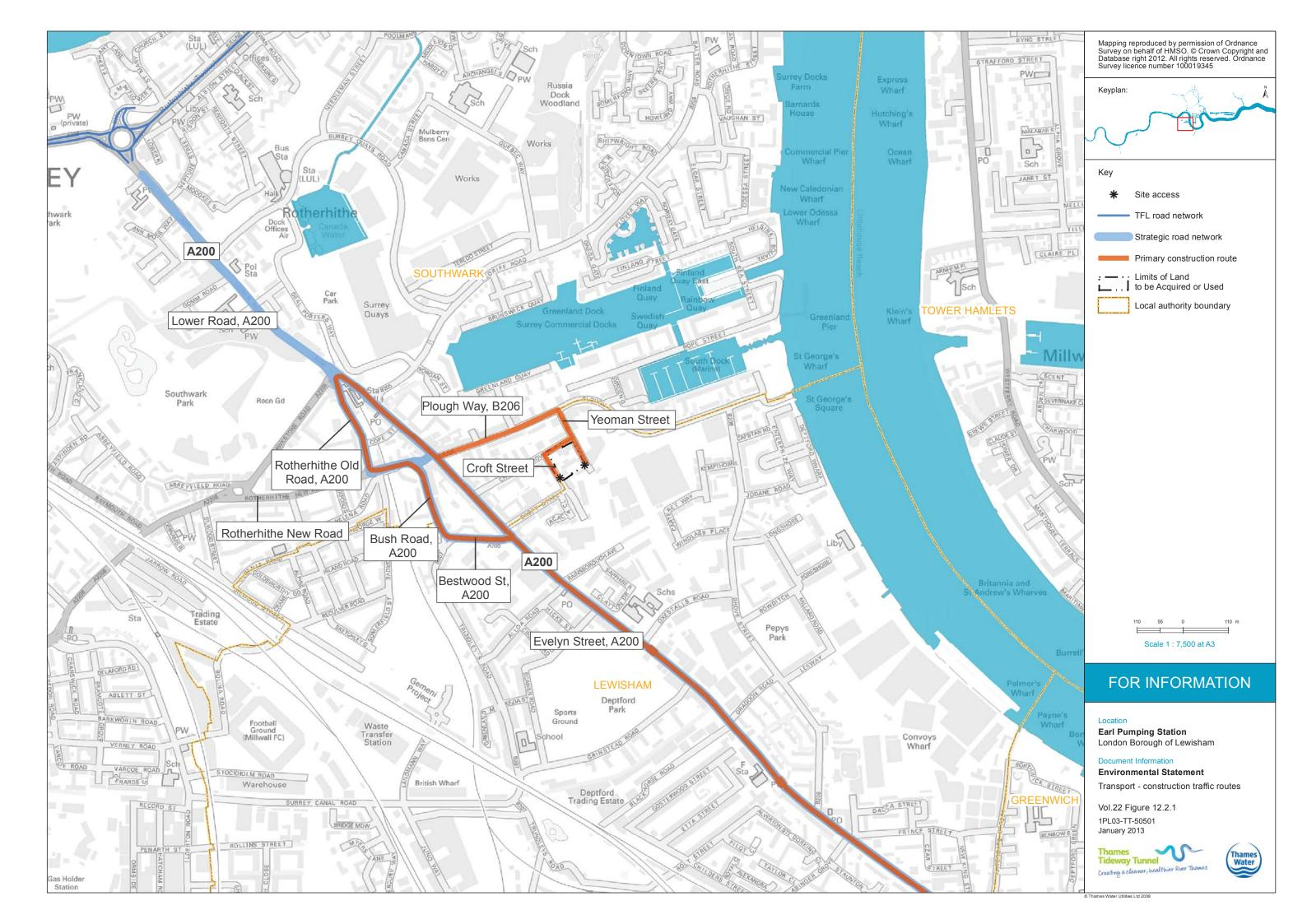
Location Earl Pumping Station London Borough of Southwark

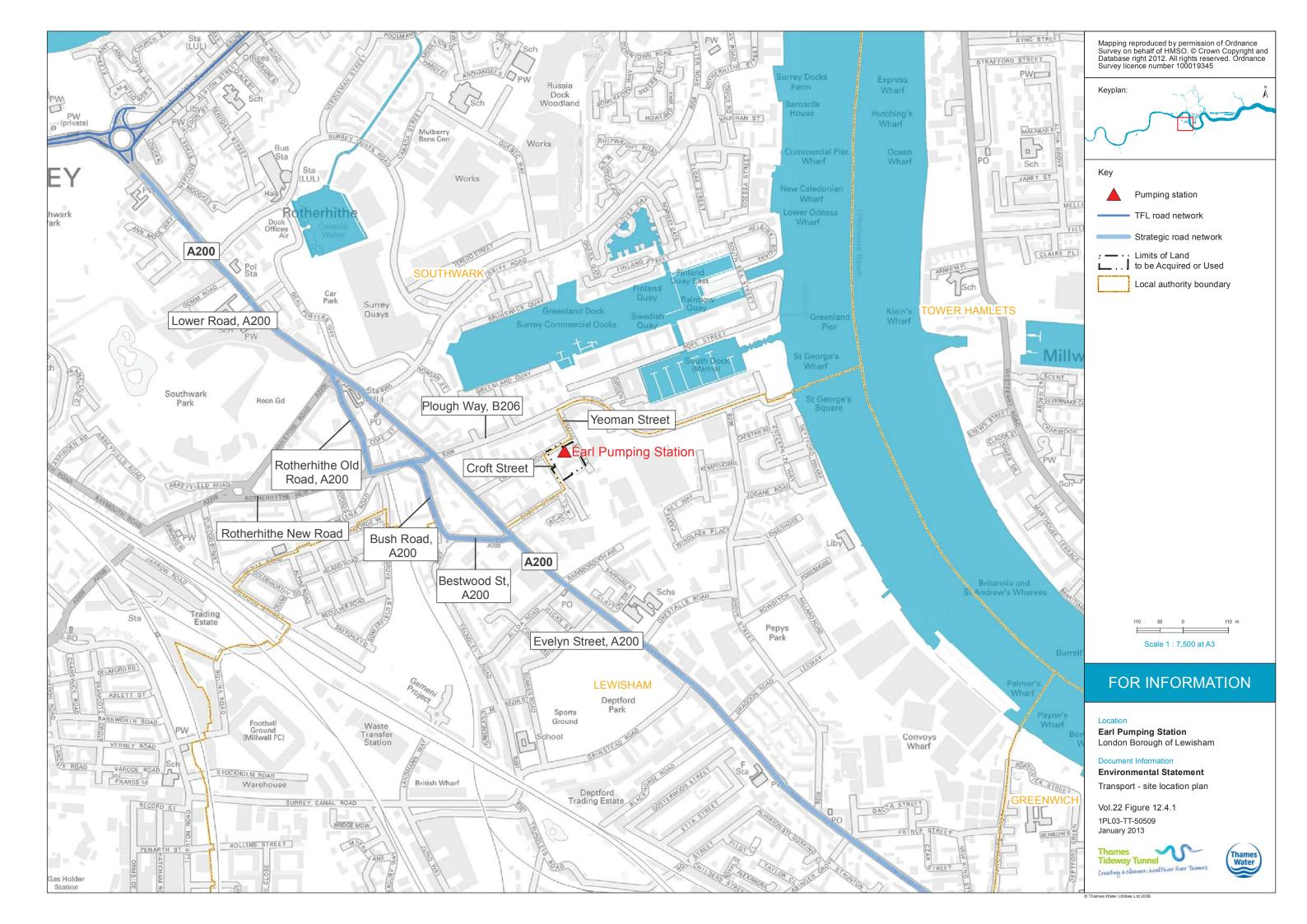
Document Information Environmental Statement

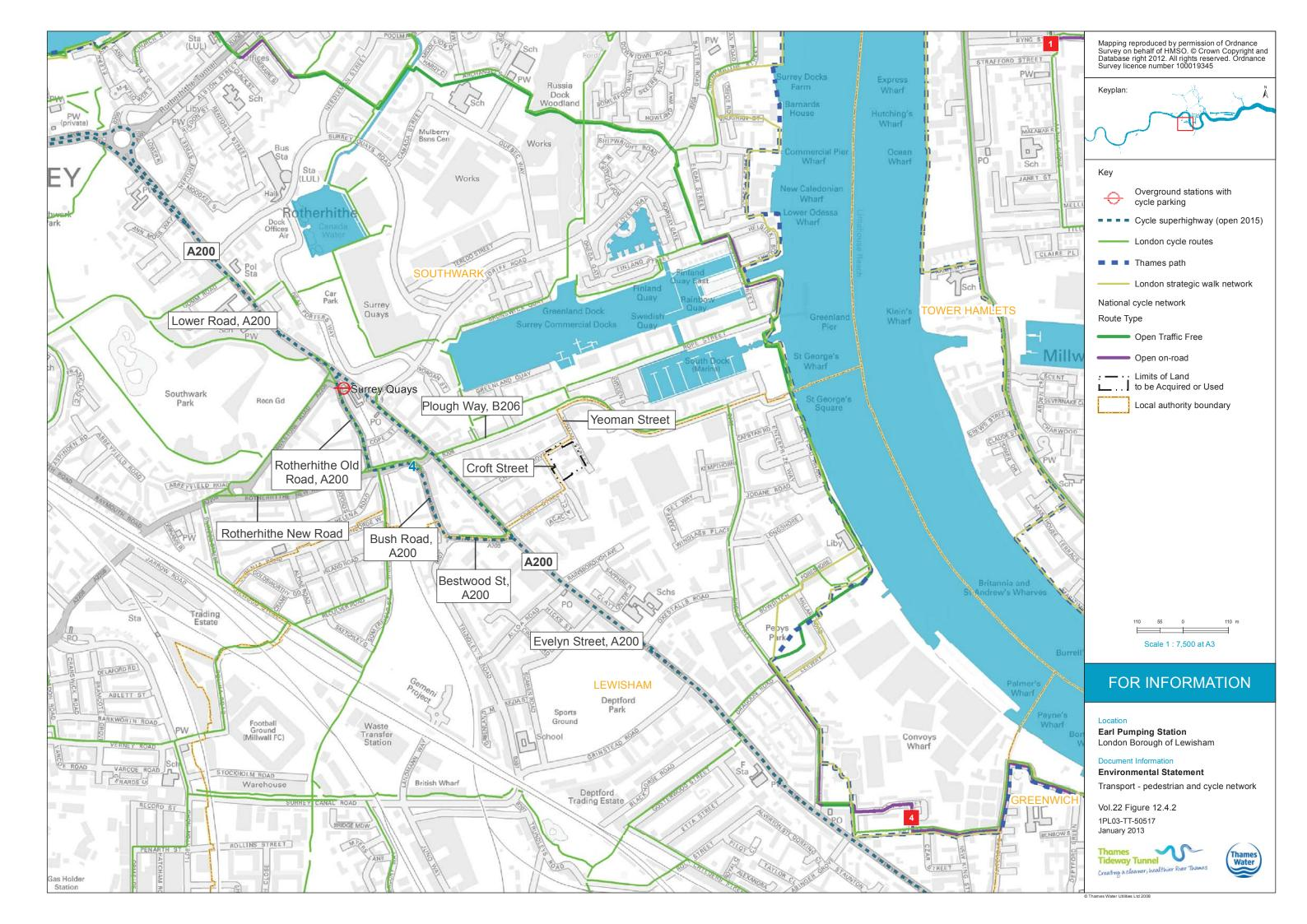
Townscape and visual Viewpoint 1.6 Operational phase verifiable photomontage Vol 22 Figure 11.6.1 1PL03-TS-40506 January 2013

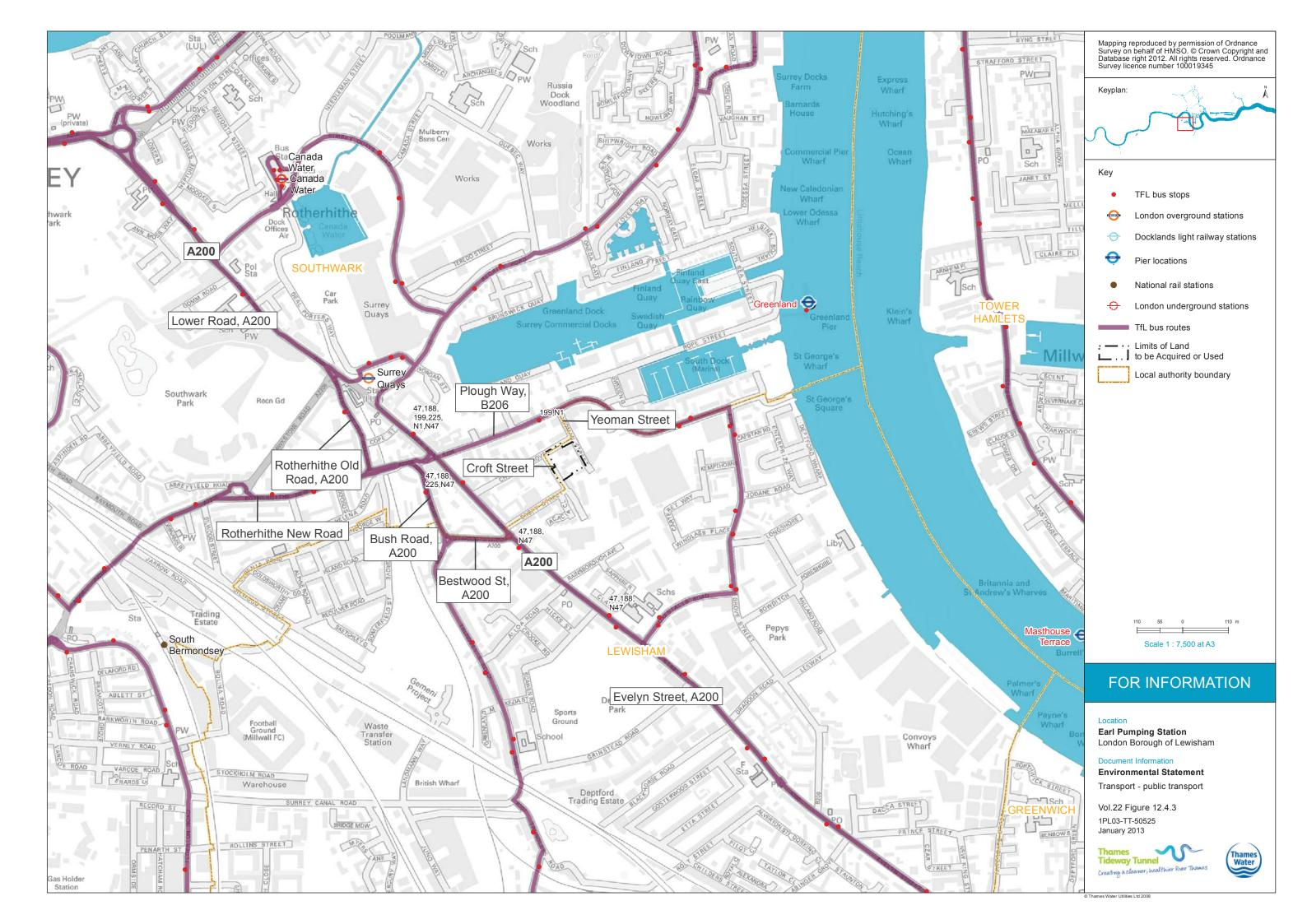
Thames Tideway Tunnel Creating a cleaner, healthier River Thames

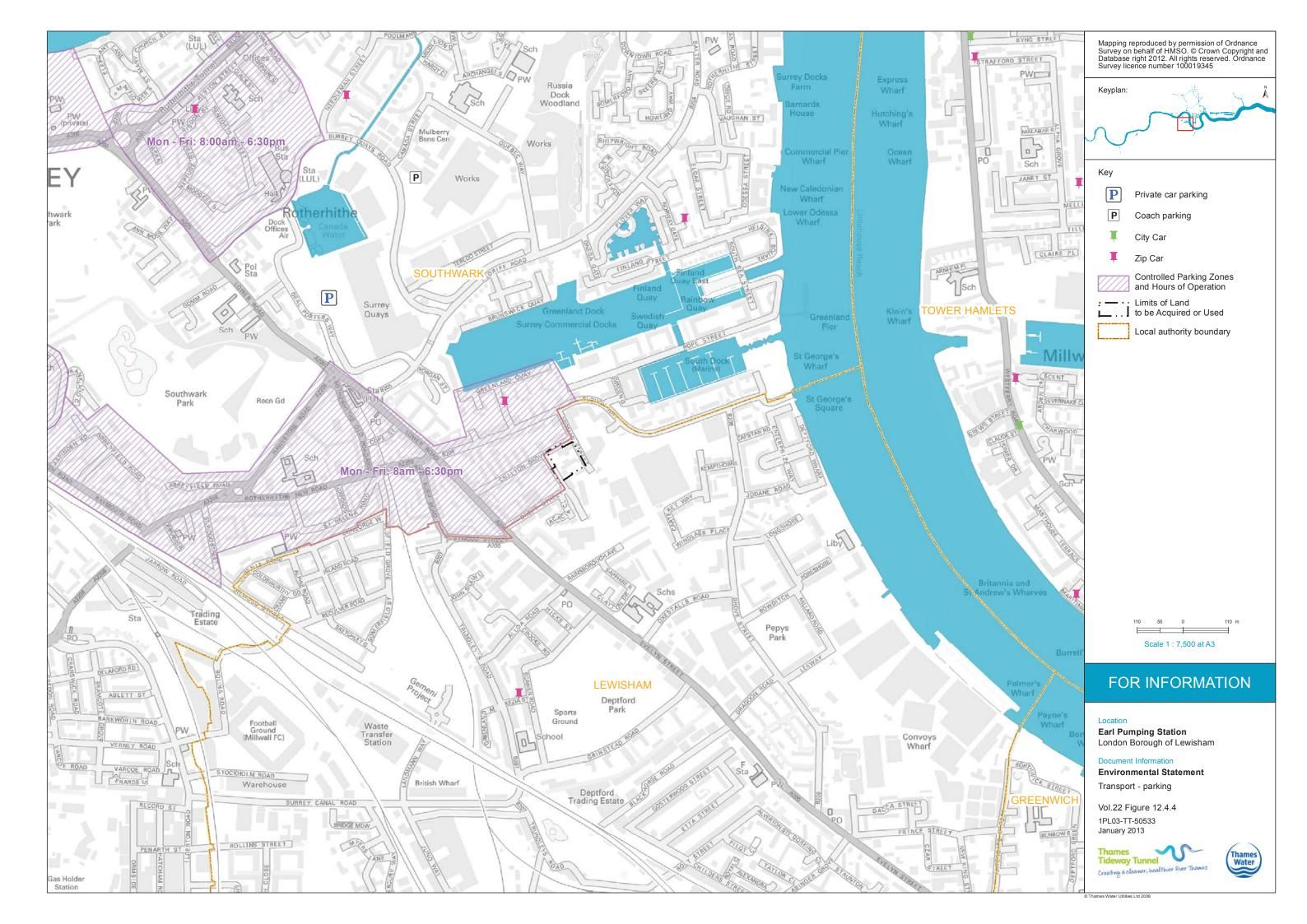


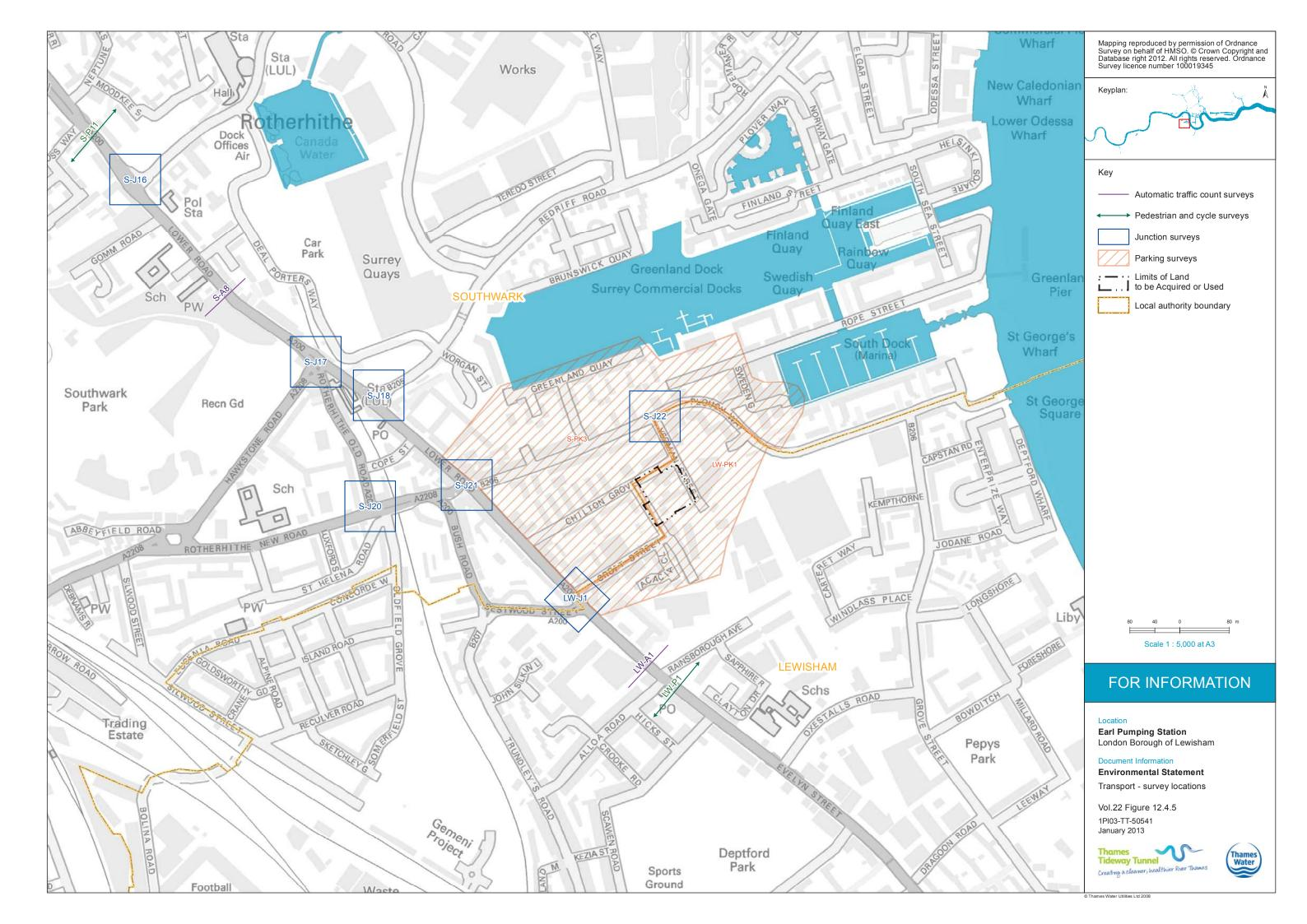


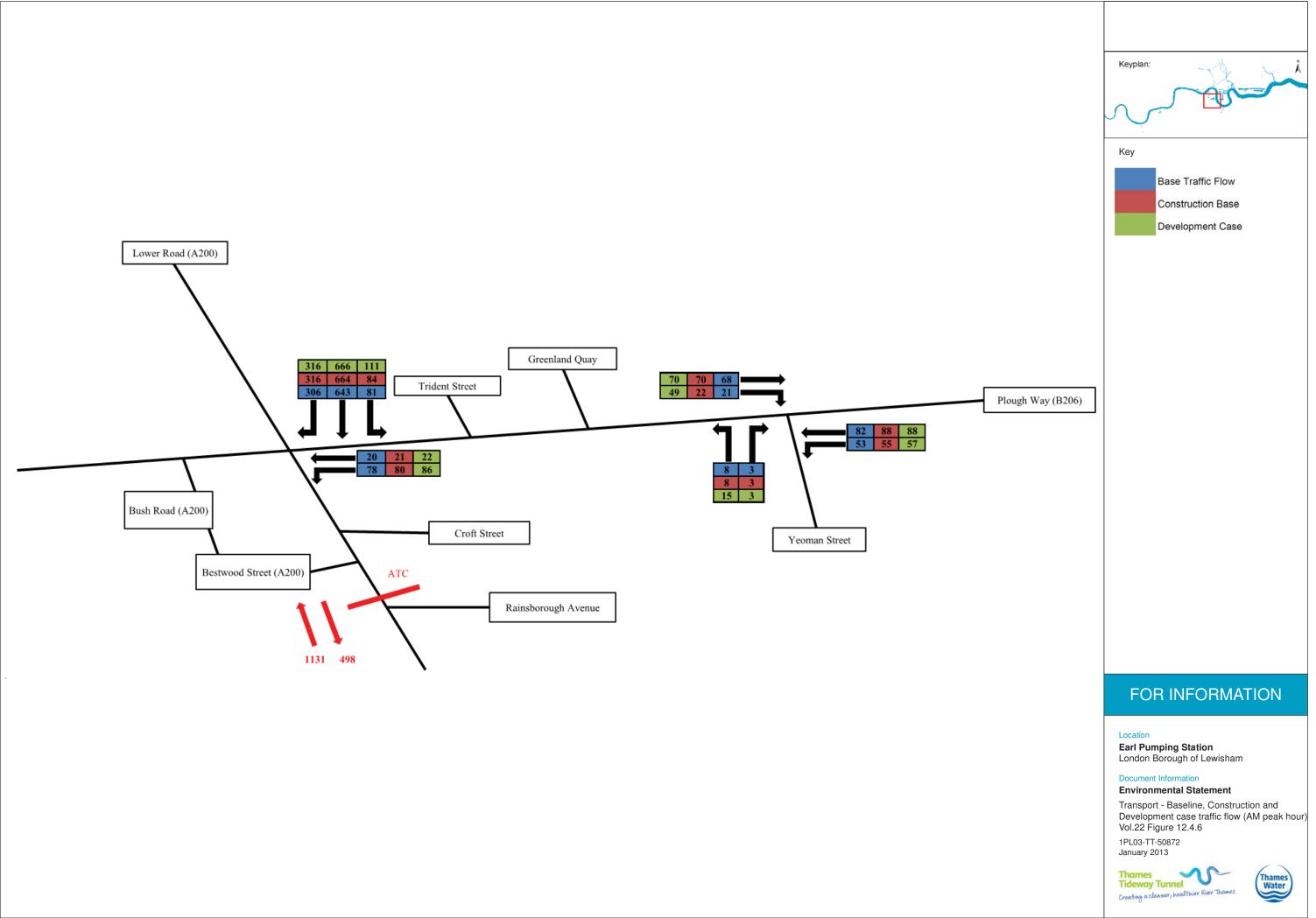


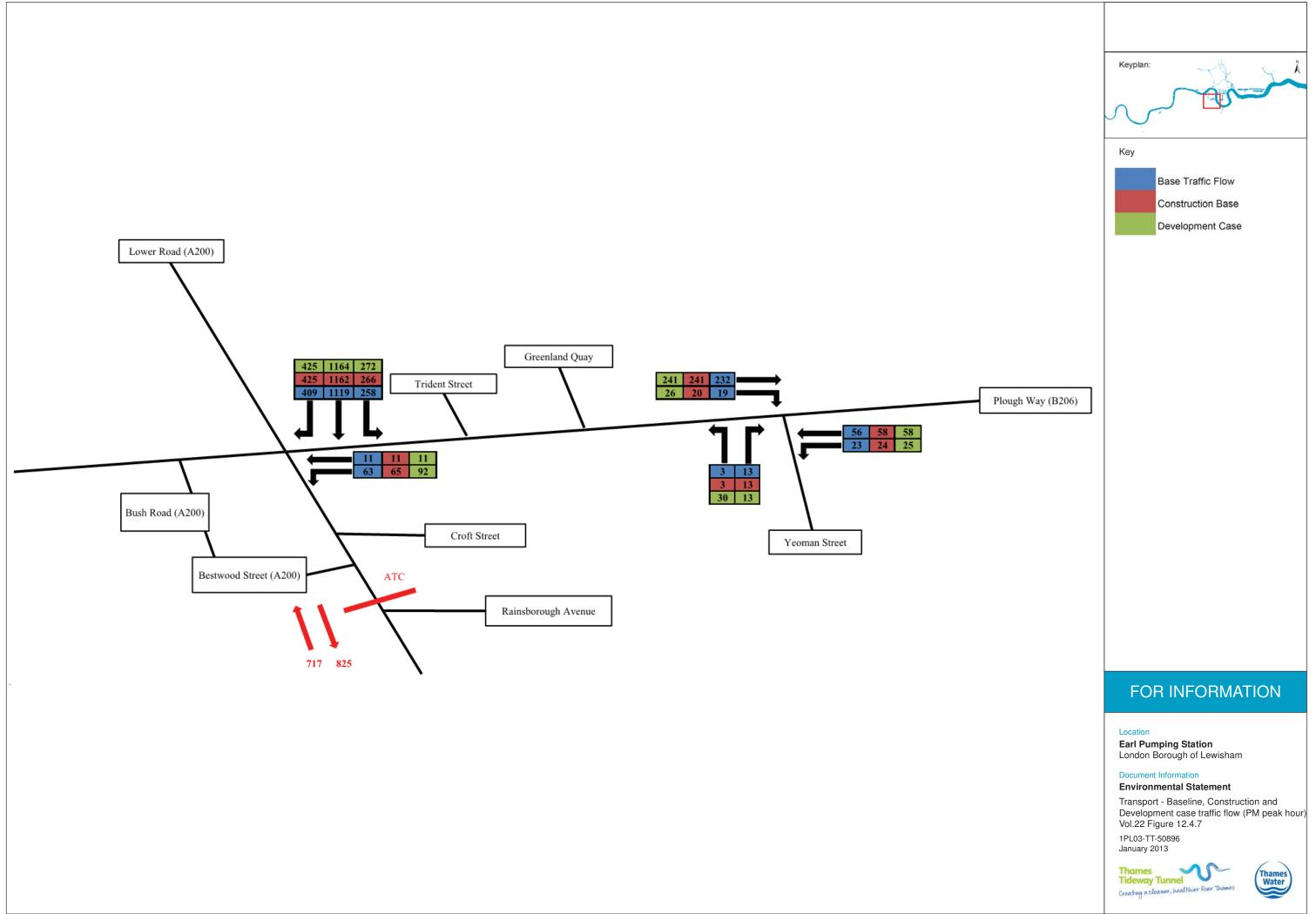


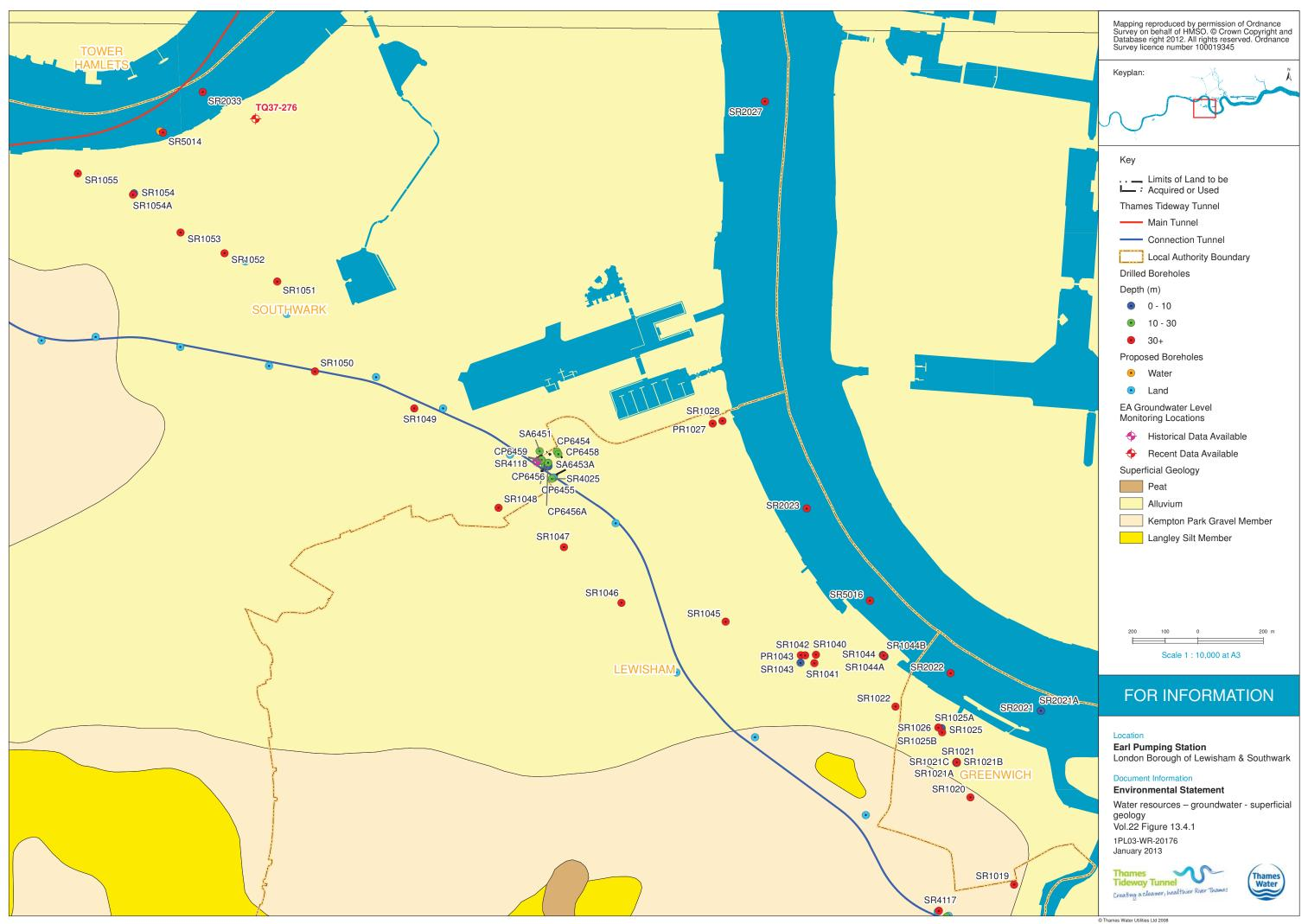




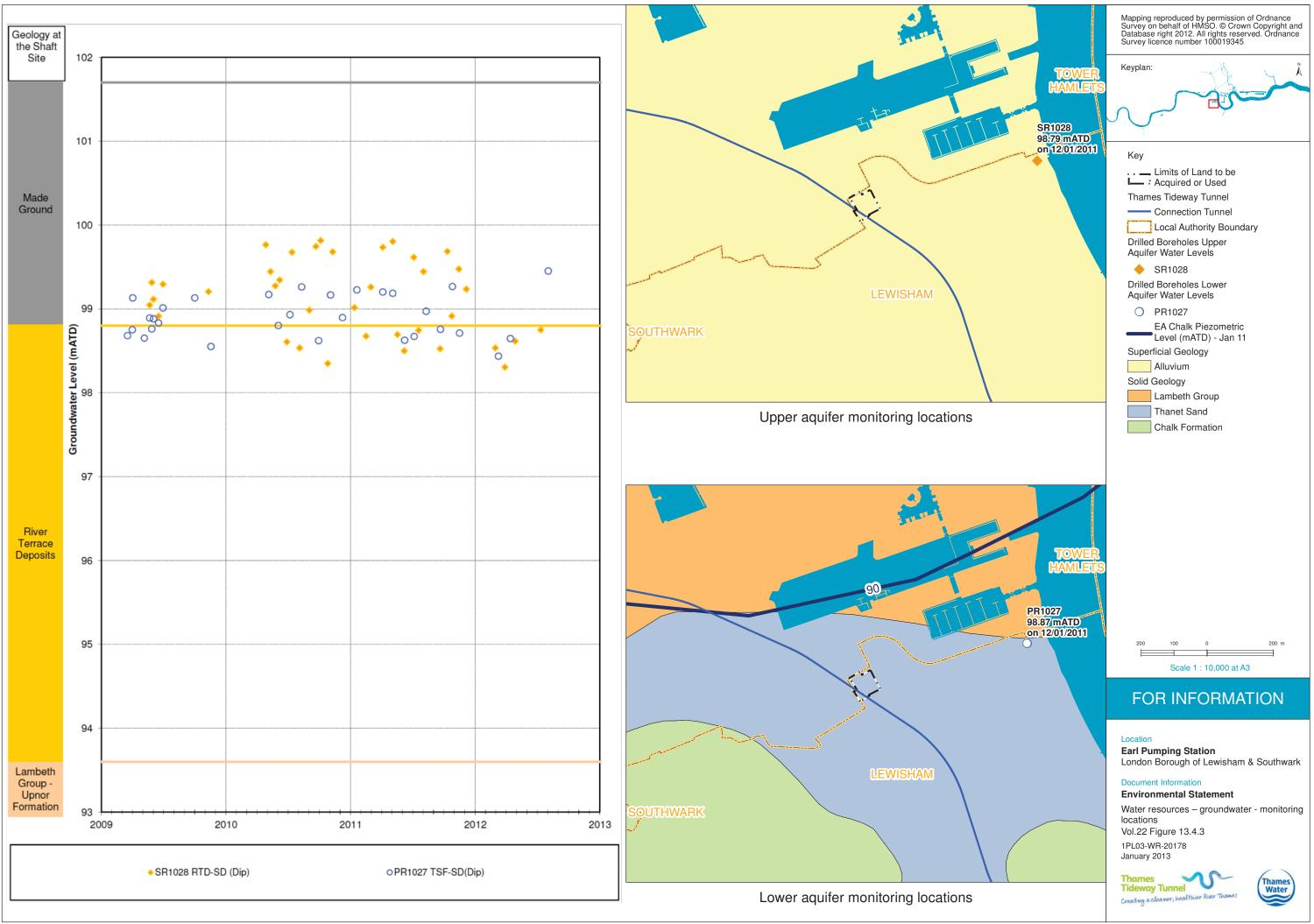


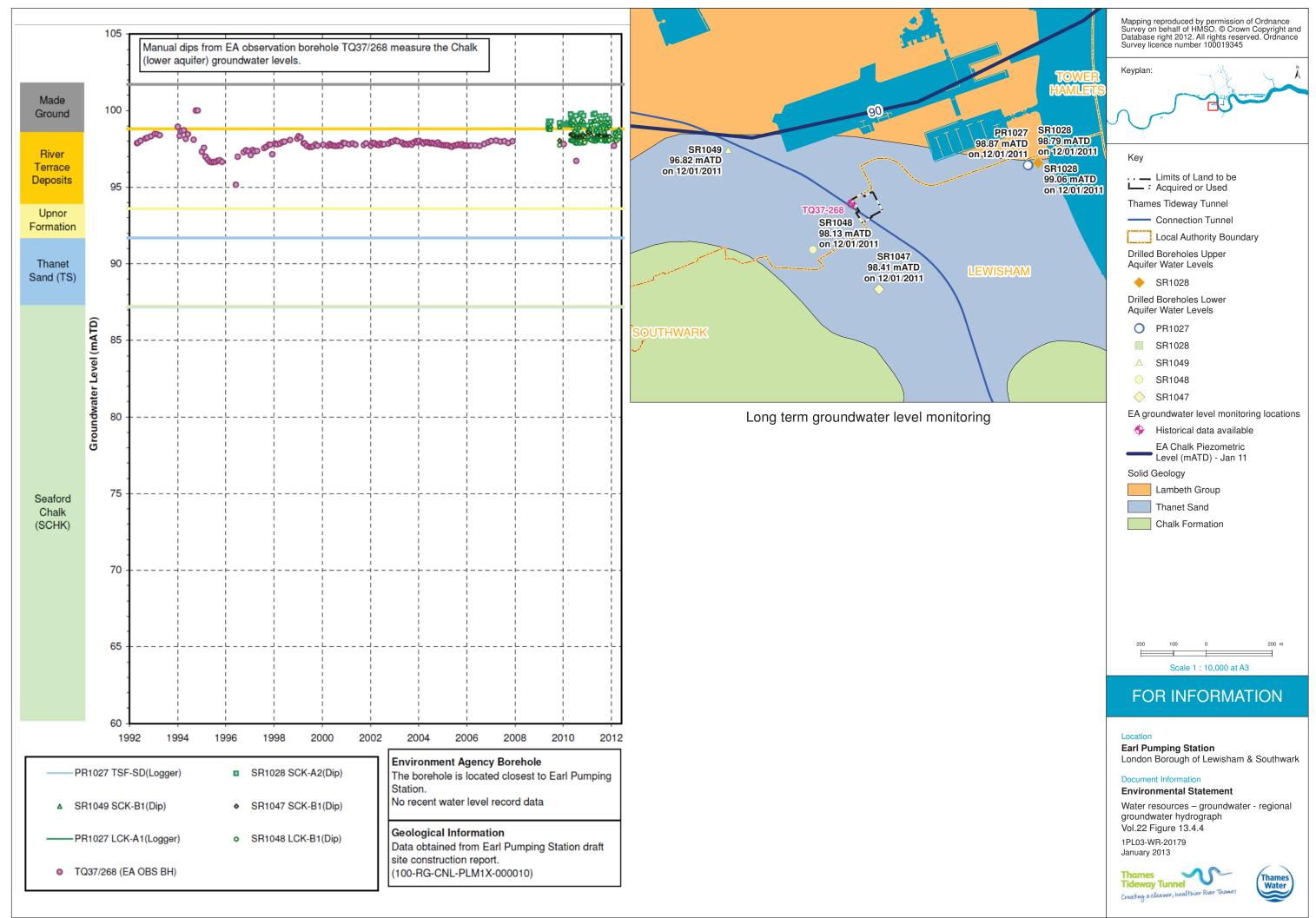


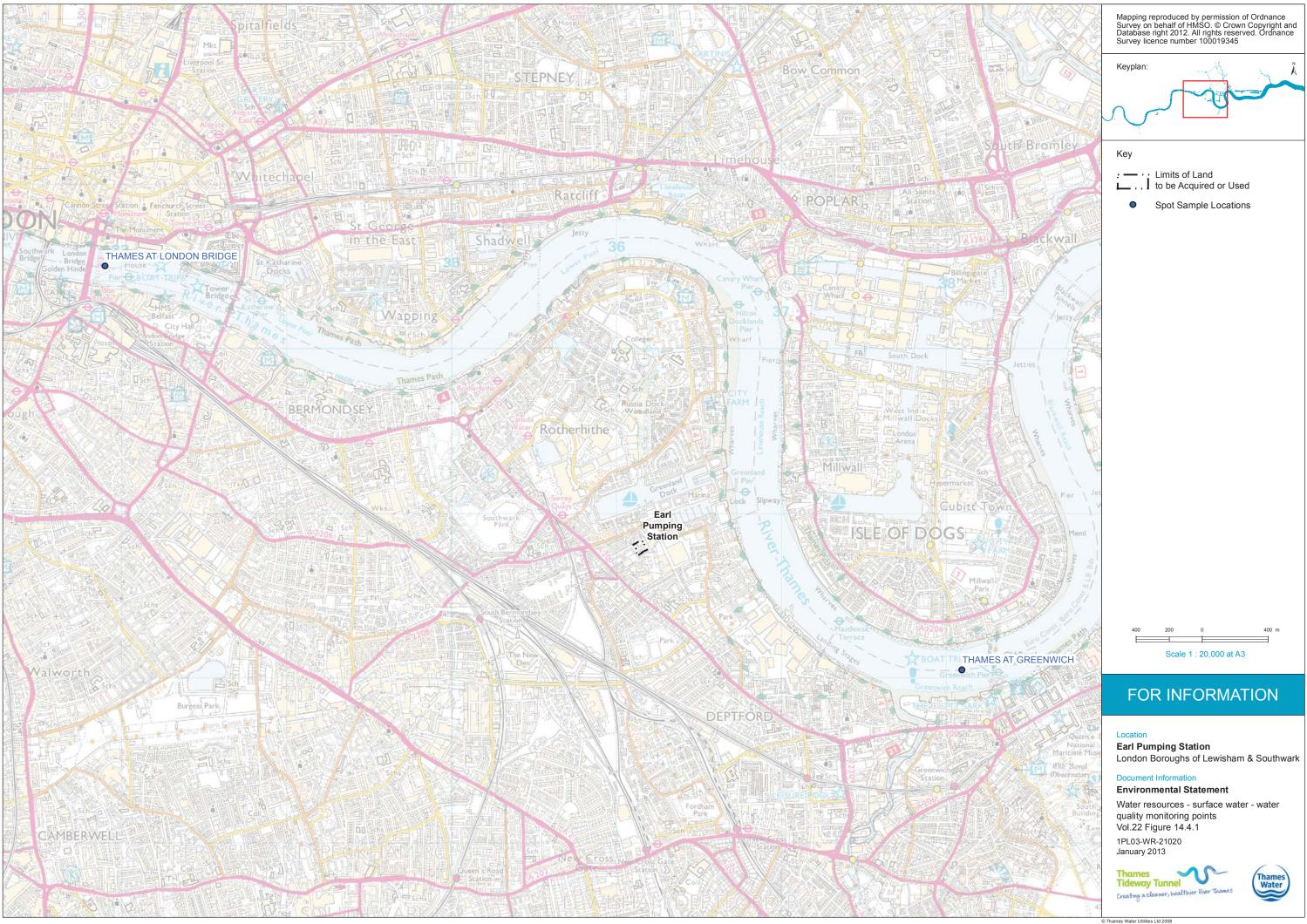


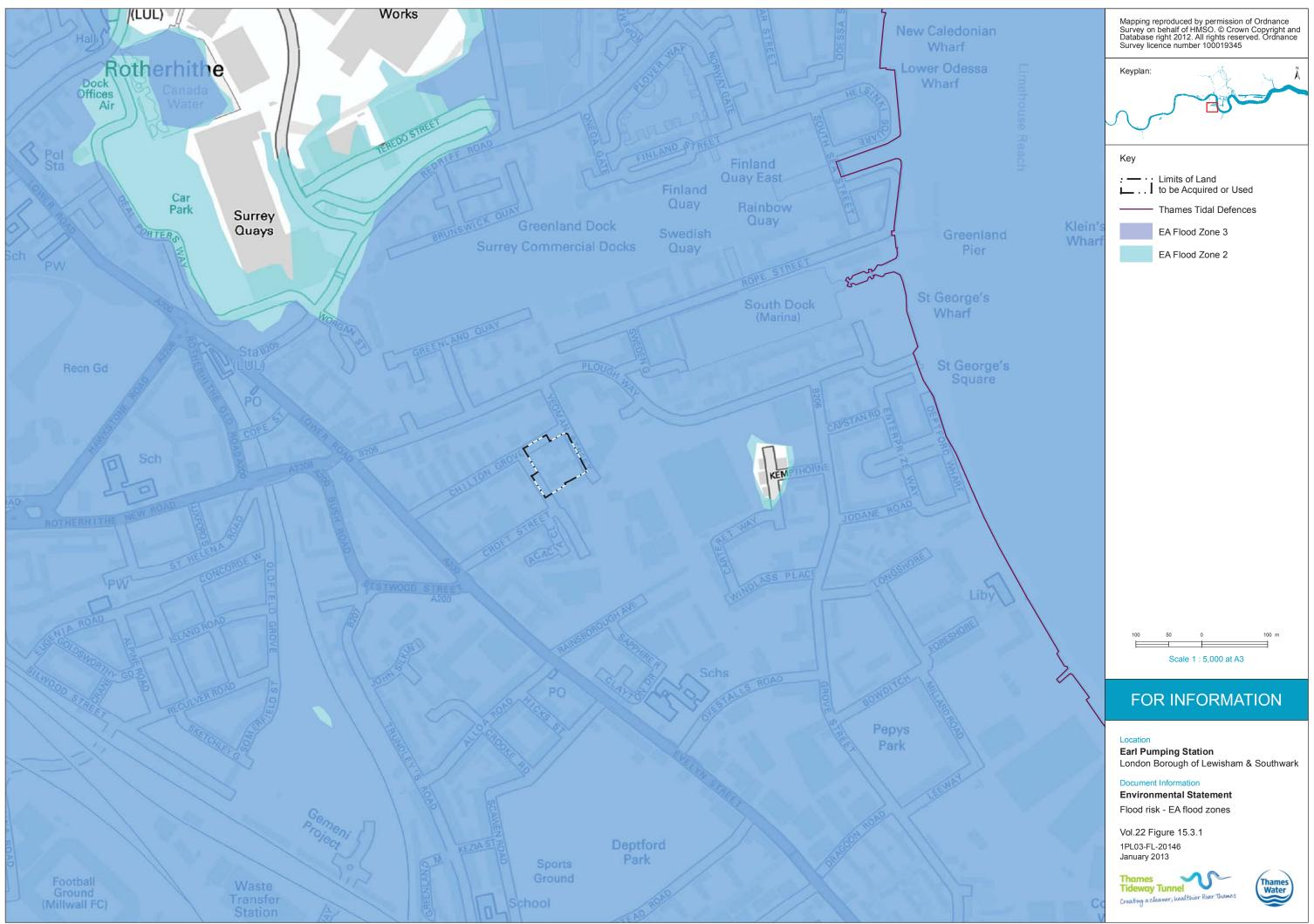


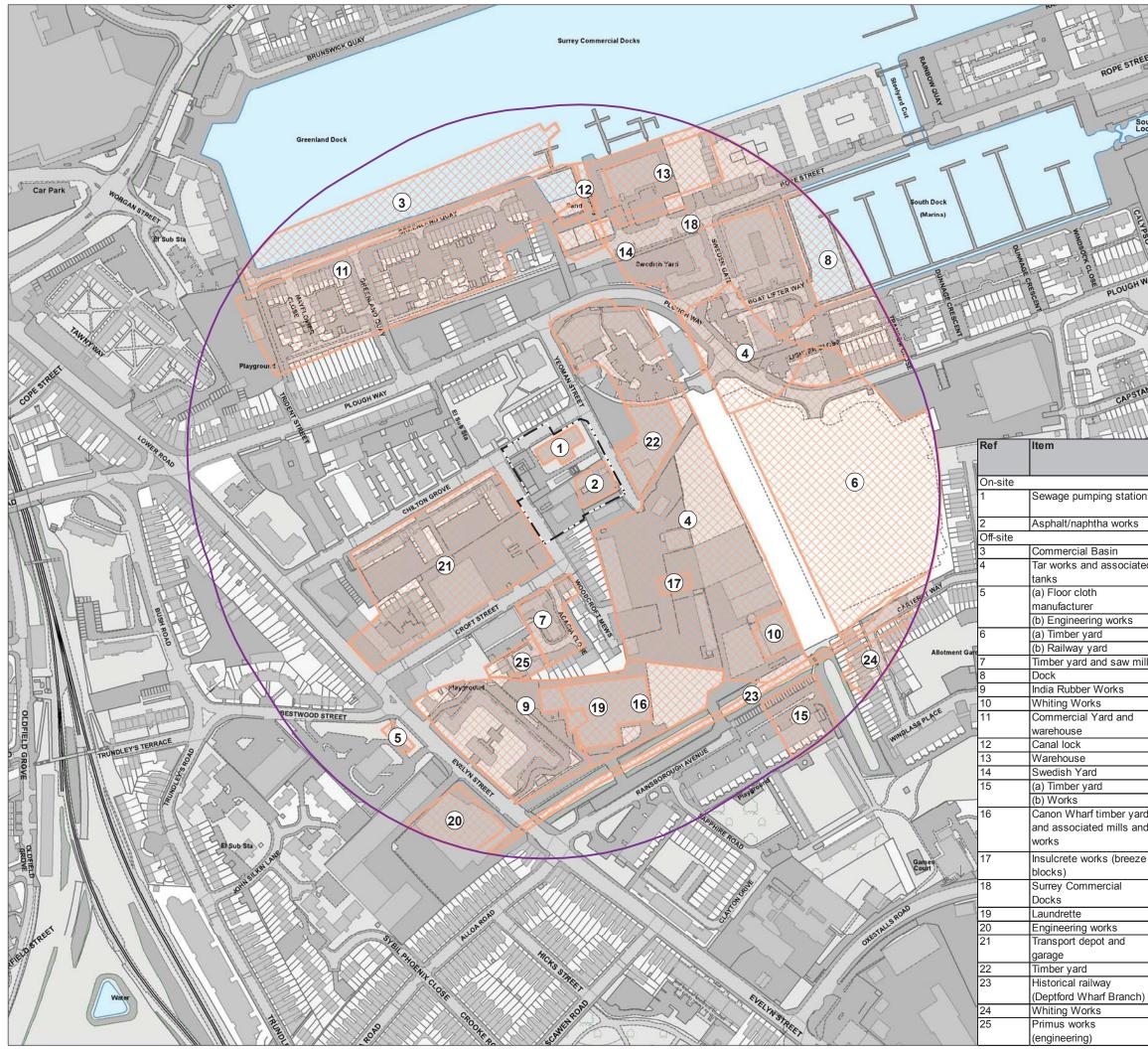






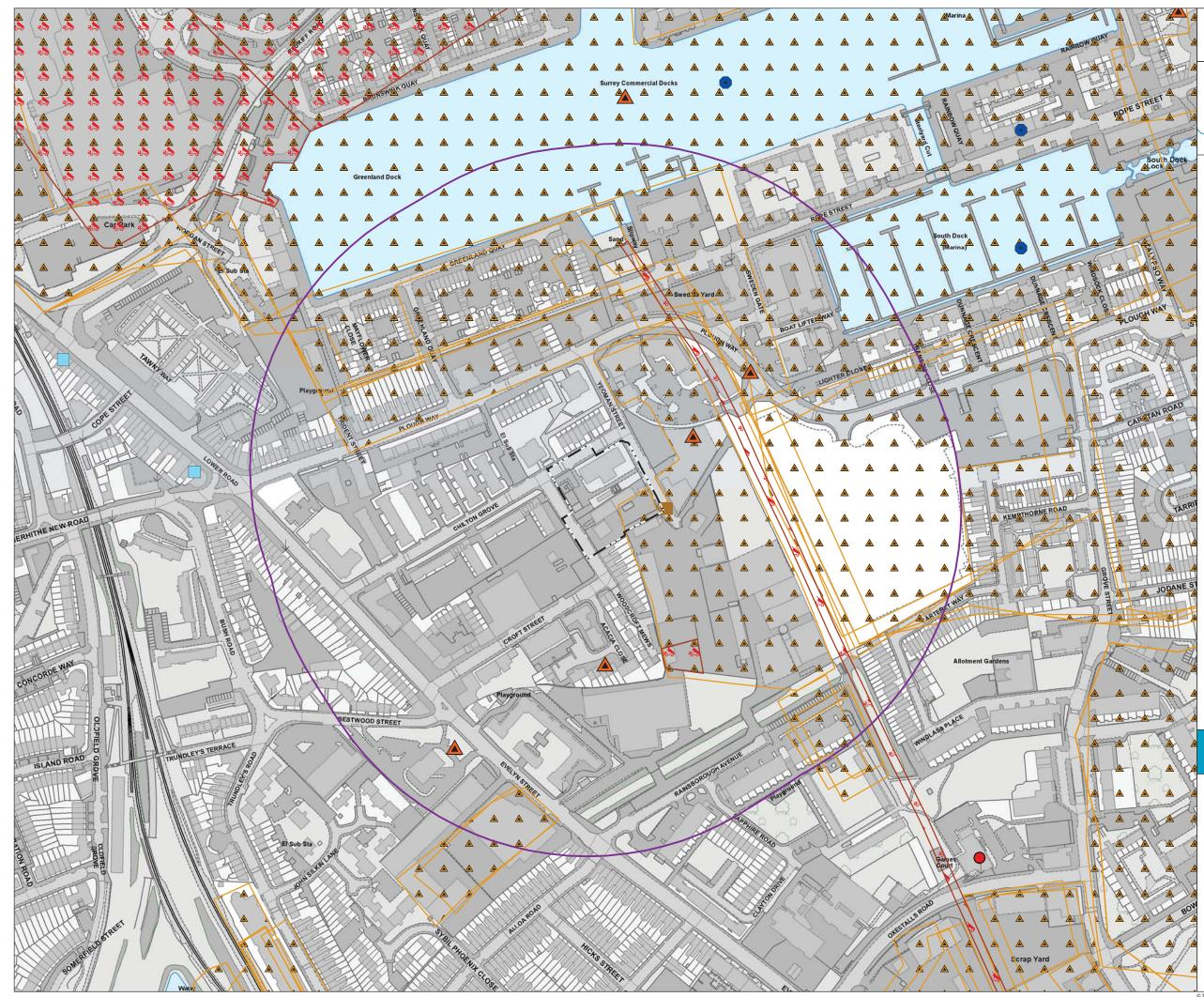




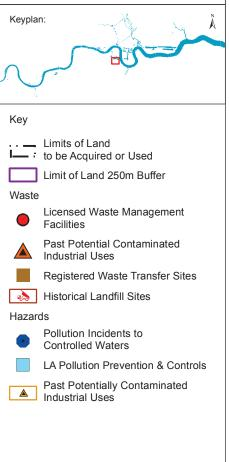


EET		Mapping reproduced by permission of Ordnance Survey on behalf of HMSO. © Crown Copyright and Database right 2012. All rights reserved. Ordnance Survey licence number 100019345
E O	Muc	Keyplan:
out	h.Dock	
		Кеу
		Limits of Land
MANOSOME.		Limit of Land 250m Buffer
WA		Potentially Contaminating Land-Uses
Mir	ST GEORGE'S SQUA	
Ph	A	
A		
AN	ROAD	
appaulae		
L	Inferred date of	
	operation	
n	c late1940s/1950-	
	present c1874-c1880	
	c1874	
ed	c1874-c1896	
	c1874–c1880	
	c1970	
	c1874–c1970	
	c1896–c1967	
nill	c1896-present	
	c1896-present	
	c1896	
	c1896-c1972	
	c1896-c1985	40 20 0 40 m
	c1916-present	Scale 1 : 3,000 at A3
	c1916-c1981	
	c1916-c1985	
	c1949-c1960	FOR INFORMATION
لمع	c1960-c1970	
rd	c1950-c1970	
nd		Location
	1070	Earl Pumping Station
e	c1950-present	London Borough of Lewisham
	c1970-c1985	Document Information Environmental Statement
	c1985	Land quality - potentially contaminating
	c1970	land-uses
	c1970	Vol.22 Figure F.1.1 1PL03-LQ-30108
	c1970	January 2013
	c1916	
ו)		Thames Thames
	c1916	Tideway Tunnel Creating a cleaner, healthier Rher Thanes
	c1950	Creating a cleaner, neurina cleaner
		© Thames Water Utilities Ltd 2008





Mapping reproduced by permission of Ordnance Survey on behalf of HMSO. © Crown Copyright and Database right 2012. All rights reserved. Ordnance Survey licence number 100019345





FOR INFORMATION

Location Earl Pumping Station London Borough of Lewisham

Document Information Environmental Statement Land quality - hazard and waste sites

Vol.22 Figure F.1.3 1PL03-LQ-30107 January 2013







This page is intentionally left blank

Copyright notice

Copyright © Thames Water Utilities Limited January 2013. All rights reserved.

Any plans, drawings, designs and materials (materials) submitted by Thames Water Utilities Limited (Thames Water) as part of this application for Development Consent to the Planning Inspectorate are protected by copyright. You may only use this material (including making copies of it) in order to (a) inspect those plans, drawings, designs and materials at a more convenient time or place; or (b) to facilitate the exercise of a right to participate in the pre-examination or examination stages of the application which is available under the Planning Act 2008 and related regulations. Use for any other purpose is prohibited and further copies must not be made without the prior written consent of Thames Water.

Thames Water Utilities Limited

Clearwater Court, Vastern Road, Reading RG1 8DB

The Thames Water logo and Thames Tideway Tunnel logo are © Thames Water Utilities Limited. All rights reserved.

DCO-DT-000-ZZZZZ-060222

