Thames Water

Development Consent Order

Application Reference Number: WWO10001

Documents for Certification September 2014

We, Lindsay Speed and Sarah Fairbrother hereby certify that this is a true copy of the environmental statement referred to in Article 61 (1) (f) of the Thames Water Utilities Limited (Thames Tideway Tunnel) Order 2014.

Lidsay Speed

Saran Firbnither

September 2014



Thames Water Utilities Limited

Application for Development Consent

Application Reference Number: WWO10001

Environmental Statement


Doc Ref: **6.2.05**

Volume 5: Hammersmith Pumping Station figures

APFP Regulations 2009: Regulation **5(2)(a)**







Environmental Statement

List of contents

Environmenta	Statement glossary and abbreviations
Volume 1	Introduction to the Environmental Statement
Volume 2	Environmental assessment methodology
Volume 3	Project-wide effects assessment
Volume 4	Acton Storm Tanks site assessment
Volume 5	Hammersmith Pumping Station site assessment
Volume 6	Barn Elms site assessment
Volume 7	Putney Embankment Foreshore site assessment
Volume 8	Dormay Street site assessment
Volume 9	King George's Park site assessment
Volume 10	Carnwath Road Riverside site assessment
Volume 11	Falconbrook Pumping Station site assessment
Volume 12	Cremorne Wharf Depot site assessment
Volume 13	Chelsea Embankment Foreshore site assessment
Volume 14	Kirtling Street site assessment
Volume 15	Heathwall Pumping Station site assessment
Volume 16	Albert Embankment Foreshore site assessment
Volume 17	Victoria Embankment Foreshore site assessment
Volume 18	Blackfriars Bridge Foreshore site assessment
Volume 19	Shad Thames Pumping Station site assessment
Volume 20	Chambers Wharf site assessment
Volume 21	King Edward Memorial Park Foreshore site assessment
Volume 22	Earl Pumping Station site assessment
Volume 23	Deptford Church Street site assessment
Volume 24	Greenwich Pumping Station site assessment
Volume 25	Abbey Mills Pumping Station site assessment
Volume 26	Beckton Sewage Treatment Works site assessment
Volume 27	Minor works sites assessment

This page is intentionally blank

Environmental Statement

Volume 5 Hammersmith Pumping Station site assessment

List of contents

Section 1	Introduction
Section 2	Site context
Section 3	Proposed development
Section 4	Air quality and odour
Section 5	Ecology – aquatic
Section 6	Ecology – terrestrial
Section 7	Historic environment
Section 8	Land quality
Section 9	Noise and vibration
Section 10	Socio-economics
Section 11	Townscape and visual
Section 12	Transport
Section 13	Water resources – groundwater
Section 14	Water resources – surface water
Section 15	Water resources – flood risk
Volume E Hemi	navamith Dumning Station figure

Volume 5 Hammersmith Pumping Station figures

Section 1	Plans from the Book of Plans	
	i land home the book of i land	

Section 2 Environmental impact assessment figures

Volume 5 Hammersmith Pumping Station appendices

Introduction		
Air quality and odour		
Ecology - aquatic		
Ecology – terrestrial		
Historic environment		
Land quality		

Appendix G Noise and vibration

Appendix H Socio-economics

Appendix I Townscape and visual

Appendix J Transport

Appendix K Water resources – groundwater

Appendix L Water resources – surface water

Appendix M Water resources – flood risk

Appendix N Development schedule

Environmental Statement

Volume 5 Hammersmith Pumping Station figures

List of contents

	1
Section 1: Plans from the Book of Plans	
Site works parameter plan	
Demolition and site clearance plan	
Access plan	
Proposed site features plan	
Construction phases - phase 1 Site setup, shaft construction & tunnelling	
Construction phases - phase 2 Construction of other structures	
Transport - existing highway layout	
Transport - highway layout during construction area 1 work phase 1 and 2	
Transport - permanent highway layout area 1 work	
Section 2: Environmental impact assessment figures	
Site location plan	Vol 5 Figure 2.1.1
Land use	Vol 5 Figure 2.1.2
Environmental setting	Vol 5 Figure 2.1.3
Base case and cumulative development projects	Vol 5 Figure 3.5.1
Air quality and odour - air quality monitoring sites	Vol 5 Figure 4.4.1
Air quality and odour - H2S monitoring locations	Vol 5 Figure 4.4.2
Air quality and odour - modelled air quality receptors	Vol 5 Figure 4.4.3
Air quality and odour - annual mean NO2 for 2010 baseline	Vol 5 Figure 4.5.1
Air quality and odour - annual mean NO2 for peak construction year base case	Vol 5 Figure 4.5.2
Air quality and odour - annual mean NO2 for peak construction year	
development case	Vol 5 Figure 4.5.3
Air quality and odour - annual mean NO2 Impact for peak construction year	Vol 5 Figure 4.5.4
Air quality and odour - annual mean PM10 for 2010 baseline	Vol 5 Figure 4.5.5
Air quality and odour - annual mean PM10 for peak construction year base case	Vol 5 Figure 4.5.6
Air quality and odour - annual mean PM10 for peak construction year	
development case	Vol 5 Figure 4.5.7
Air quality and odour - annual mean PM10 Impact for peak construction year	Vol 5 Figure 4.5.8
Aquatic ecology - habitats and sampling locations	Vol 5 Figure 5.4.1
Terrestrial ecology - designated sites	Vol 5 Figure 6.4.1
Terrestrial ecology - Phase 1 Habitat Survey	Vol 5 Figure 6.4.2
Terrestrial ecology - bat triggering (remote recording) survey	Vol 5 Figure 6.4.3
Historic environment - historic environment features map	Vol 5 Figure 7.4.1
Historic environment - historic character and setting of heritage assets	Vol 5 Figure 7.4.2
Noise and vibration - receptor locations	Vol 5 Figure 9.4.1
Socio-economics - context plan	Vol 5 Figure 10.4.1

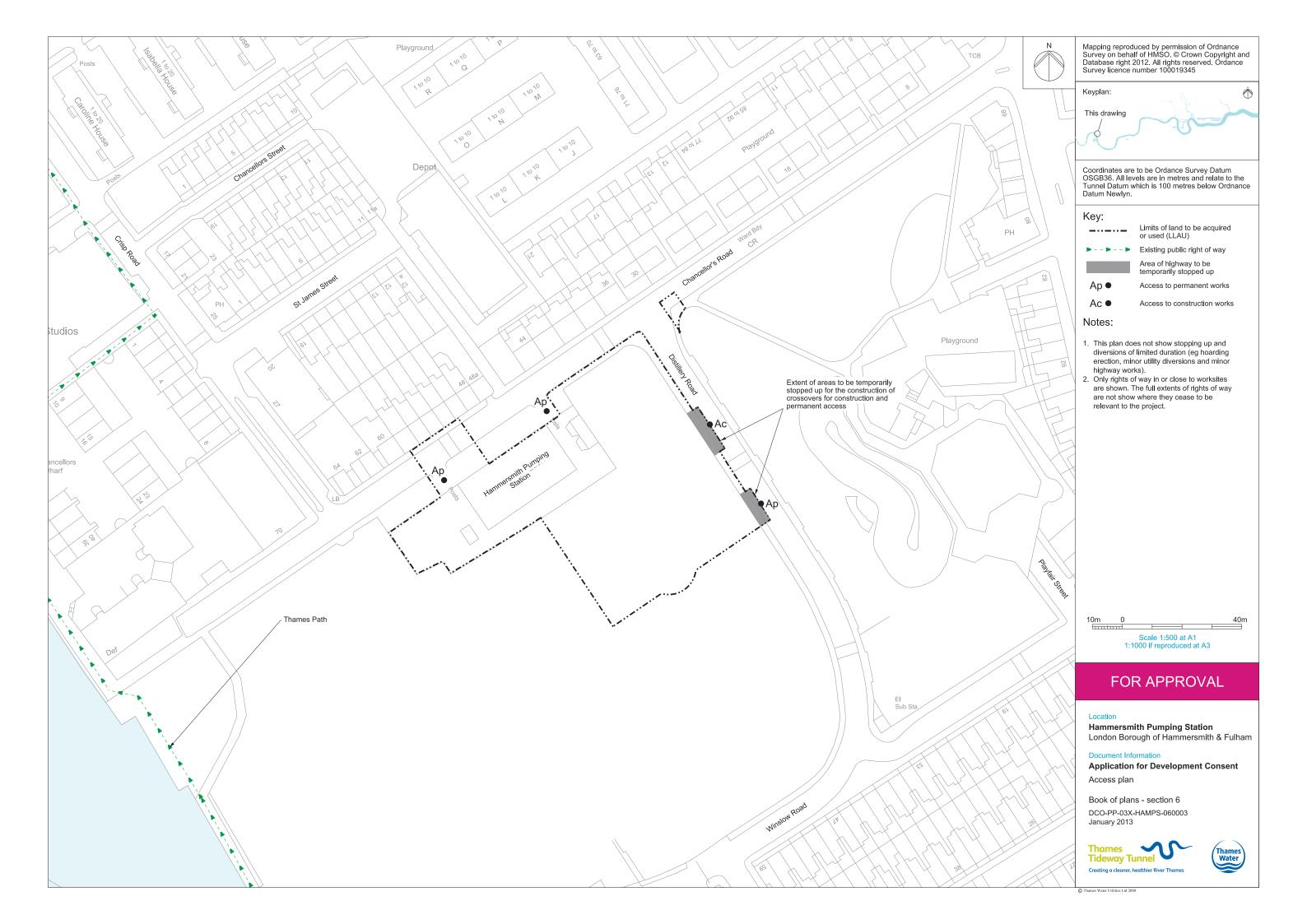
Vol 5 Figure 11.4.1
Vol 5 Figure 11.4.2
Vol 5 Figure 11.4.3
Vol 5 Figure 11.4.4
Vol 5 Figure 11.4.5
Vol 5 Figure 12.2.1
Vol 5 Figure 12.4.1
Vol 5 Figure 12.4.2
Vol 5 Figure 12.4.3
Vol 5 Figure 12.4.4
Vol 5 Figure 12.4.5
Vol 5 Figure 12.4.6
Vol 5 Figure 12.4.7
Vol 5 Figure 13.4.1
Vol 5 Figure 13.4.2
Vol 5 Figure 13.4.3
Vol 5 Figure 14.4.1
Vol 5 Figure 15.3.1
Vol 5 Figure F.1.1
Vol 5 Figure F.1.2
Vol 5 Figure F.1.3
Vol 5 Figure G.1.

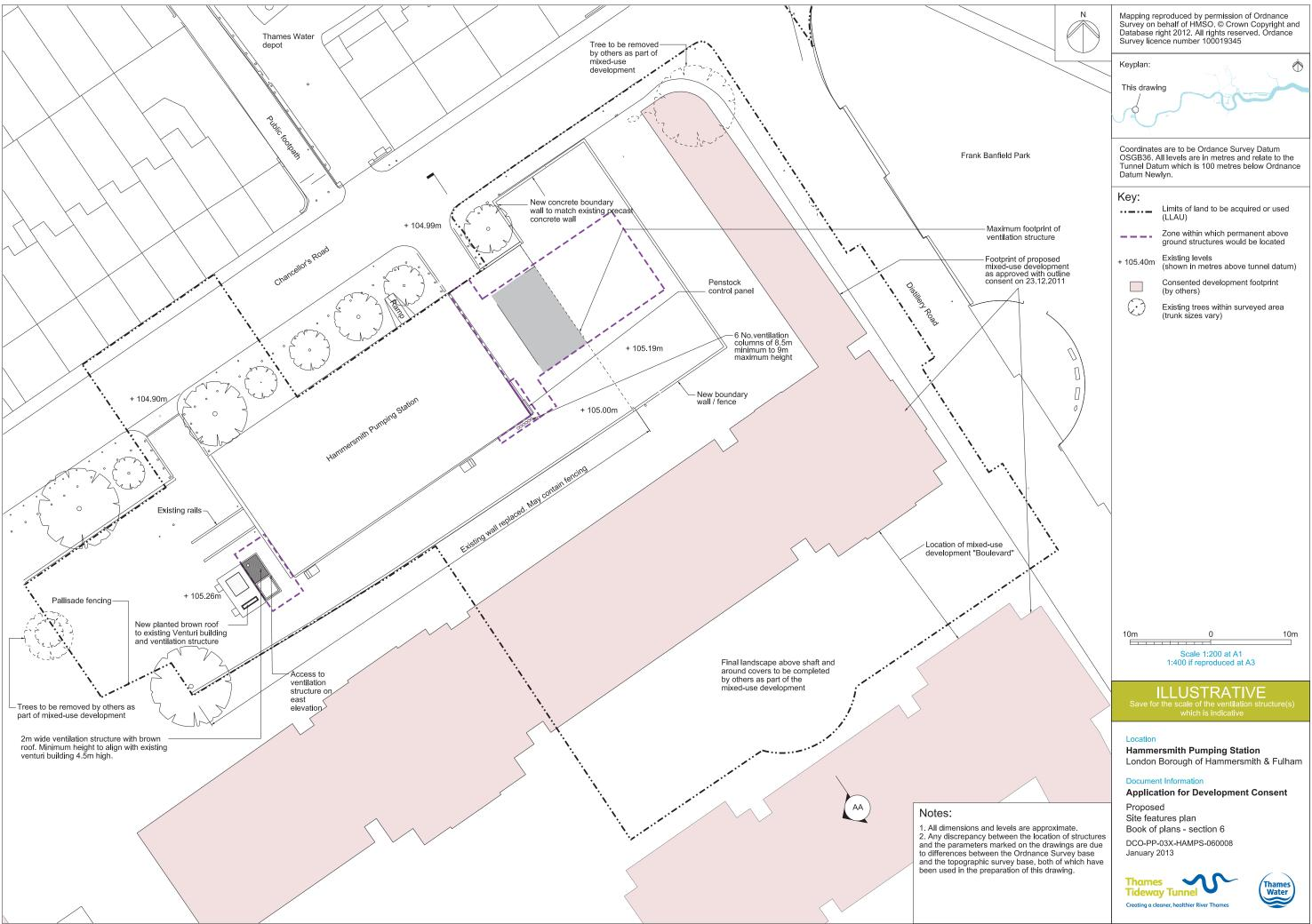
1 Plans from the Book of Plans

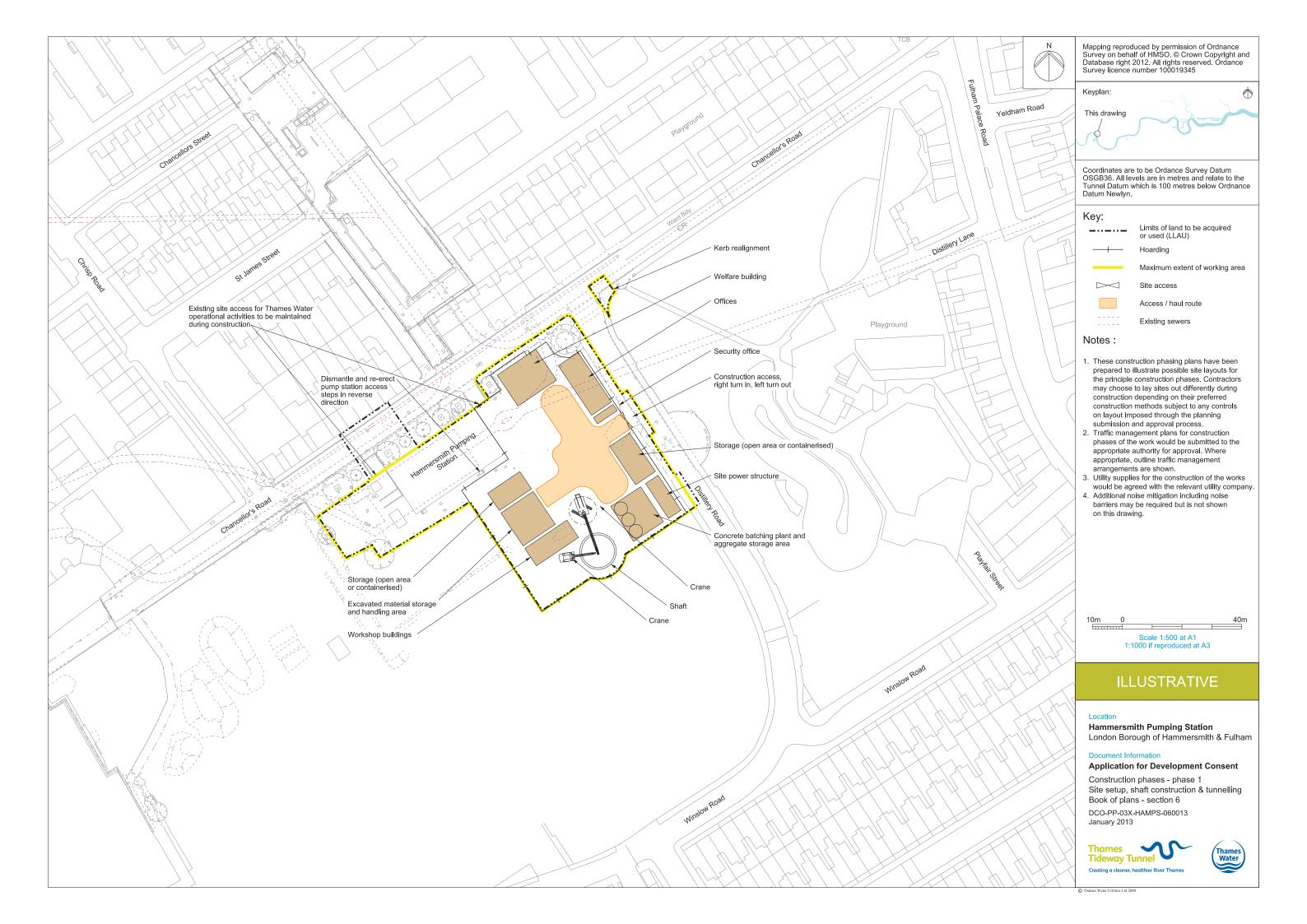
Environmental Statement		
	This page is intentionally blank	

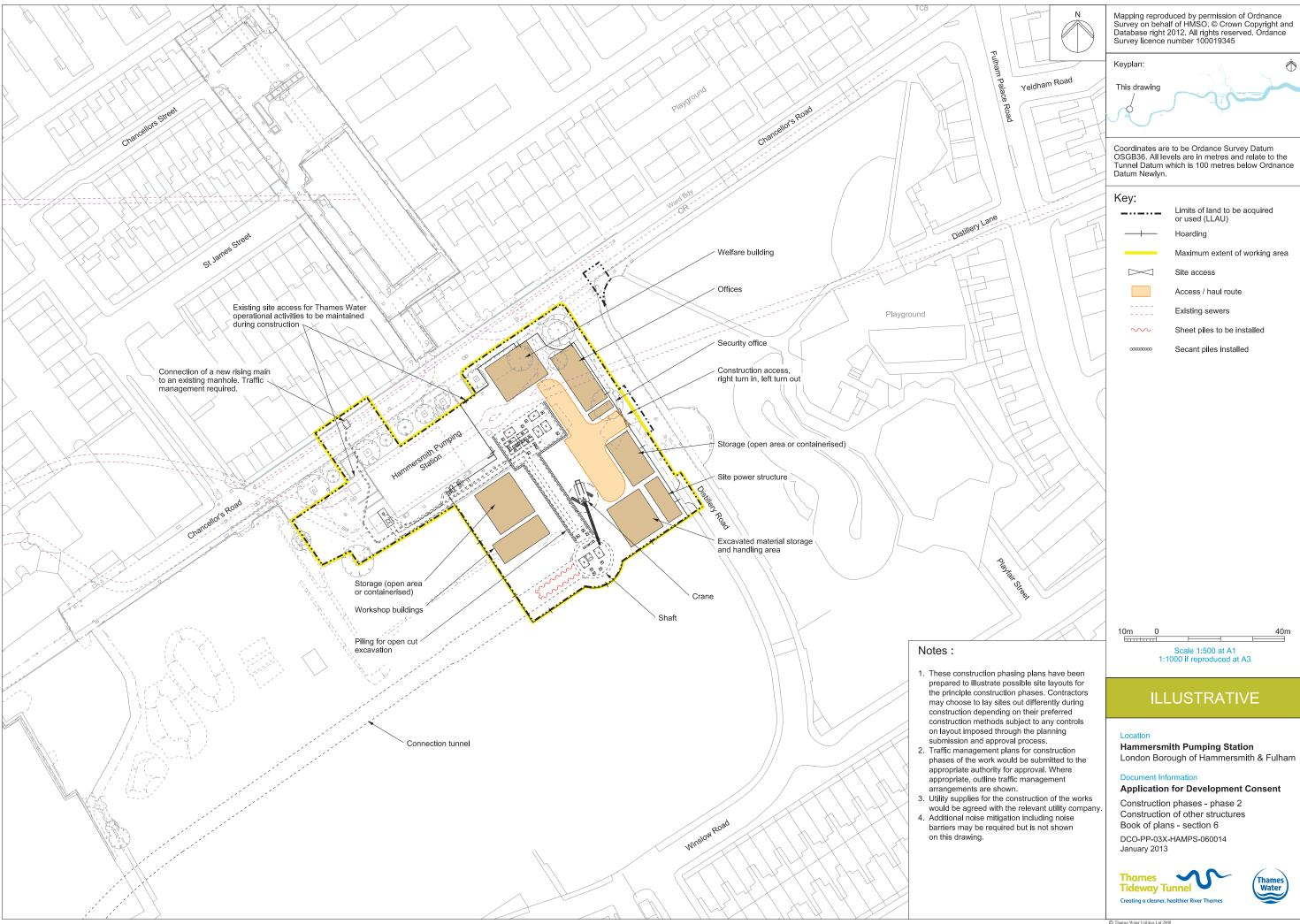















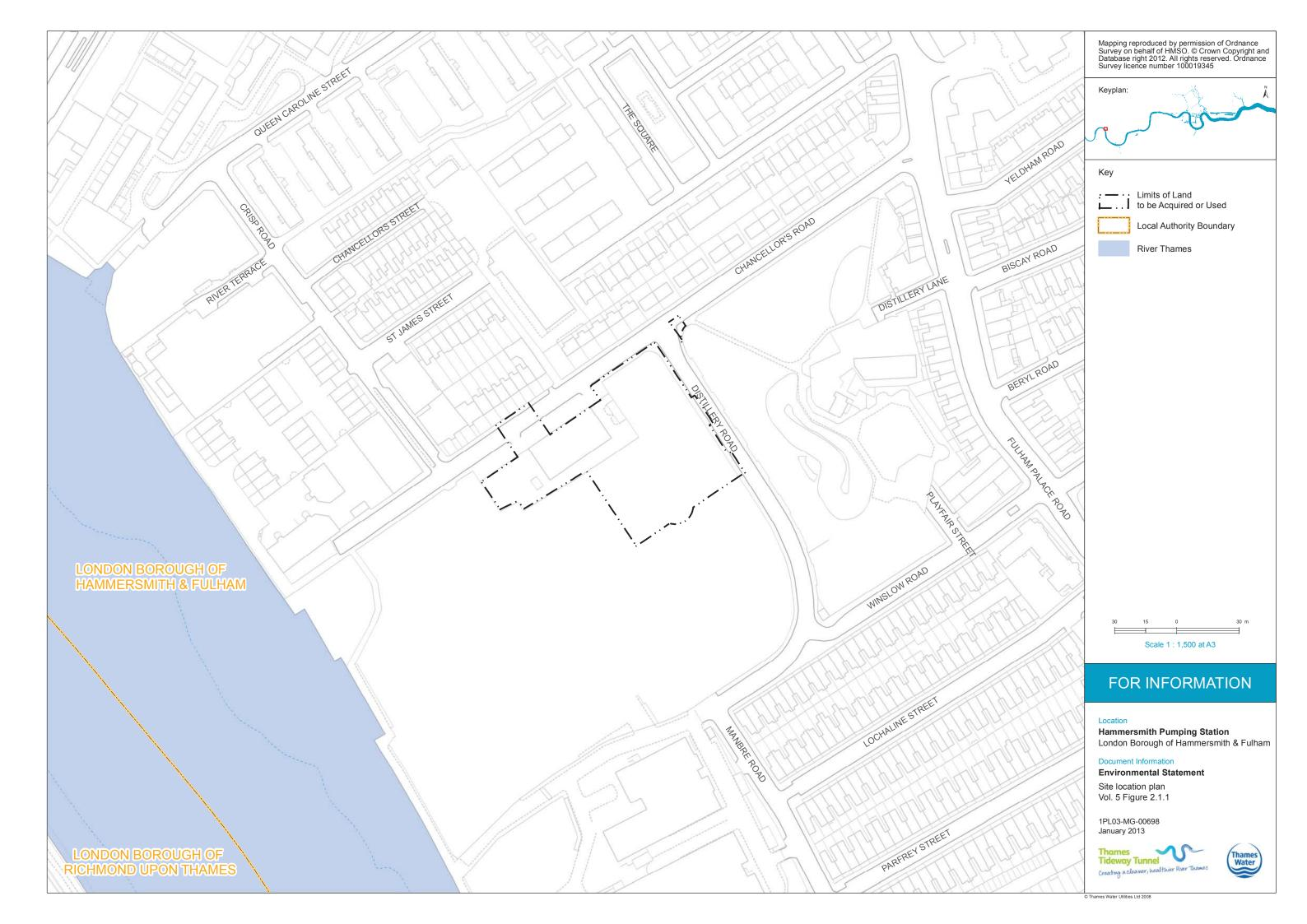


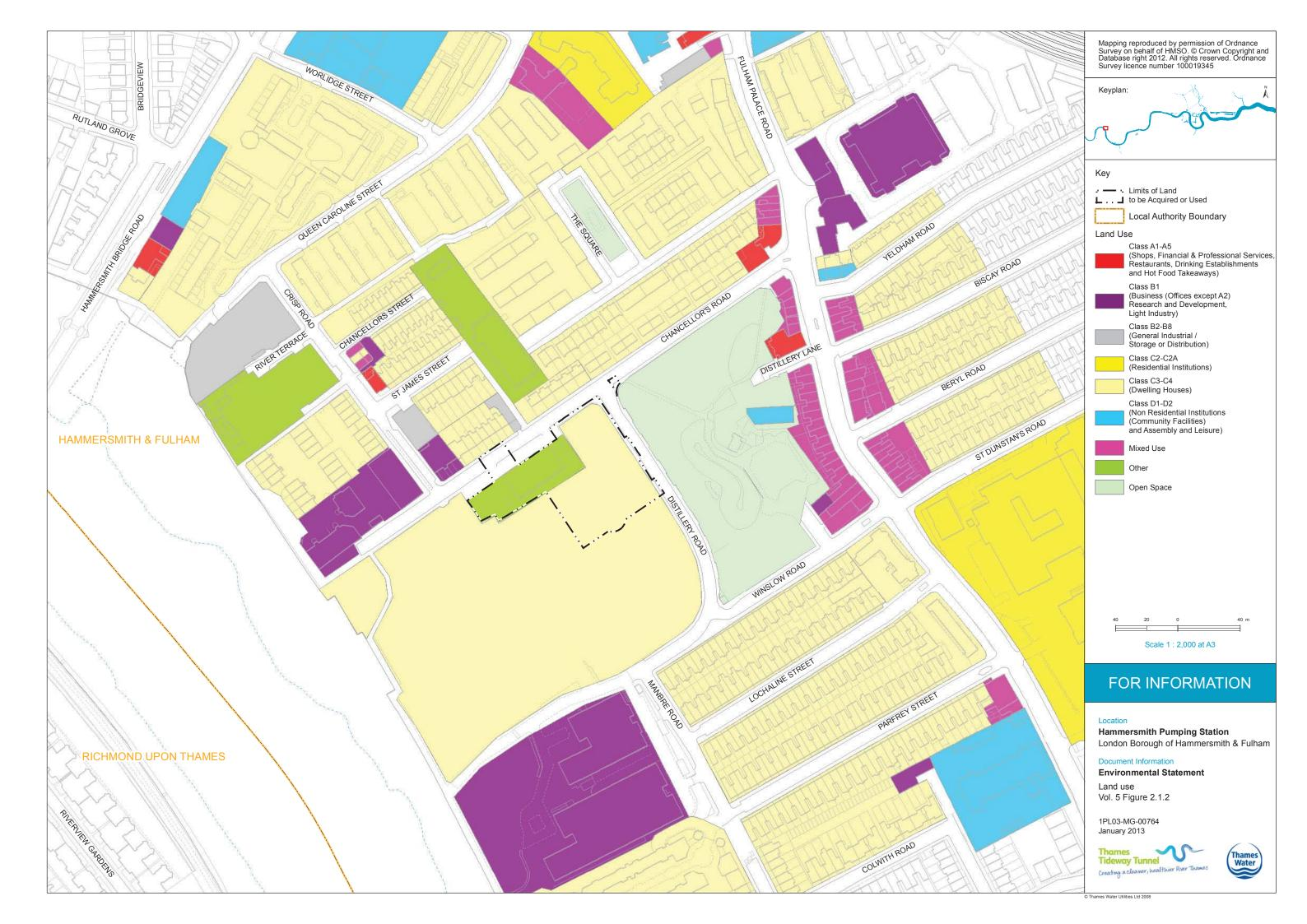


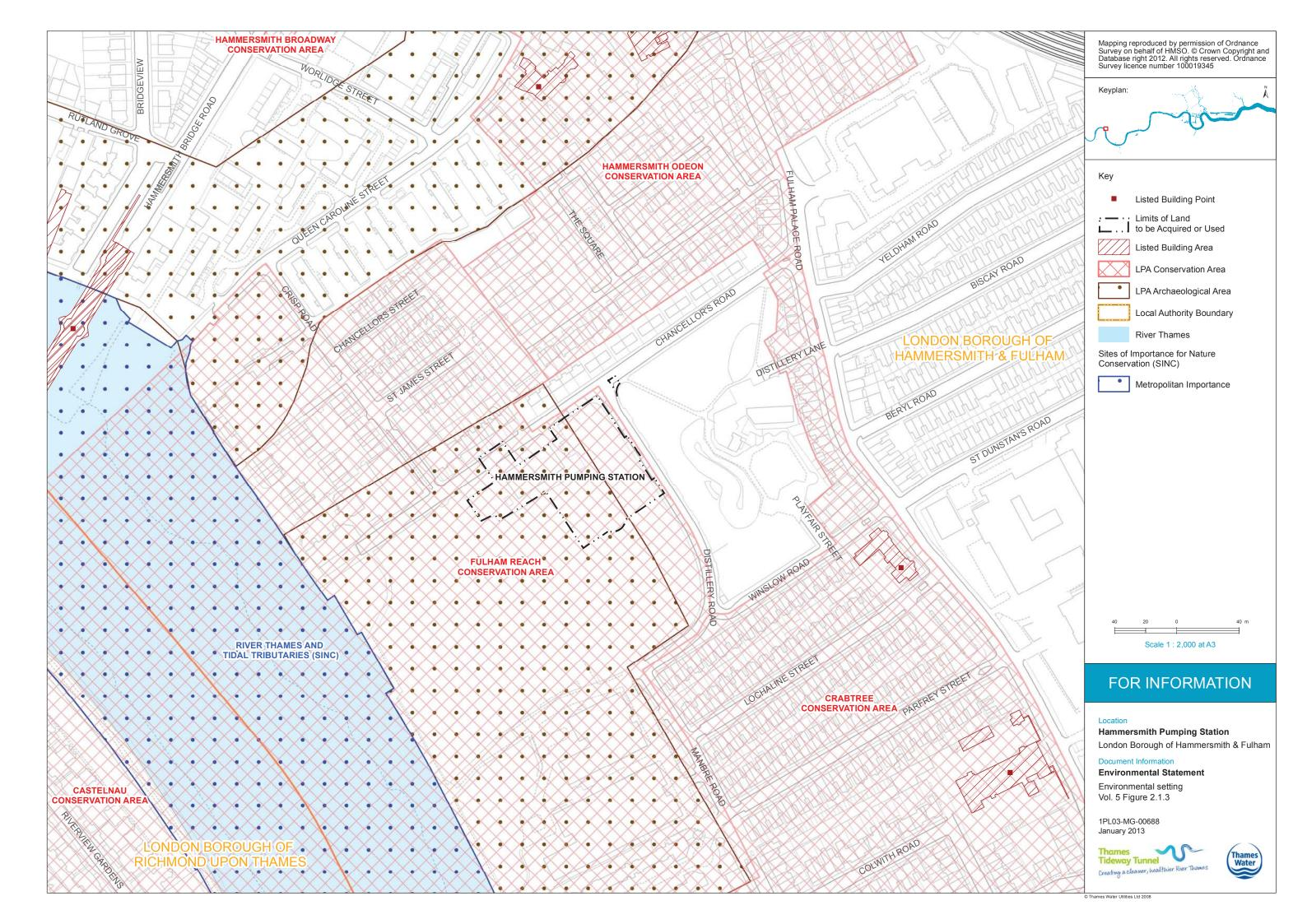


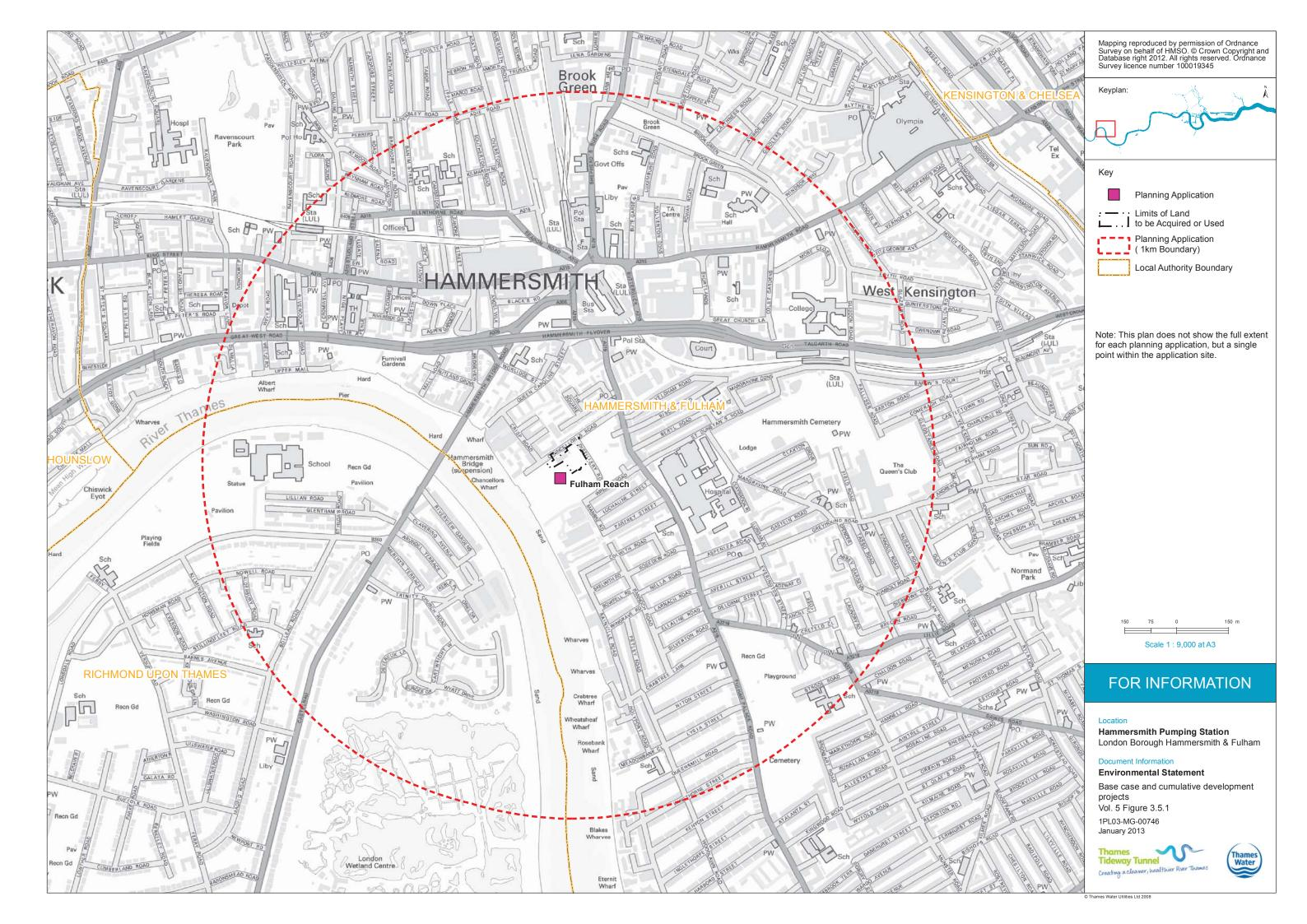
2 Environmental impact assessment figures

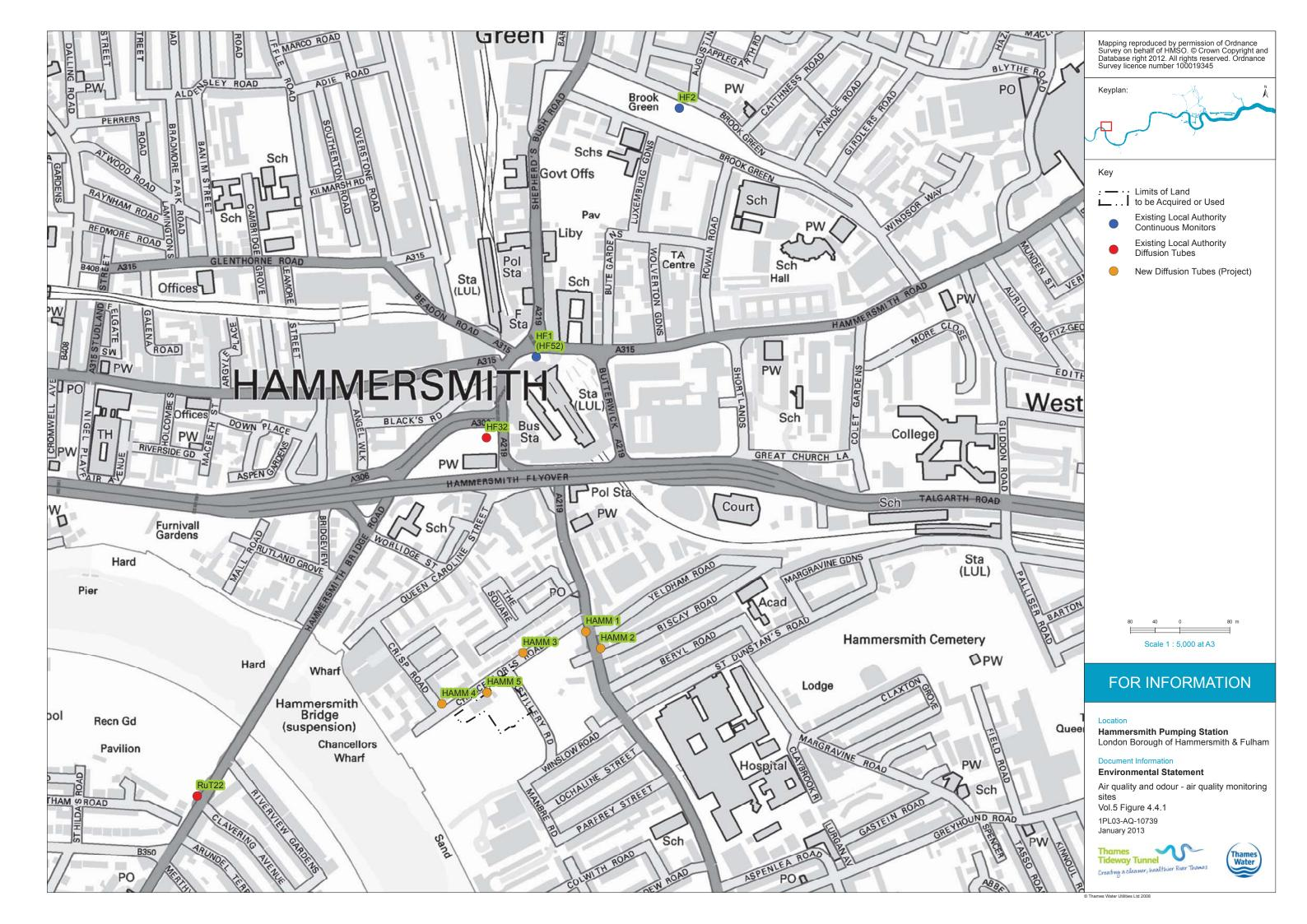
Environmental Statement		
	This page is intentionally blank	

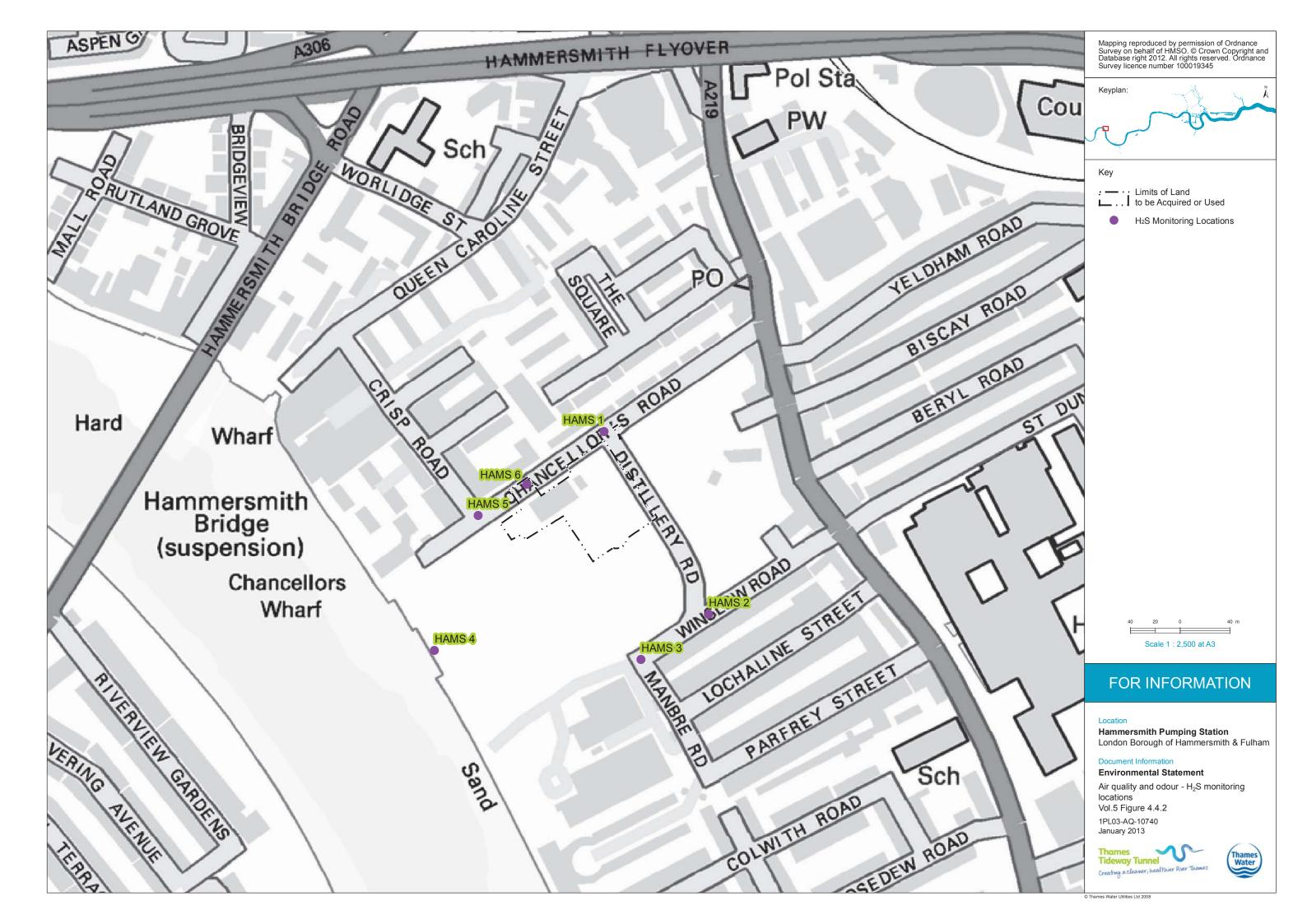


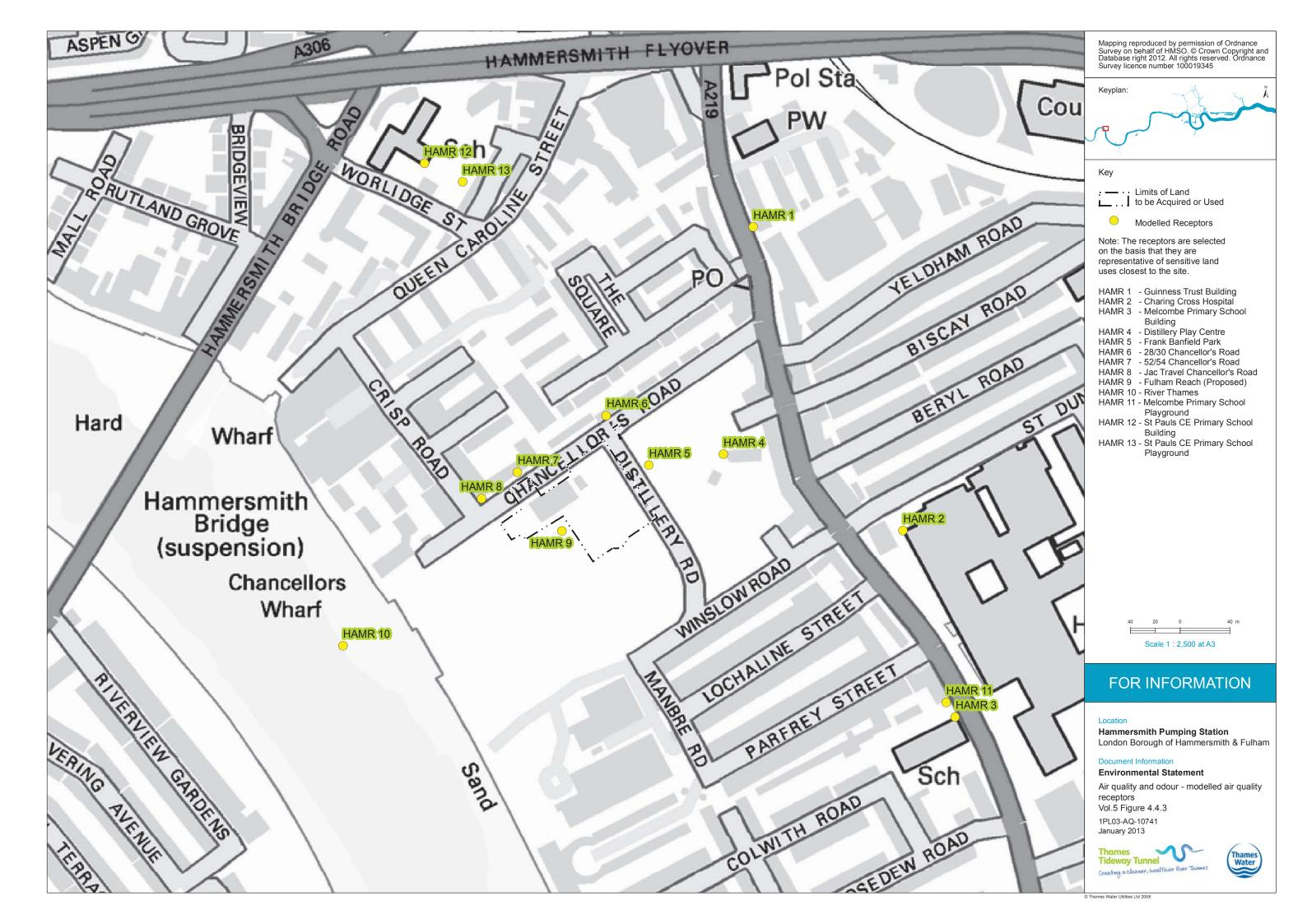


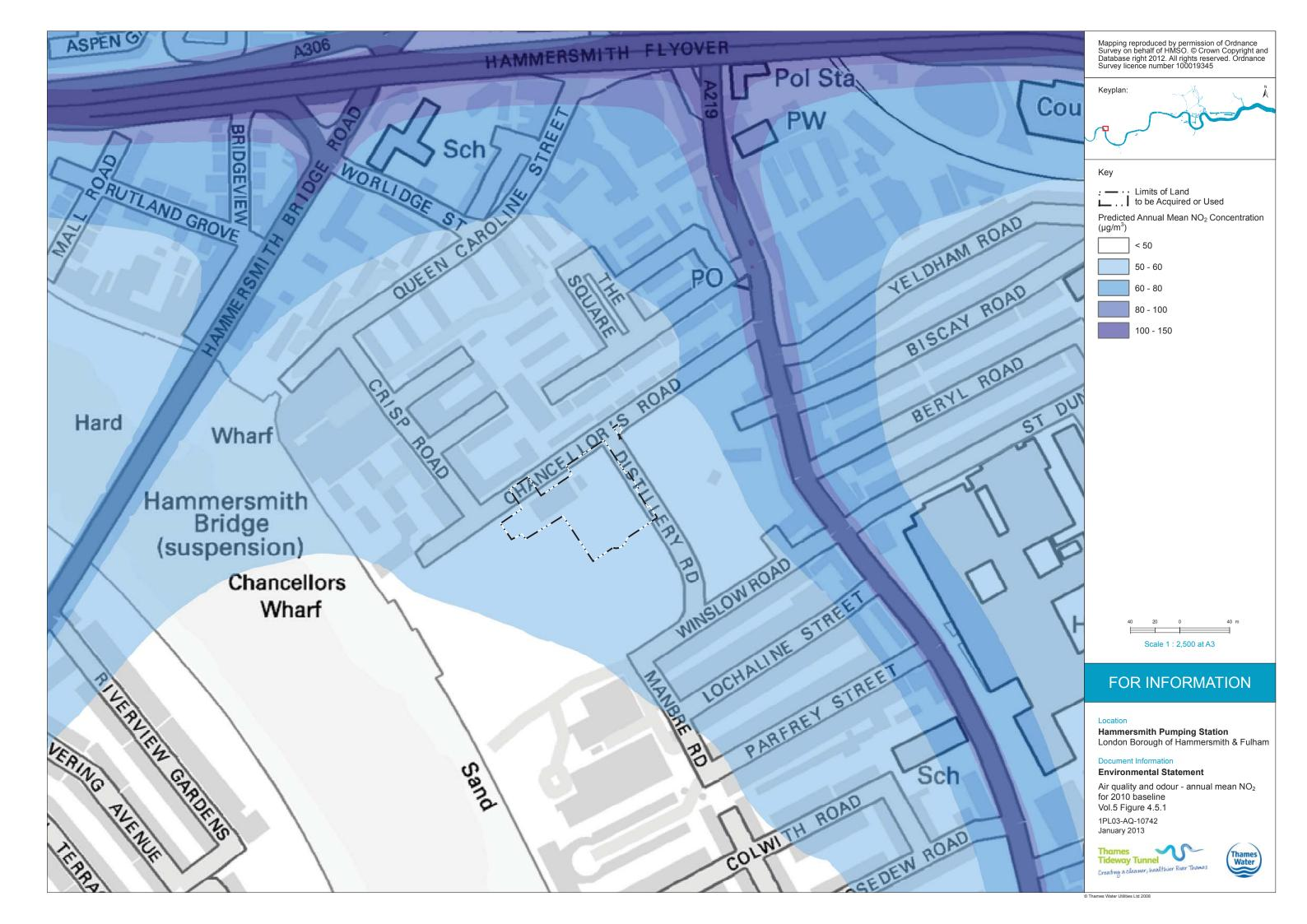


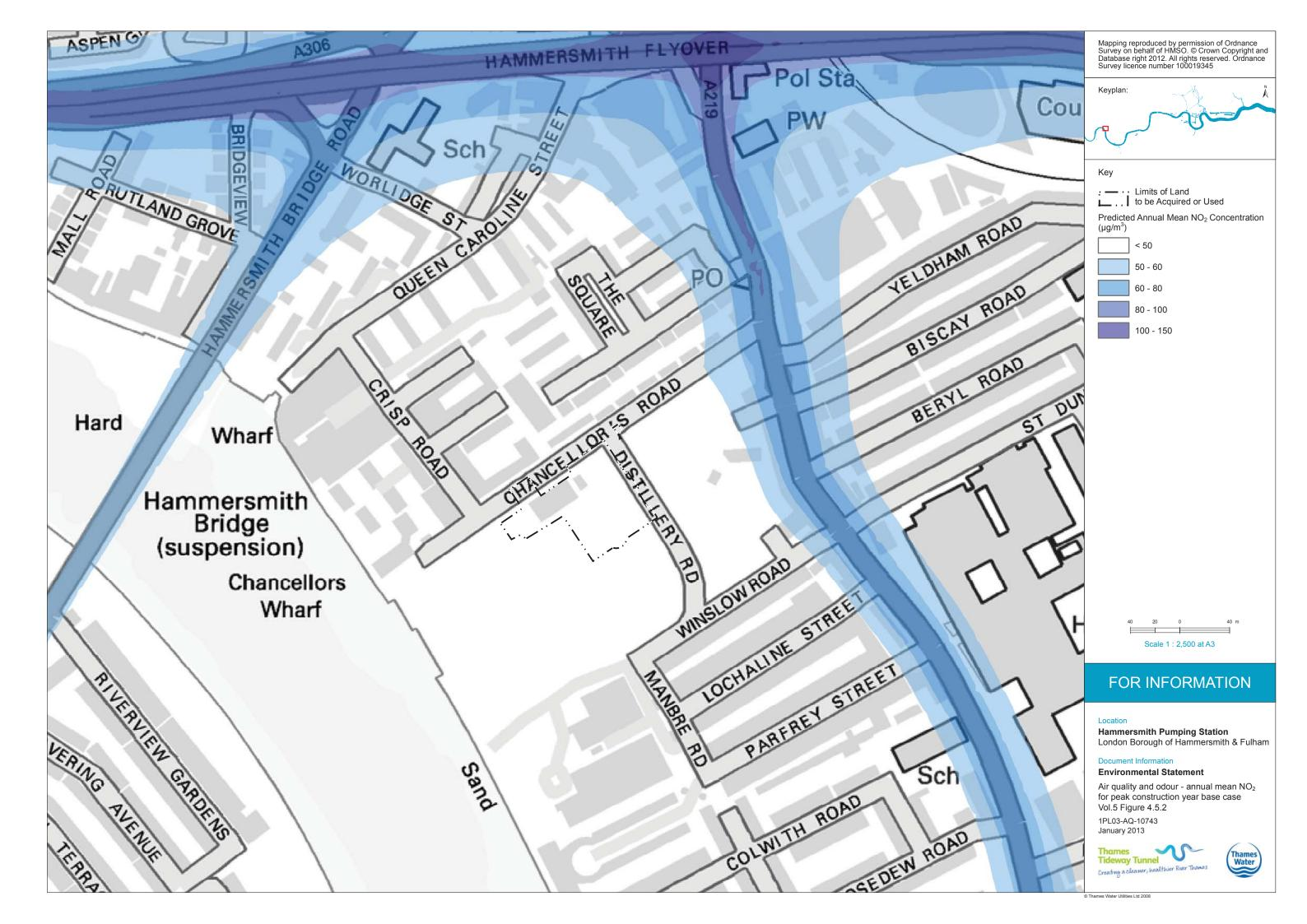




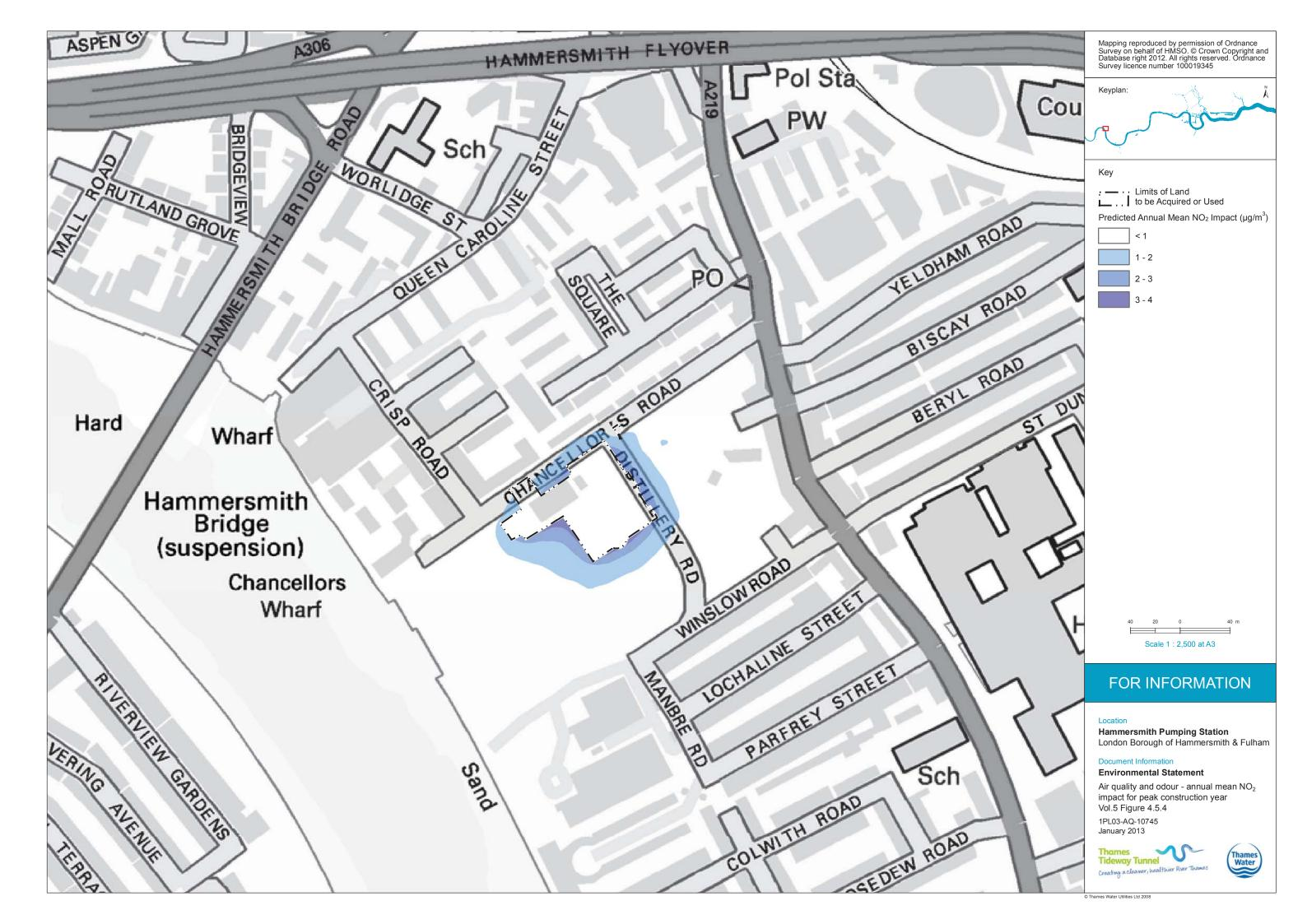


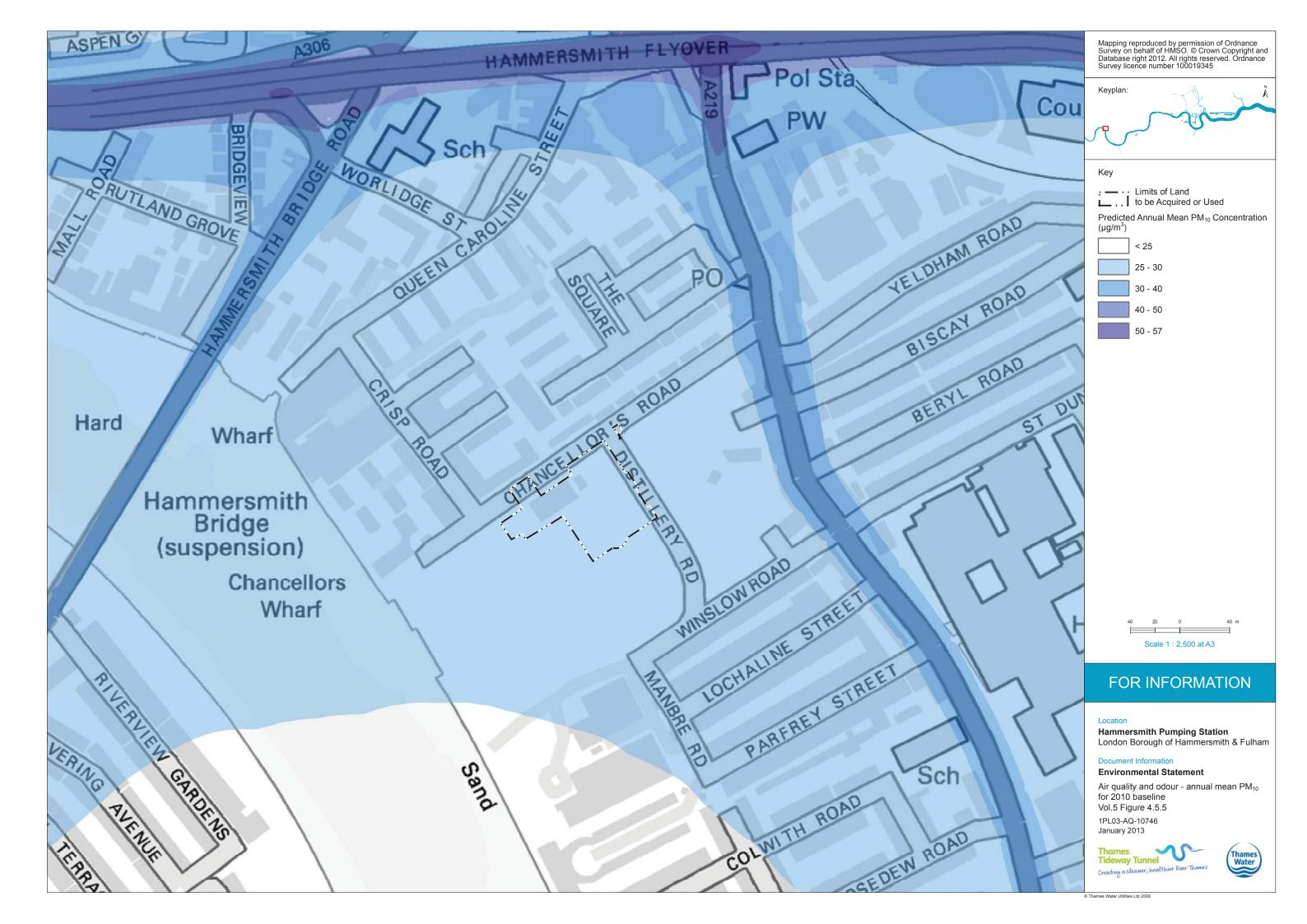


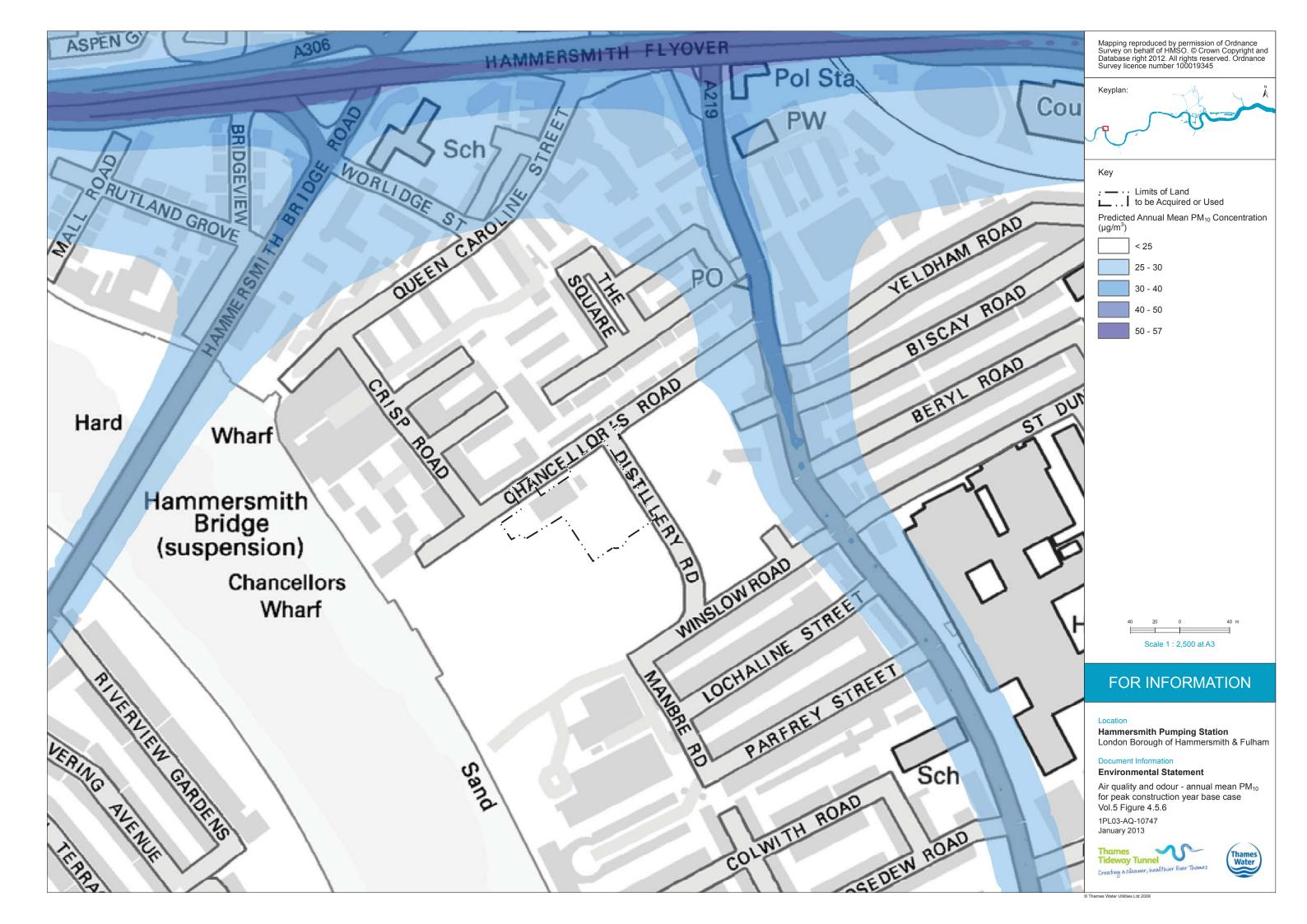


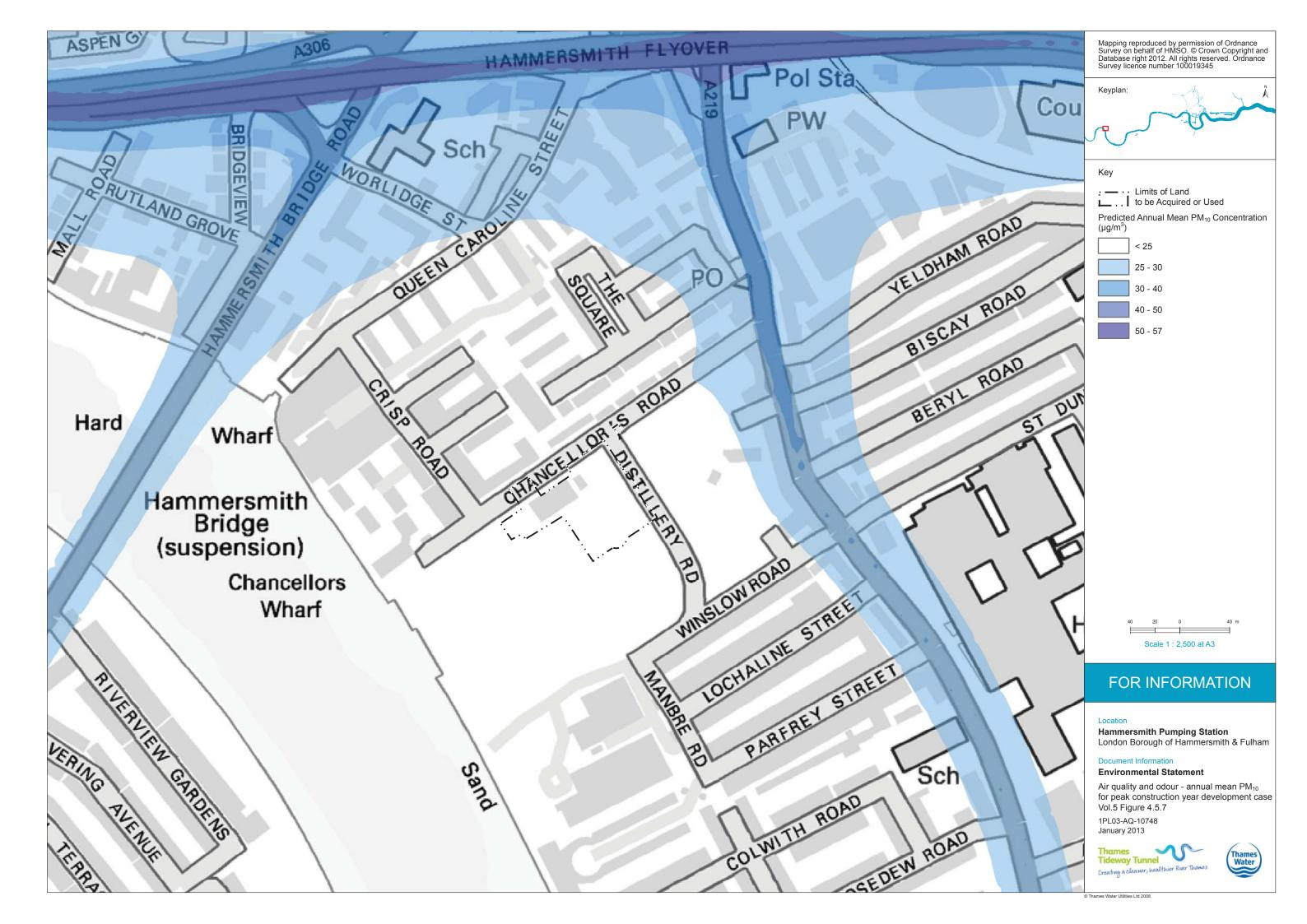


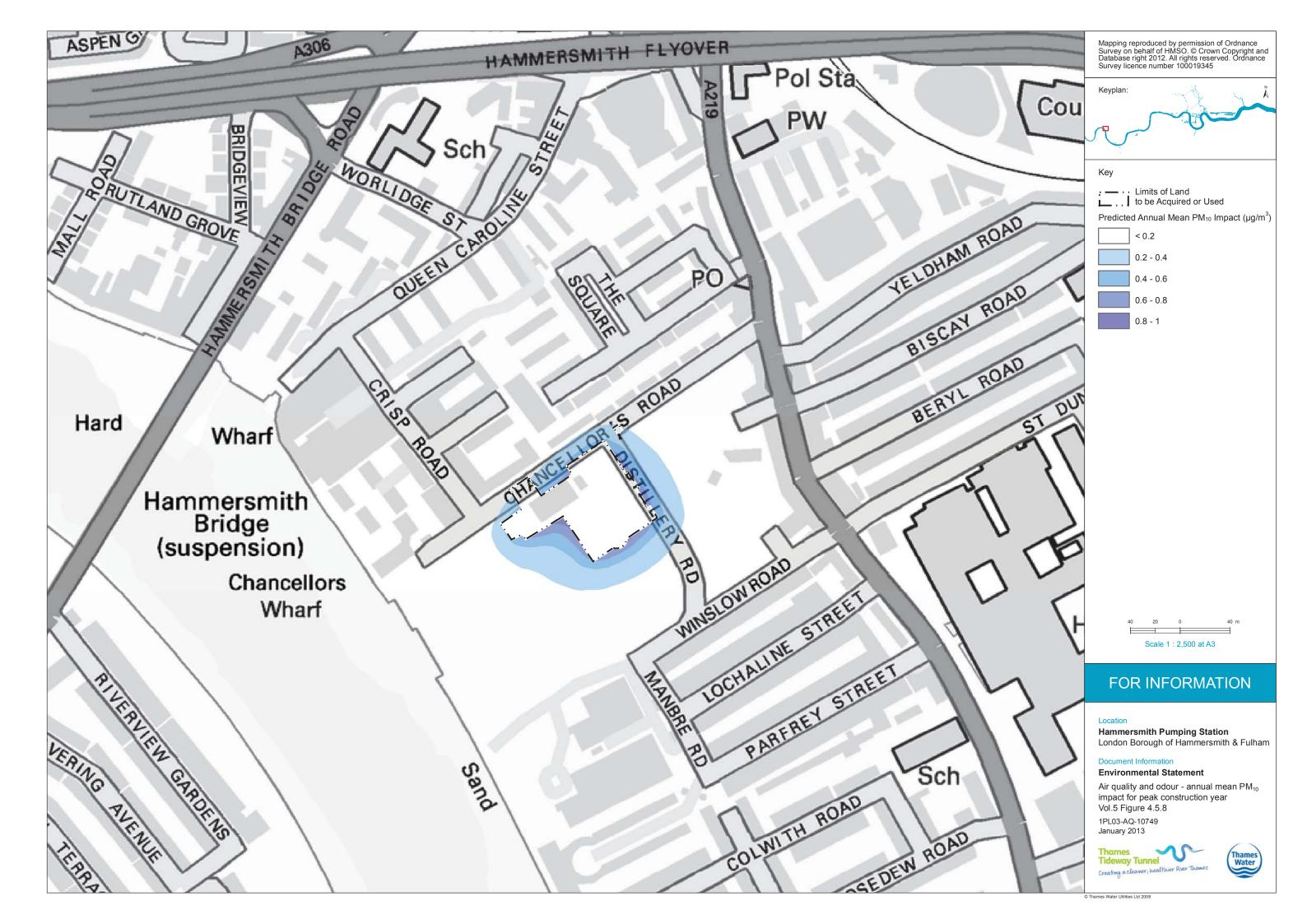


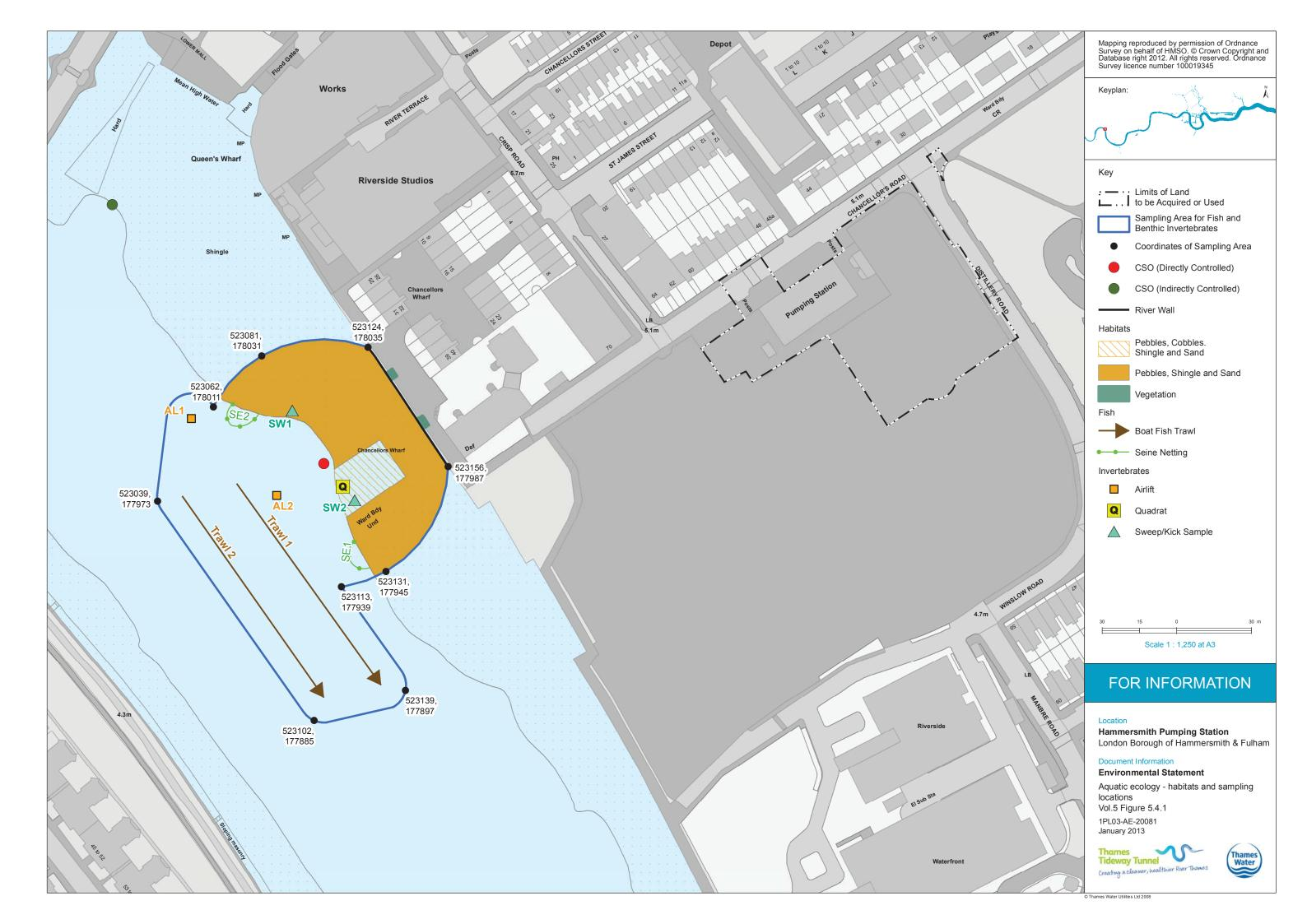




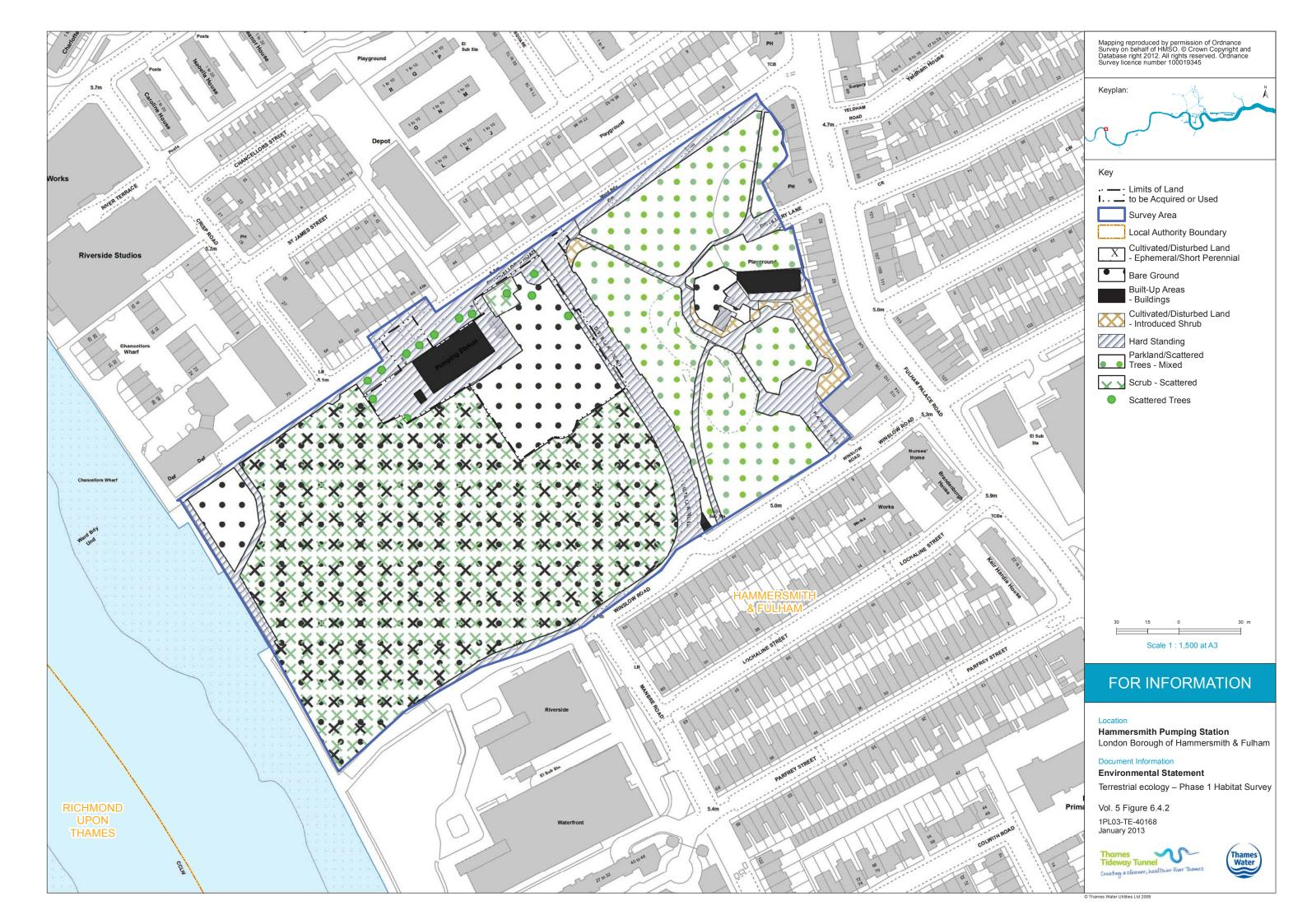


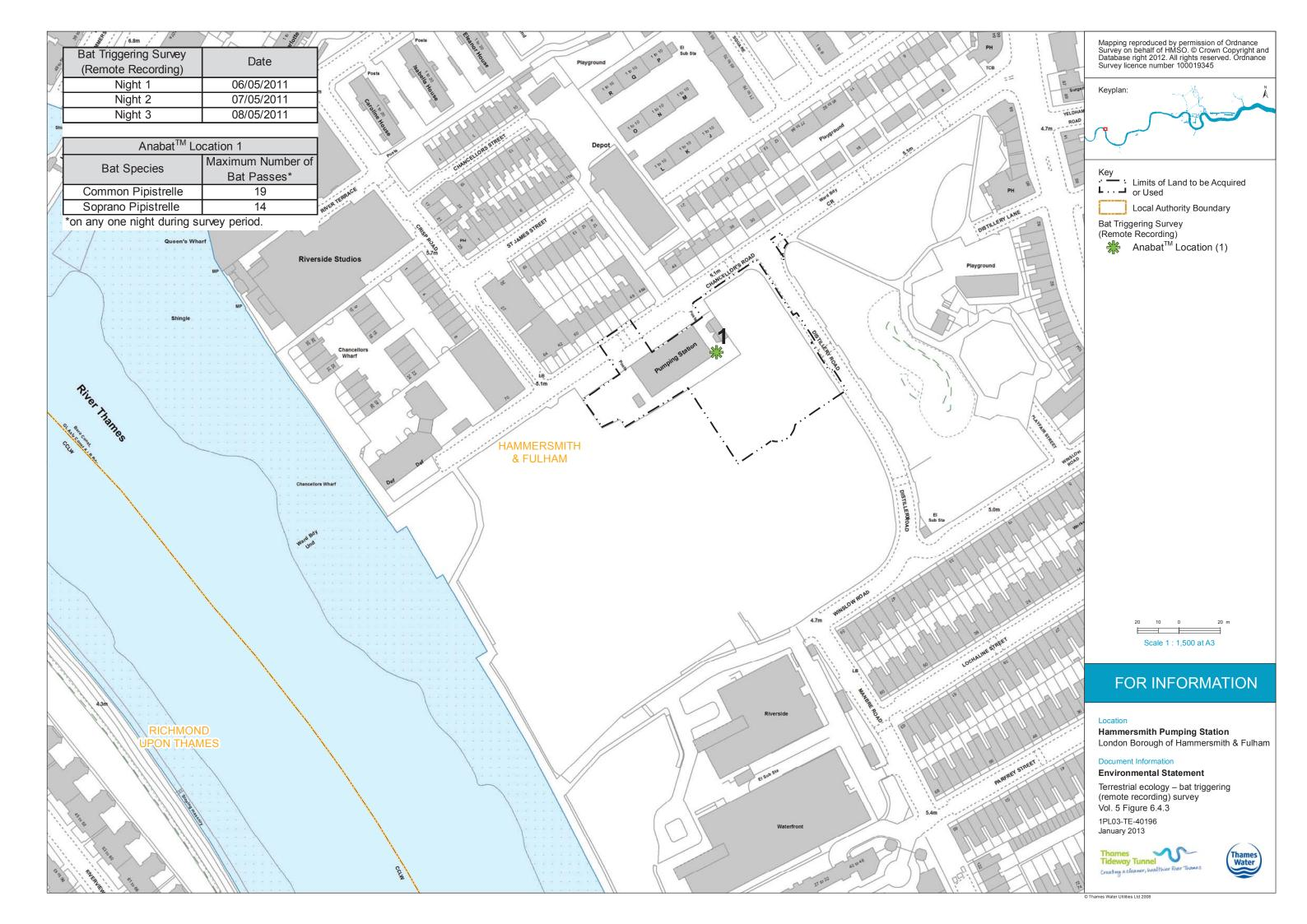




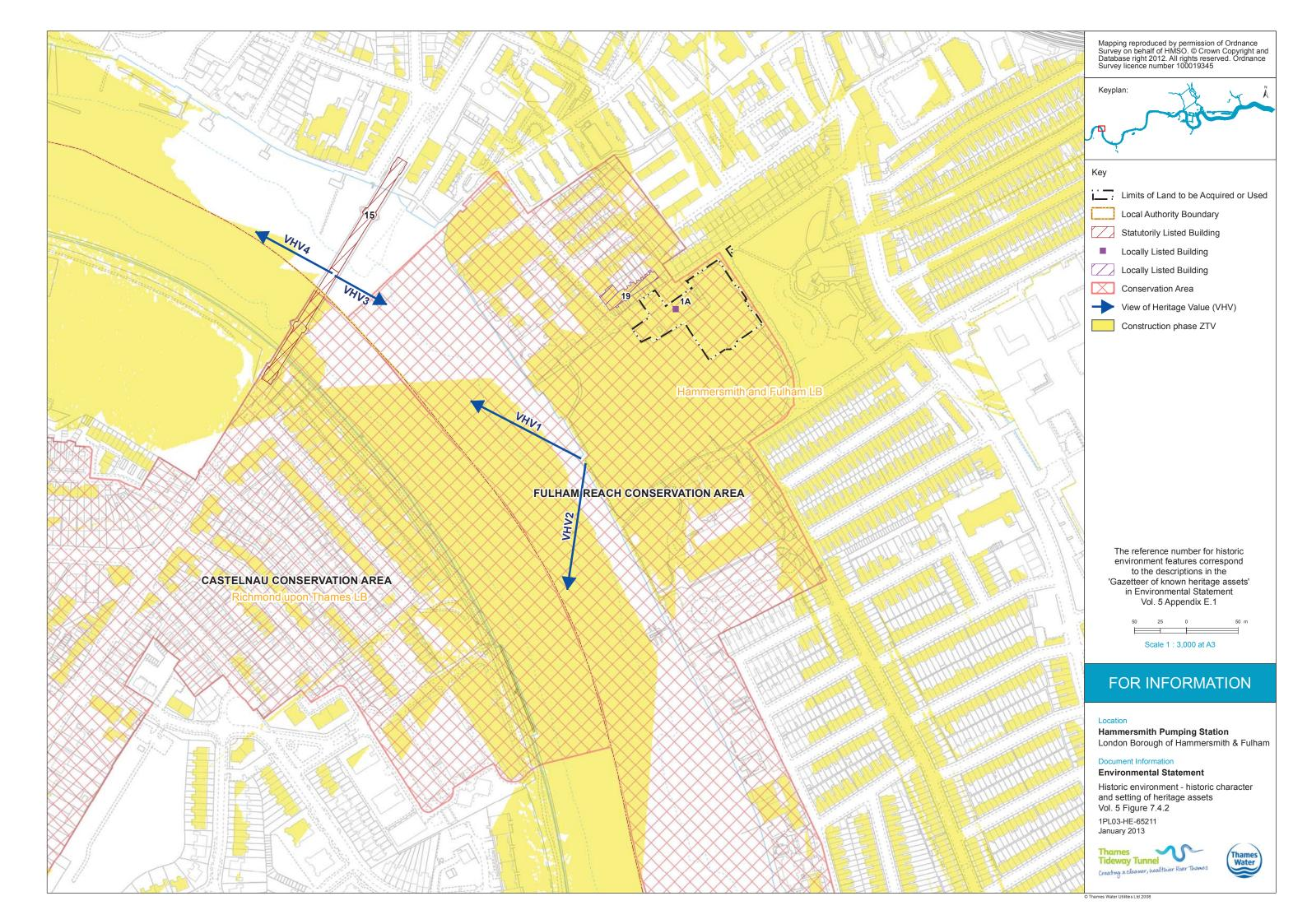


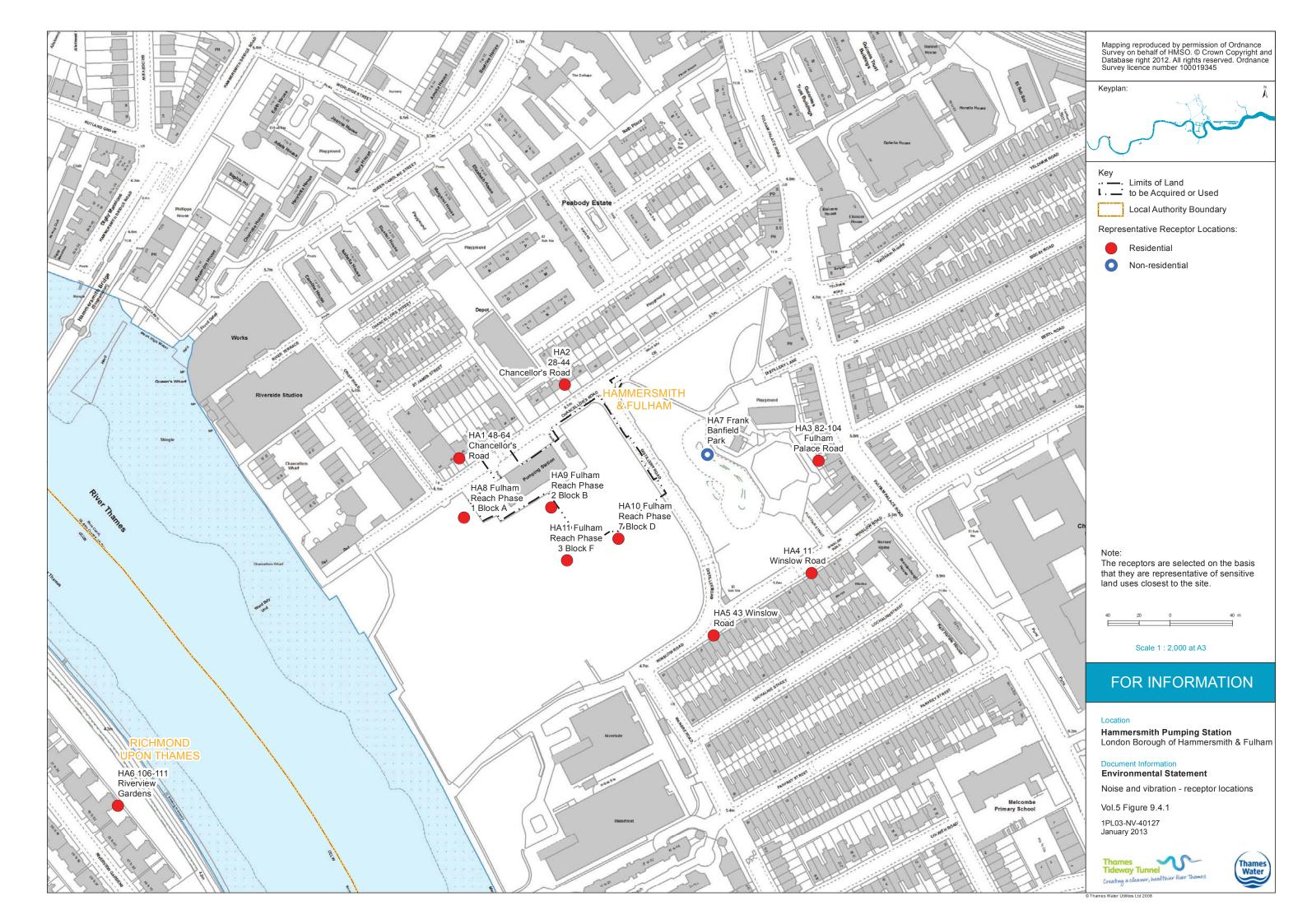


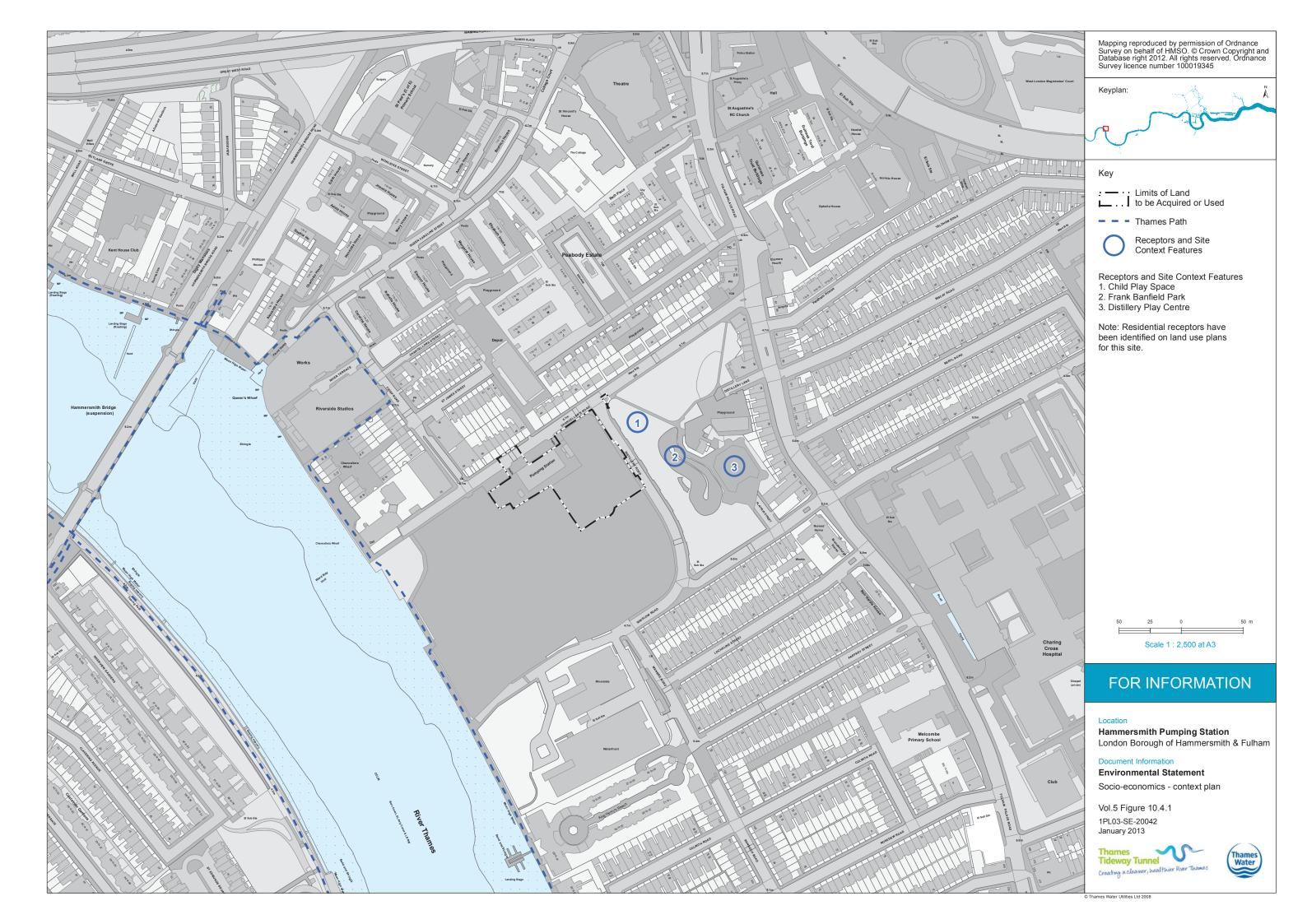


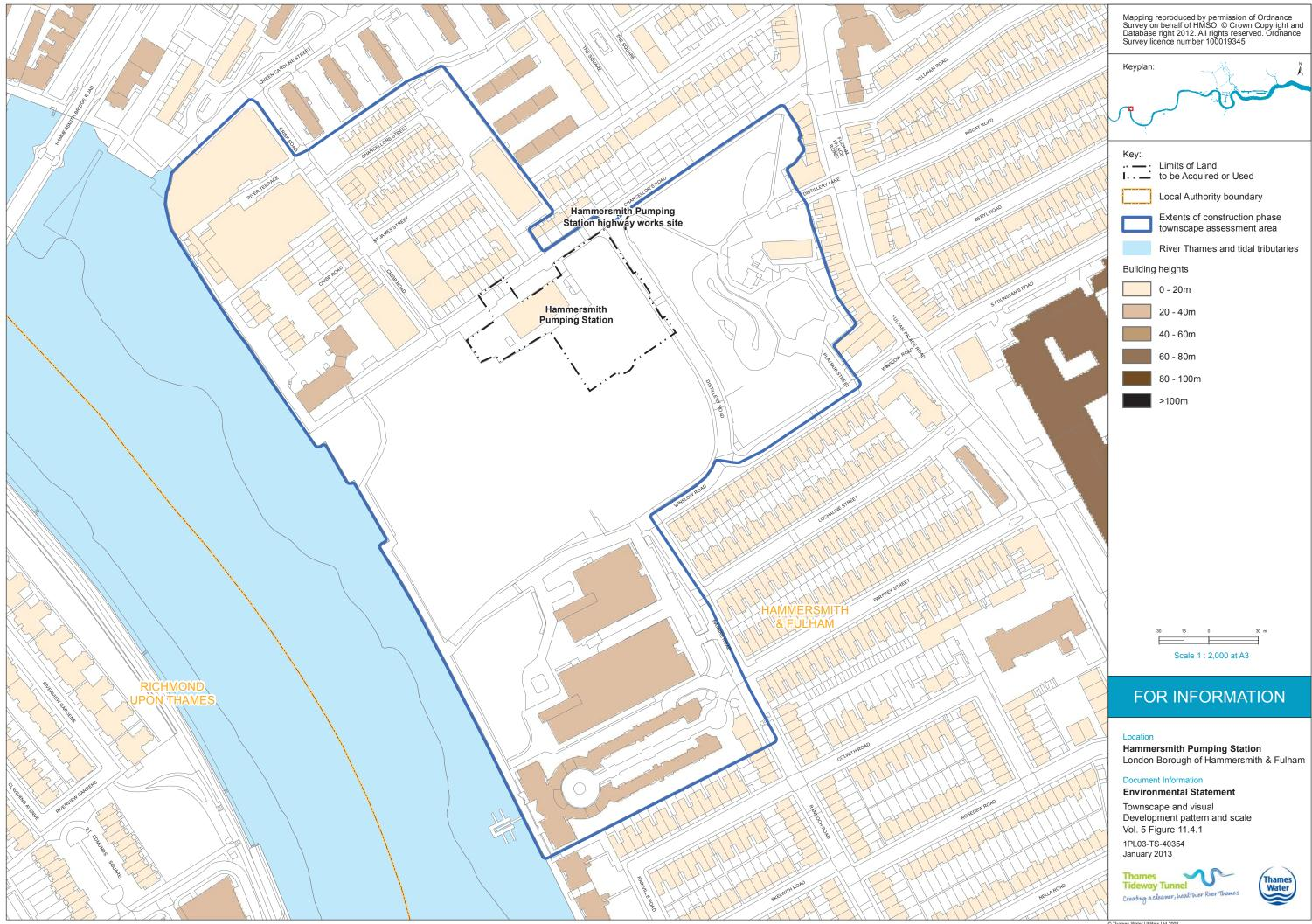





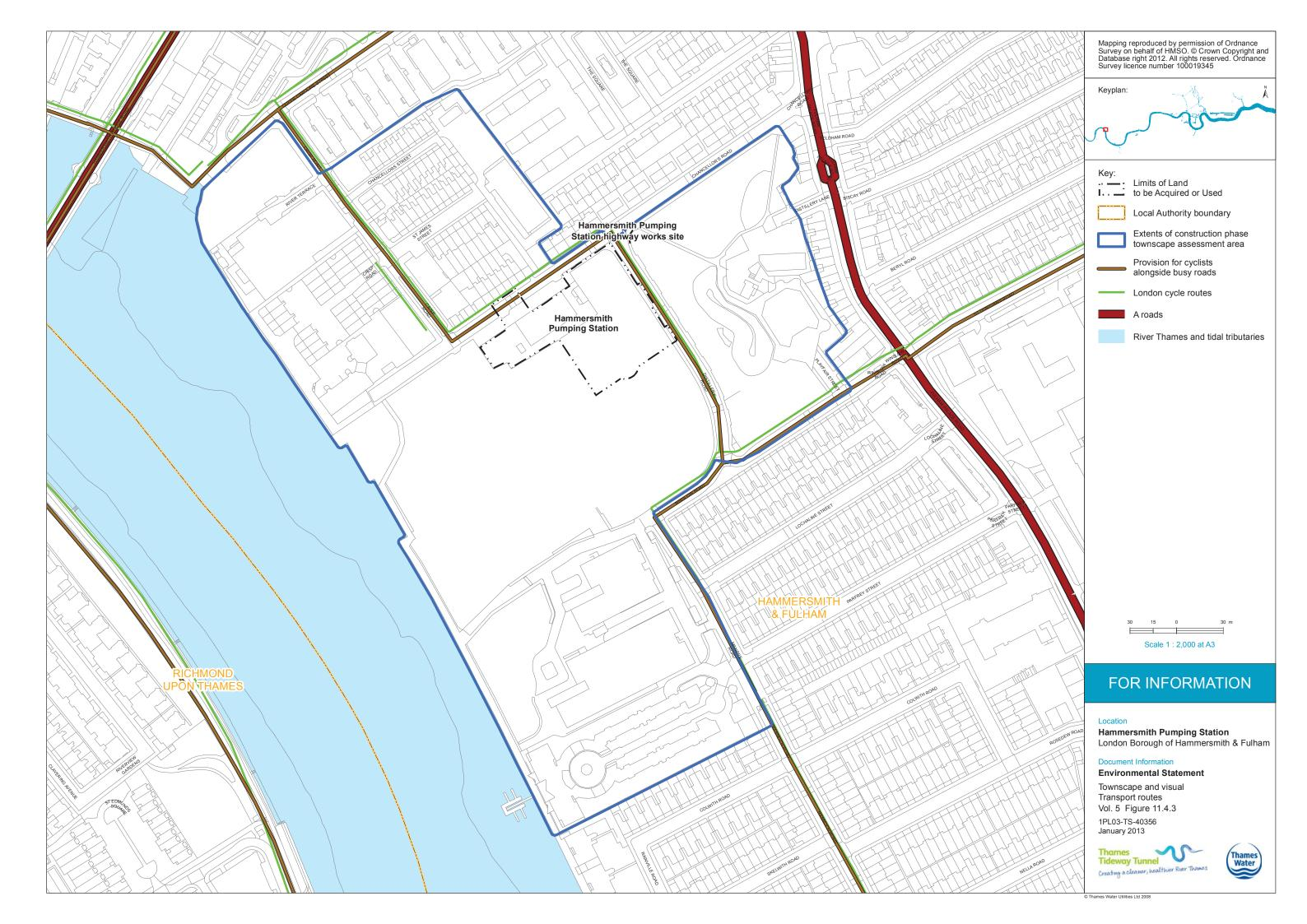


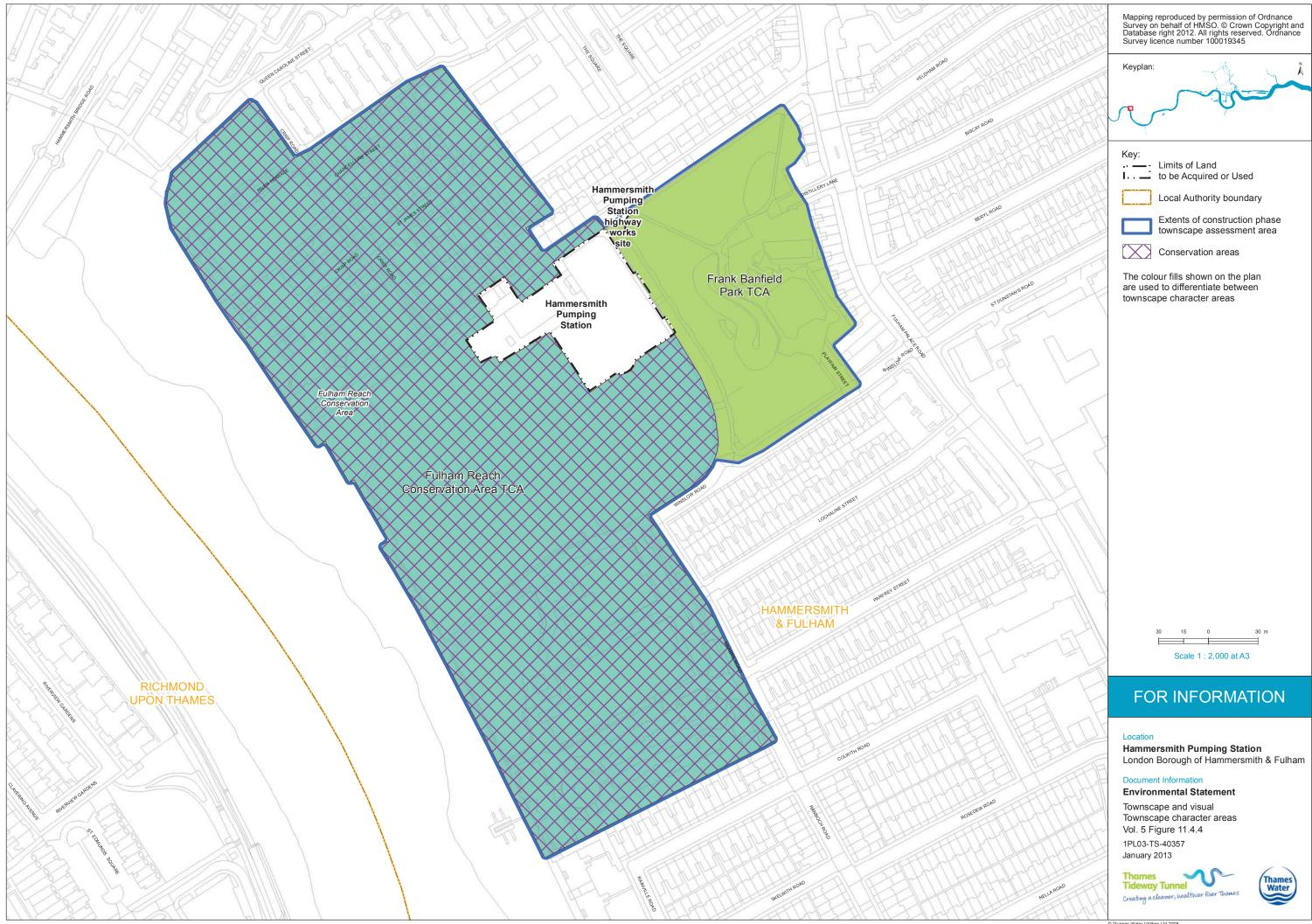


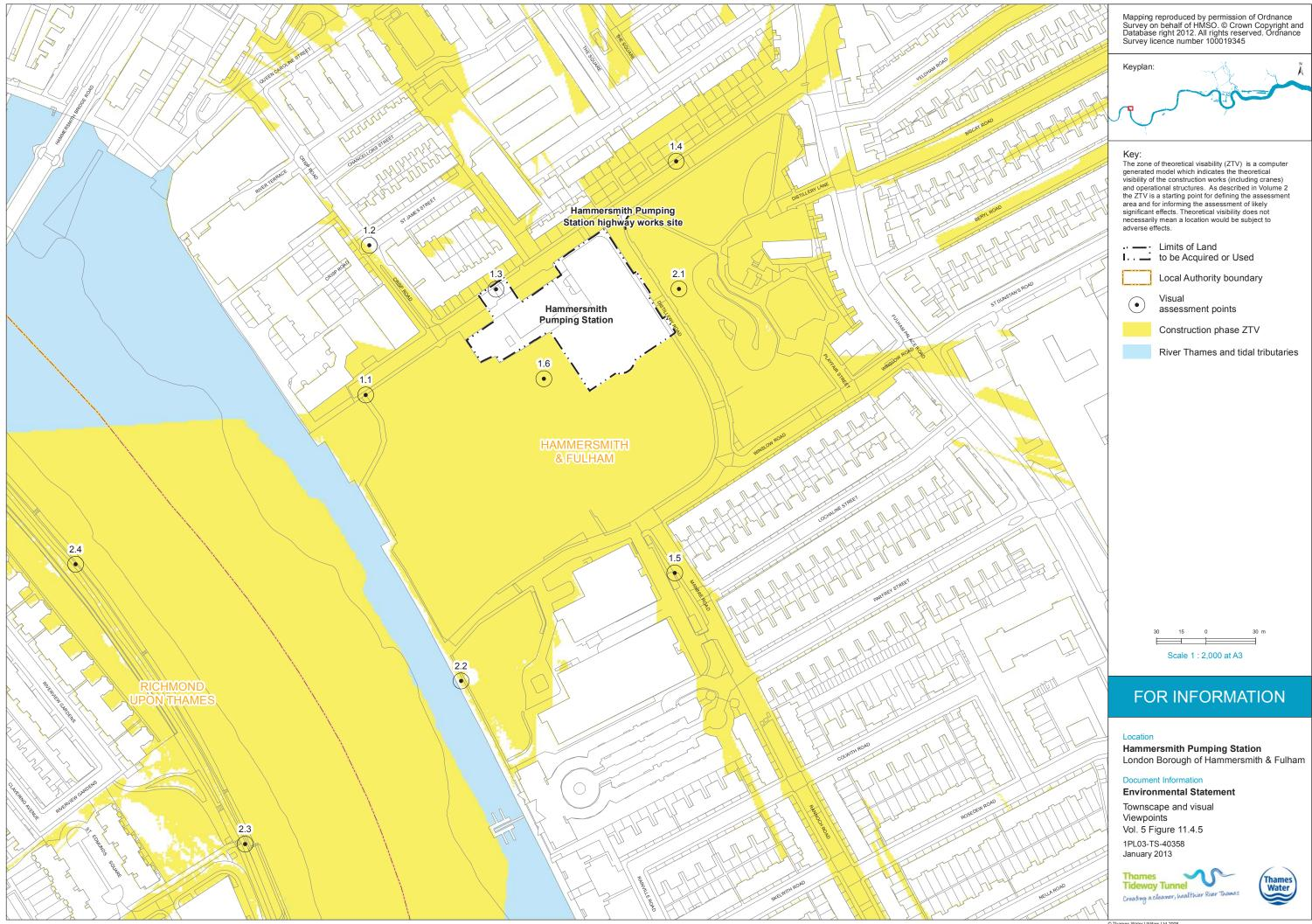


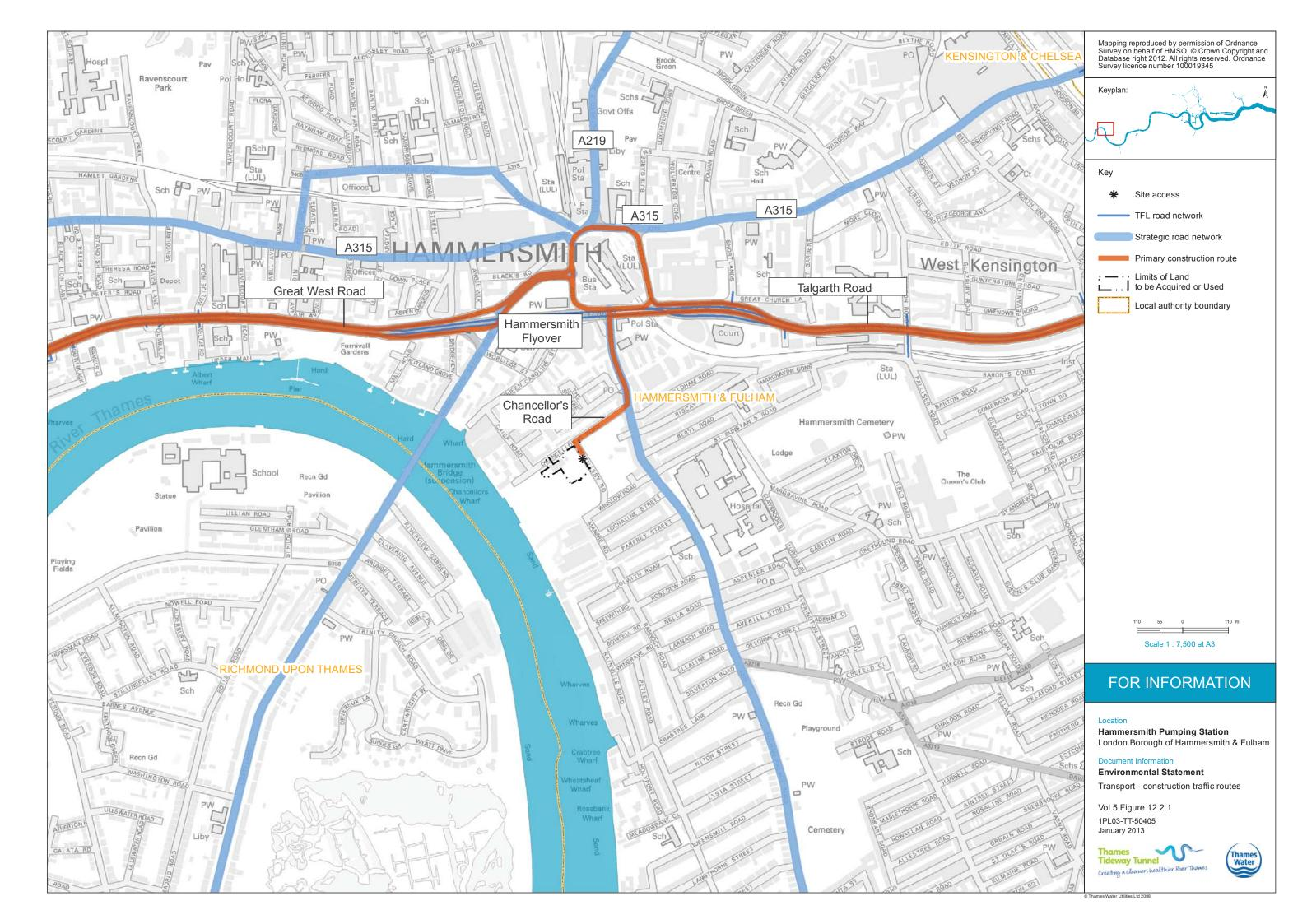


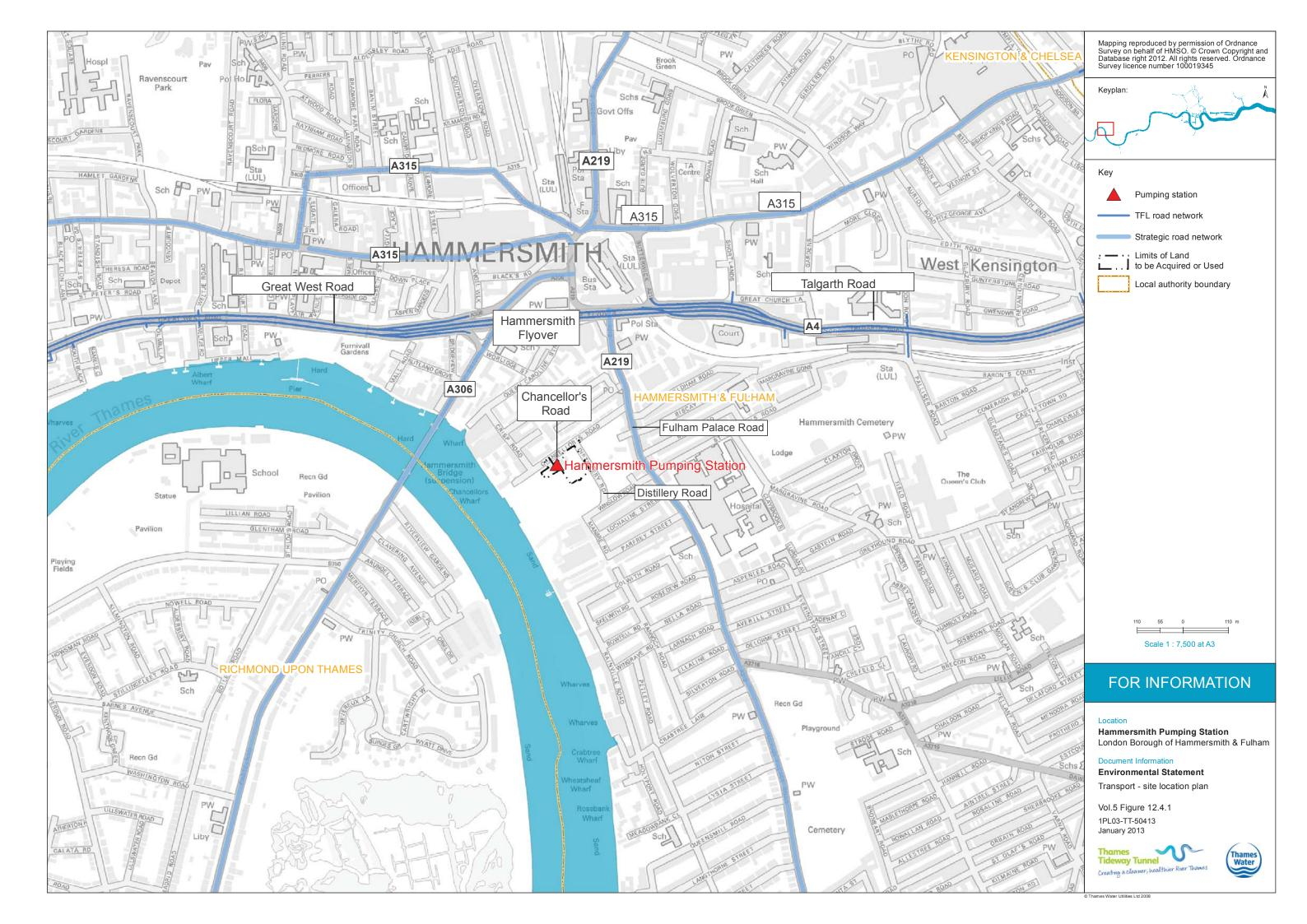


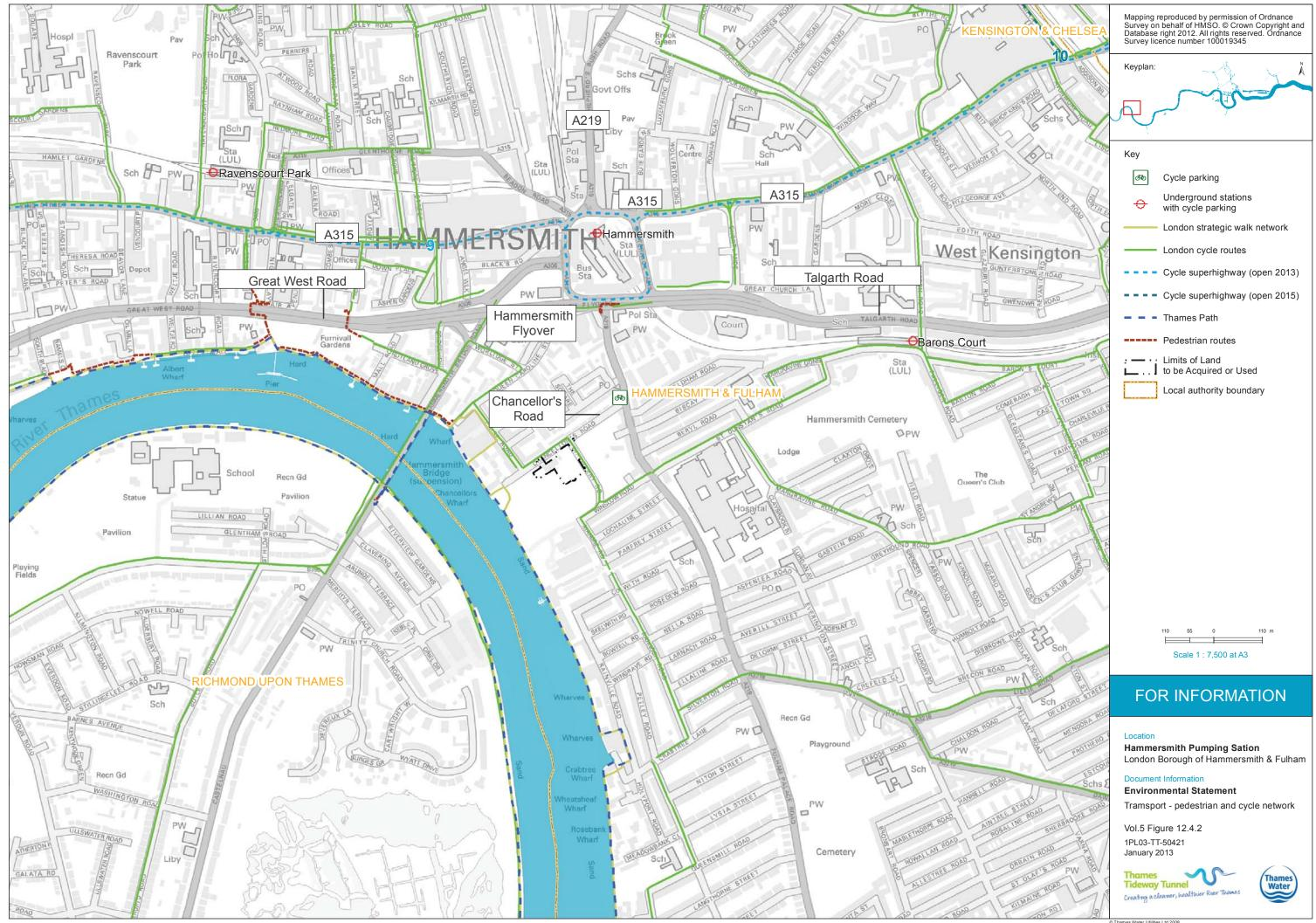


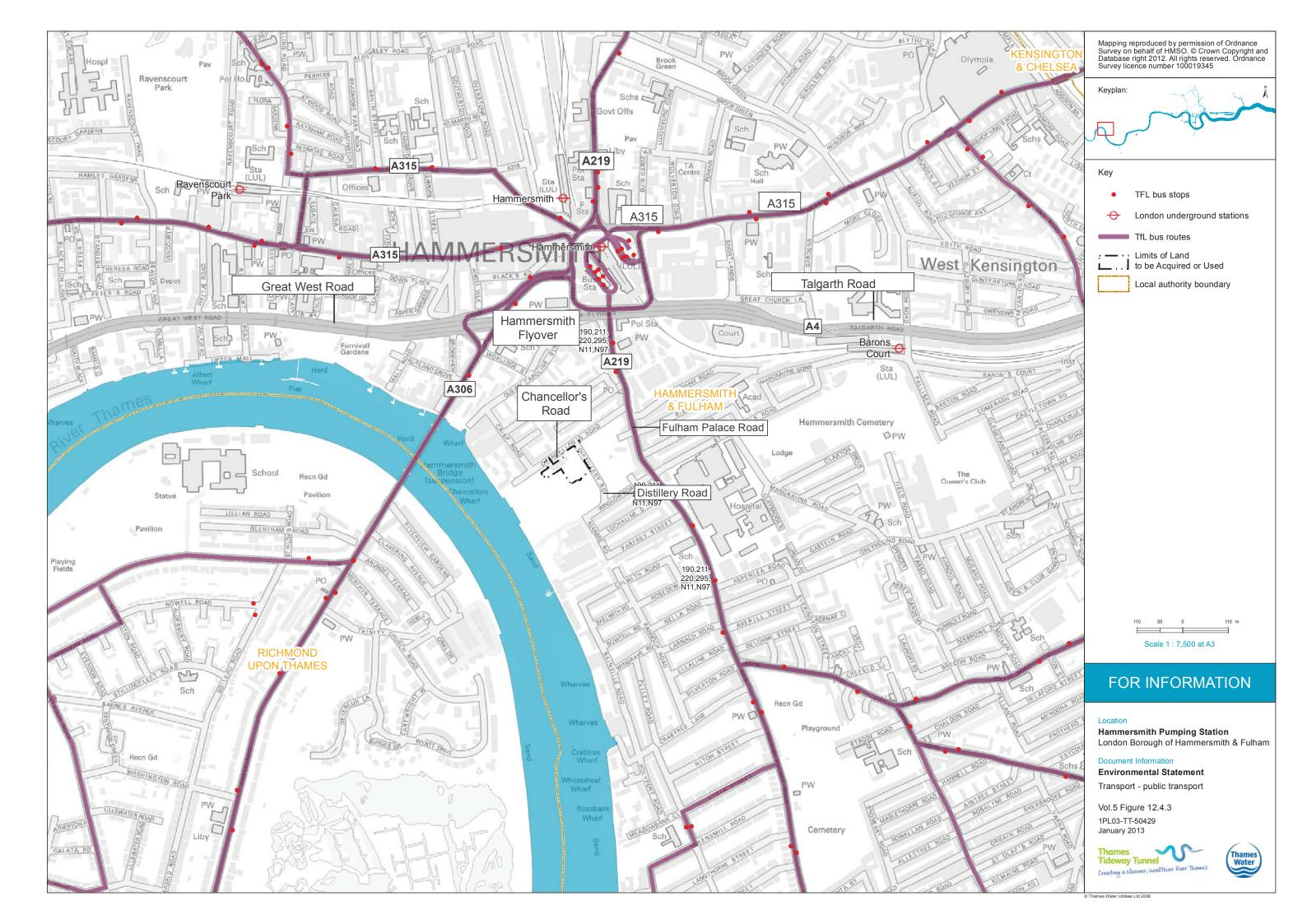




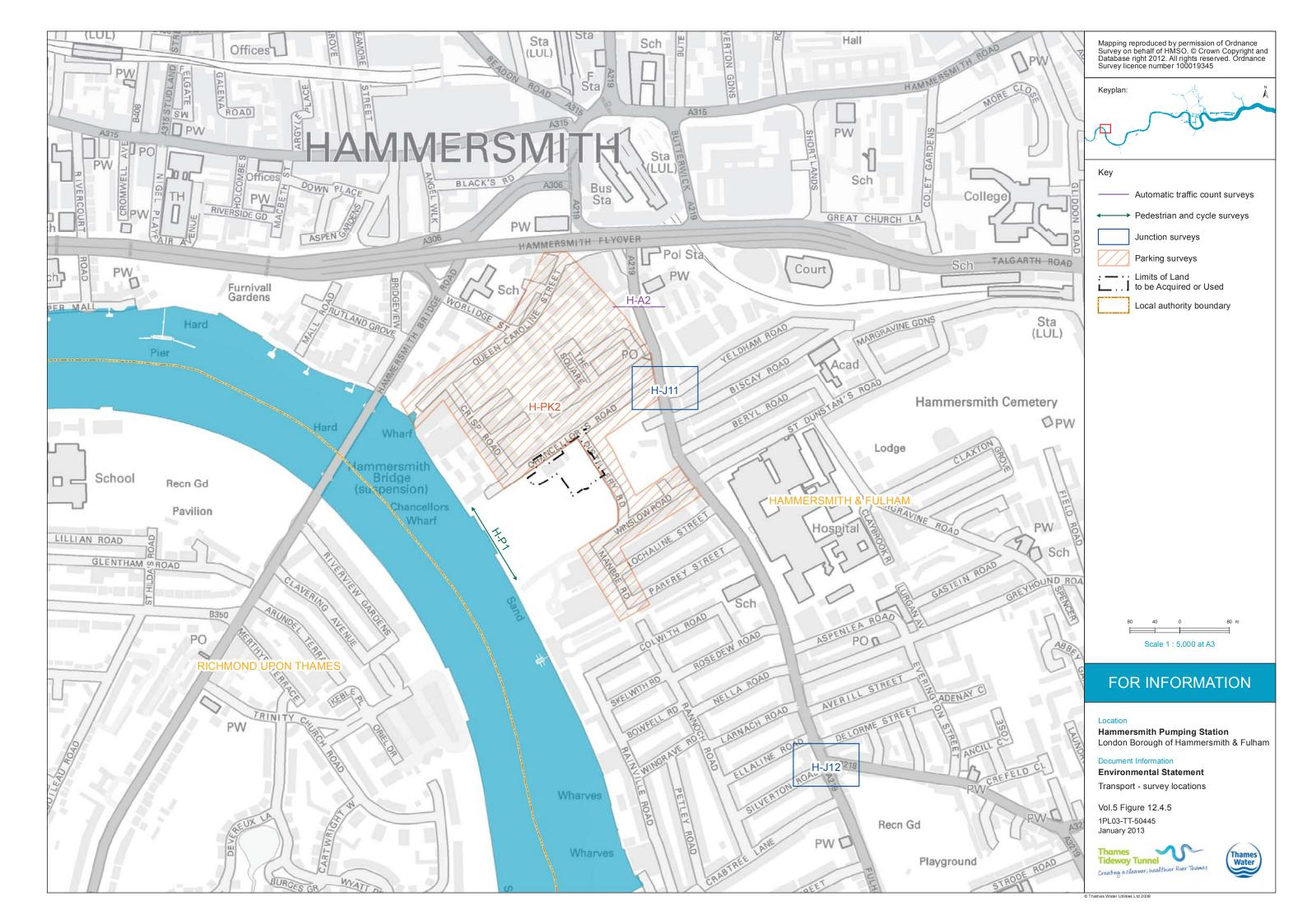


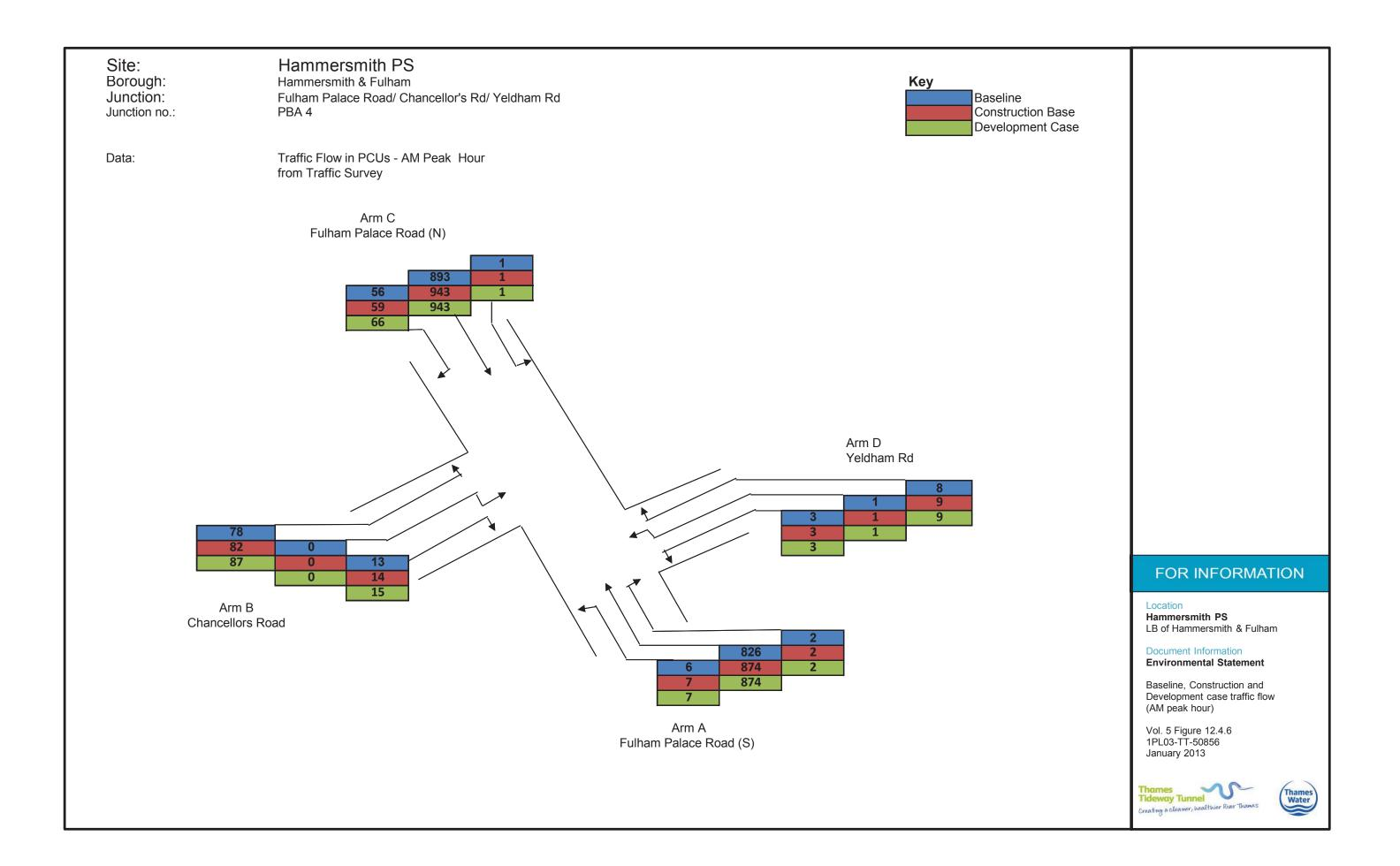


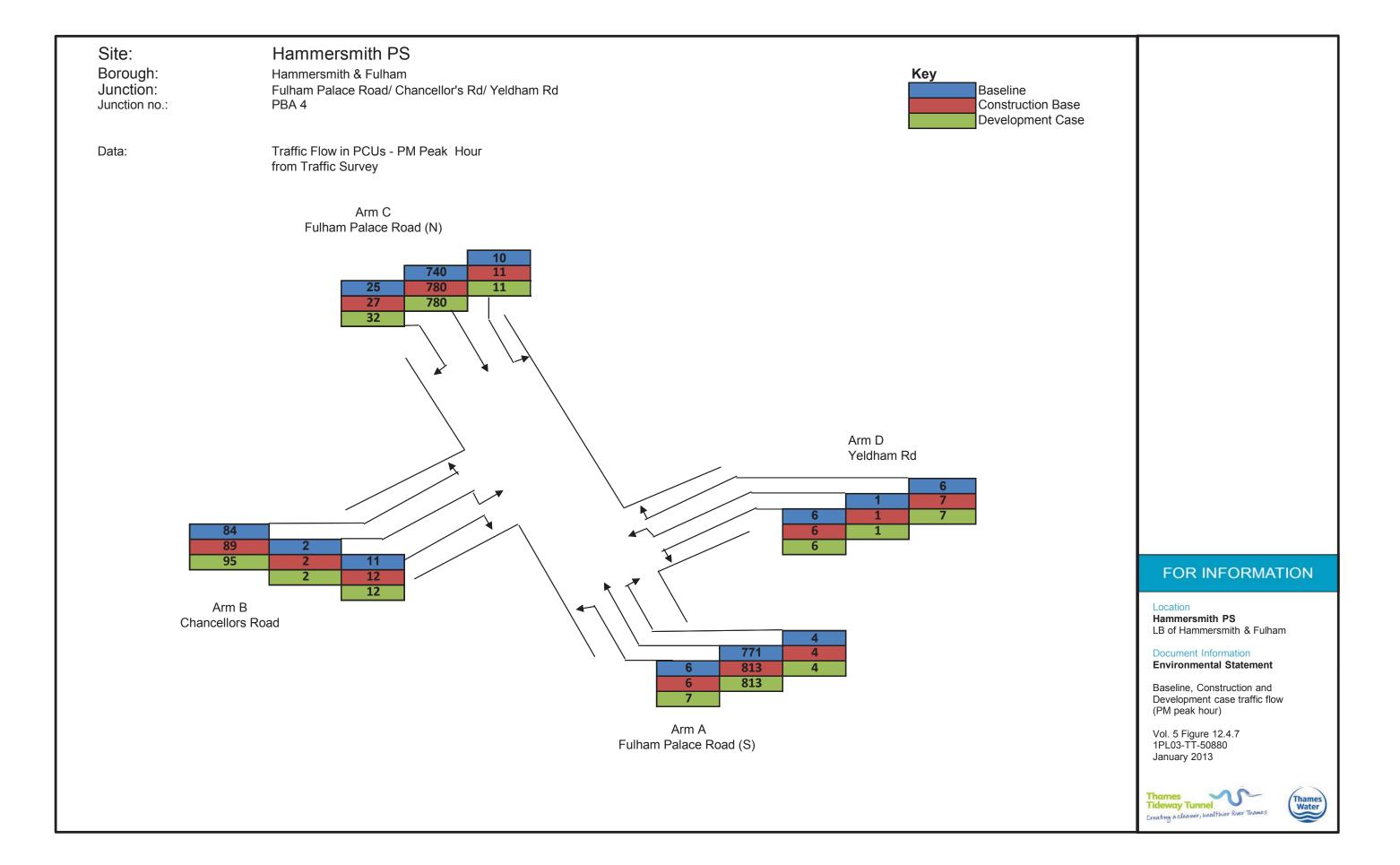


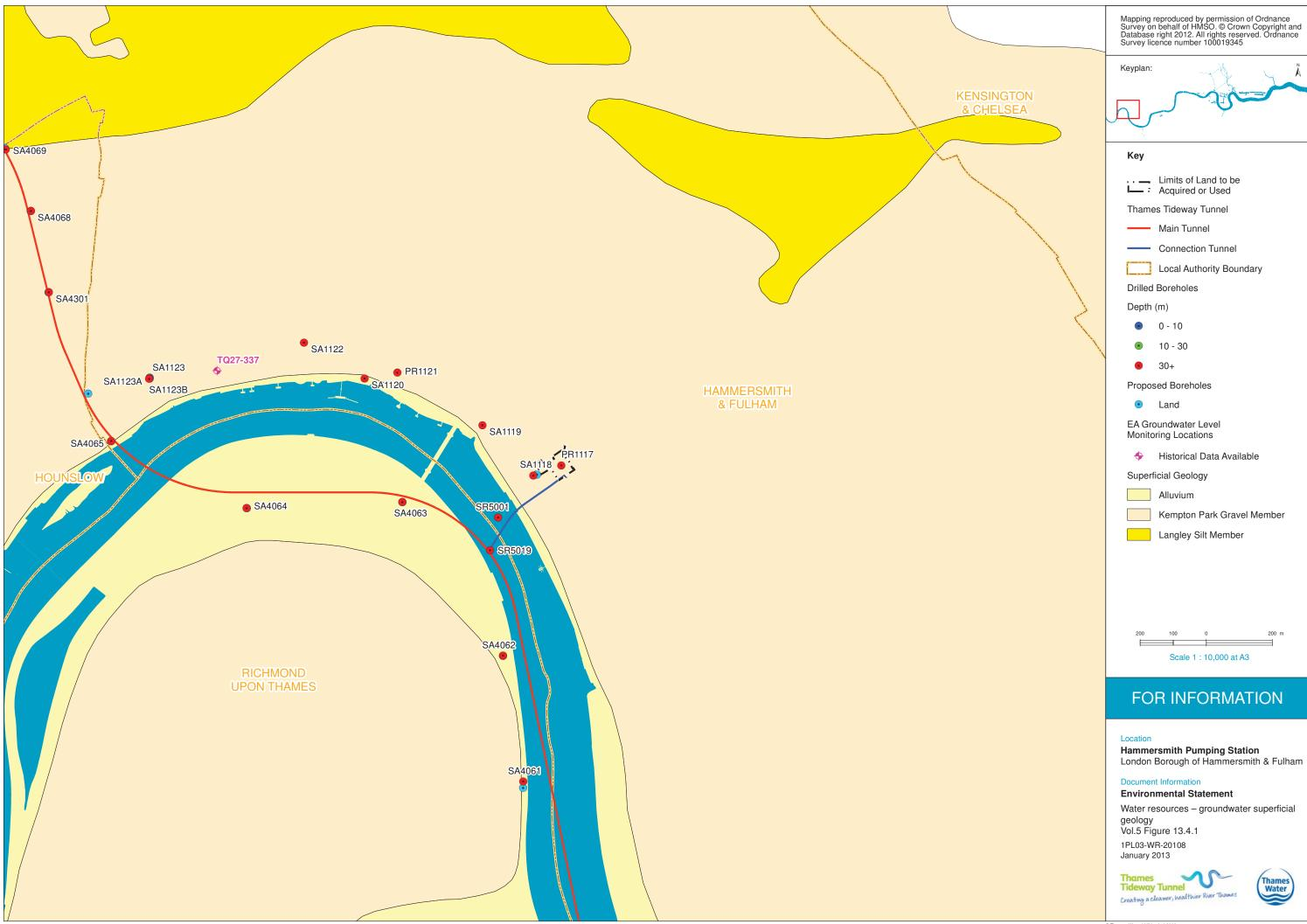




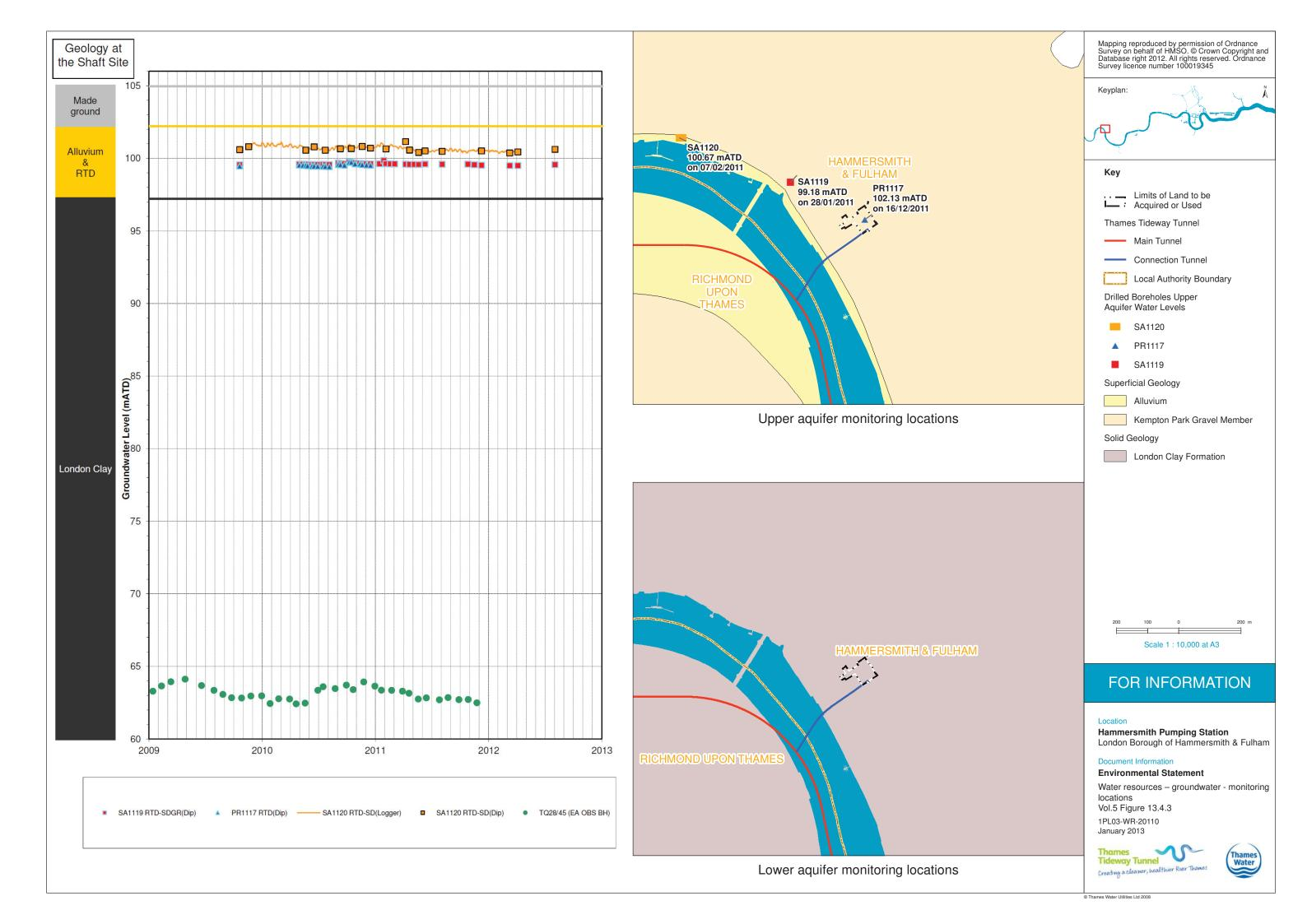


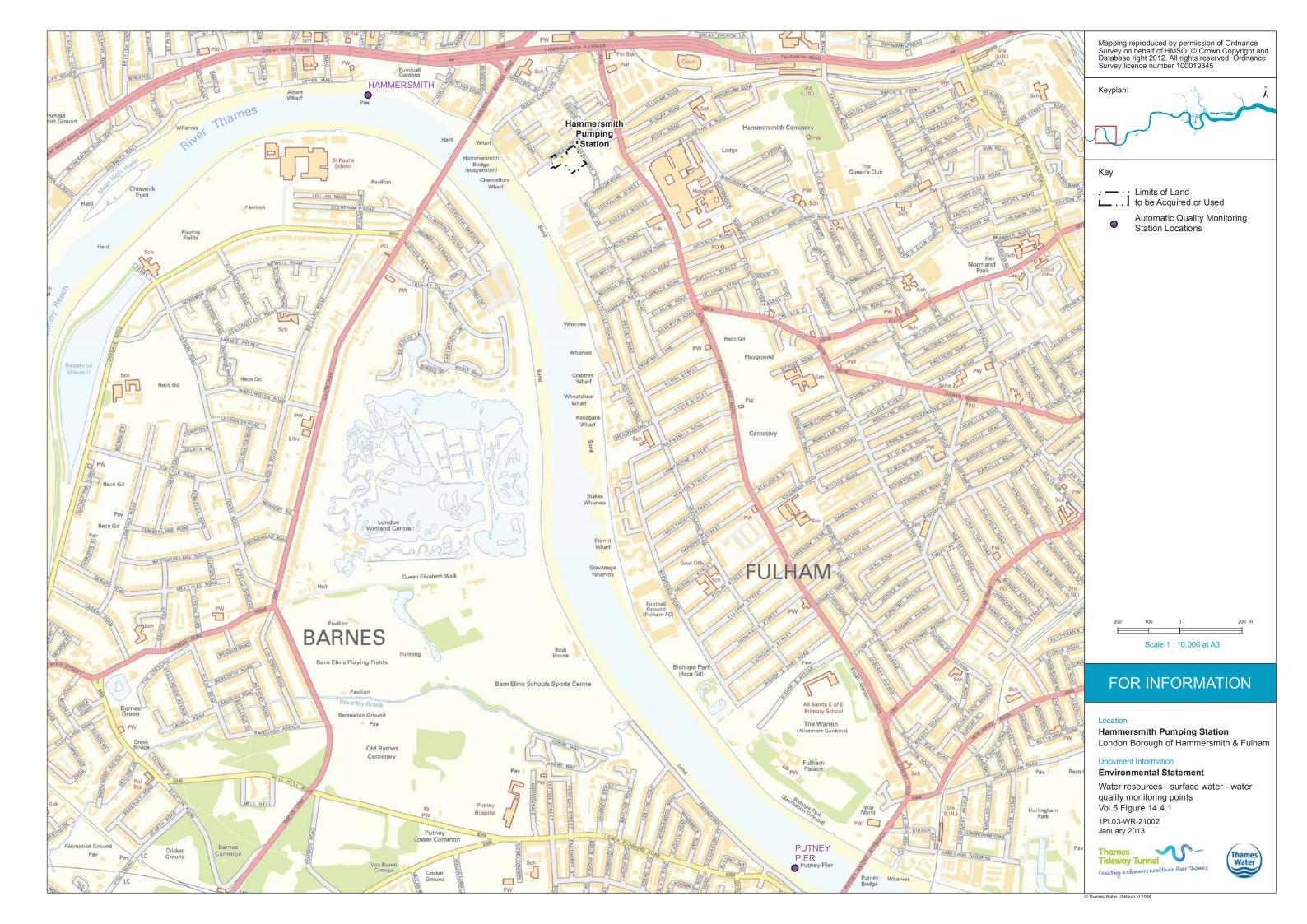


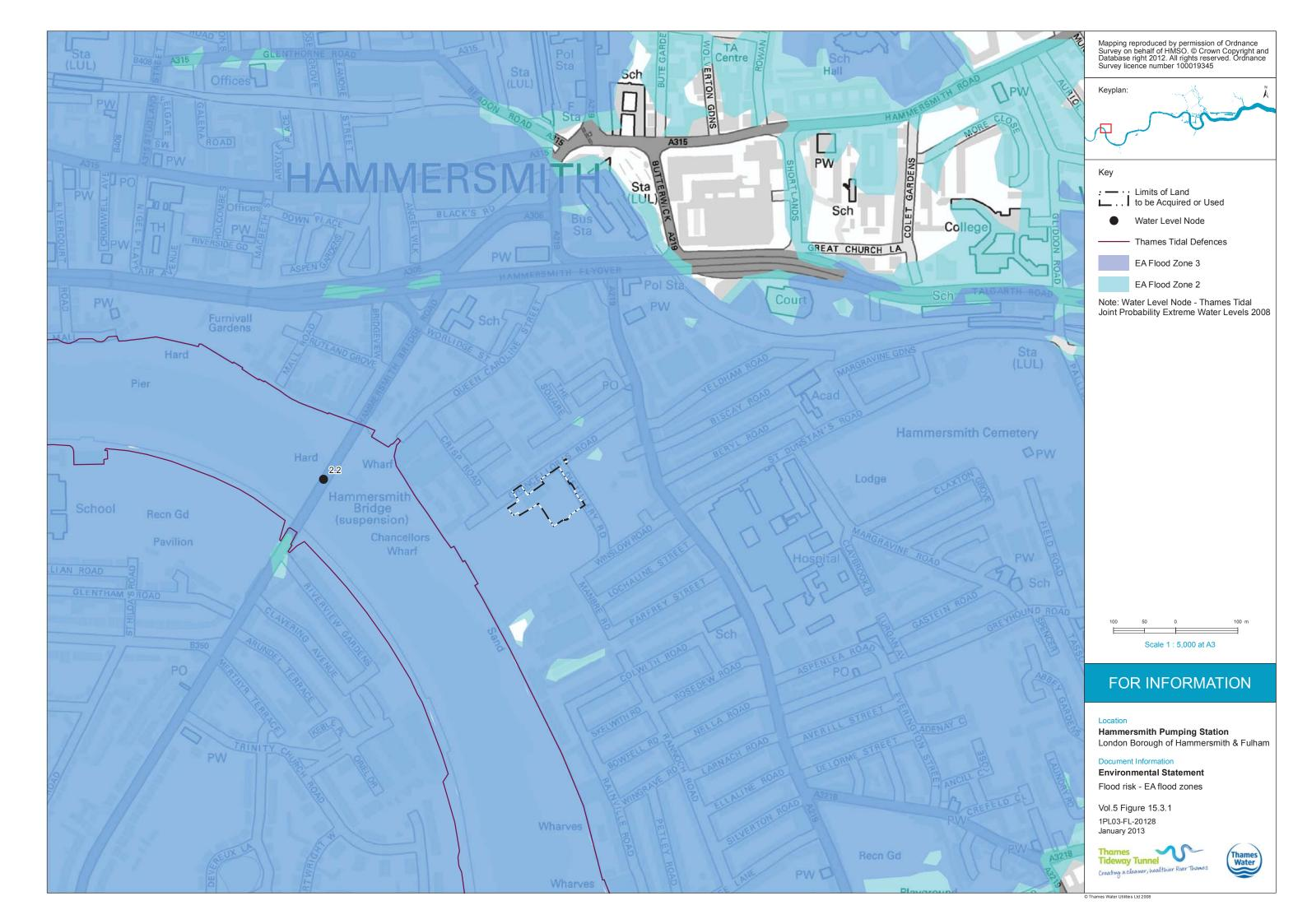


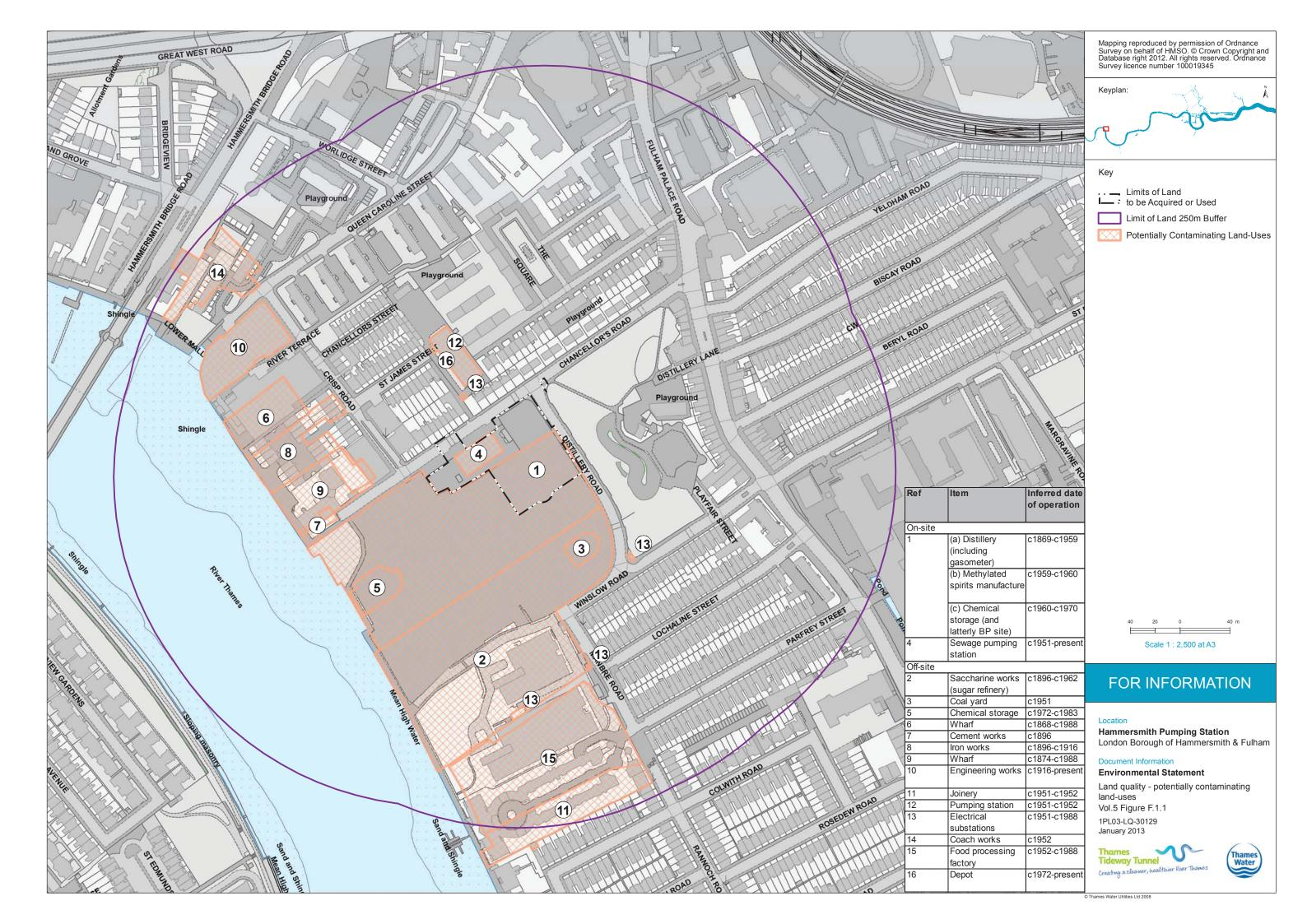


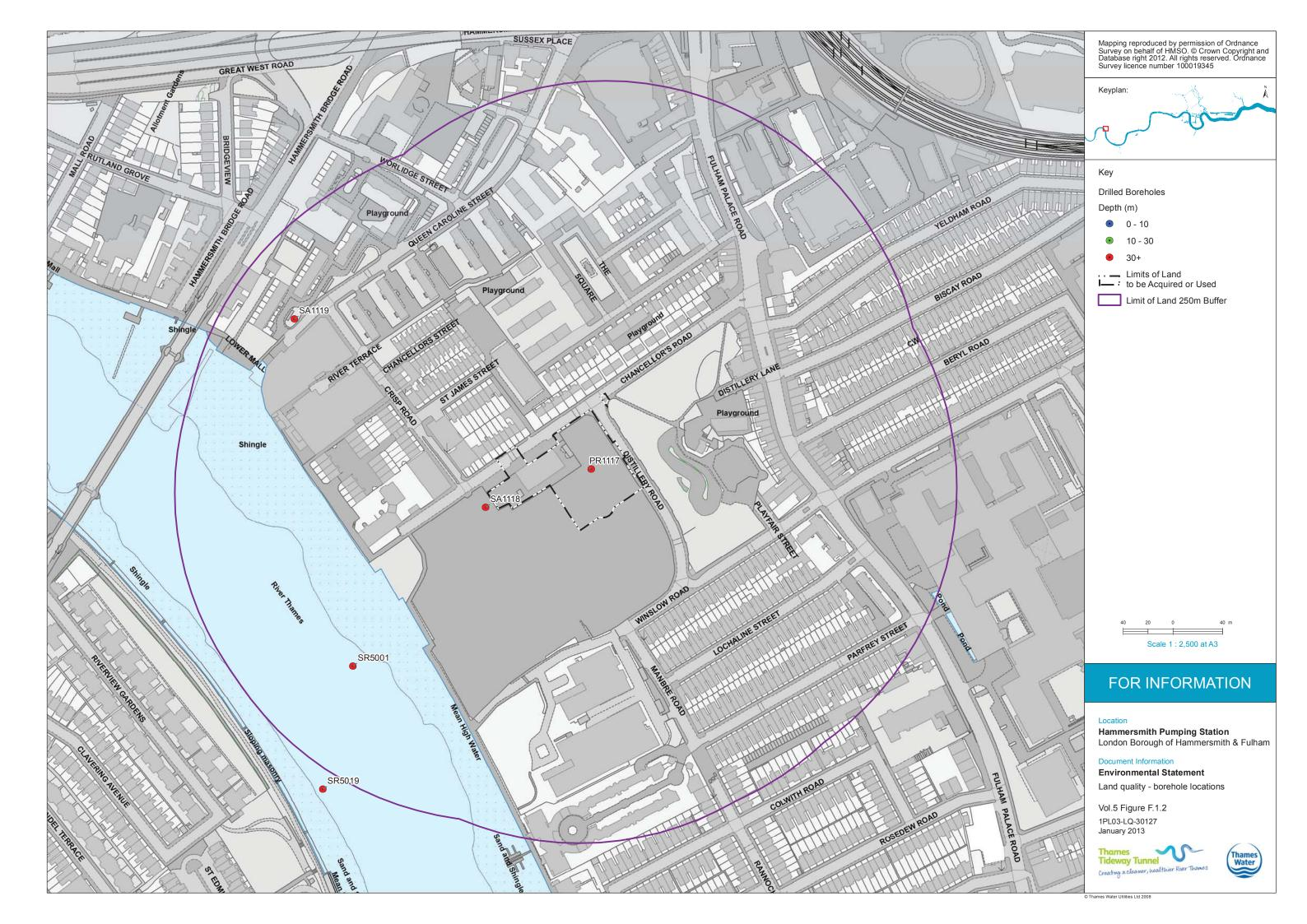


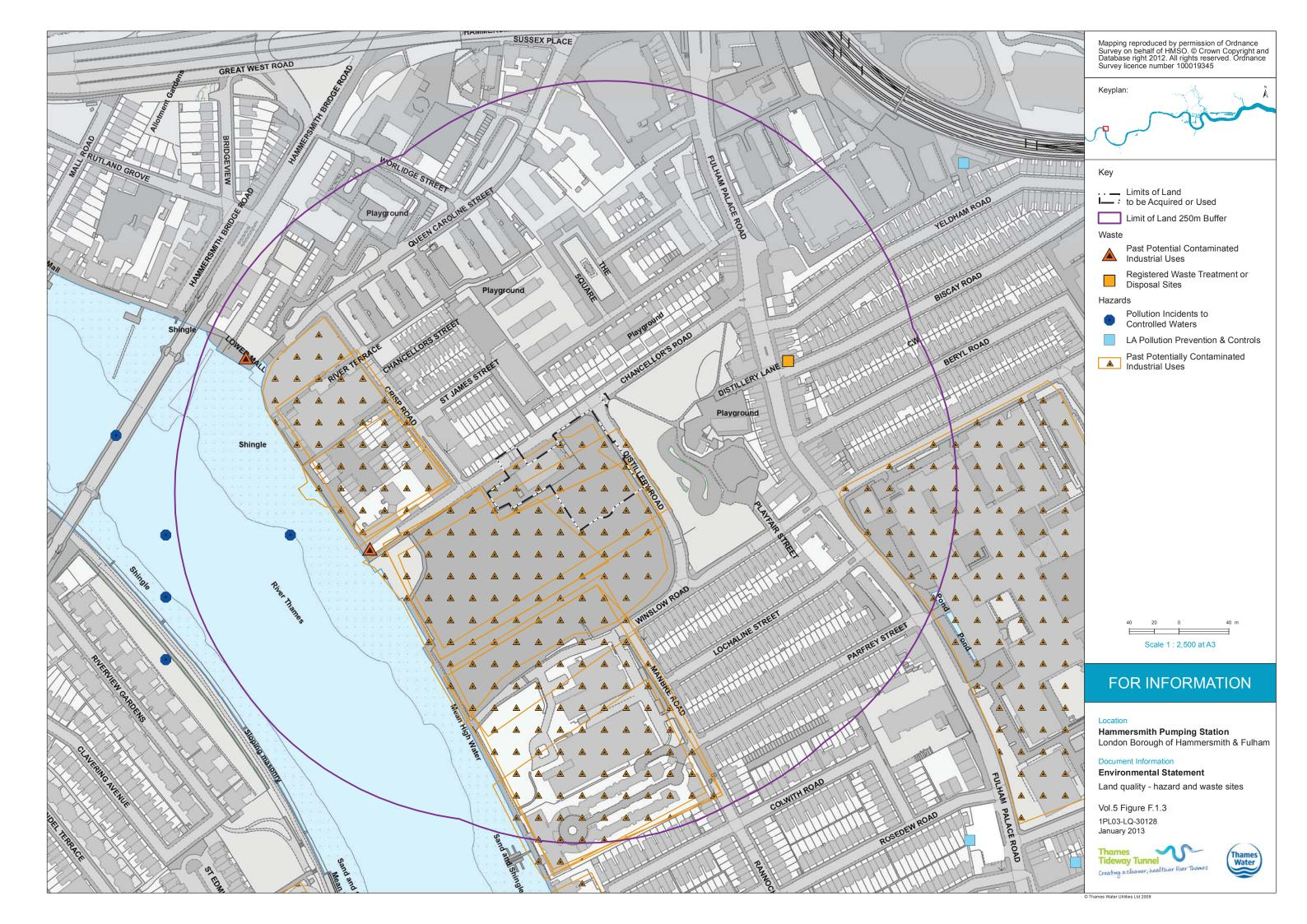


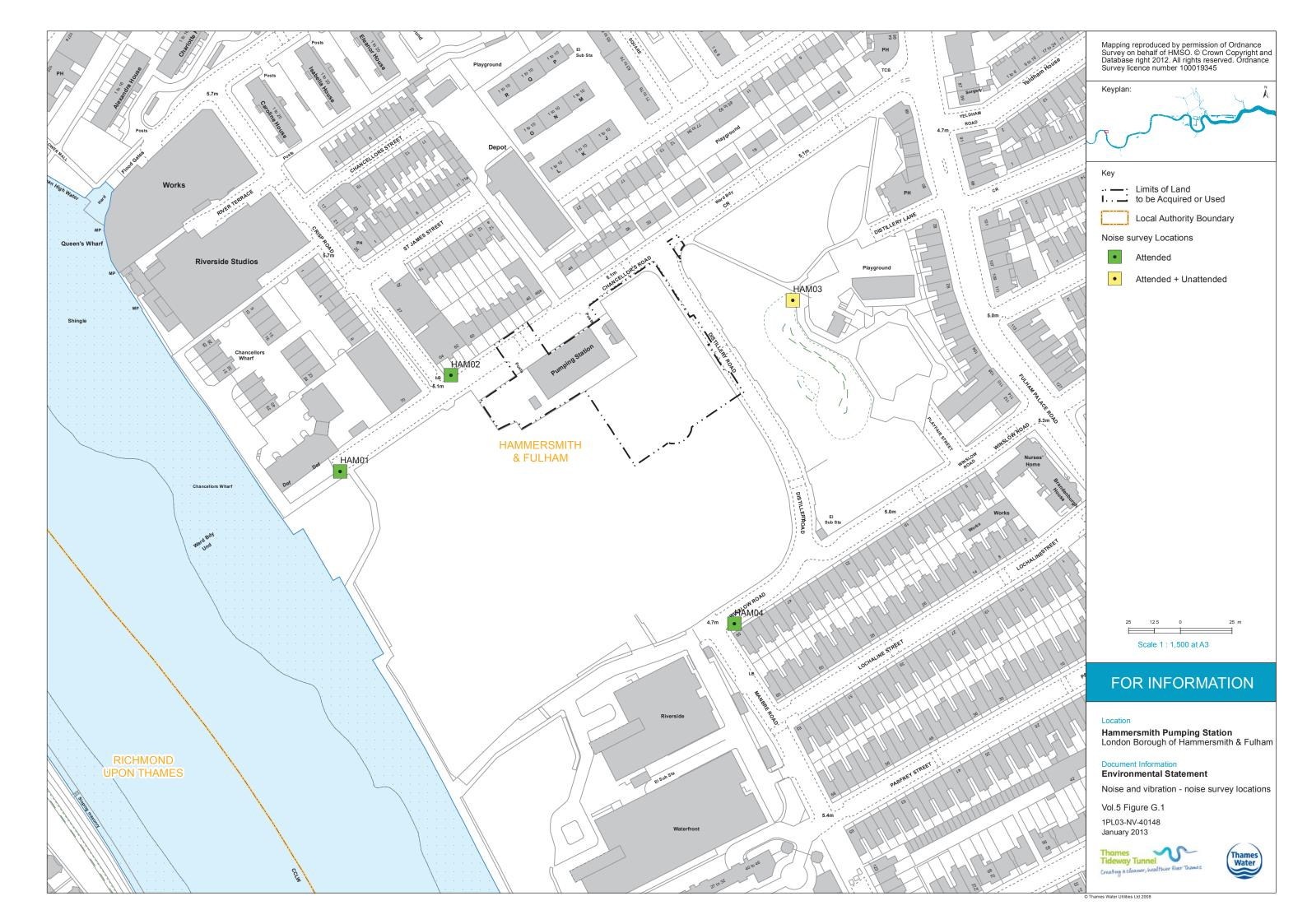












Copyright notice

Copyright © Thames Water Utilities Limited January 2013. All rights reserved.

Any plans, drawings, designs and materials (materials) submitted by Thames Water Utilities Limited (Thames Water) as part of this application for Development Consent to the Planning Inspectorate are protected by copyright. You may only use this material (including making copies of it) in order to (a) inspect those plans, drawings, designs and materials at a more convenient time or place; or (b) to facilitate the exercise of a right to participate in the pre-examination or examination stages of the application which is available under the Planning Act 2008 and related regulations. Use for any other purpose is prohibited and further copies must not be made without the prior written consent of Thames Water.

Thames Water Utilities Limited

Clearwater Court, Vastern Road, Reading RG1 8DB

The Thames Water logo and Thames Tideway Tunnel logo are © Thames Water Utilities Limited. All rights reserved.

