Thames Water

Development Consent Order

Application Reference Number: WWO10001

Documents for Certification September 2014

We, Lindsay Speed and Sarah Fairbrother hereby certify that this is a true copy of the environmental statement referred to in Article 61 (1) (f) of the Thames Water Utilities Limited (Thames Tideway Tunnel) Order 2014.

Lidsay Speed

Saran Firbnither

September 2014



Thames Tideway Tunnel Thames Water Utilities Limited

Application for Development Consent

Application Reference Number: WWO10001

Environmental Statement


Doc Ref: **6.2.04**

Volume 4: Acton Storm Tanks figures

APFP Regulations 2009: Regulation **5(2)(a)**







Thames Tideway Tunnel

Environmental Statement

List of contents

	Environmental Statement glossary and abbreviations				
Volume 1		Introduction to the Environmental Statement			
Volume 2		Environmental assessment methodology			
Volume 3		Project-wide effects assessment			
	Volume 4	Acton Storm Tanks site assessment			
	Volume 5	Hammersmith Pumping Station site assessment			
	Volume 6	Barn Elms site assessment			
	Volume 7	Putney Embankment Foreshore site assessment			
	Volume 8	Dormay Street site assessment			
	Volume 9	King George's Park site assessment			
	Volume 10	Carnwath Road Riverside site assessment			
	Volume 11	Falconbrook Pumping Station site assessment			
	Volume 12	Cremorne Wharf Depot site assessment			
	Volume 13	Chelsea Embankment Foreshore site assessment			
	Volume 14	Kirtling Street site assessment			
	Volume 15	Heathwall Pumping Station site assessment			
	Volume 16	Albert Embankment Foreshore site assessment			
	Volume 17	Victoria Embankment Foreshore site assessment			
	Volume 18	Blackfriars Bridge Foreshore site assessment			
	Volume 19	Shad Thames Pumping Station site assessment			
	Volume 20	Chambers Wharf site assessment			
	Volume 21	King Edward Memorial Park Foreshore site assessment			
	Volume 22	Earl Pumping Station site assessment			
	Volume 23	Deptford Church Street site assessment			
	Volume 24	Greenwich Pumping Station site assessment			
	Volume 25	Abbey Mills Pumping Station site assessment			
	Volume 26	Beckton Sewage Treatment Works site assessment			
	Volume 27	Minor works sites assessment			

This page is intentionally blank

Thames Tideway Tunnel

Environmental Statement

Volume 4: Acton Storm Tanks site assessment

List of contents

Section 1	Introduction
Section 2	Site context
Section 3	Proposed development
Section 4	Air quality and odour
Section 5	Ecology – aquatic
Section 6	Ecology – terrestrial
Section 7	Historic environment
Section 8	Land quality
Section 9	Noise and vibration
Section 10	Socio-economics
Section 11	Townscape and visual
Section 12	Transport
Section 13	Water resources – groundwater
Section 14	Water resources – surface water
Section 15	Water resources – flood risk

Volume 4 Acton Storm Tanks figures

ection 1	Plans from the Book of Plans
action i	Fialls Holli the book of F

Section 2 Environmental impact assessment figures

Volume 4 Acton Storm Tanks appendices

Appendix A	Introduction
Appendix B	Air quality and odour
Appendix C	Ecology - aquatic
Appendix D	Ecology – terrestrial
Appendix E	Historic environment
Appendix F	Land quality
Appendix G	Noise and vibration

Socio-economics

Townscape and visual

Appendix H

Appendix I

Appendix J Transport

Appendix K Water resources – groundwater

Appendix L Water resources – surface water

Appendix M Water resources – flood risk

Appendix N Development schedule

Thames Tideway Tunnel

Environmental Statement

Volume 4 Acton Storm Tanks figures

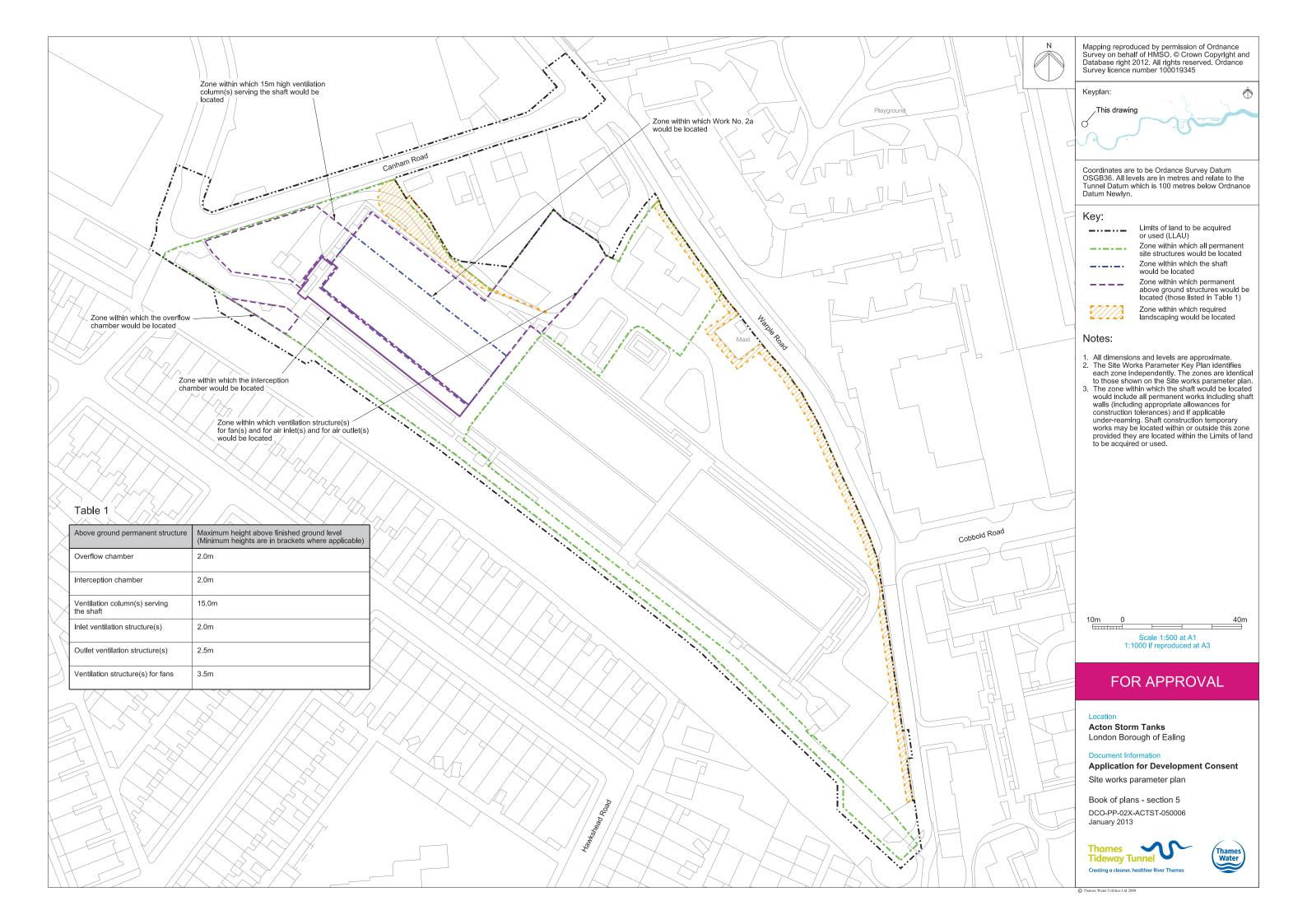
List of contents

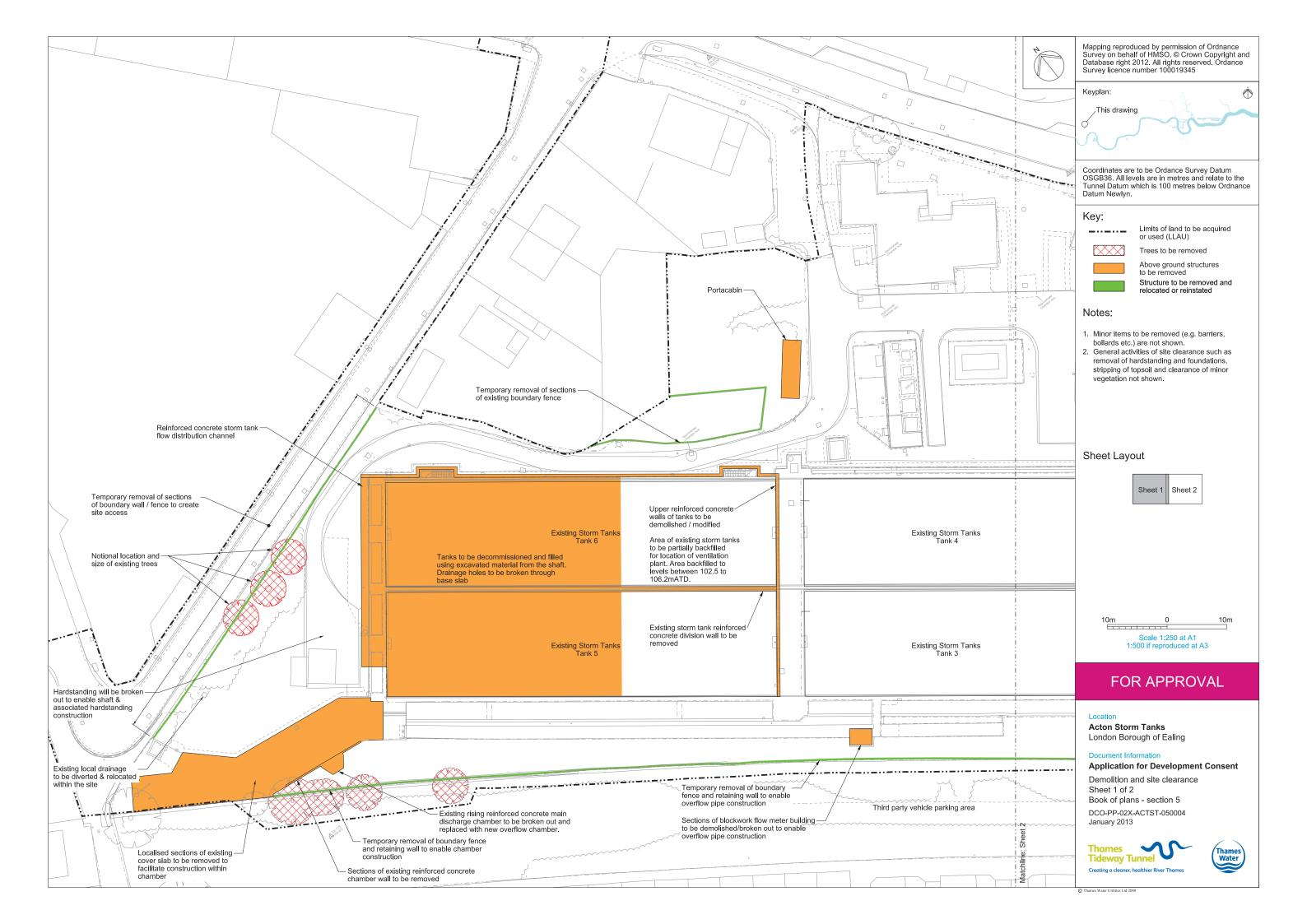
Section 1: Plans from the Book of Plans	
Site works parameter plan	
Demolition and site clearance plan 1 of 2	
Demolition and site clearance plan 2 of 2	
Access plan	
Proposed landscape plan - overall	
Construction phases - phase 1 Site setup and shaft construction	
Construction phases - phase 2 Other structures and secondary lining	
Transport - existing and construction base case highway layout	
Transport - highway layout during construction area 1 work	
Transport - highway layout during construction area 2 work	
Transport - highway layout during construction area 3 work	
Transport - permanent highway layout area 1 work	
Transport - permanent highway layout area 2 work	
Transport - permanent highway layout area 3 work	
Section 2: Environmental assessment figures	
Site location plan	Vol 4 Figure 2.1.1
Land use	Vol 4 Figure 2.1.2
Environmental setting	Vol 4 Figure 2.1.3
Base case and cumulative development projects	Vol 4 Figure 3.5.1
Air quality and odour - air quality monitoring sites	Vol 4 Figure 4.4.1
Air quality and odour - H2S monitoring locations	Vol 4 Figure 4.4.2
Air quality and odour - modelled air quality receptors	Vol 4 Figure 4.4.3
Air quality and odour - annual mean NO2 for 2010 baseline	Vol 4 Figure 4.5.1
Air quality and odour - annual mean NO2 for peak construction year base	
case	Vol 4 Figure 4.5.2
Air quality and odour - annual mean NO2 for peak construction year	
development case	Vol 4 Figure 4.5.3
Air quality and odour - annual mean NO2 Impact for peak construction year	Vol 4 Figure 4.5.4
Air quality and odour - annual mean PM10 for 2010 baseline	Vol 4 Figure 4.5.5
Air quality and odour - annual mean PM10 for peak construction year base	<u>-</u>
case	Vol 4 Figure 4.5.6
Air quality and odour - annual mean PM10 for peak construction year	\\\\\\\\\\\\\\\\\\\\\\\\\\\\\\\\\\\\\\
development case	Vol 4 Figure 4.5.7
Air quality and odour - annual mean PM10 Impact for peak construction year	Vol 4 Figure 4.5.8

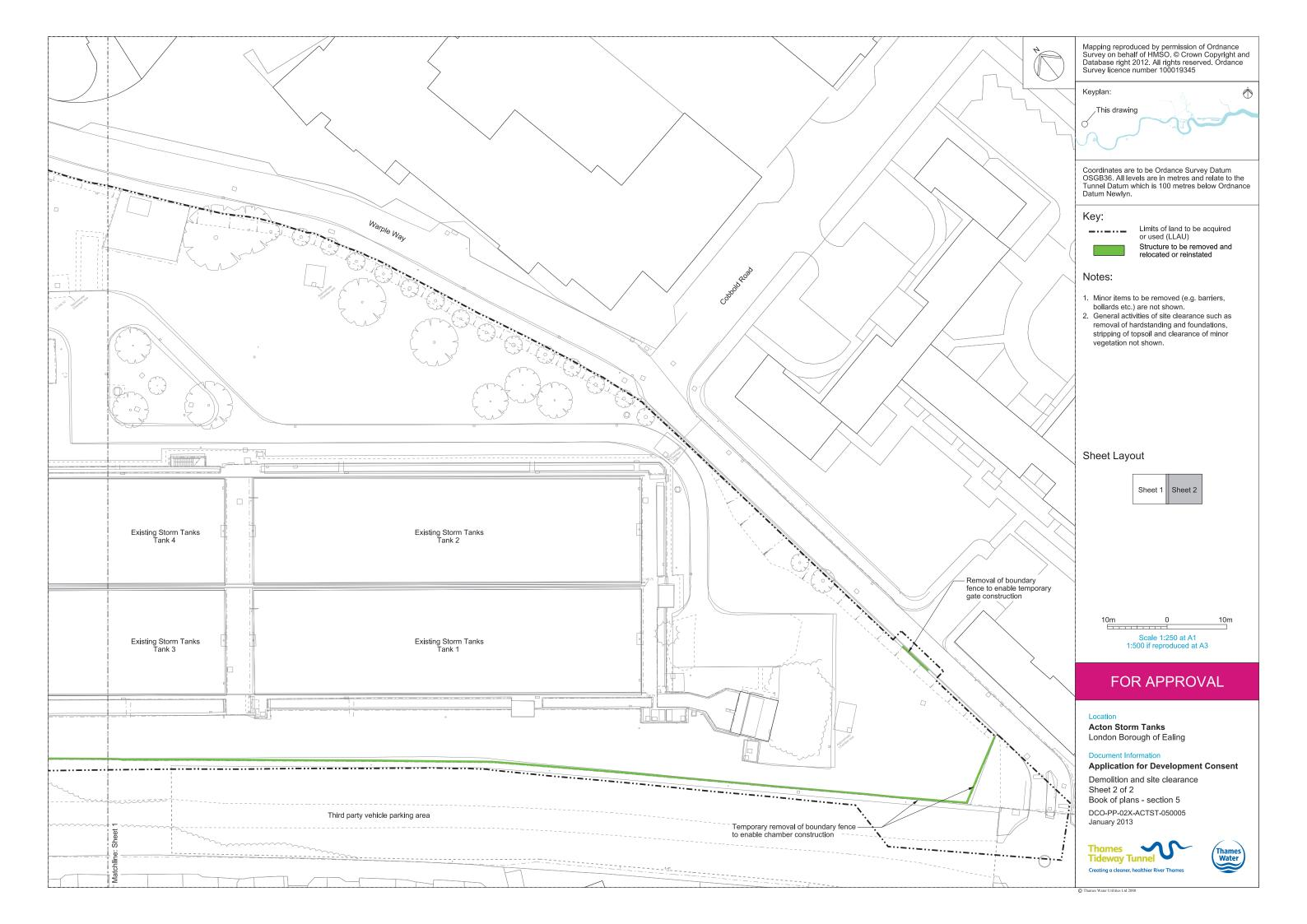
	N/ 14 5: 0.4.4
Terrestrial ecology - designated sites	Vol 4 Figure 6.4.1
Terrestrial ecology - Phase 1 Habitat Survey	Vol 4 Figure 6.4.2
Terrestrial ecology - bat triggering (remote recording) and bat activity survey	Vol 4 Figure 6.4.3
Terrestrial ecology - wintering birds survey	Vol 4 Figure 6.4.4
Terrestrial ecology - reptile survey	Vol 4 Figure 6.4.5
Historic environment - historic environment features map	Vol 4 Figure 7.4.1
Noise and vibration - receptor locations	Vol 4 Figure 9.4.1
Socio-economics - context plan	Vol 4 Figure 10.4.1
Townscape and visual - Development pattern and scale	Vol 4 Figure 11.4.1
Townscape and visual - Aerial photo showing pattern of vegetation	Vol 4 Figure 11.4.2
Townscape and visual - Transport routes	Vol 4 Figure 11.4.3
Townscape and visual - Townscape character areas	Vol 4 Figure 11.4.4
Townscape and visual – Viewpoints	Vol 4 Figure 11.4.5
Townscape and visual – Viewpoint 1.1 Operational phase verifiable	
photomontage	Vol 4 Figure 11.6.1
Townscape and visual – Viewpoint 1.3 Operational phase verifiable	
photomontage	Vol 4 Figure 11.6.2
Townscape and visual – Viewpoint 1.7 Operational phase verifiable	
photomontage	Vol 4 Figure 11.6.3
Construction Traffic Routes	Vol 4 Figure 12.2.1
Site Location Plan	Vol 4 Figure 12.4.1
Pedestrian and Cycle Network	Vol 4 Figure 12.4.2
Public Transport	Vol 4 Figure 12.4.3
Parking	Vol 4 Figure 12.4.4
Survey Locations	Vol 4 Figure 12.4.5
Baseline, Construction and Development case traffic flow (AM)	Vol 4 Figure 12.4.6
Baseline, Construction and Development case traffic flow (PM)	Vol 4 Figure 12.4.7
Water resources - groundwater - superficial geology	Vol 4 Figure 13.4.1
Water resources - groundwater - solid geology	Vol 4 Figure 13.4.2
Water resources - groundwater - monitoring locations	Vol 4 Figure 13.4.3
Water resources - surface water - water quality monitoring points	Vol 4 Figure 14.4.1
Flood risk – EA flood zones	Vol 4 Figure 15.3.1
	<u> </u>
Land quality - potentially contaminating land-uses	Vol 4 Figure F.1.1
Land quality - borehole locations	Vol 4 Figure F.1.2
Land quality - hazard and waste sites	Vol 4 Figure F.1.3
Noise and vibration - noise survey locations	Vol 4 Figure G.1.
	J

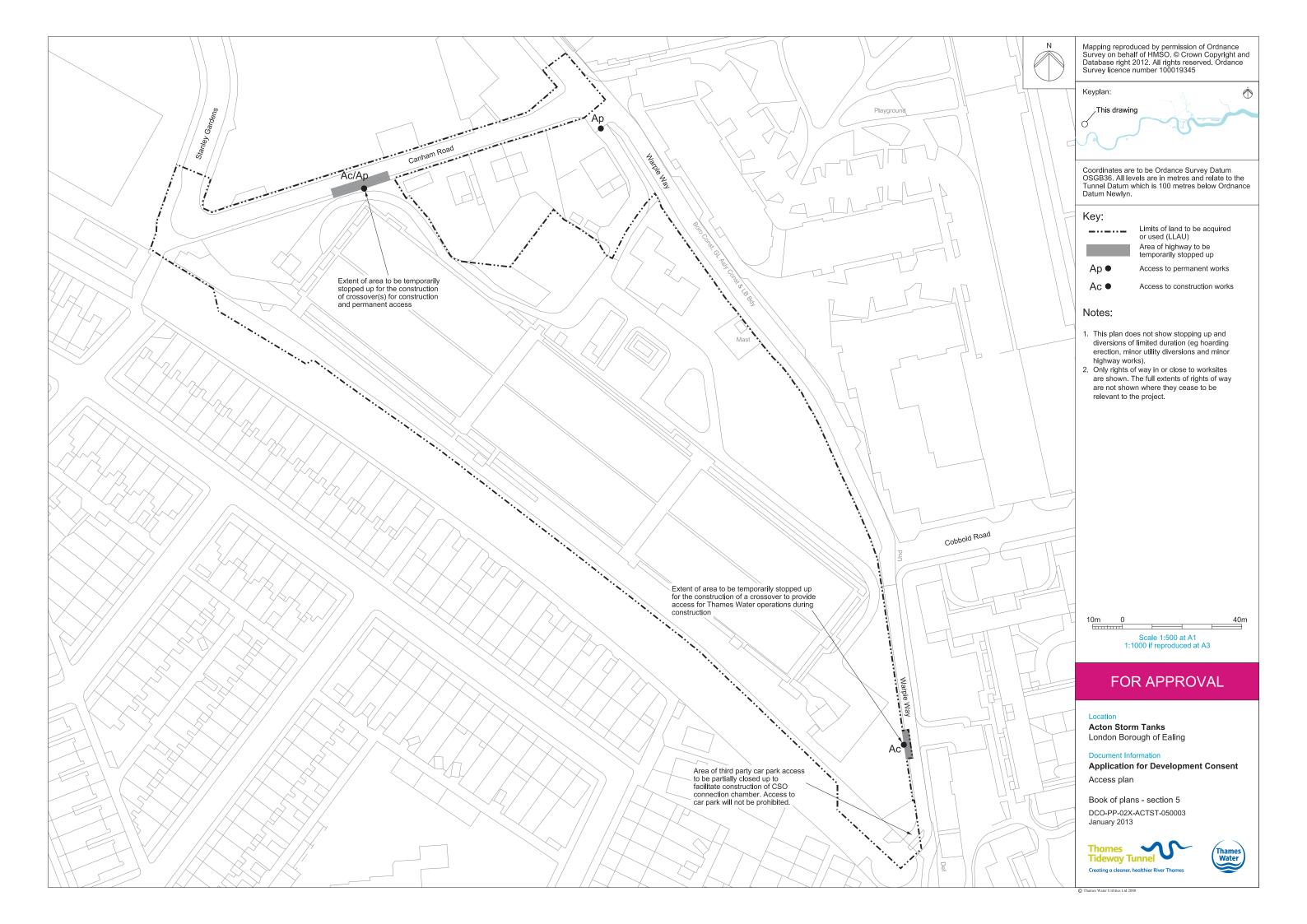
1 Plans from the Book of Plans

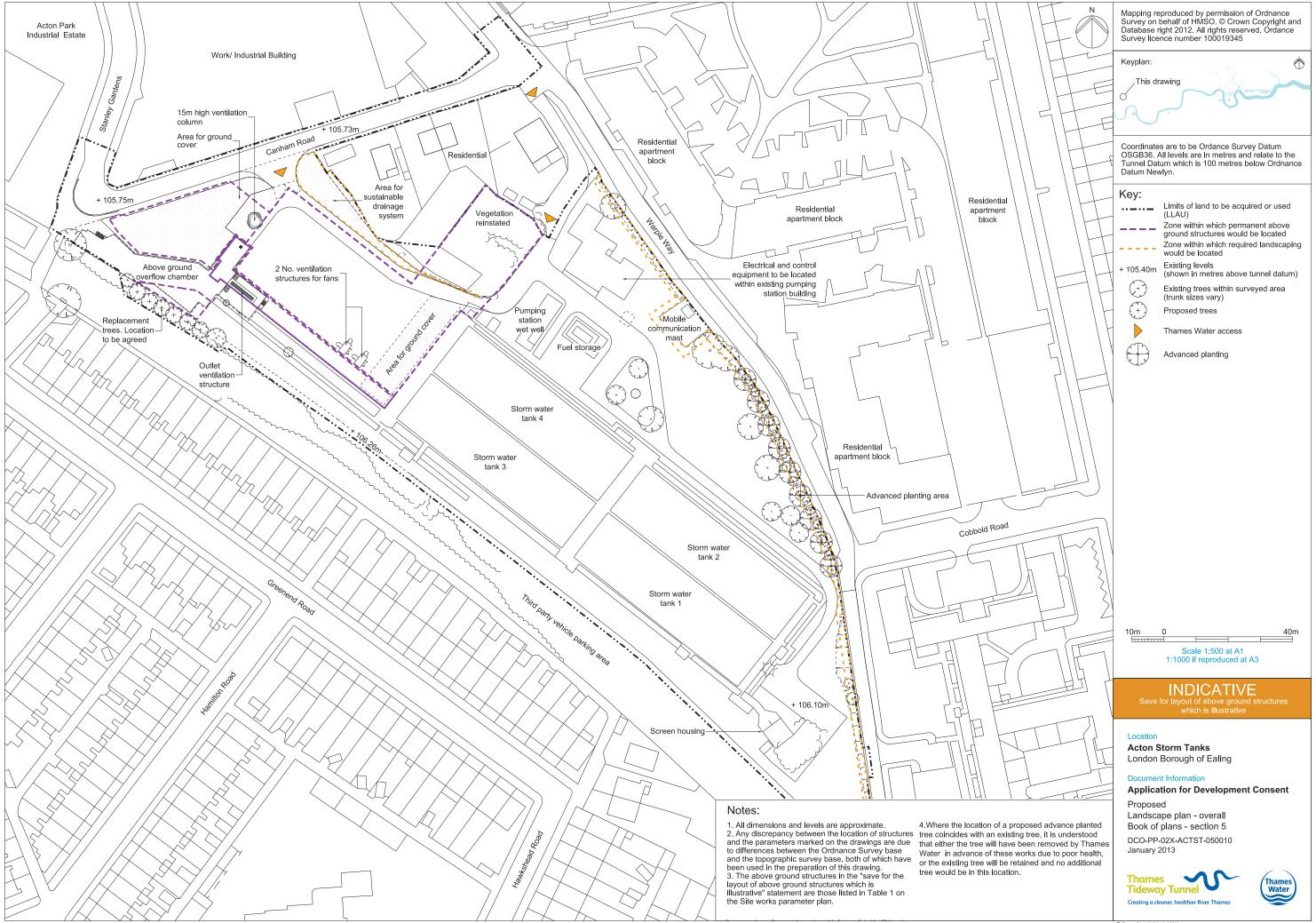
This page is intentionally blank

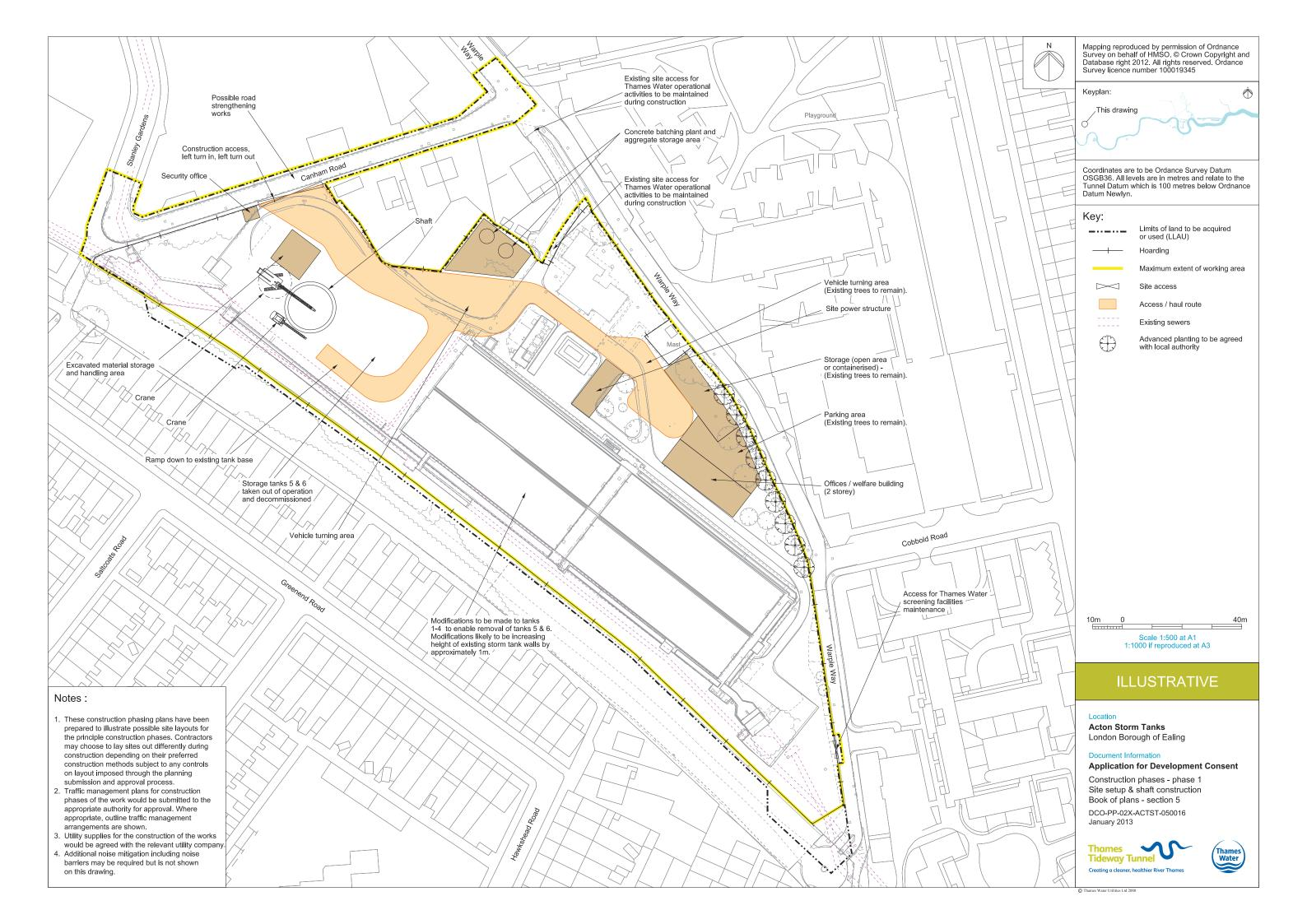


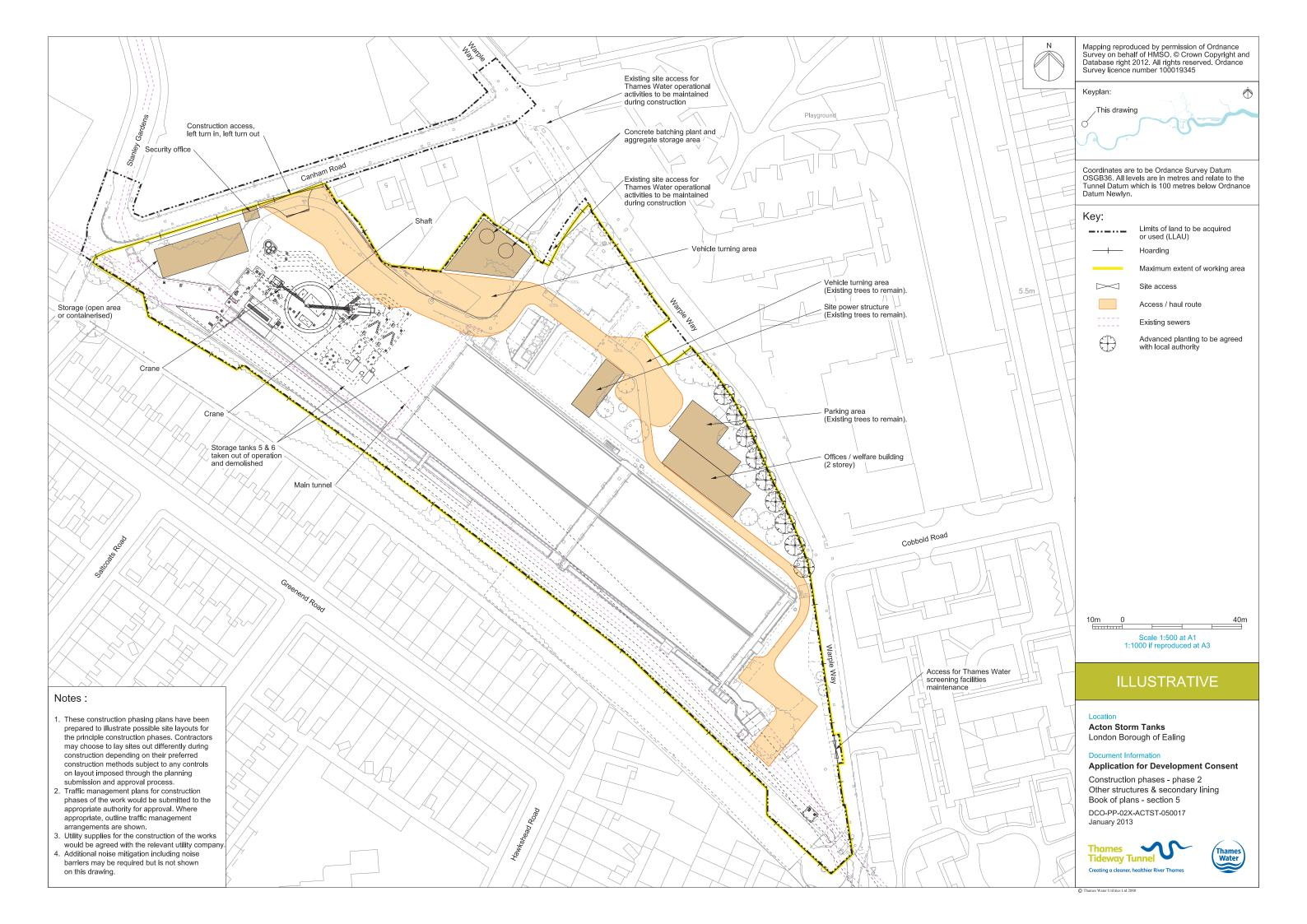


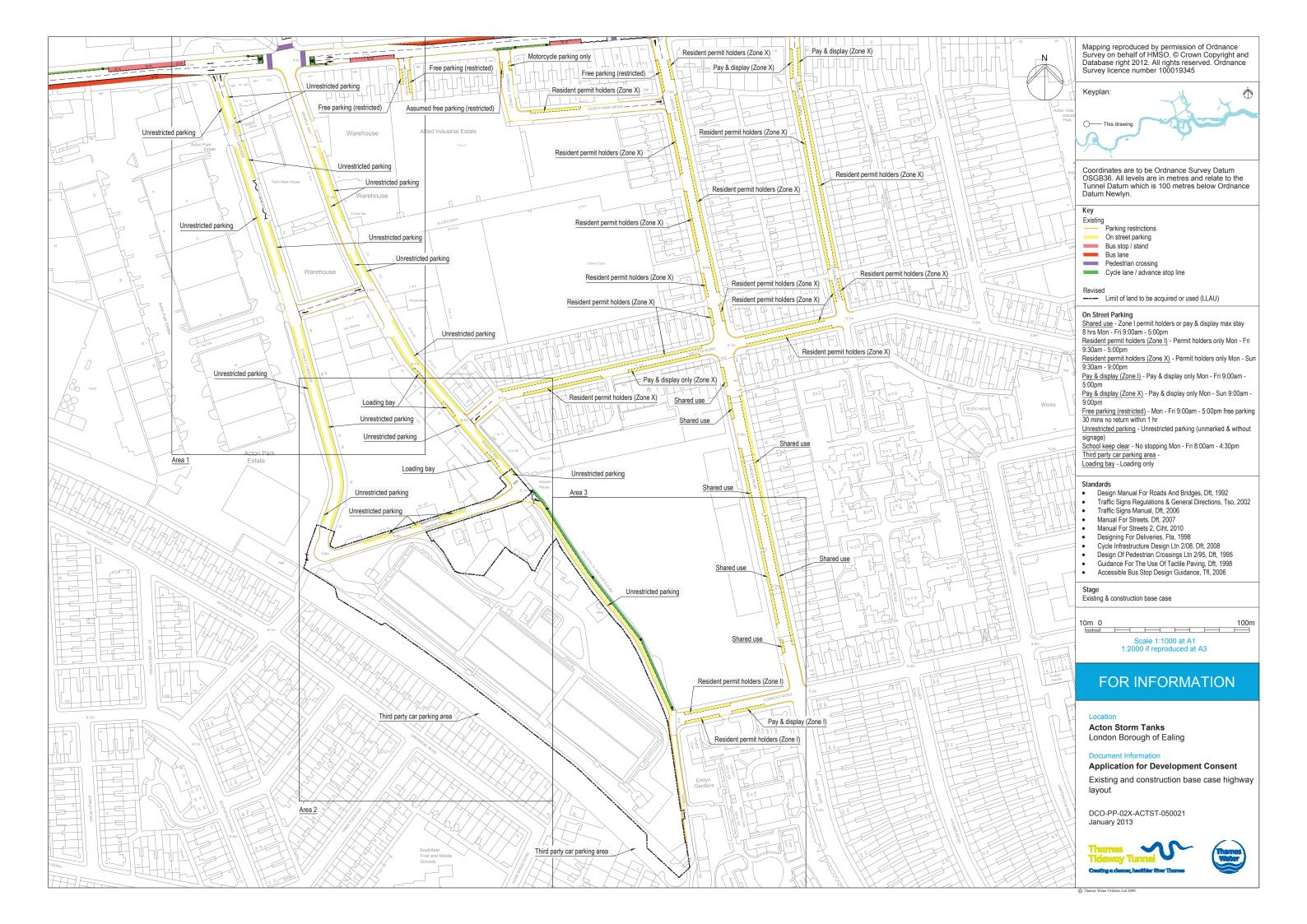


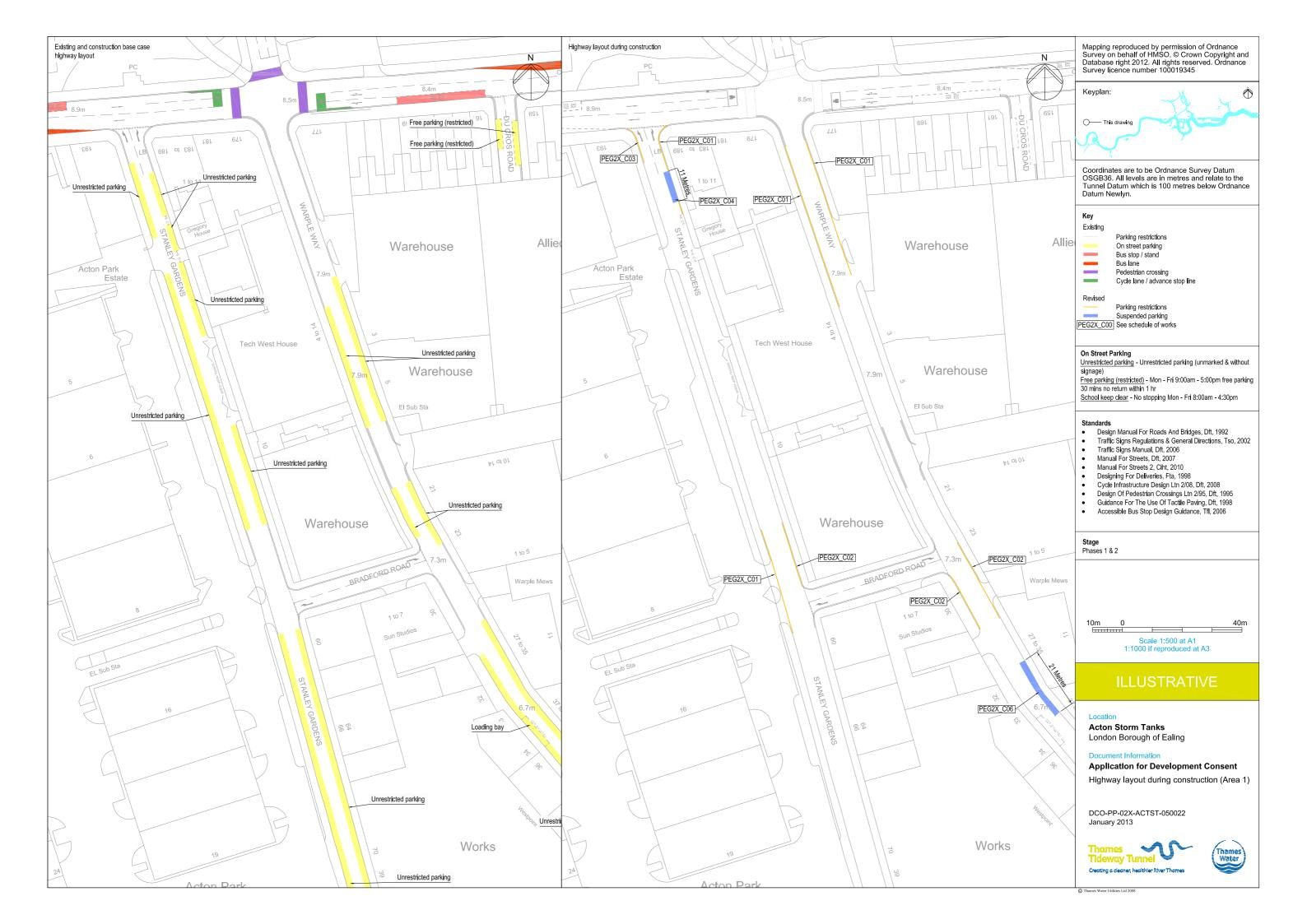


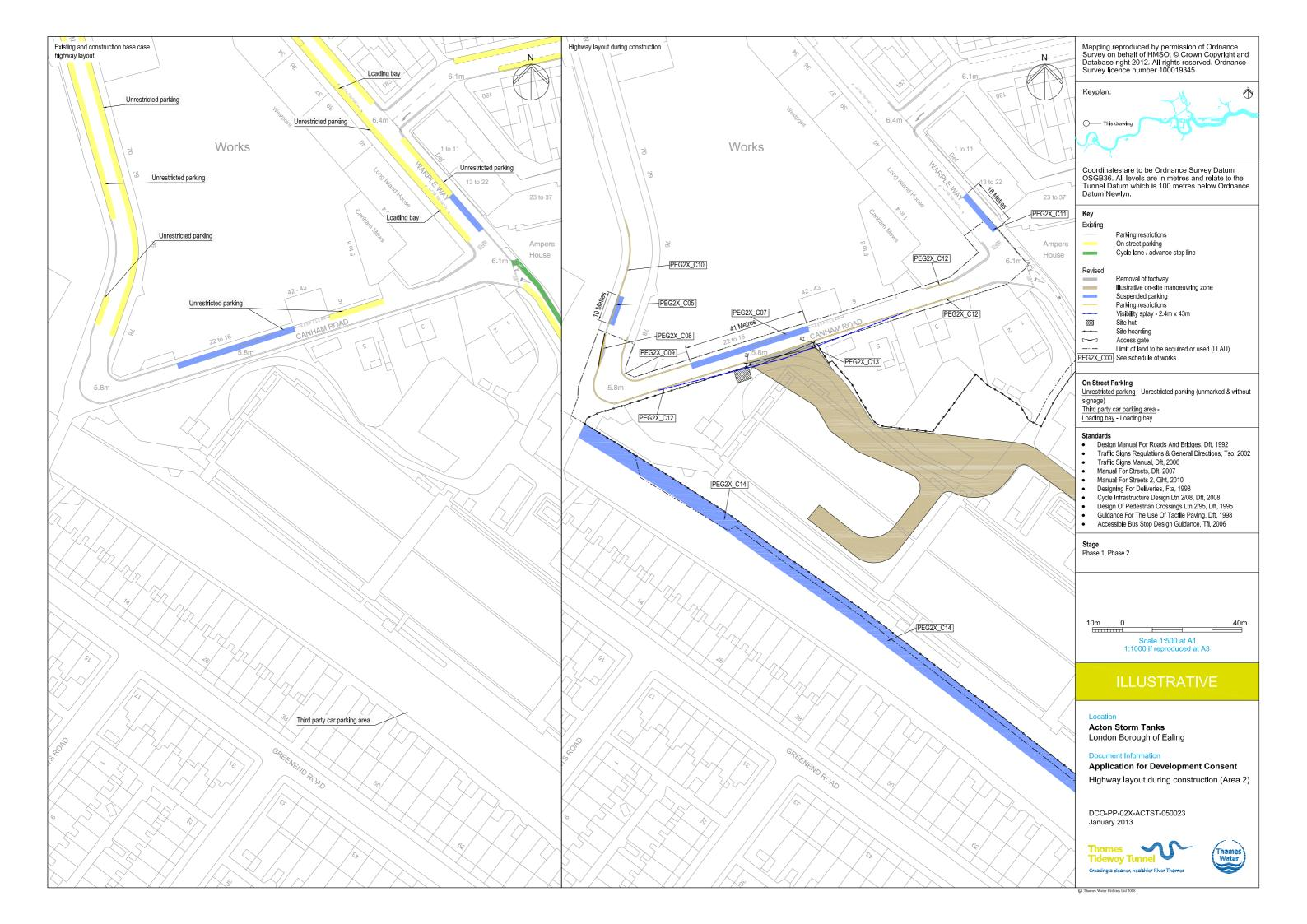


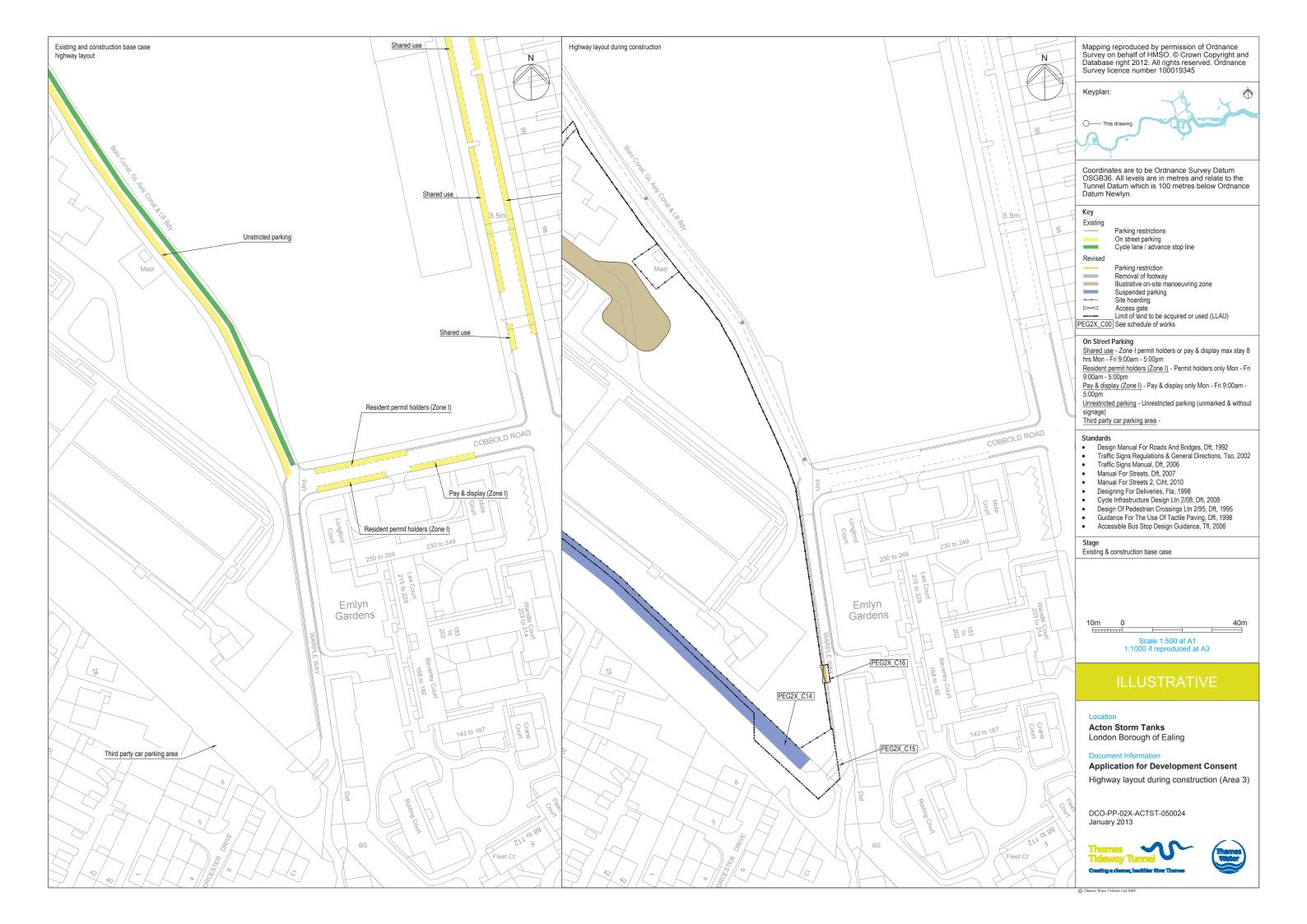


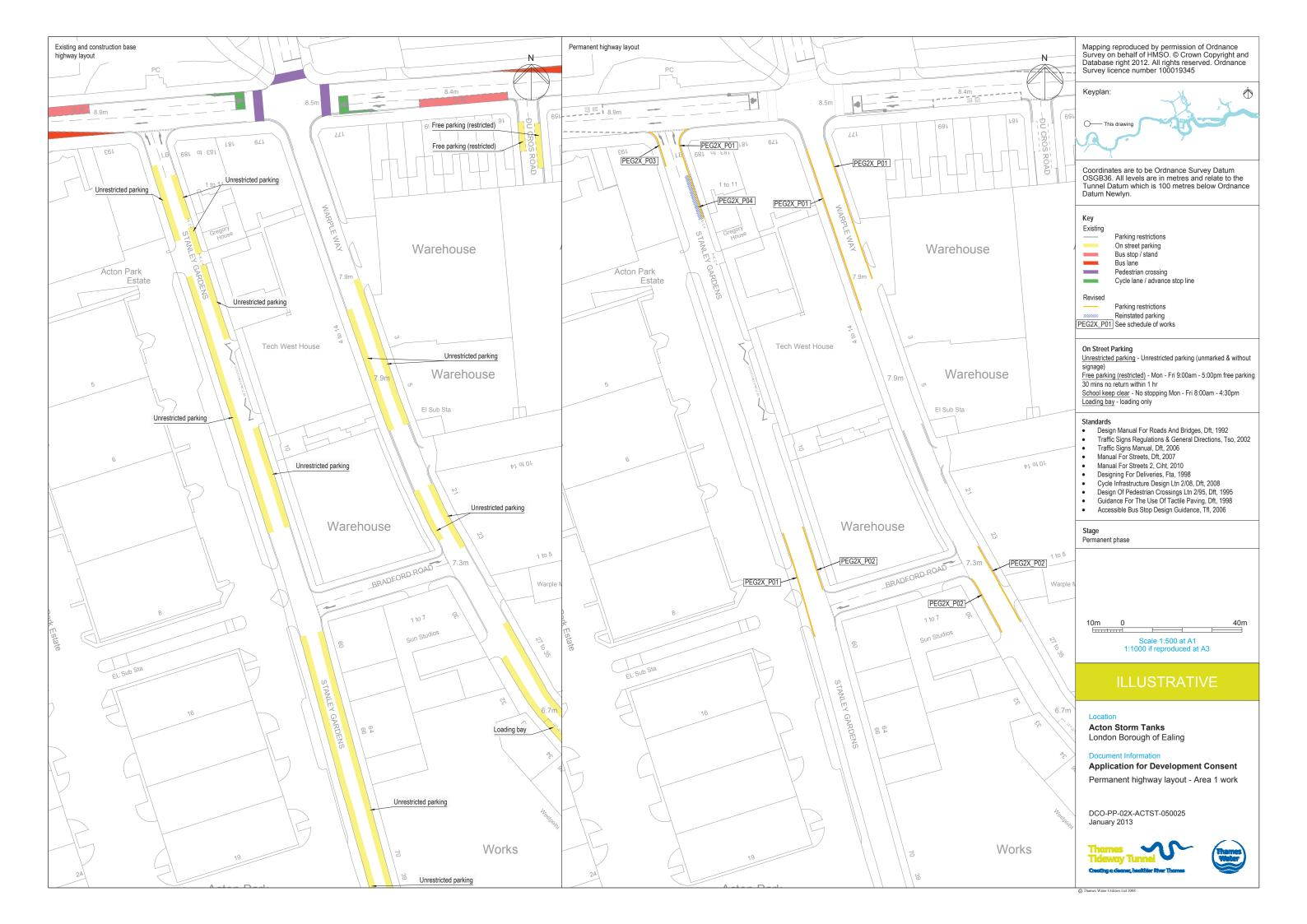


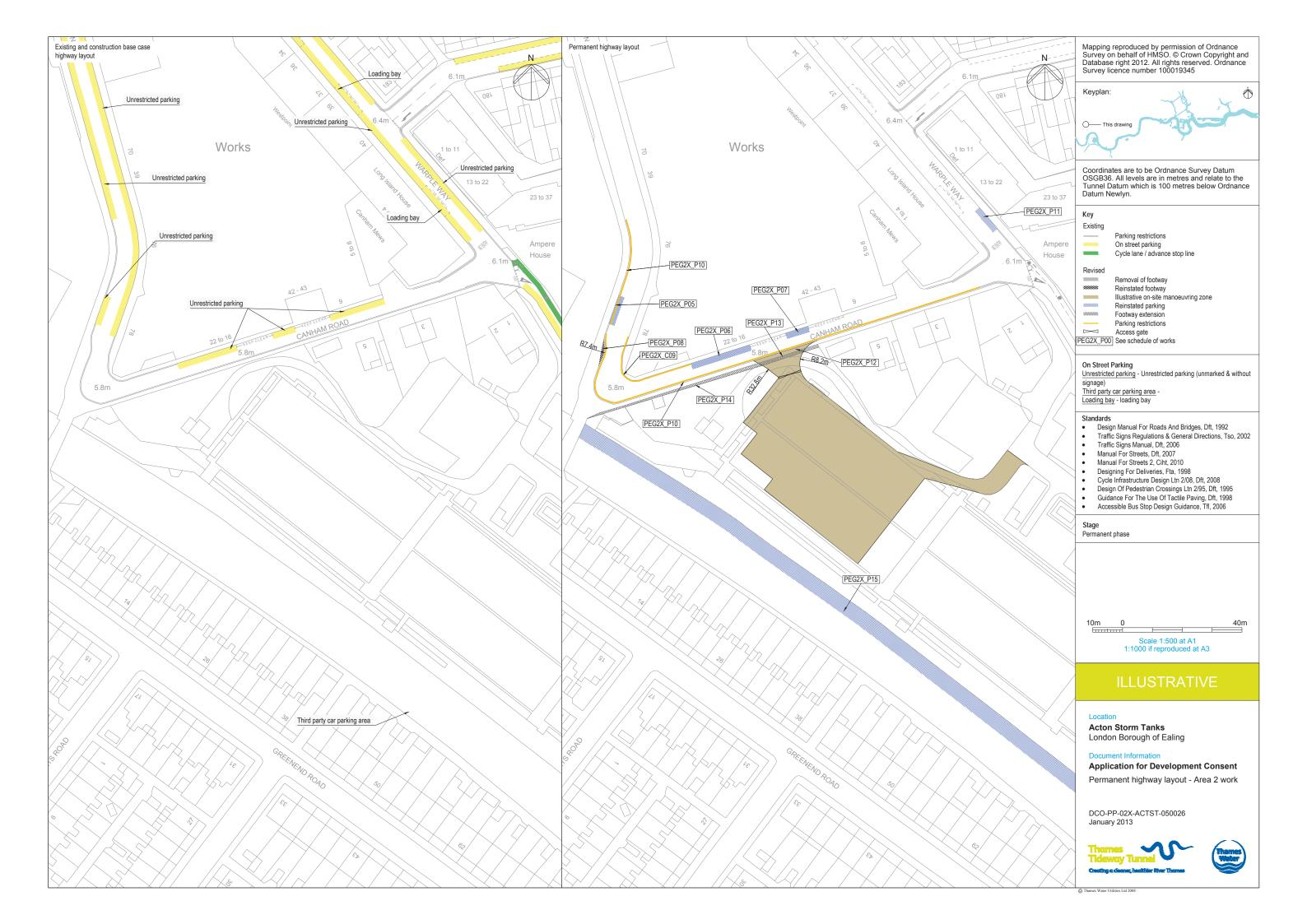


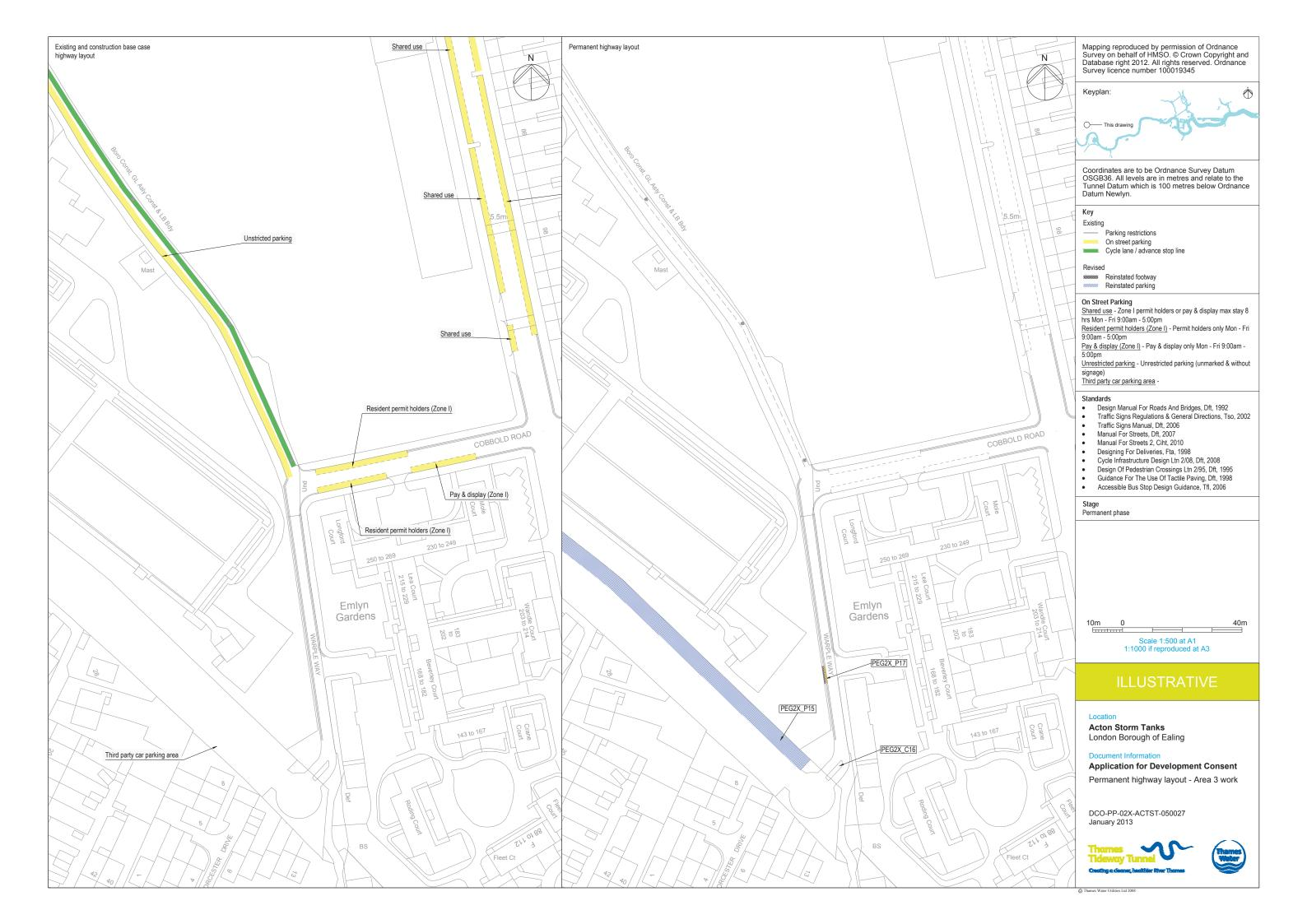








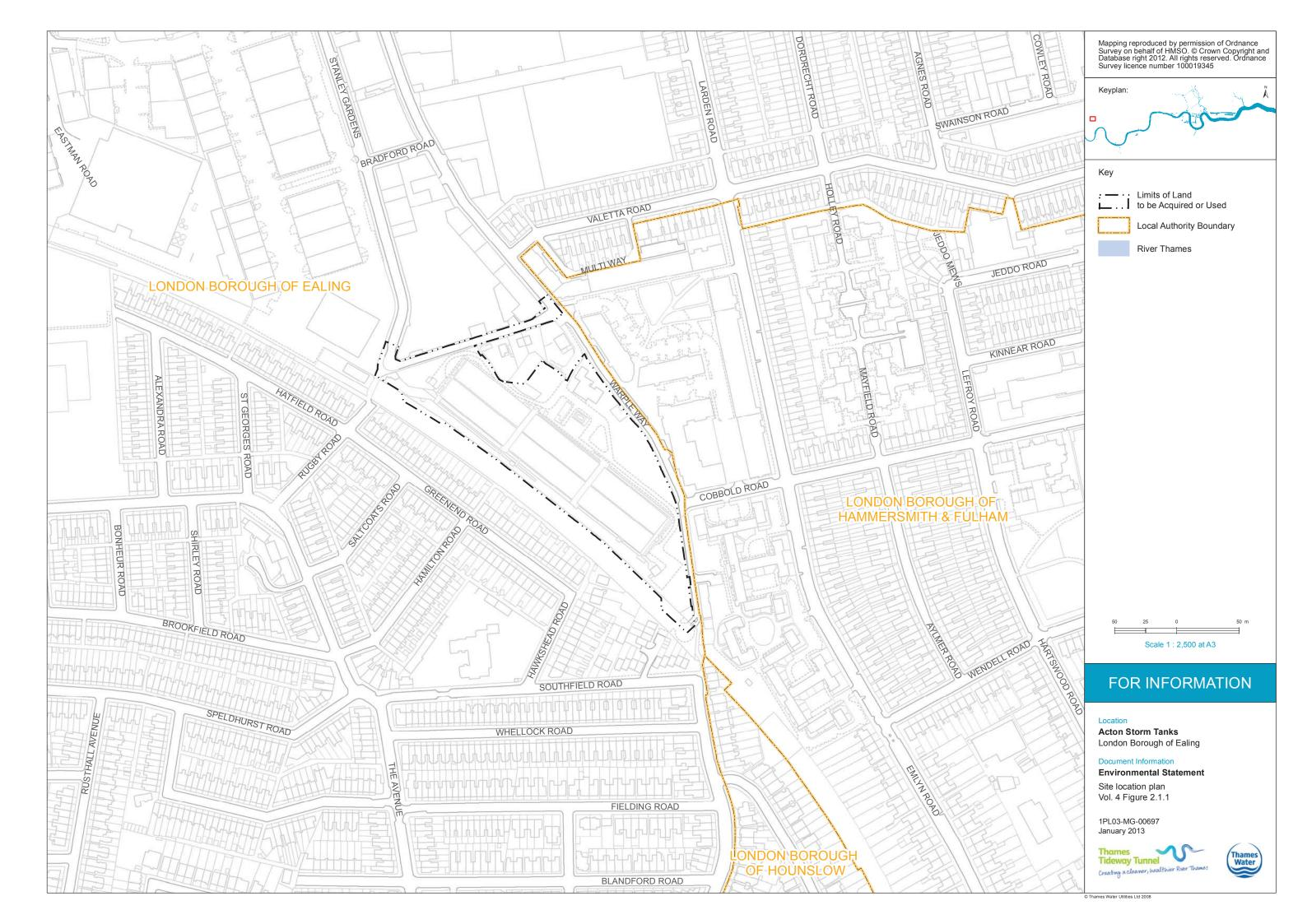


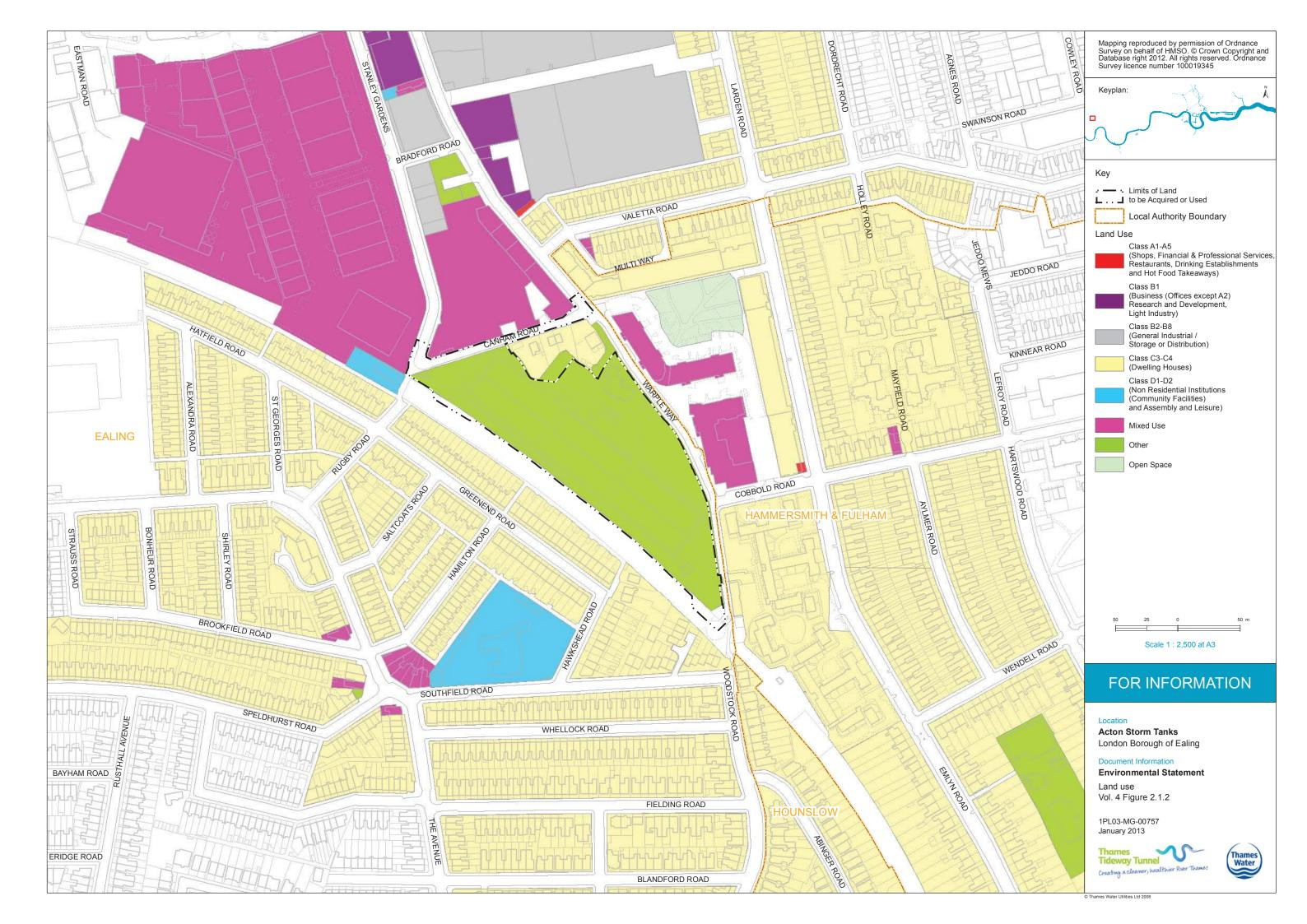


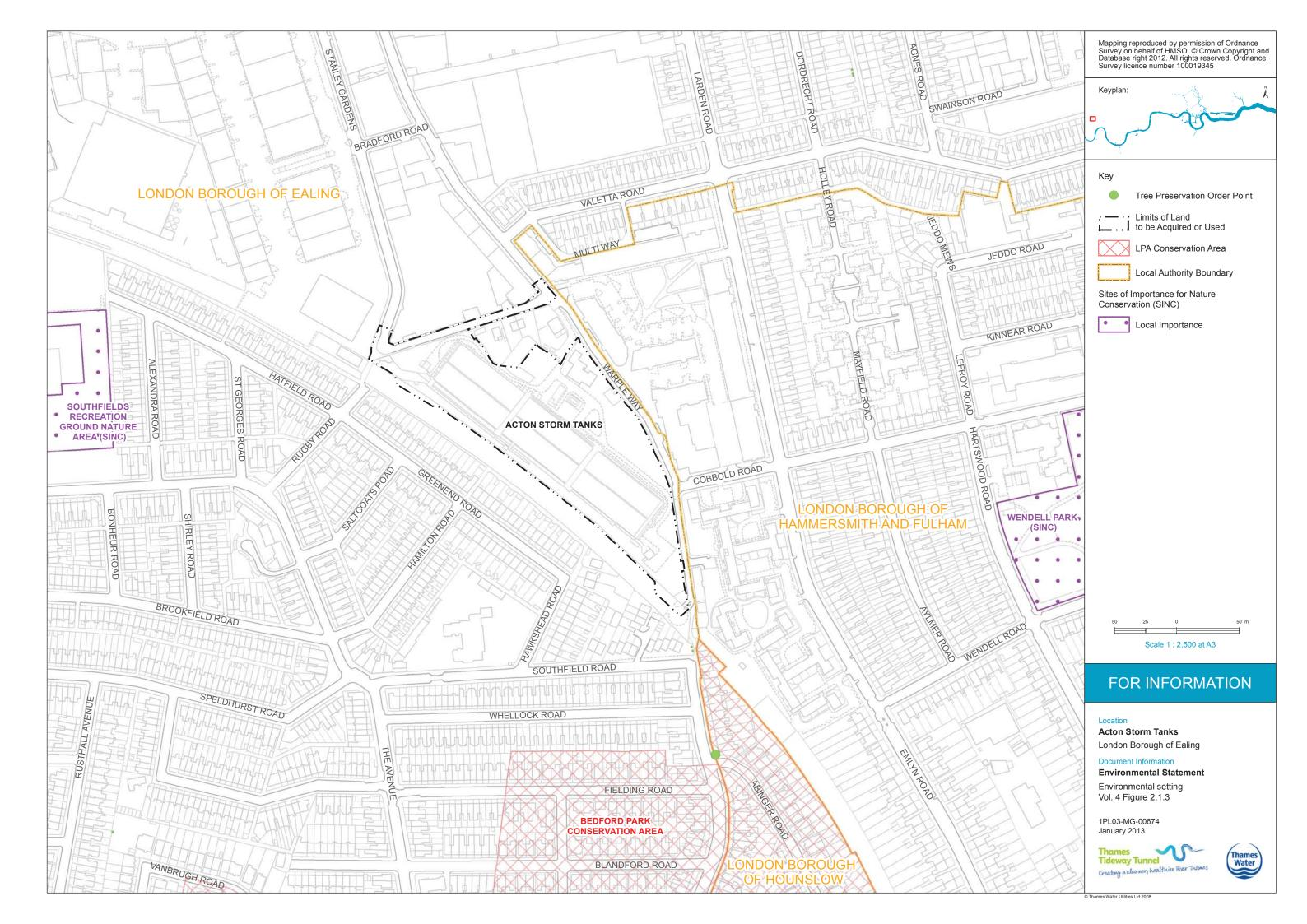
2 Environmental impact assessment figures

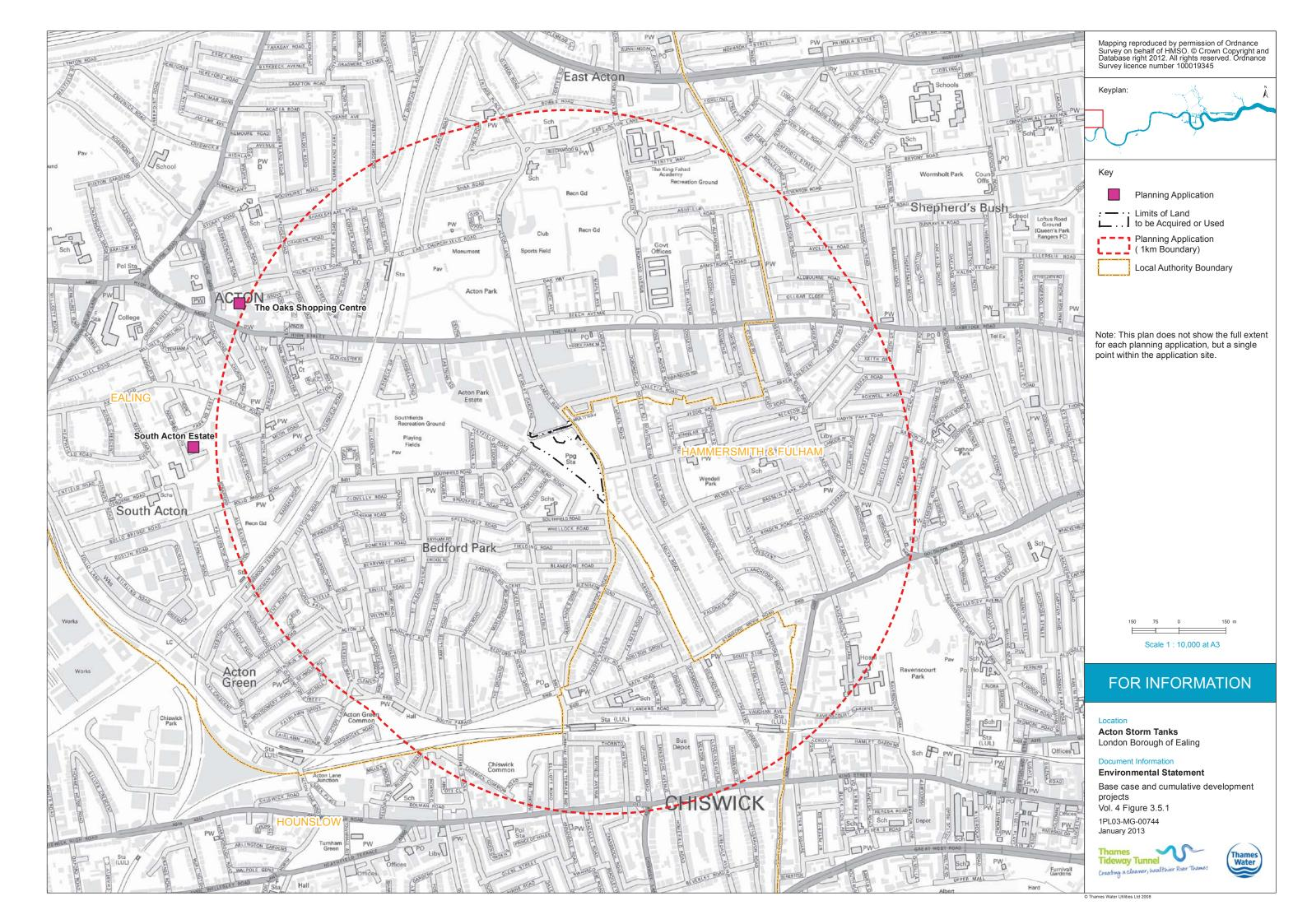
_		4 1	~ · · · · ·	
Ln۱	/Ironm	nantal	Statement	
		ıcıılaı	Statement	

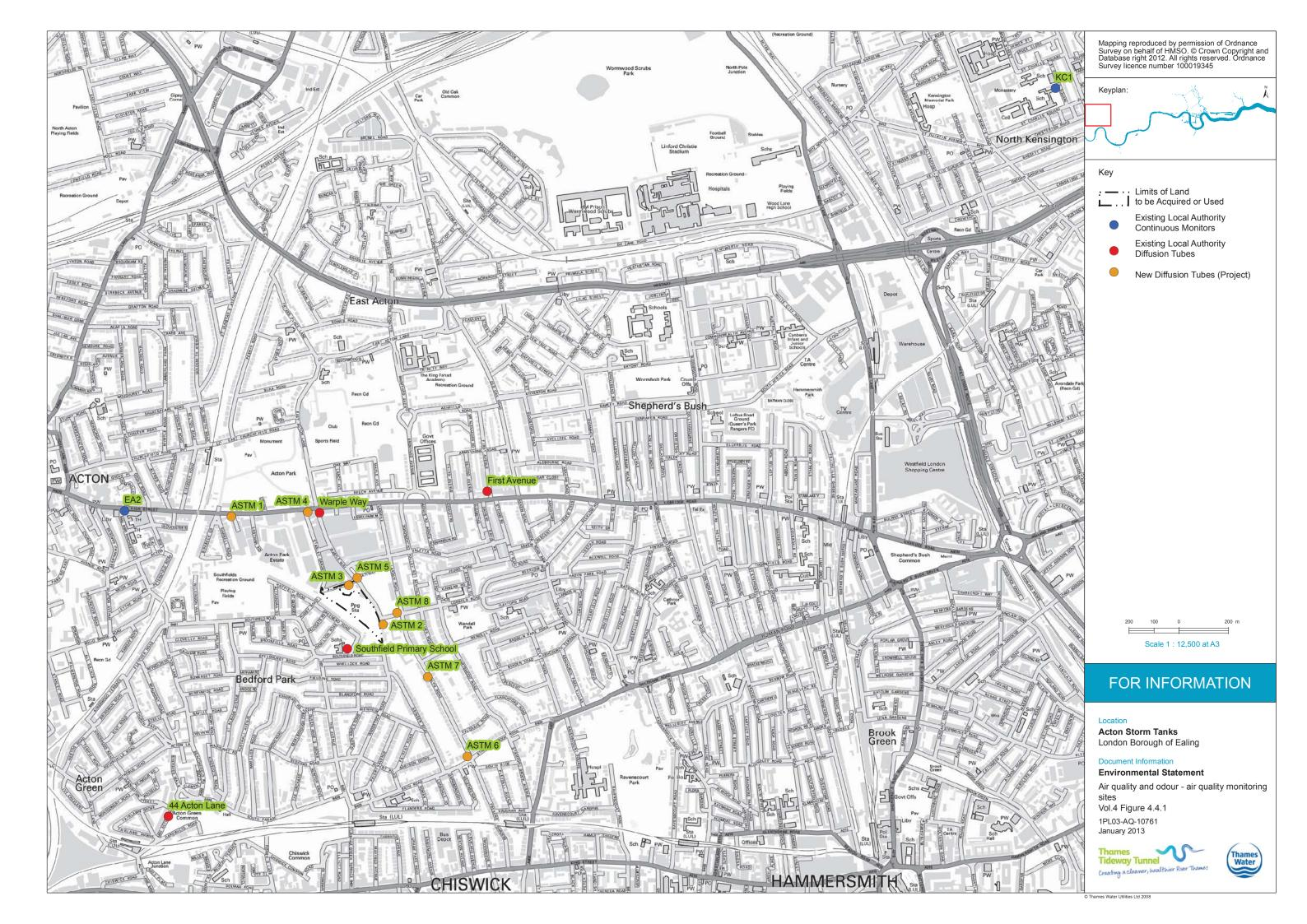
This page is intentionally blank

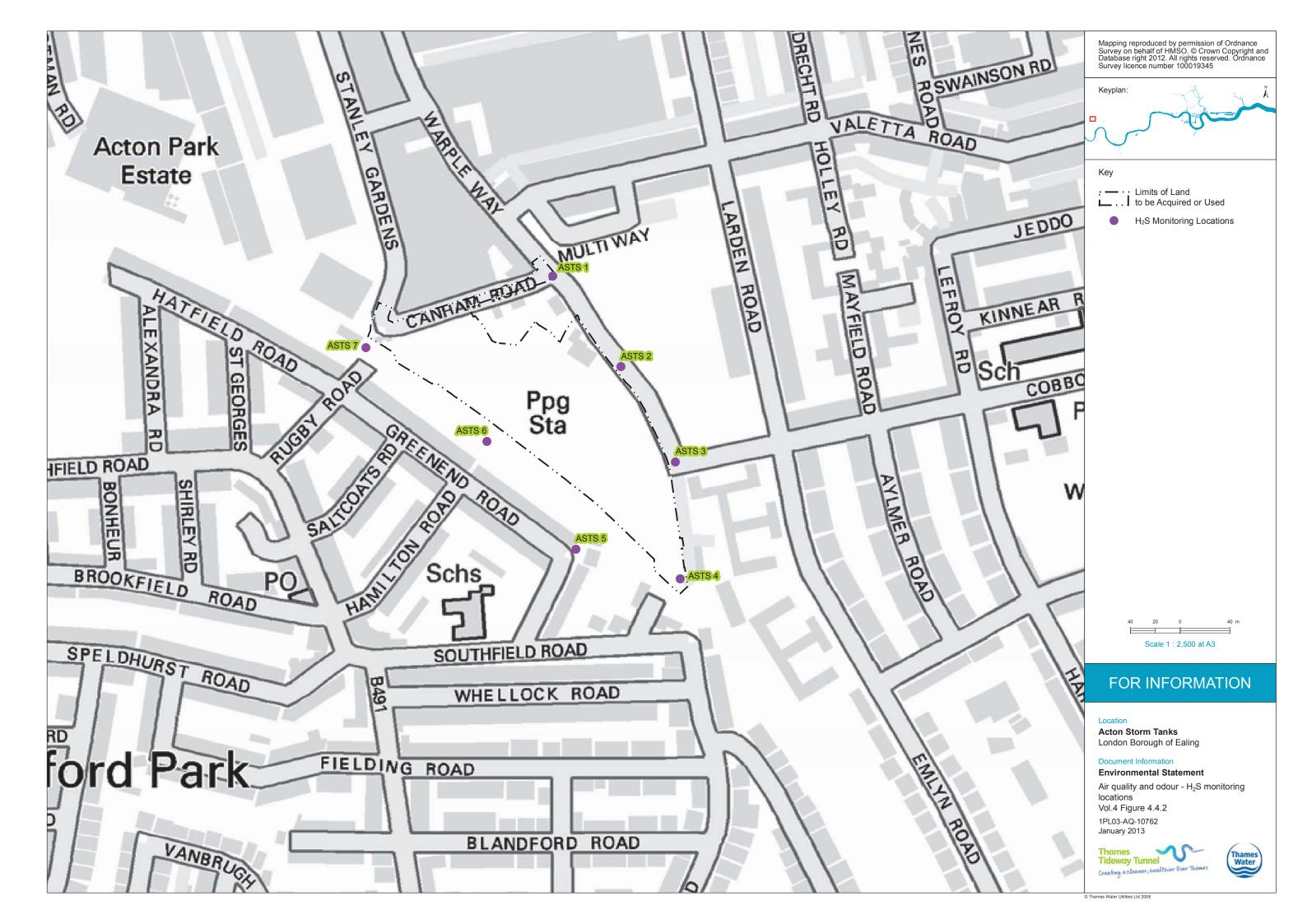


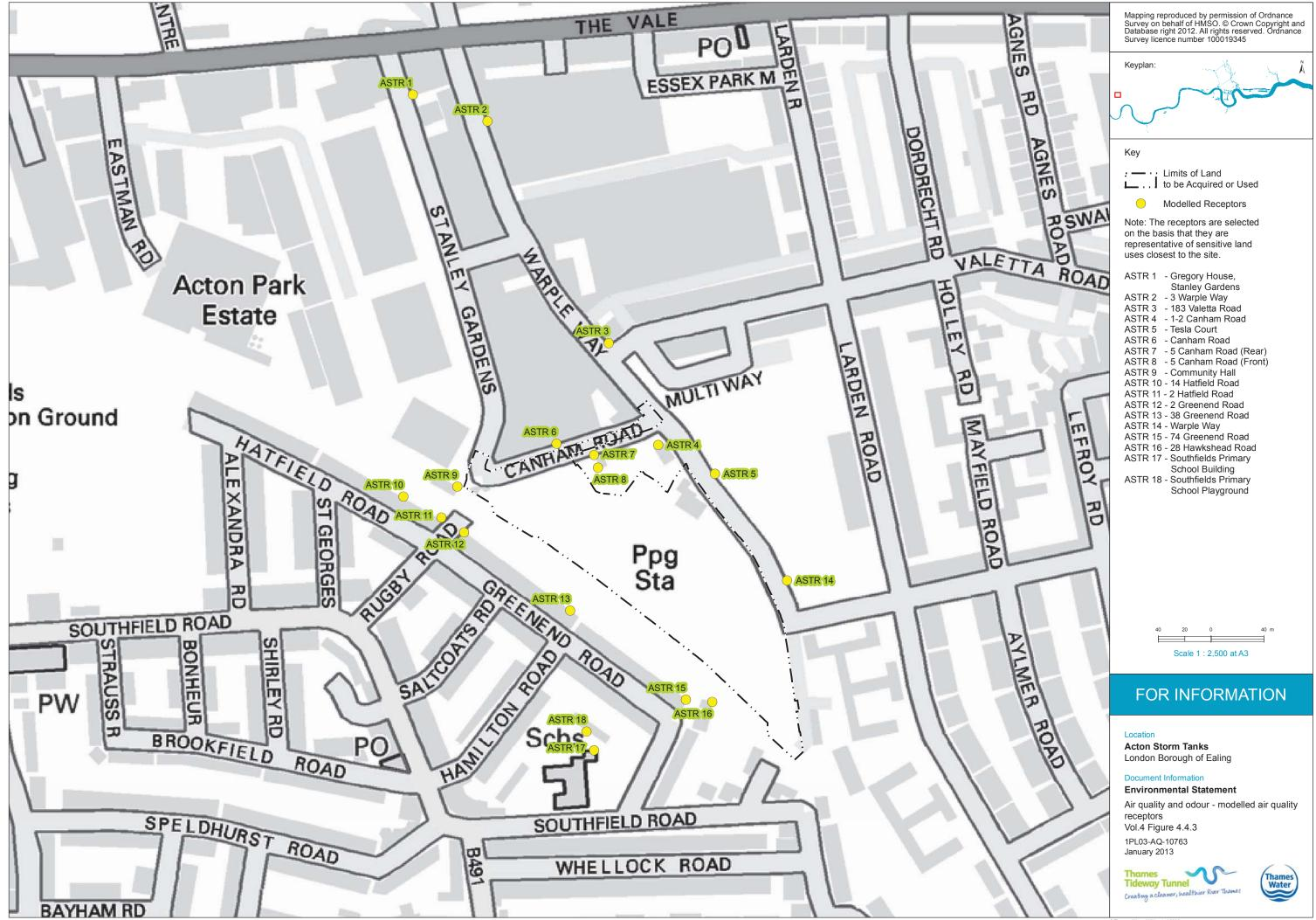


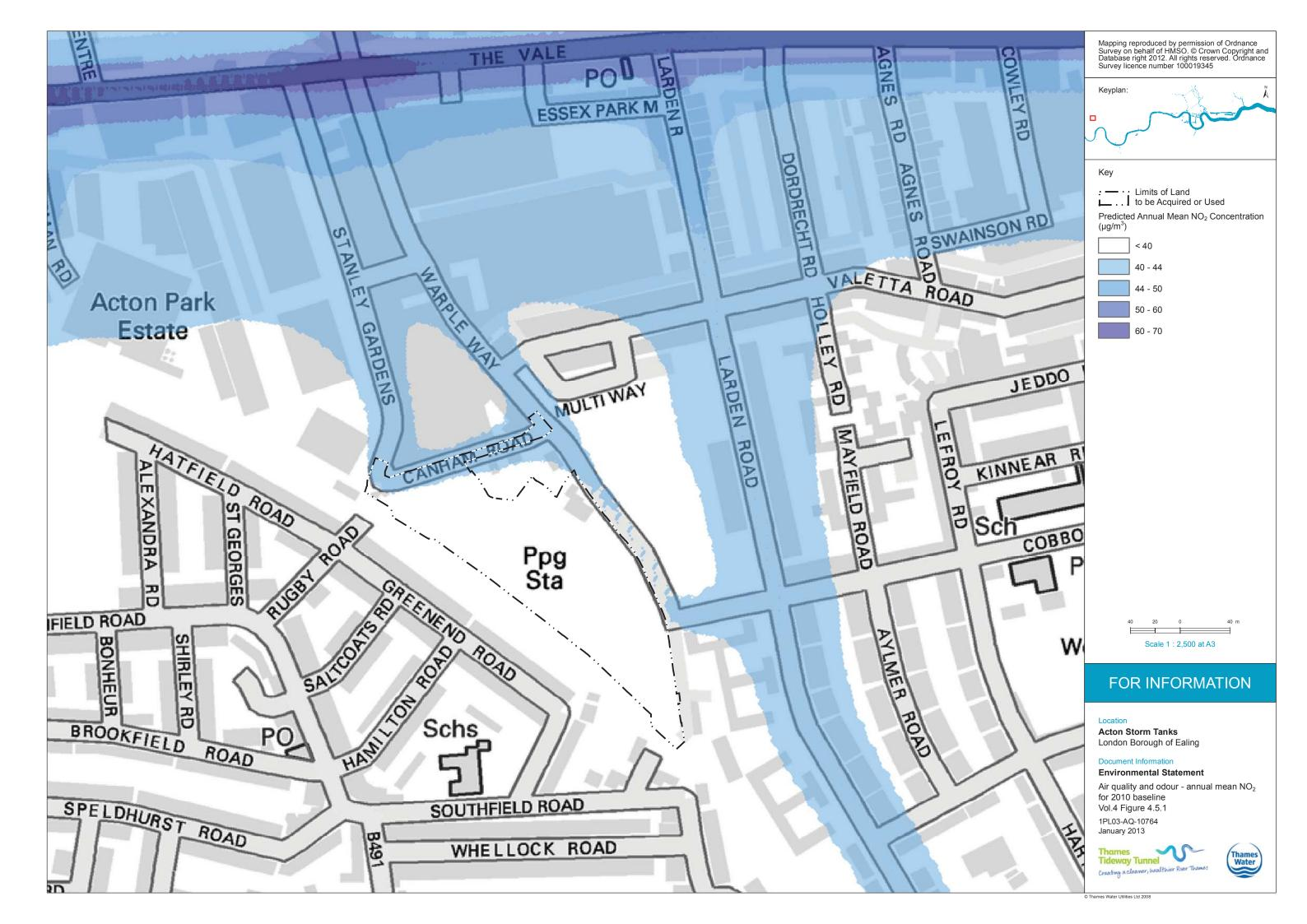


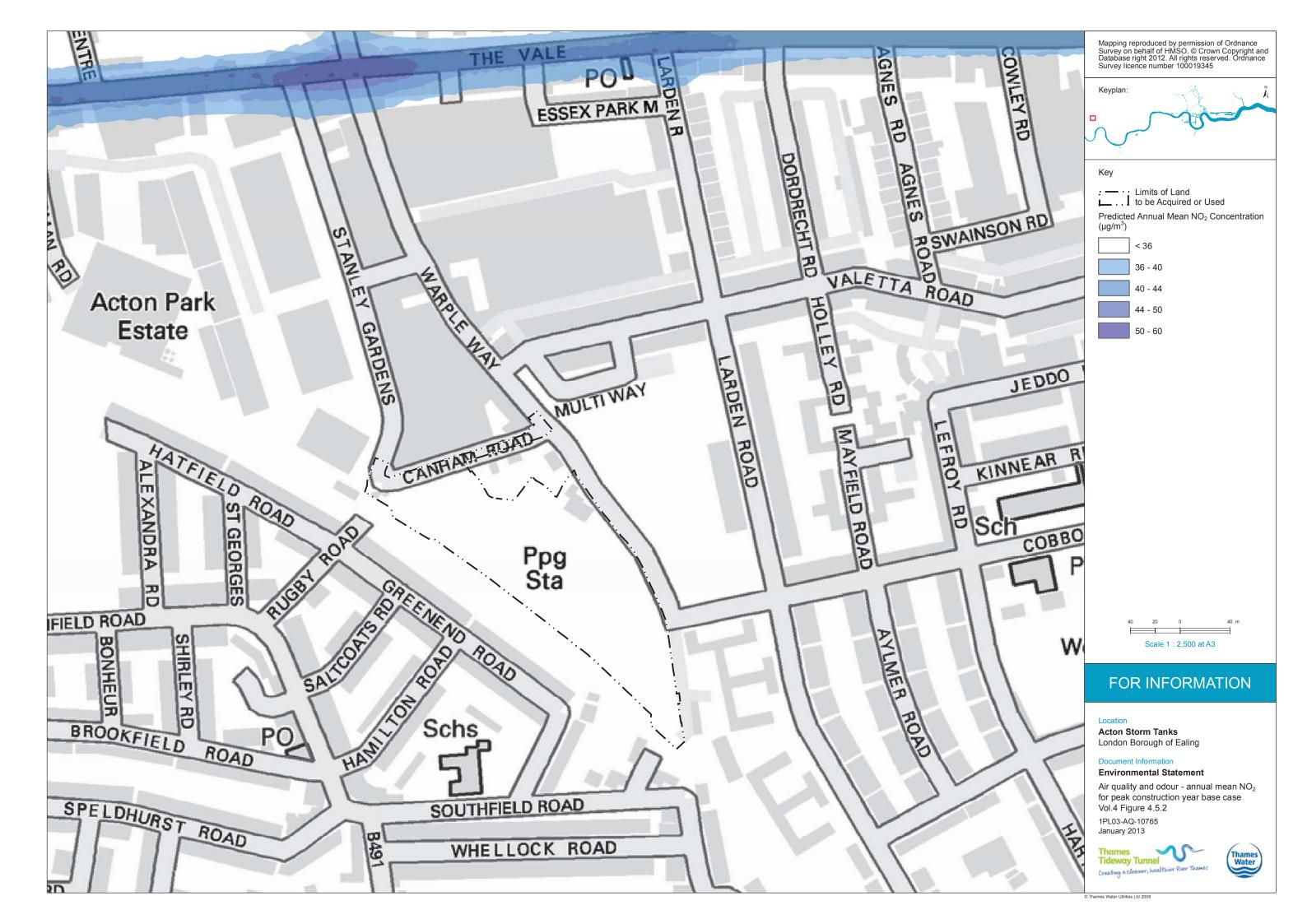


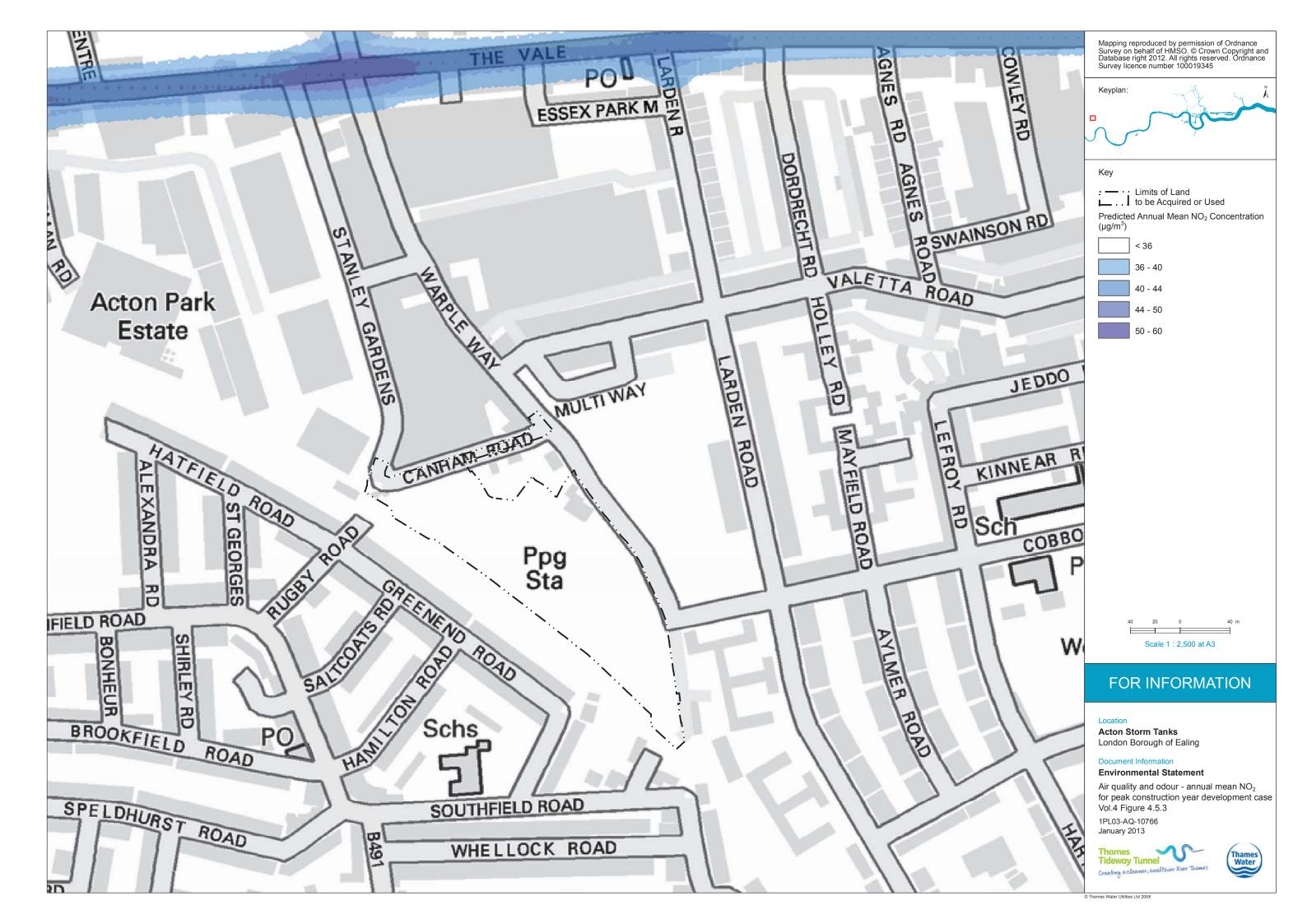


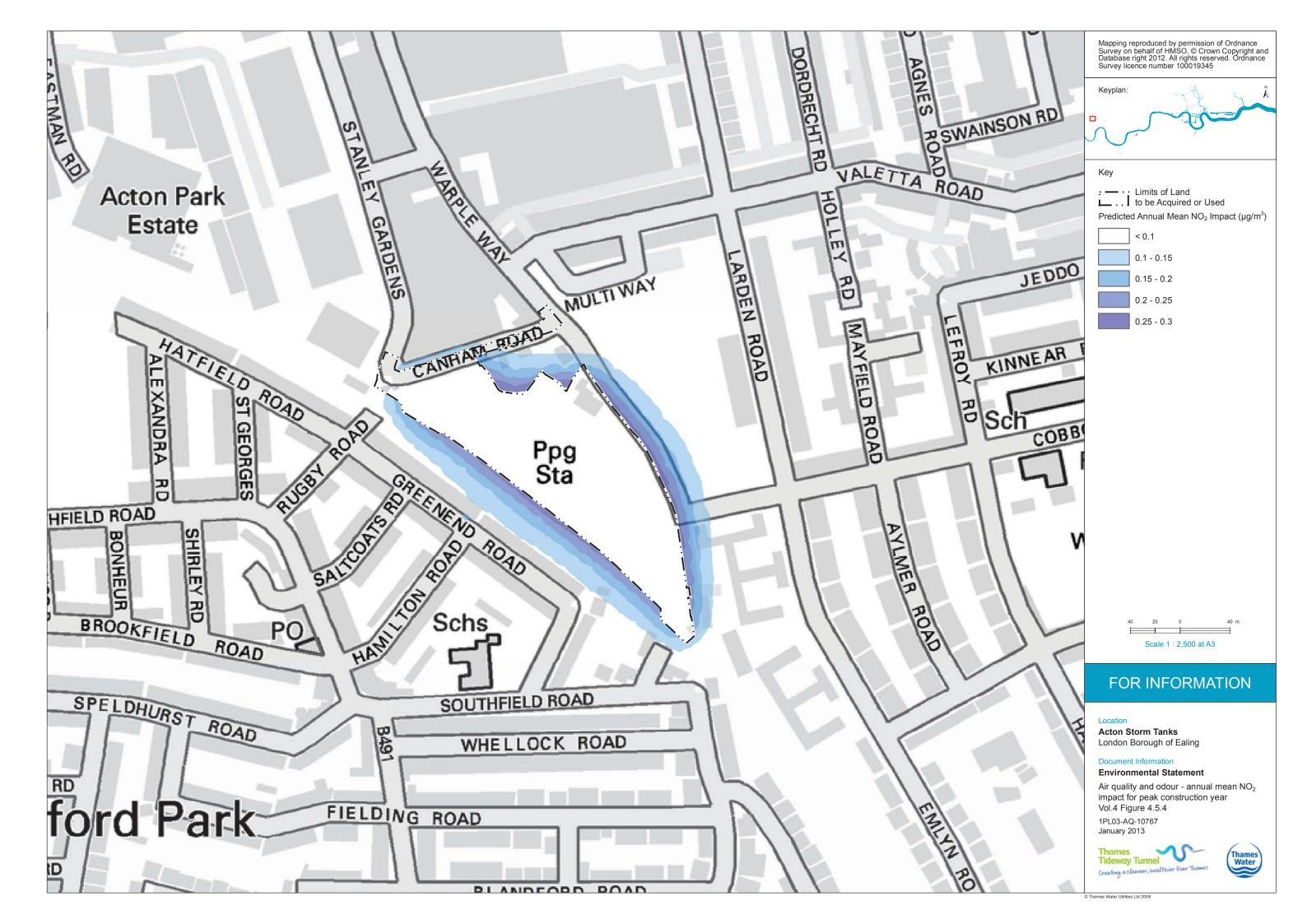


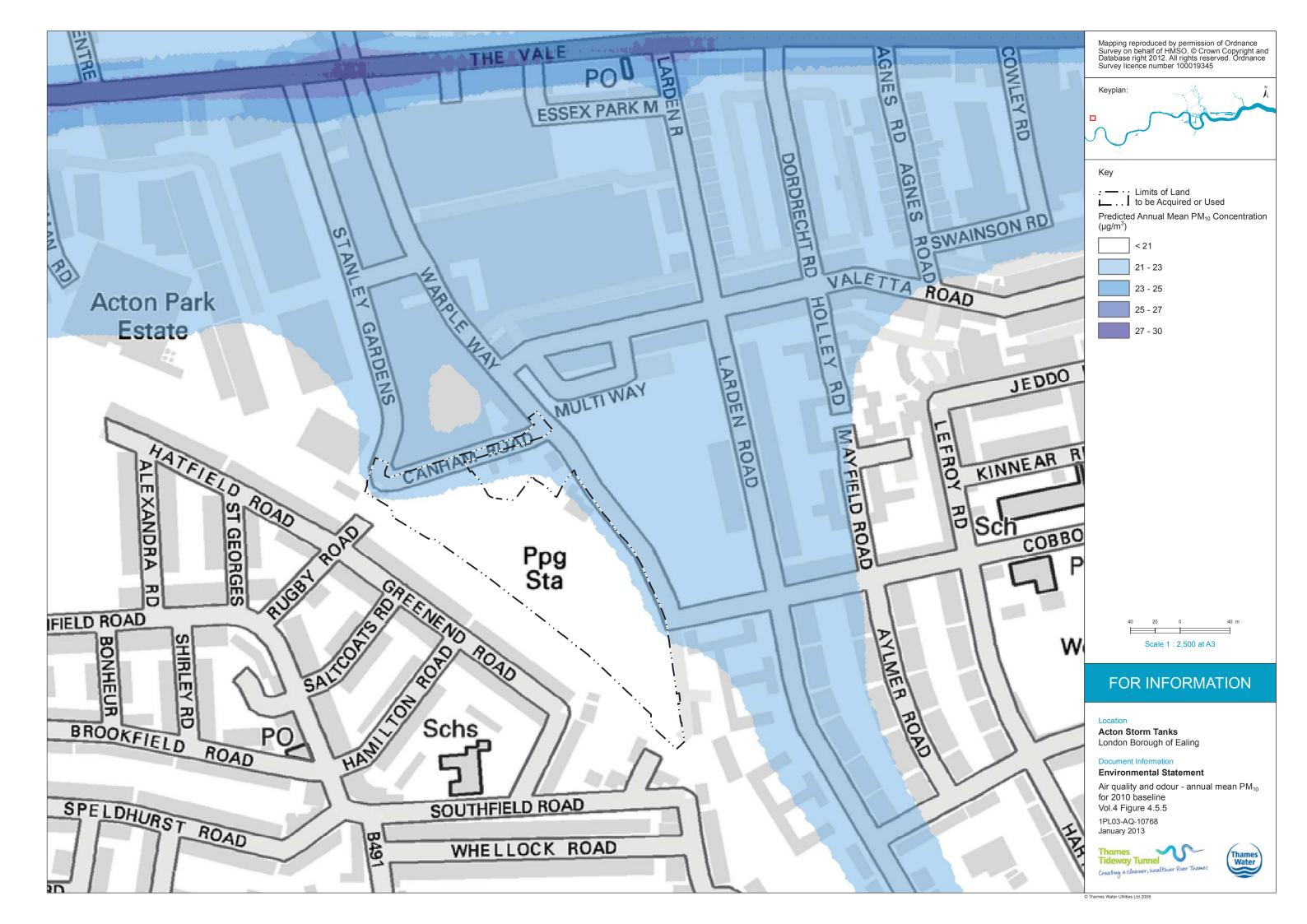


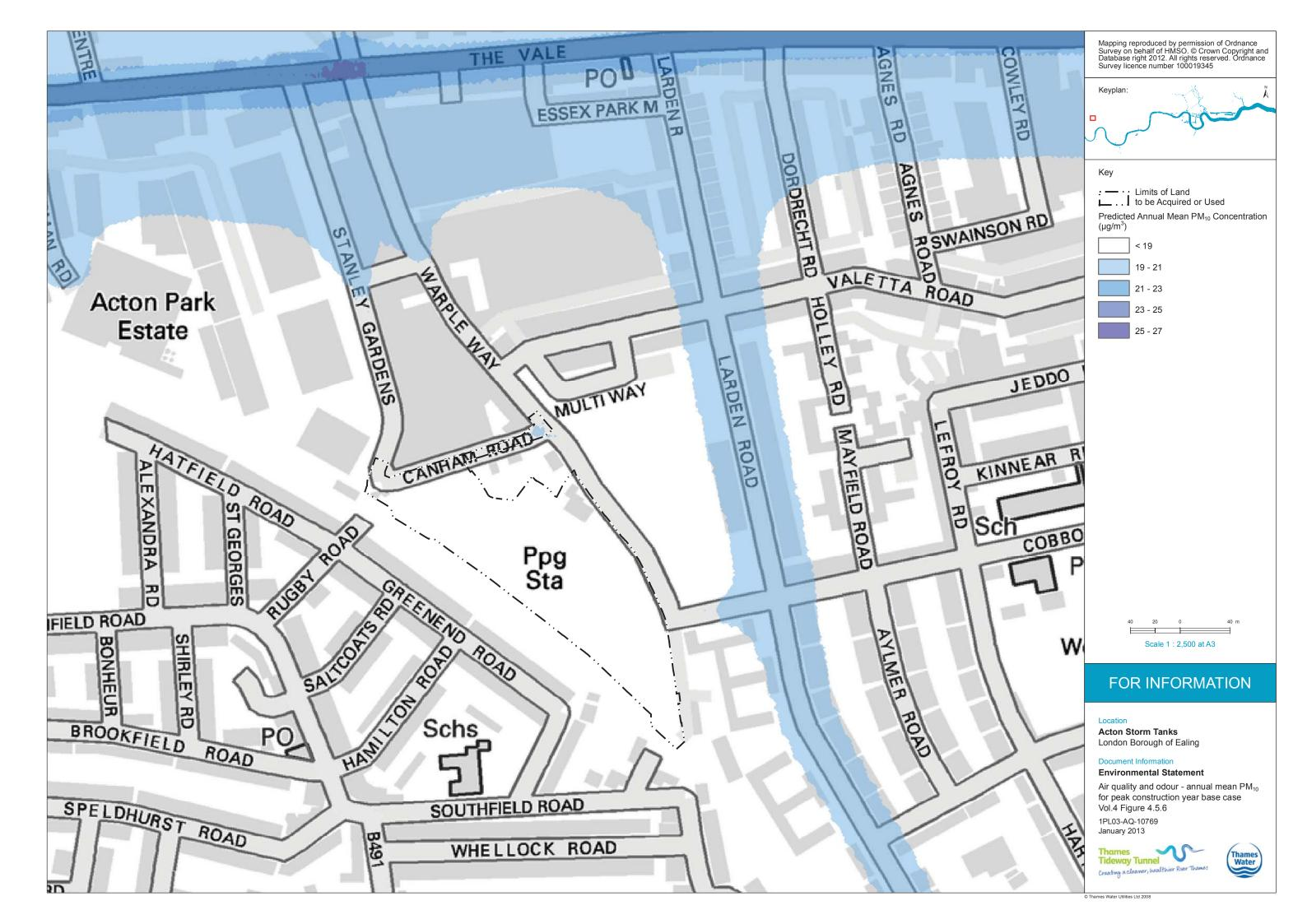


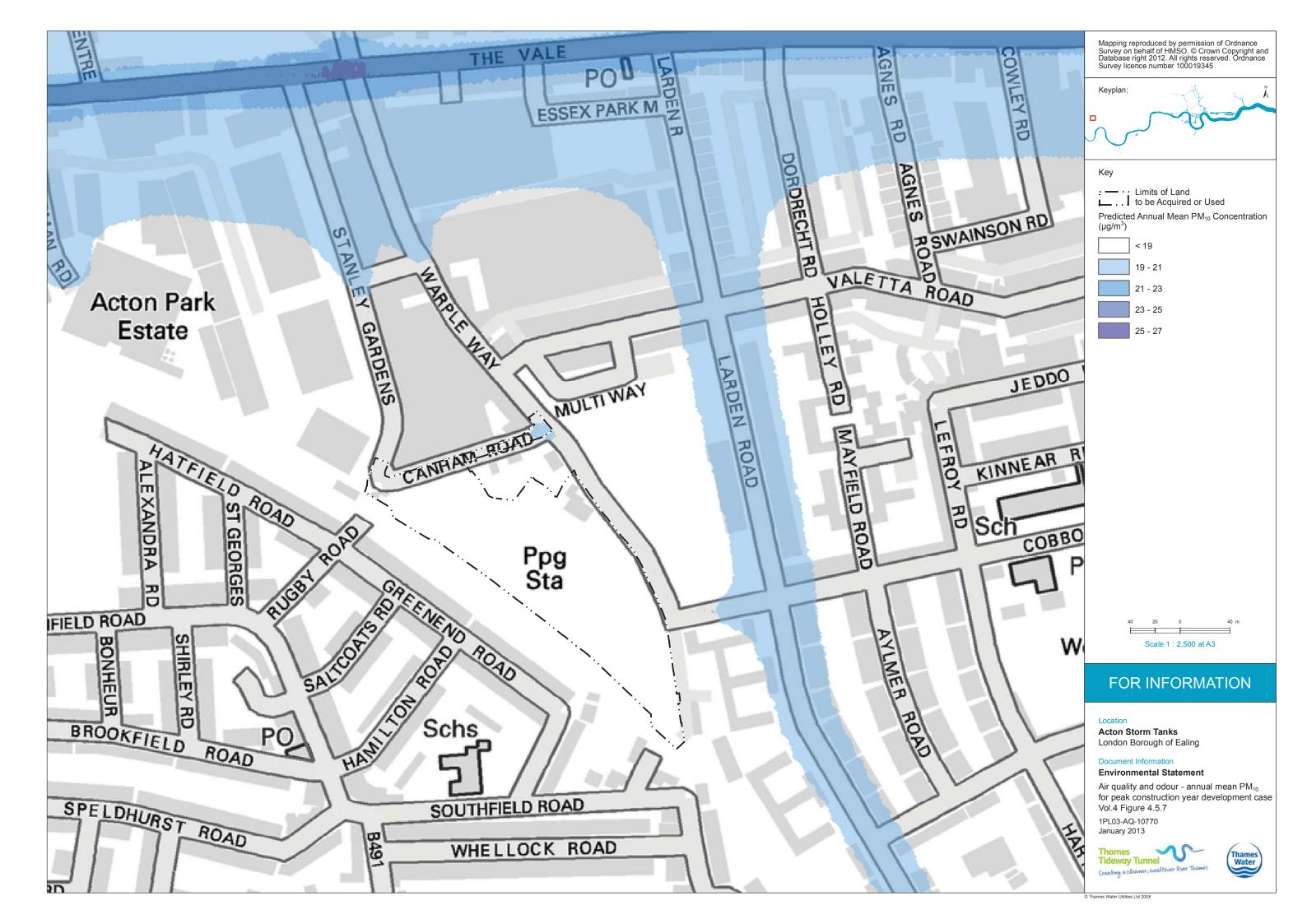


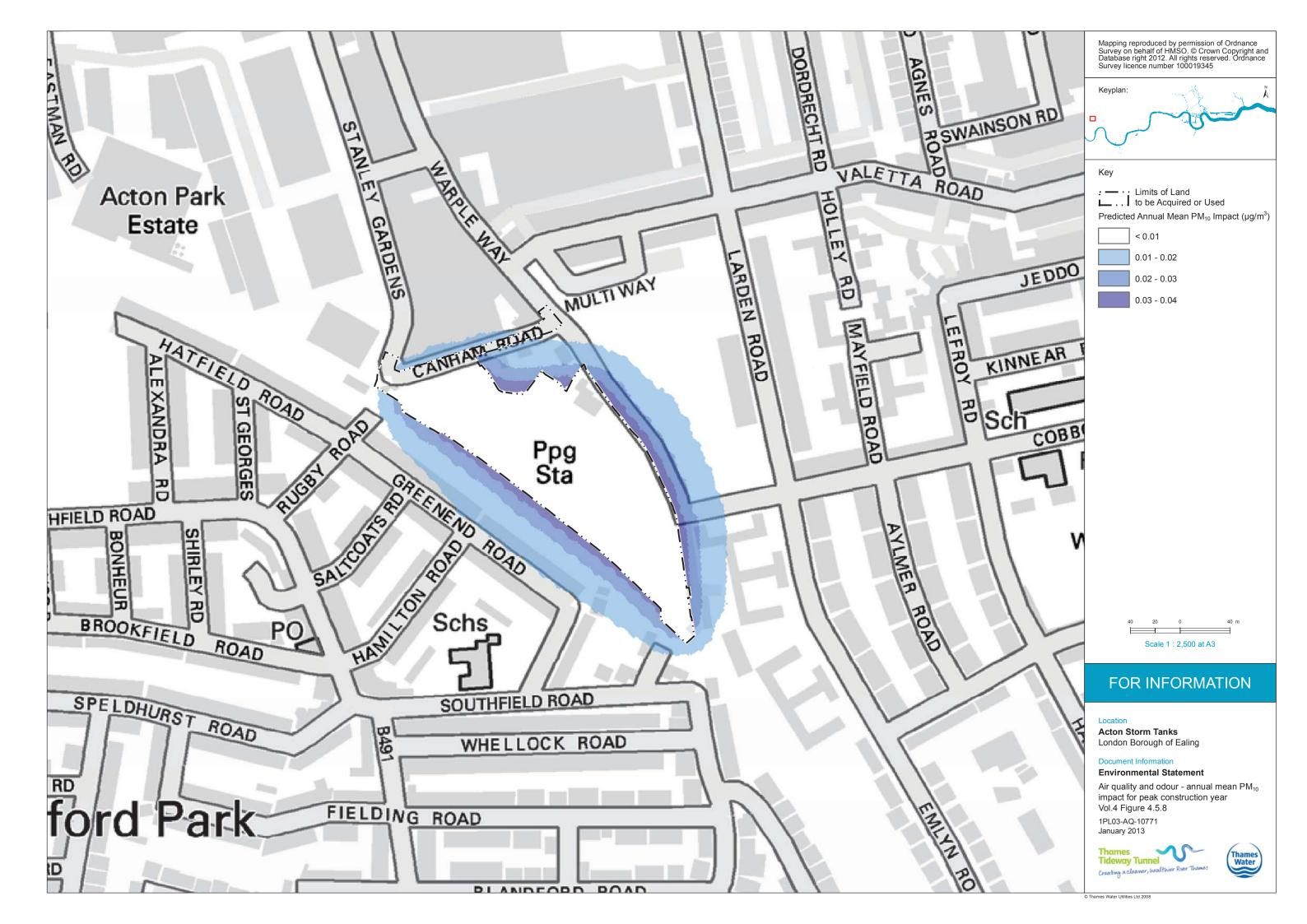


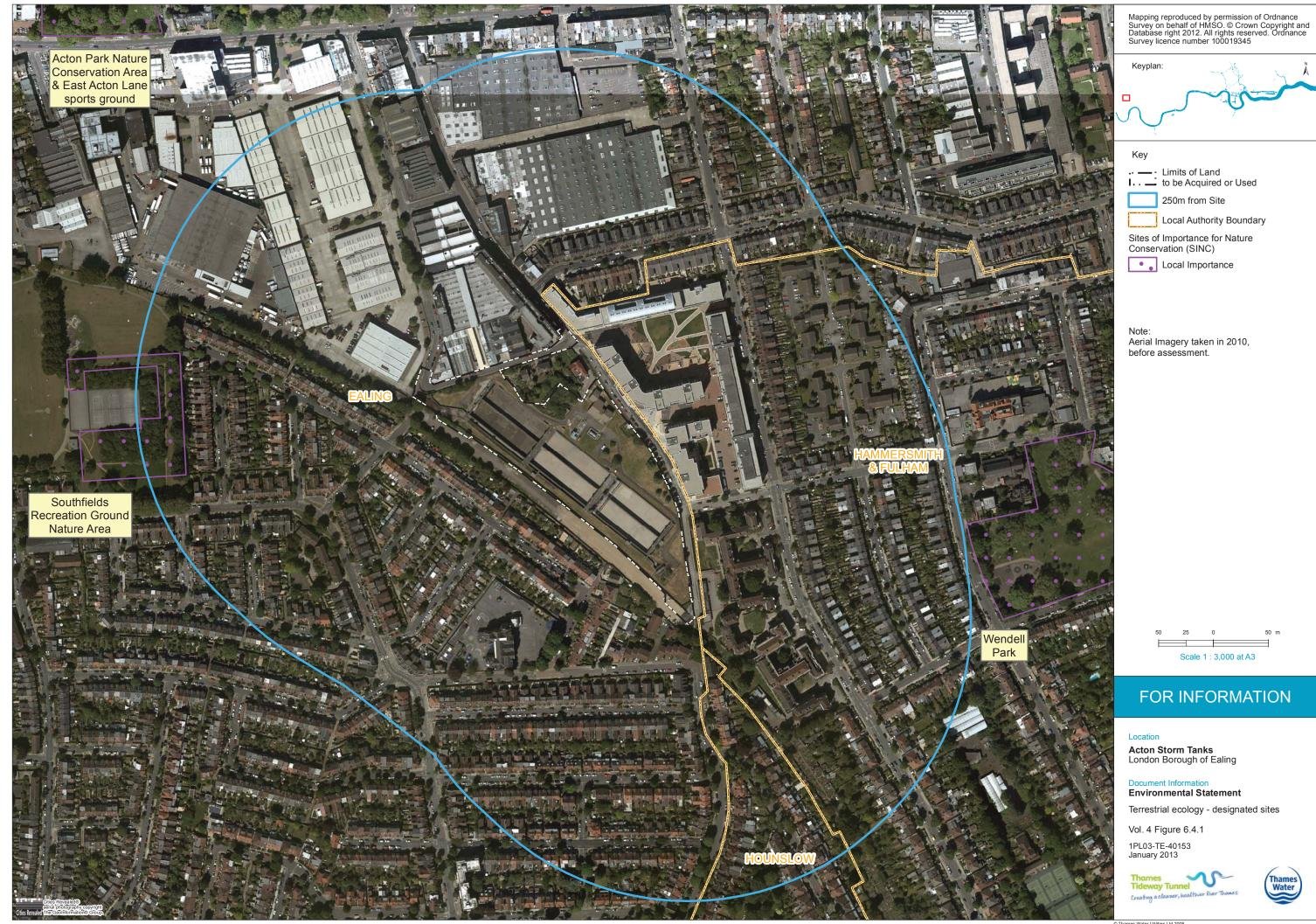


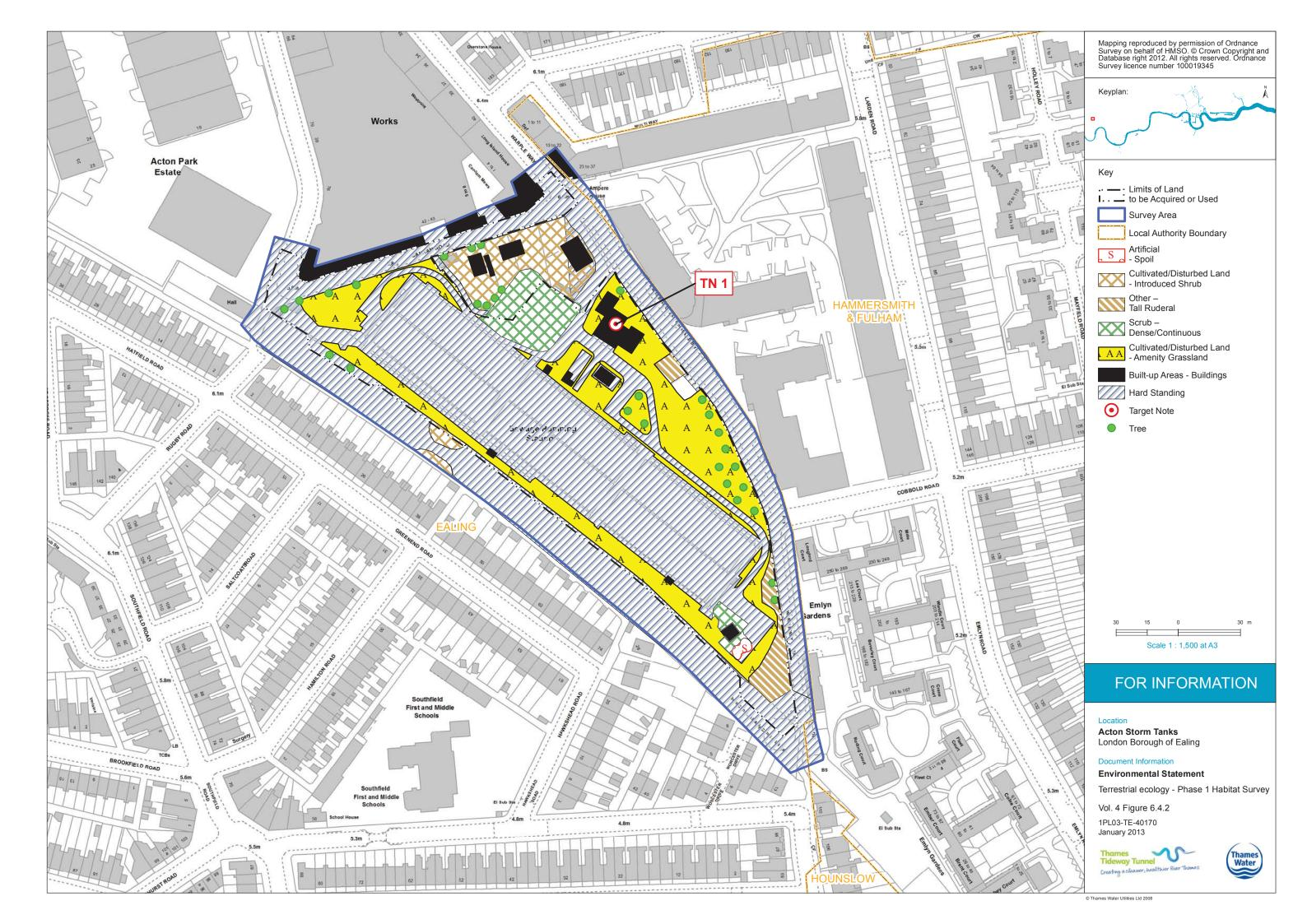


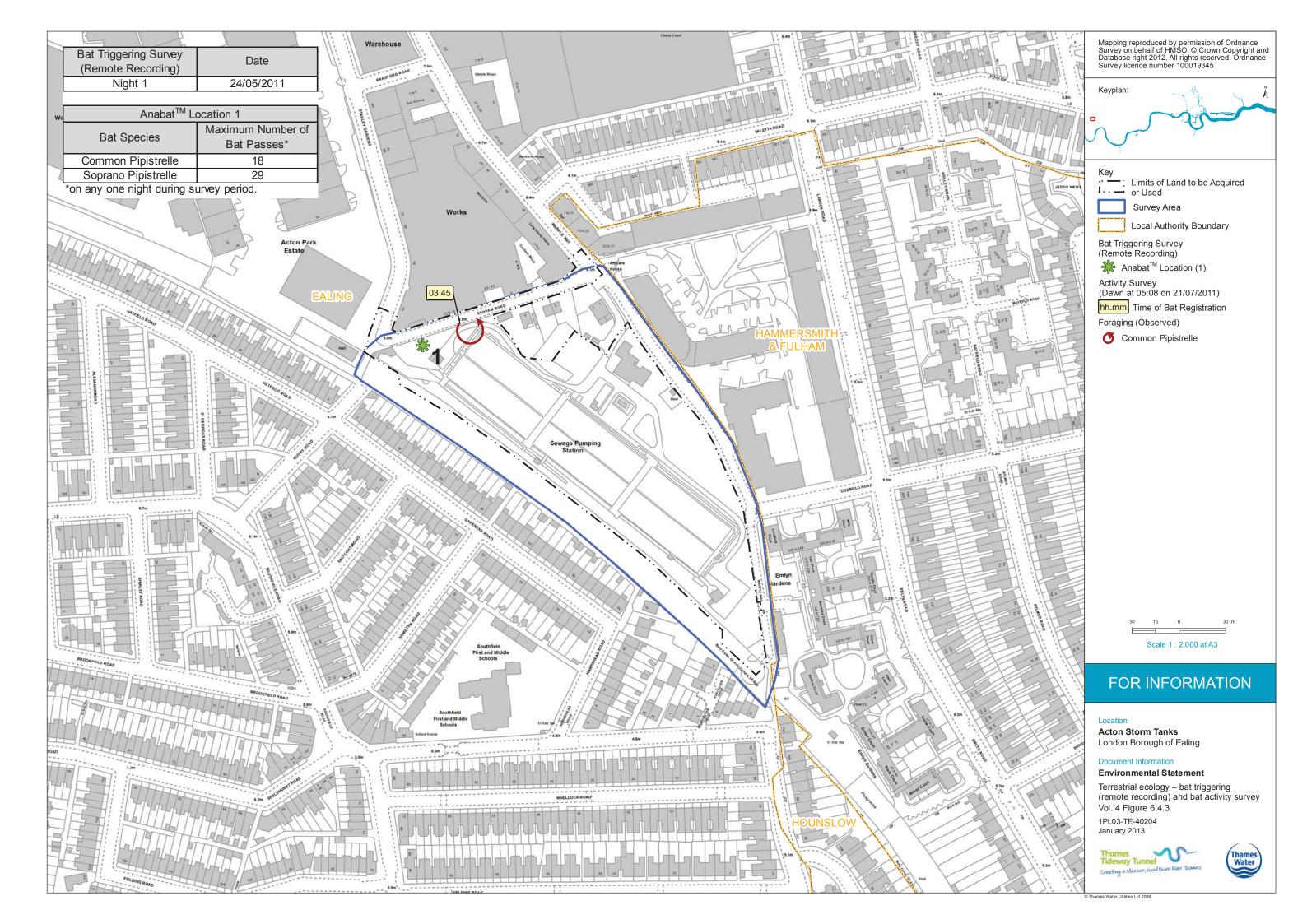


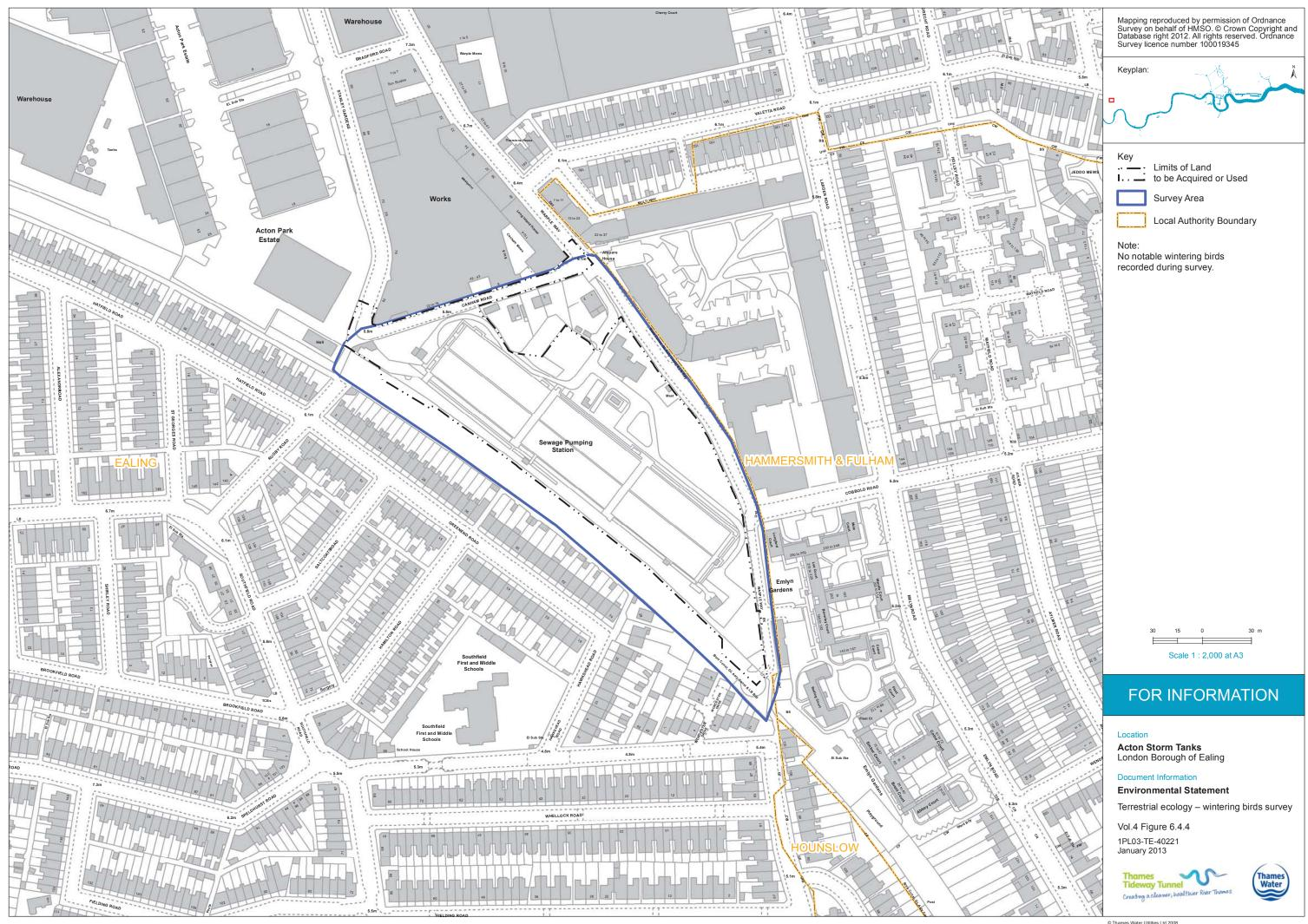


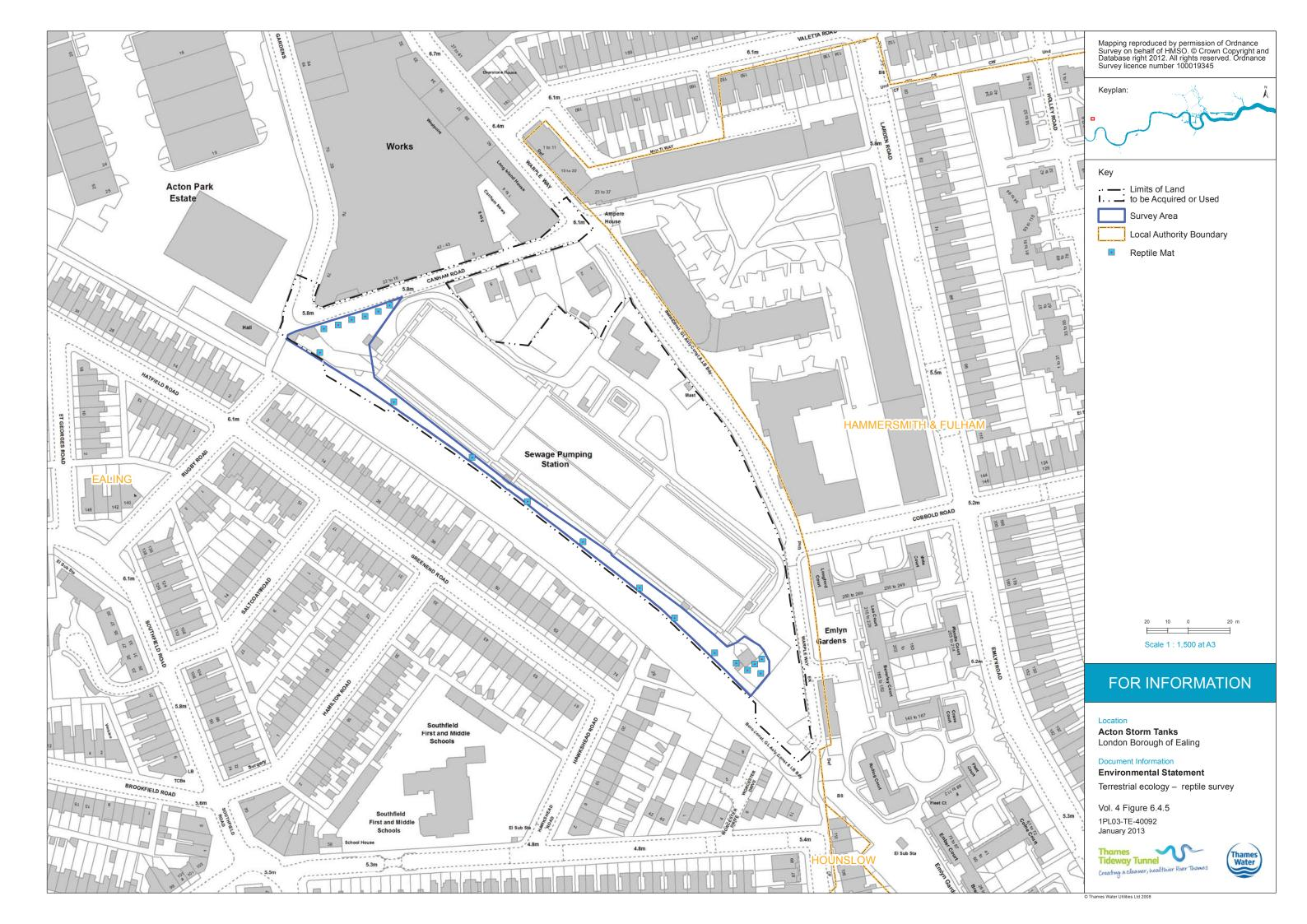


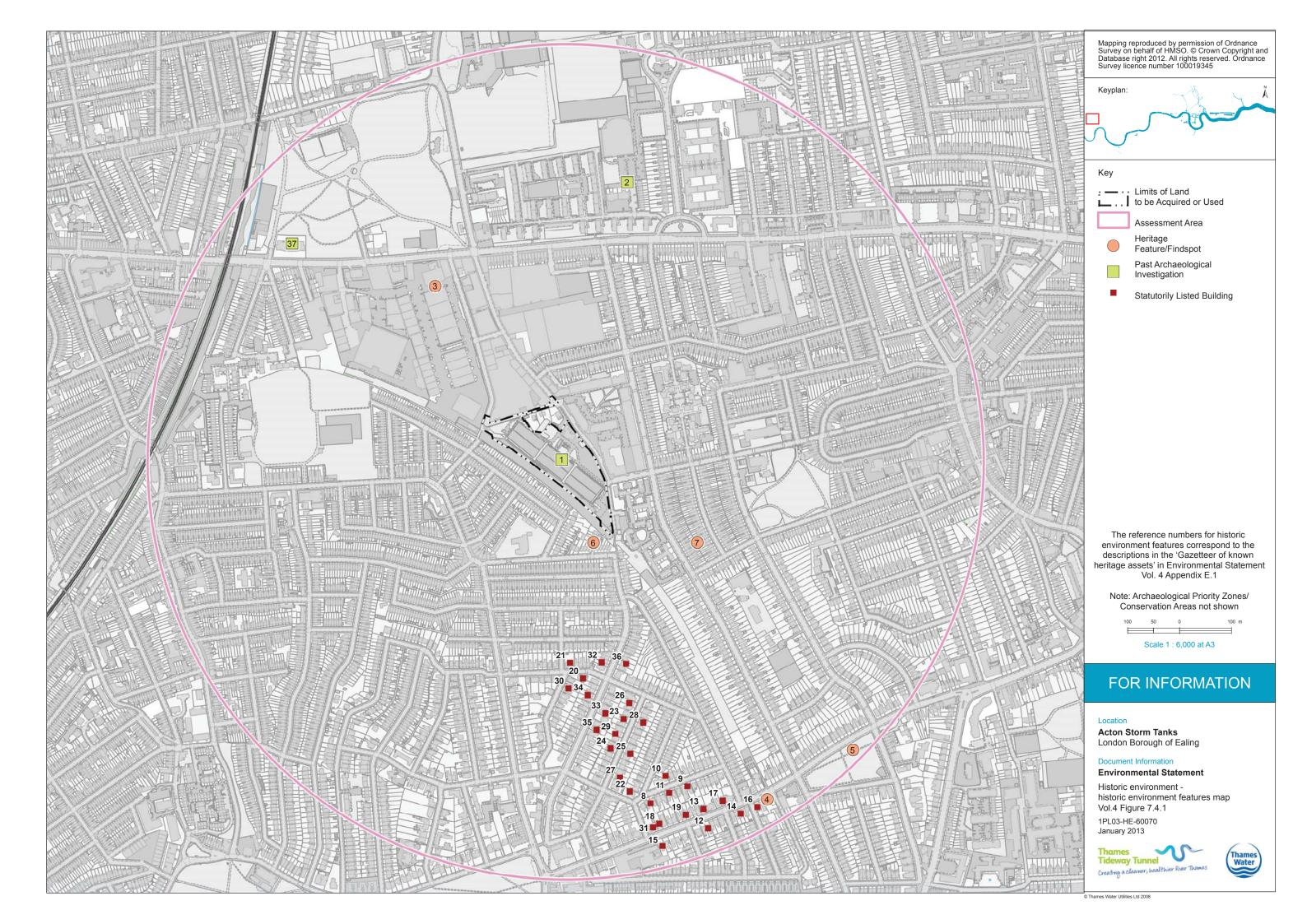


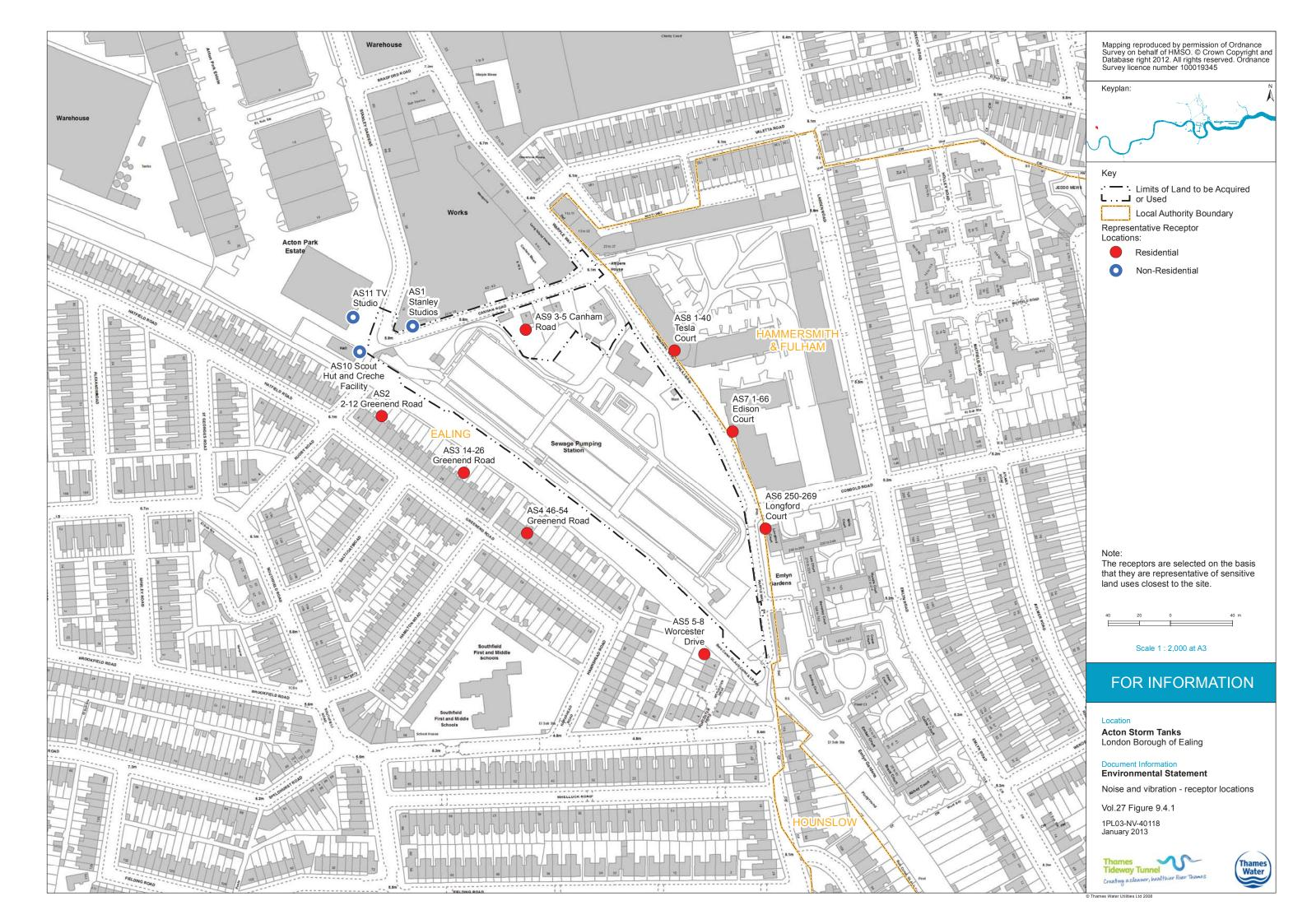


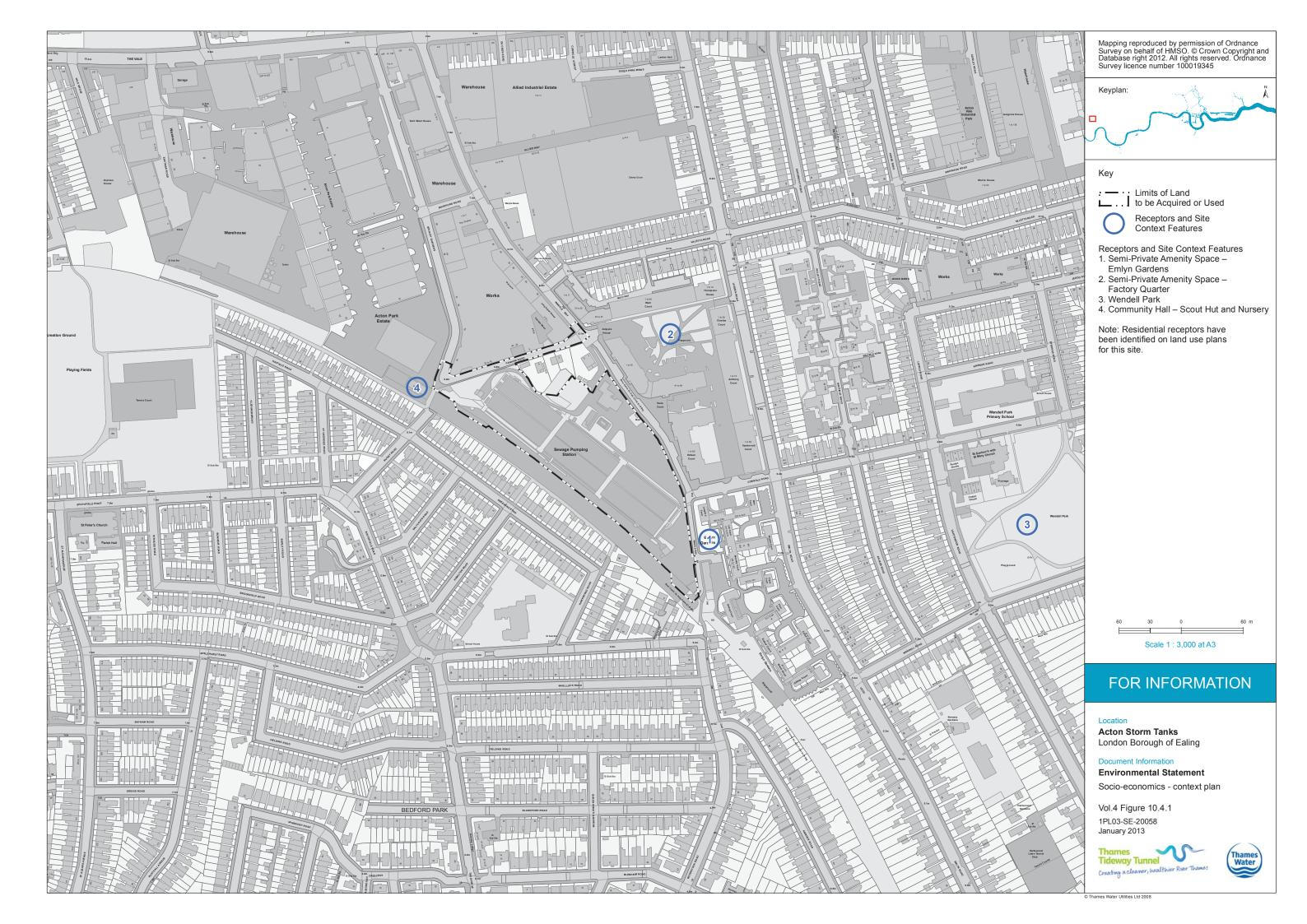


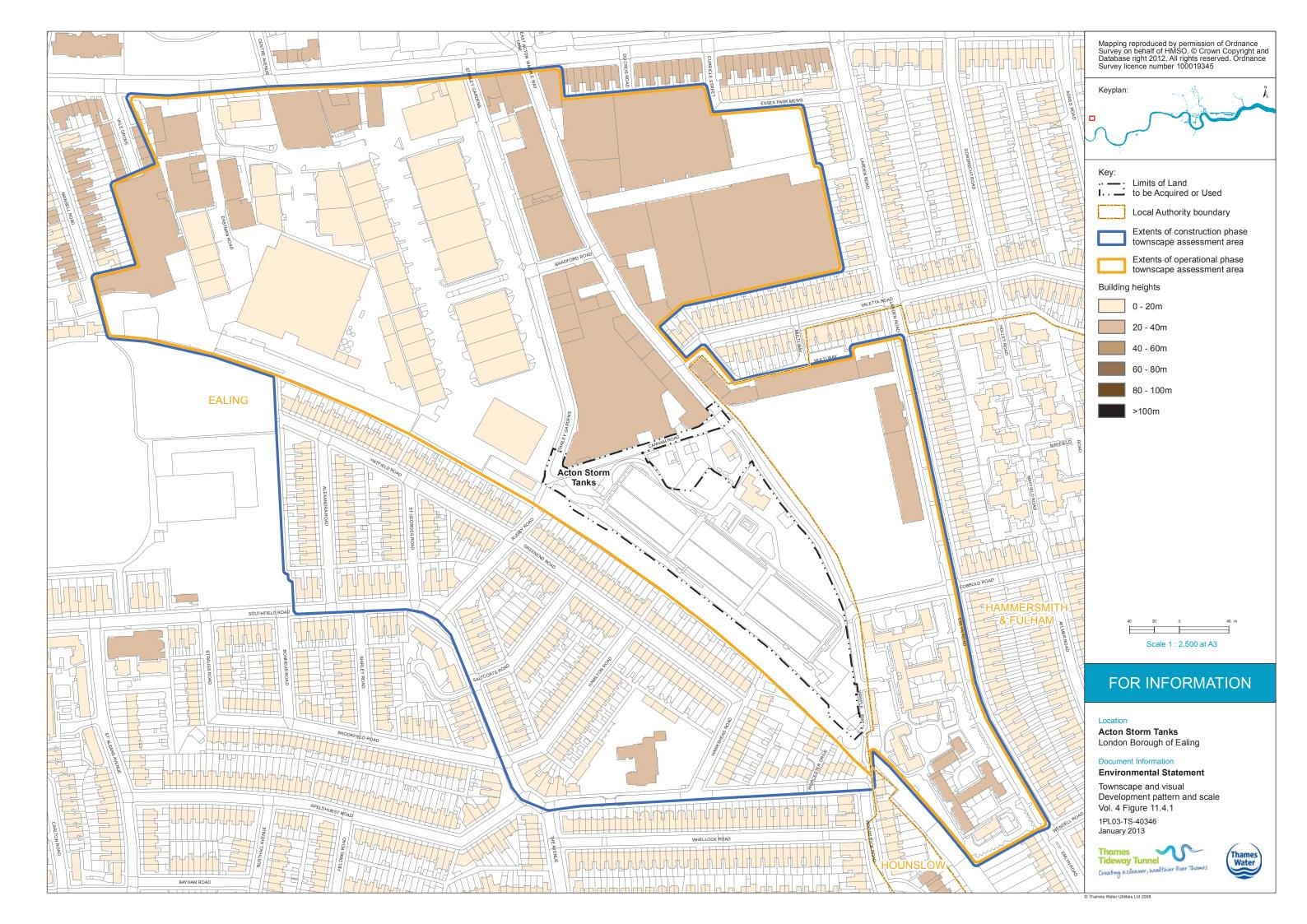


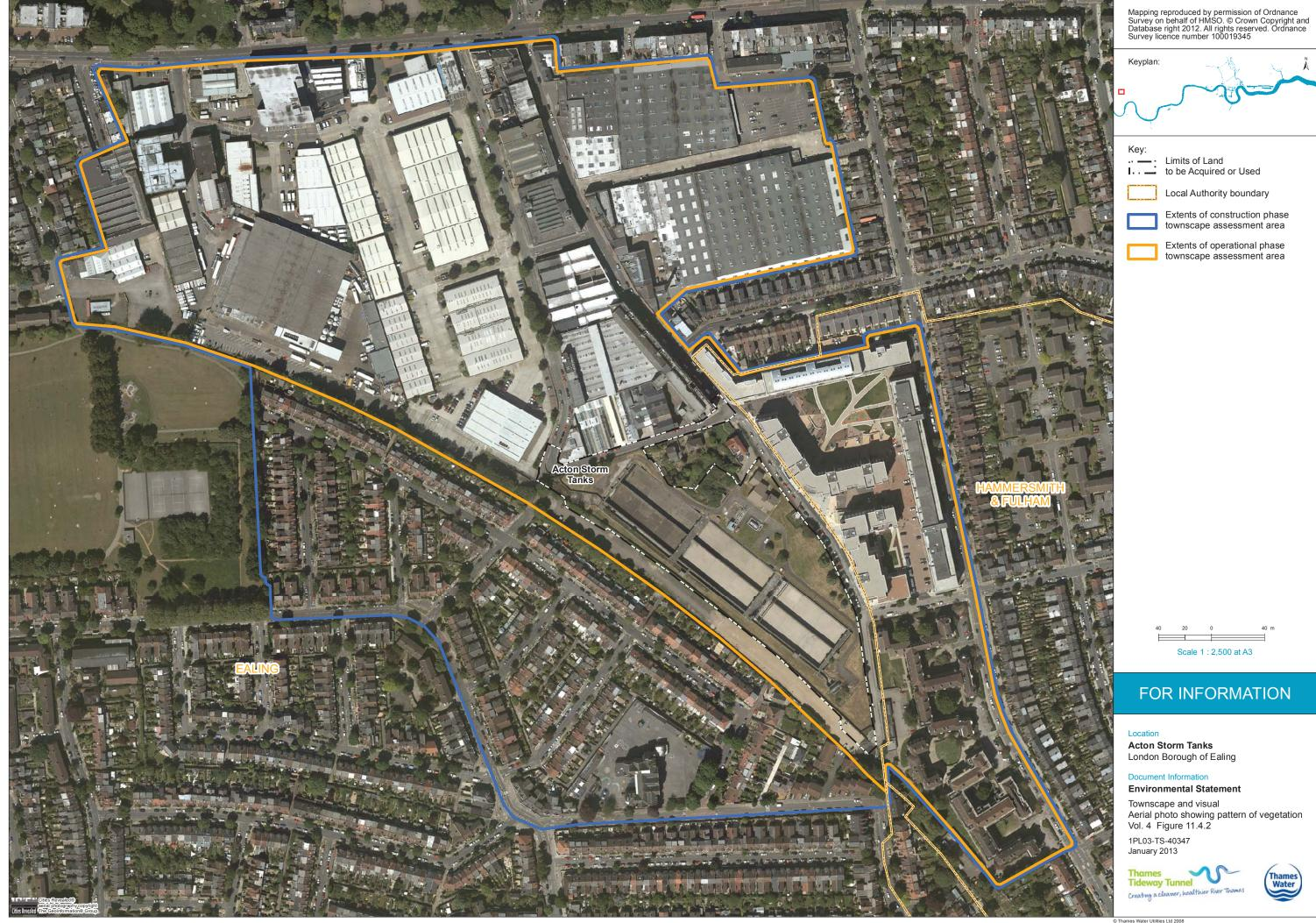


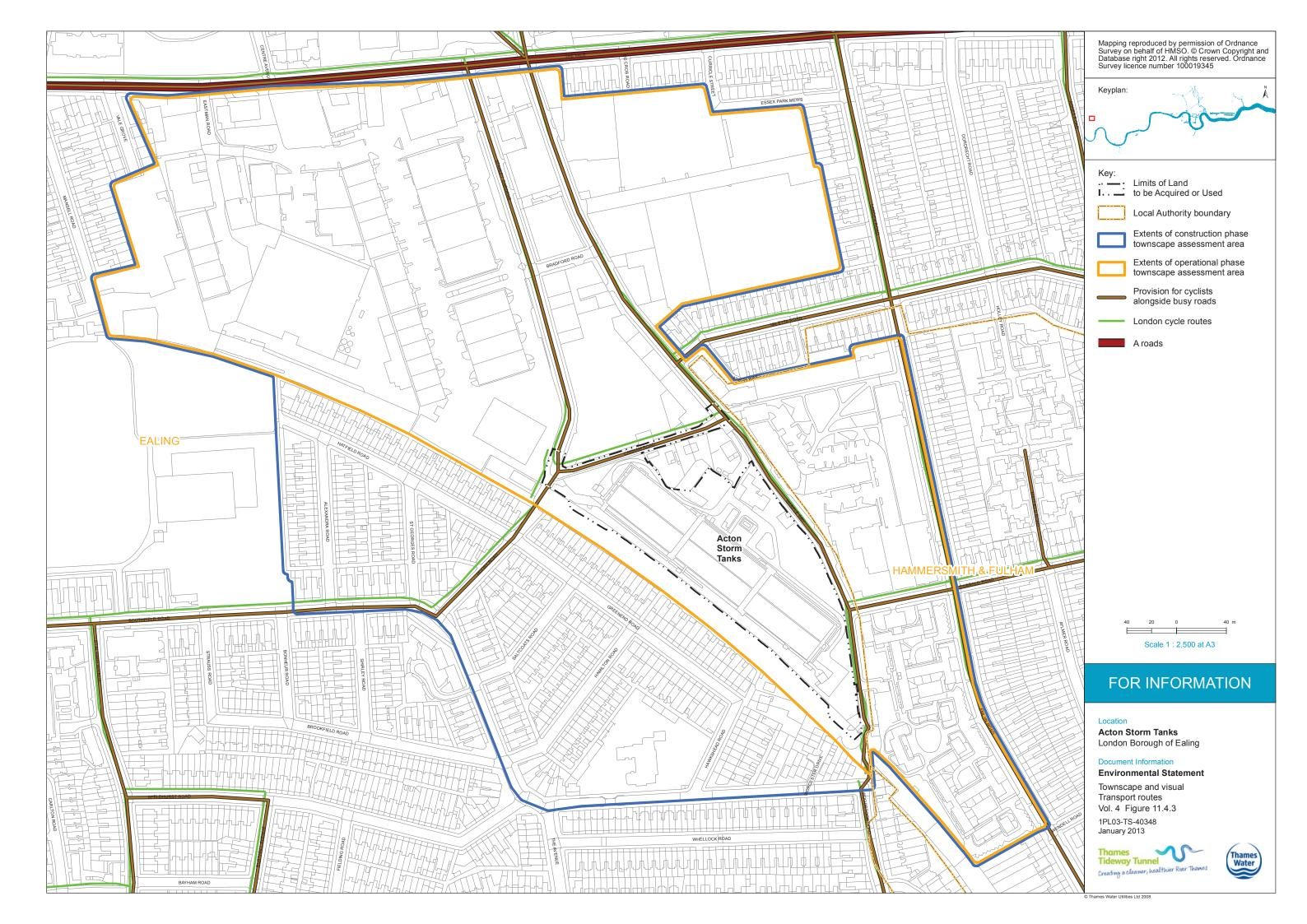


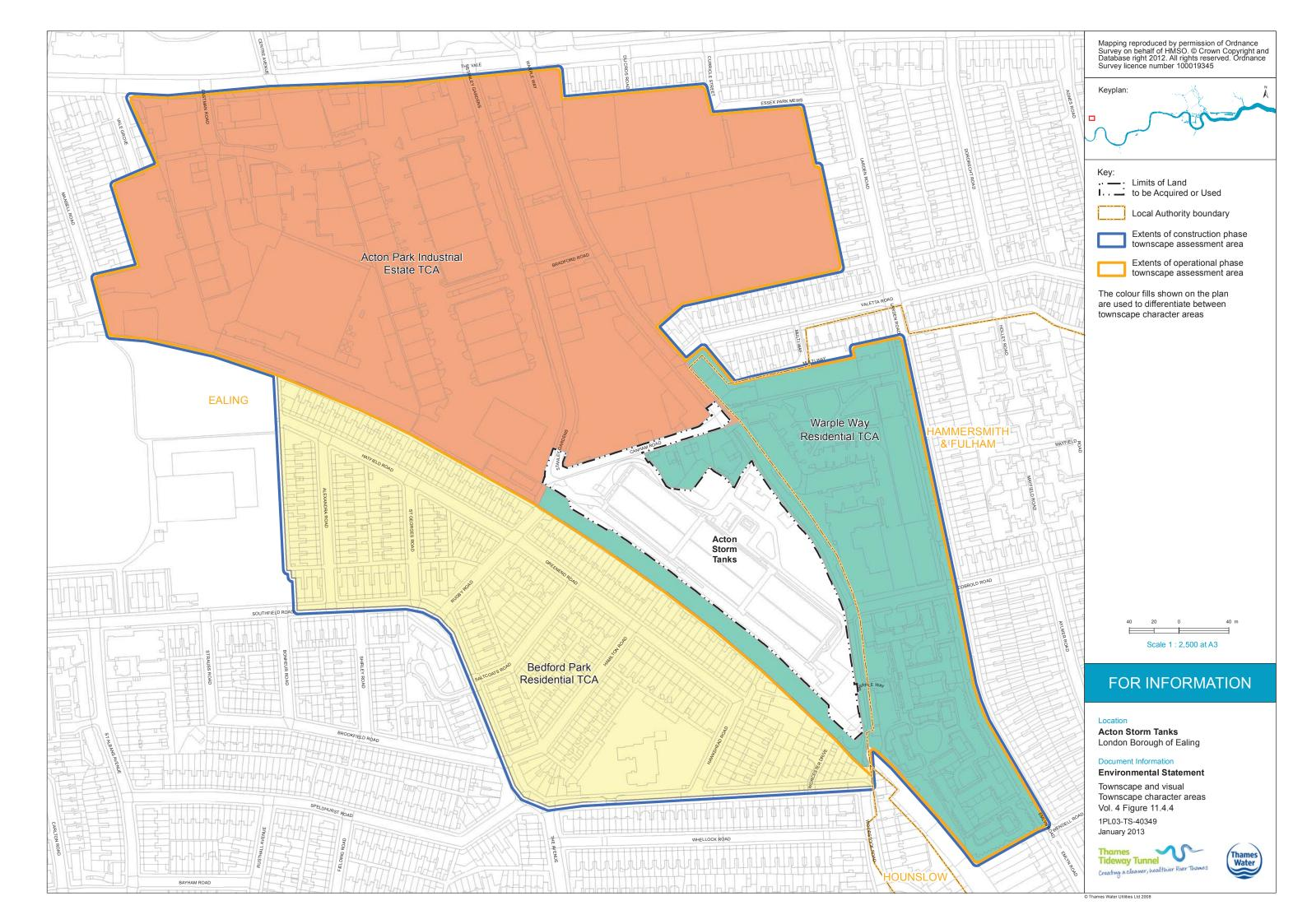
















Expanded image

Operational phase verifiable photomontage

Ventilation column



Expanded image

Ventilation column-



Mapping reproduced by permission of Ordnance Survey on behalf of HMSO. © Crown Copyright and Database right 2012. All rights reserved. Ordance Survey licence number 100019345

Keyplan:



Technical information

Location: Viewpoint 1.1: View west from residences on the junction of Warple Way and Canham Road

Date taken: 5 December 2011 Time taken: 11:17 Focal length: 28.075mm

This verifiable photomontage shows an illustration of the site in Year 1 of operation. The layout of the proposed development may change within the zones shown on the Site works parameter plan [see volume of figures – Section 1], however the assessment of effects would be no worse than that described in the Environmental Statement Vol 4 Acton Storm Tanks – Section 11 Townscape and visual.

FOR INFORMATION

Location

Acton Storm Tanks London Borough of Ealing

Document Information

Environmental Statement

Townscape and visual Viewpoint 1.1 Operational phase verifiable photomontage Vol 4 Figure 11.6.1 1PL03-TS-40351 January 2013







Mapping reproduced by permission of Ordnance Survey on behalf of HMSO. © Crown Copyright and Database right 2012. All rights reserved. Ordance Survey licence number 100019345

Keyplan:

Technical information

Location: Viewpoint 1.3: View northeast from residences along Warple Way adjacent to the site

Date taken: 5 December 2011 Time taken: 11.07 Focal length: 28.074mm

This verifiable photomontage shows an illustration of the site in Year 1 of operation. The layout of the proposed development may change within the zones shown on the Site works parameter plan [see volume of figures – Section 1], however the assessment of effects would be no worse than that described in the Environmental Statement Vol 4 Acton Storm Tanks – Section 11 Townscape and visual.

Operational phase verifiable photomontage

Advance planting along Warple Way

Ventilation column



FOR INFORMATION

Locatio

Acton Storm Tanks London Borough of Ealing

Document Information

Environmental Statement

Townscape and visual Viewpoint 1.3 Operational phase verifiable photomontage Vol 4 Figure 11.6.2 1PL03-TS-40352







Expanded image



Operational phase verifiable photomontage

Ventilation column



Expanded image

Ventilation column-



Mapping reproduced by permission of Ordnance Survey on behalf of HMSO. © Crown Copyright and Database right 2012. All rights reserved. Ordance Survey licence number 100019345

Keypla



Technical information

Location: Viewpoint 1.7: View east from the junction of Rugby Road, Hatfield Road and Greenend Road

Date taken: 5 December 2011
Time taken: 11.27
Focal length: 28.070mm

This verifiable photomontage shows an illustration of the site in Year 1 of operation. The layout of the proposed development may change within the zones shown on the Site works parameter plan [see volume of figures – Section 1], however the assessment of effects would be no worse than that described in the Environmental Statement Vol 4 Acton Storm Tanks – Section 11 Townscape and visual.

FOR INFORMATION

Location

Acton Storm Tanks London Borough of Ealing

Document Information

Environmental Statement

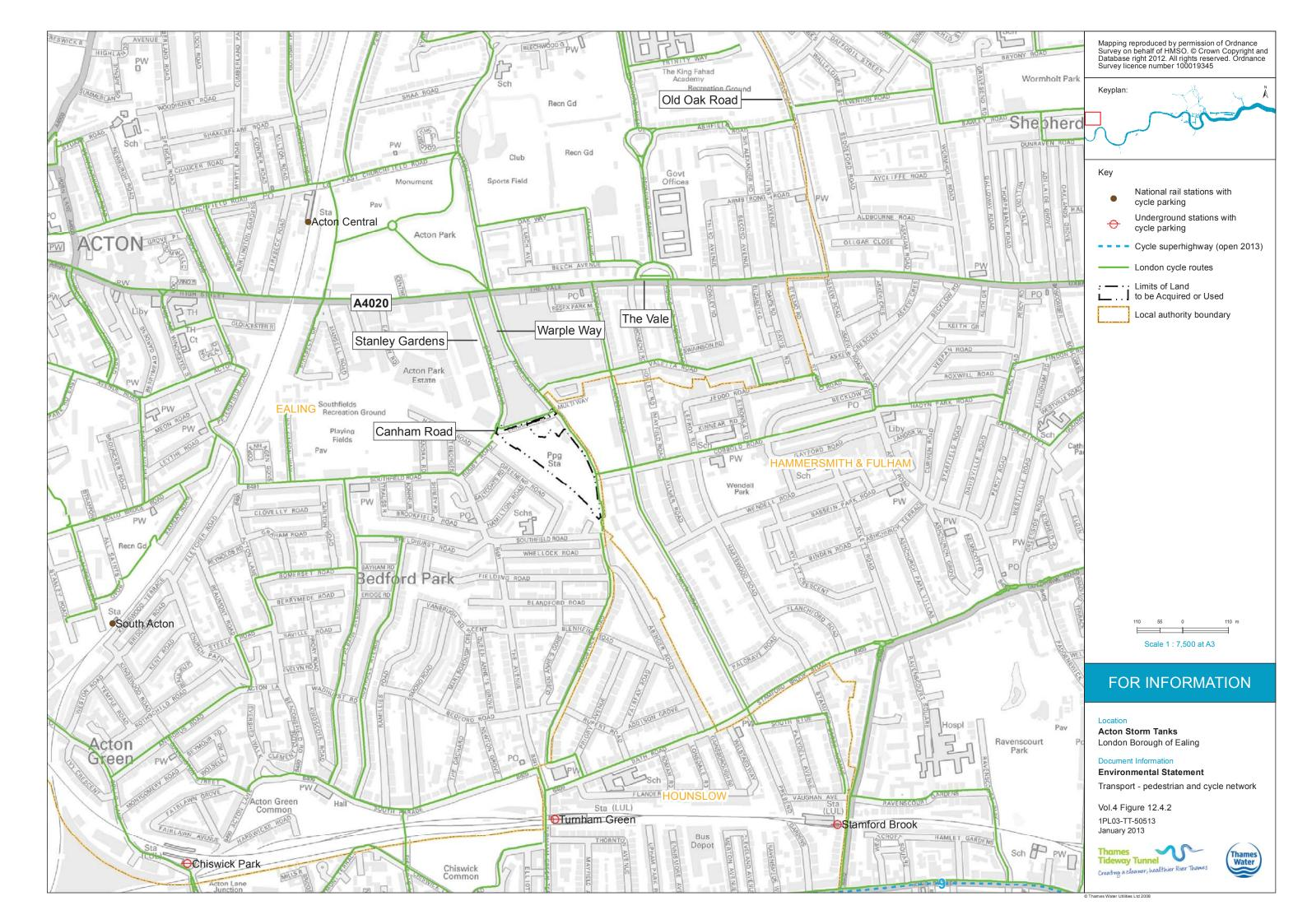
Townscape and visual Viewpoint 1.7 Operational phase verifiable photomontage Vol 4 Figure 11.6.3 1PL03-TS-40353 January 2013

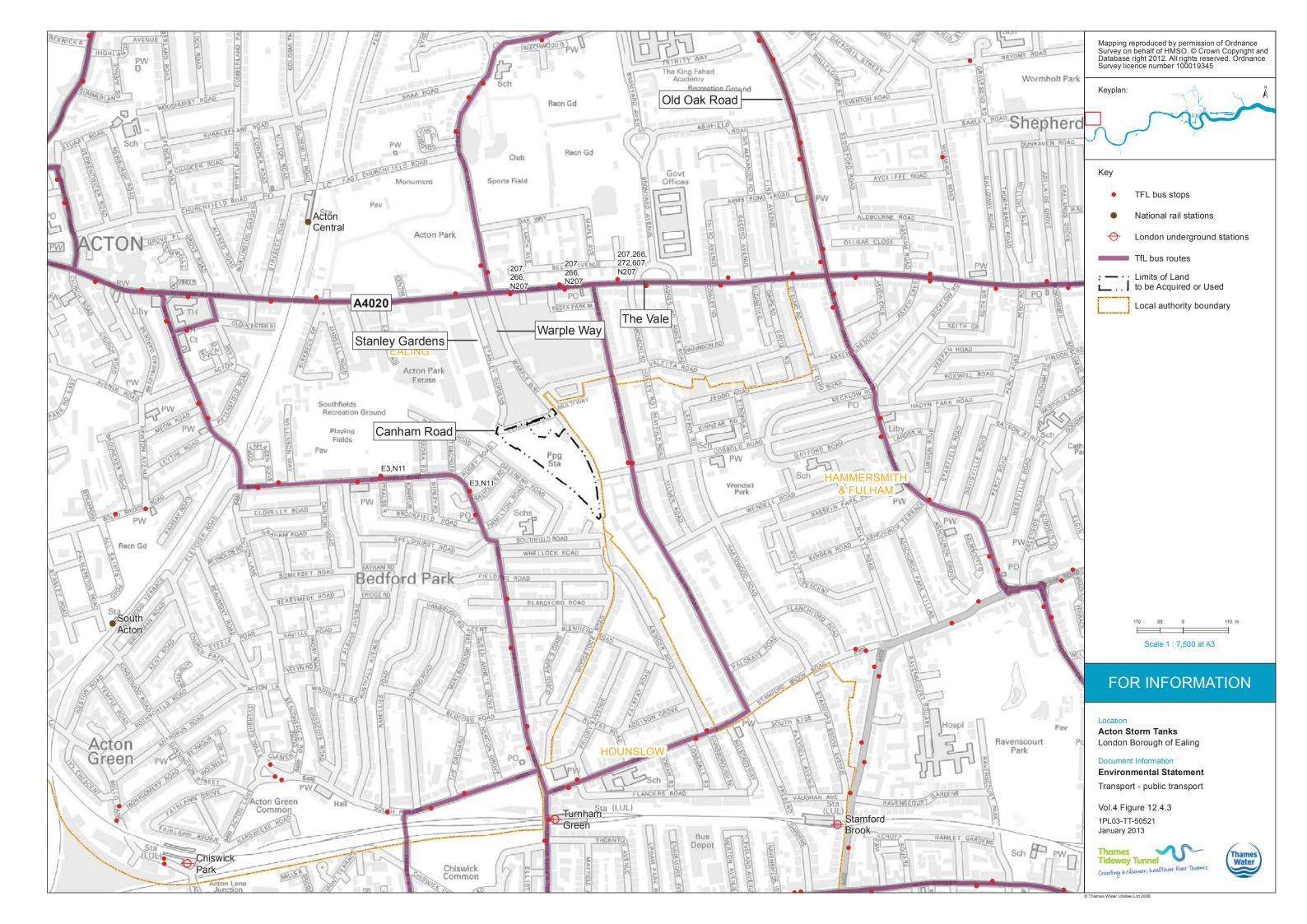




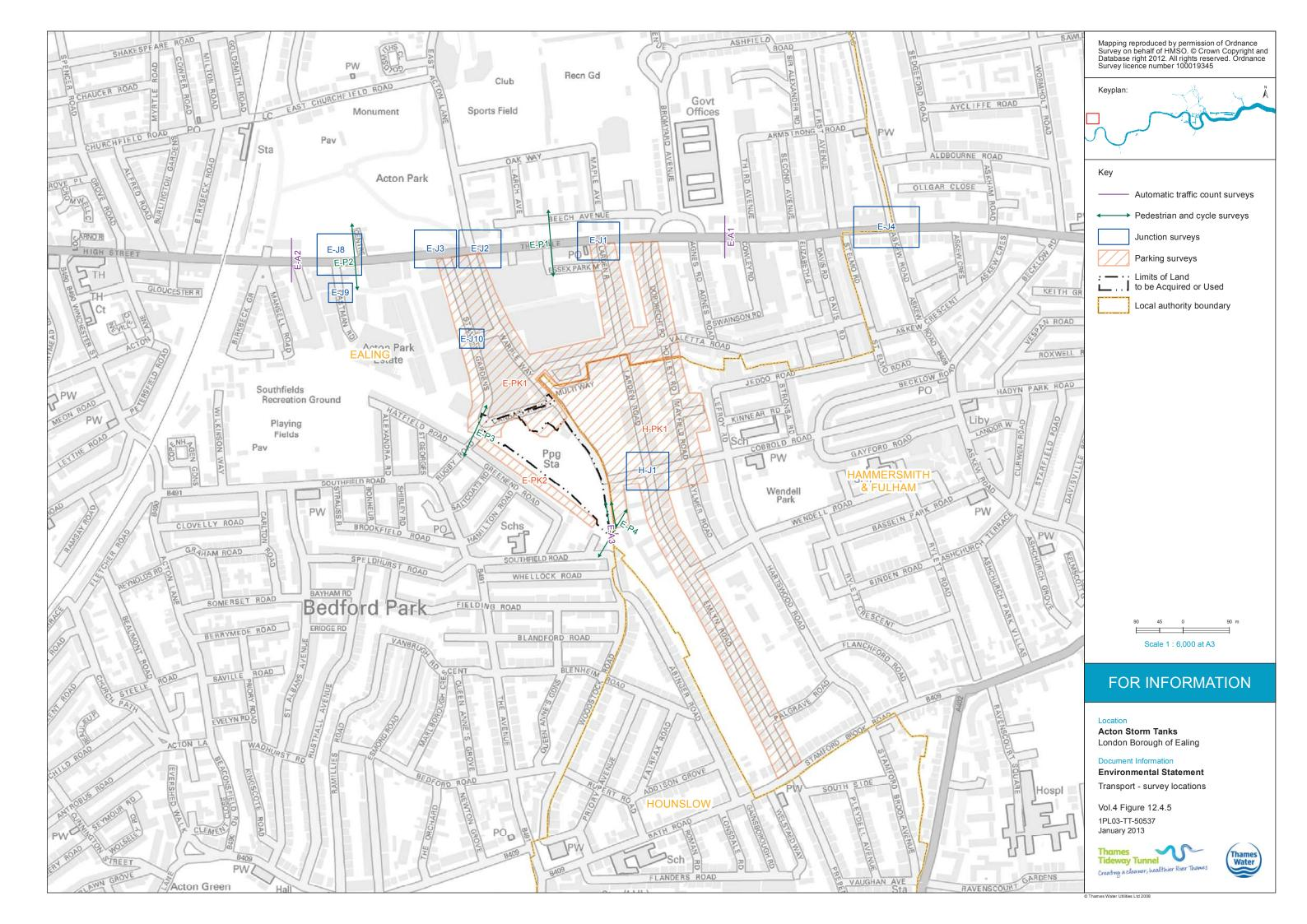


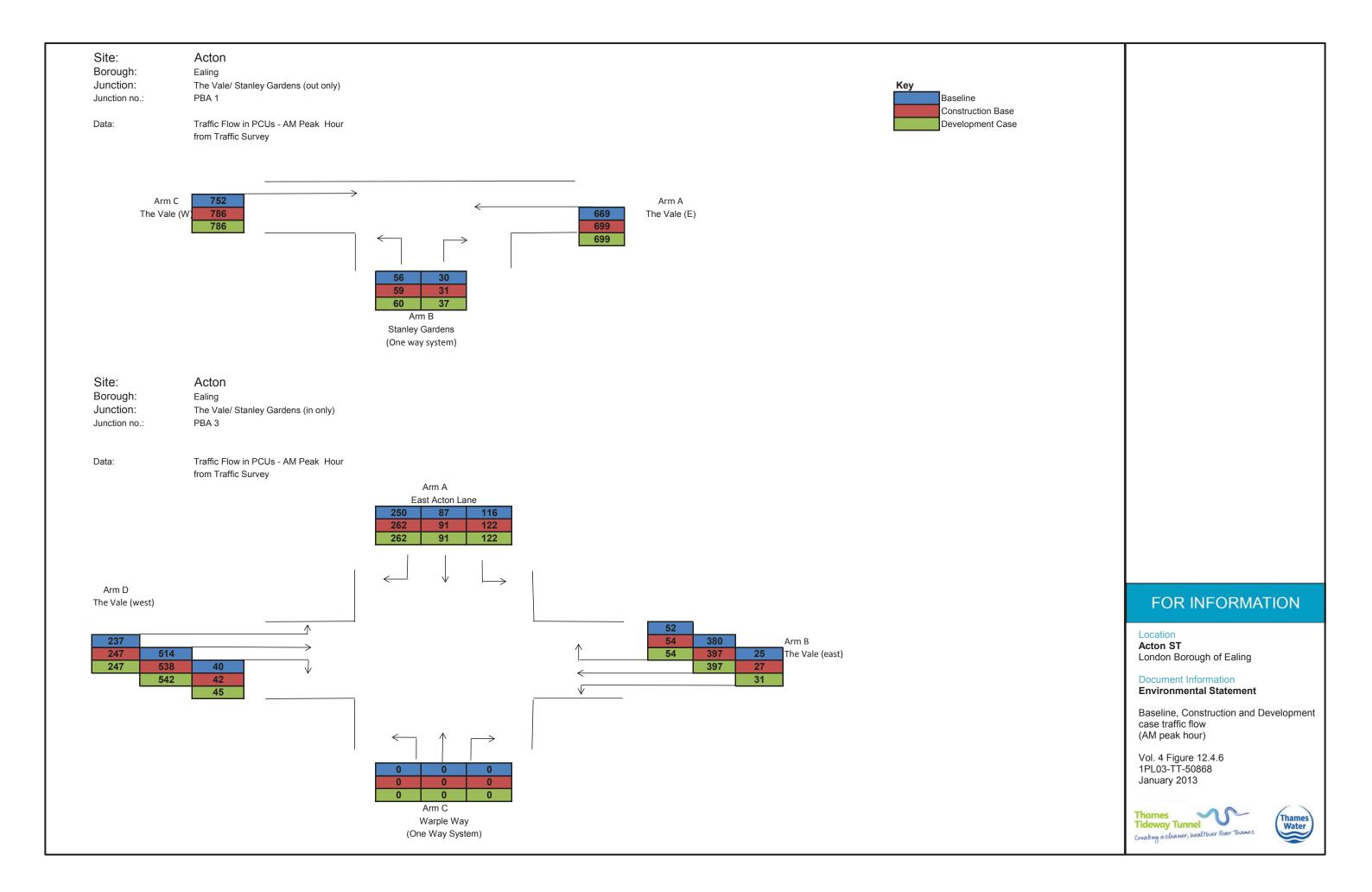


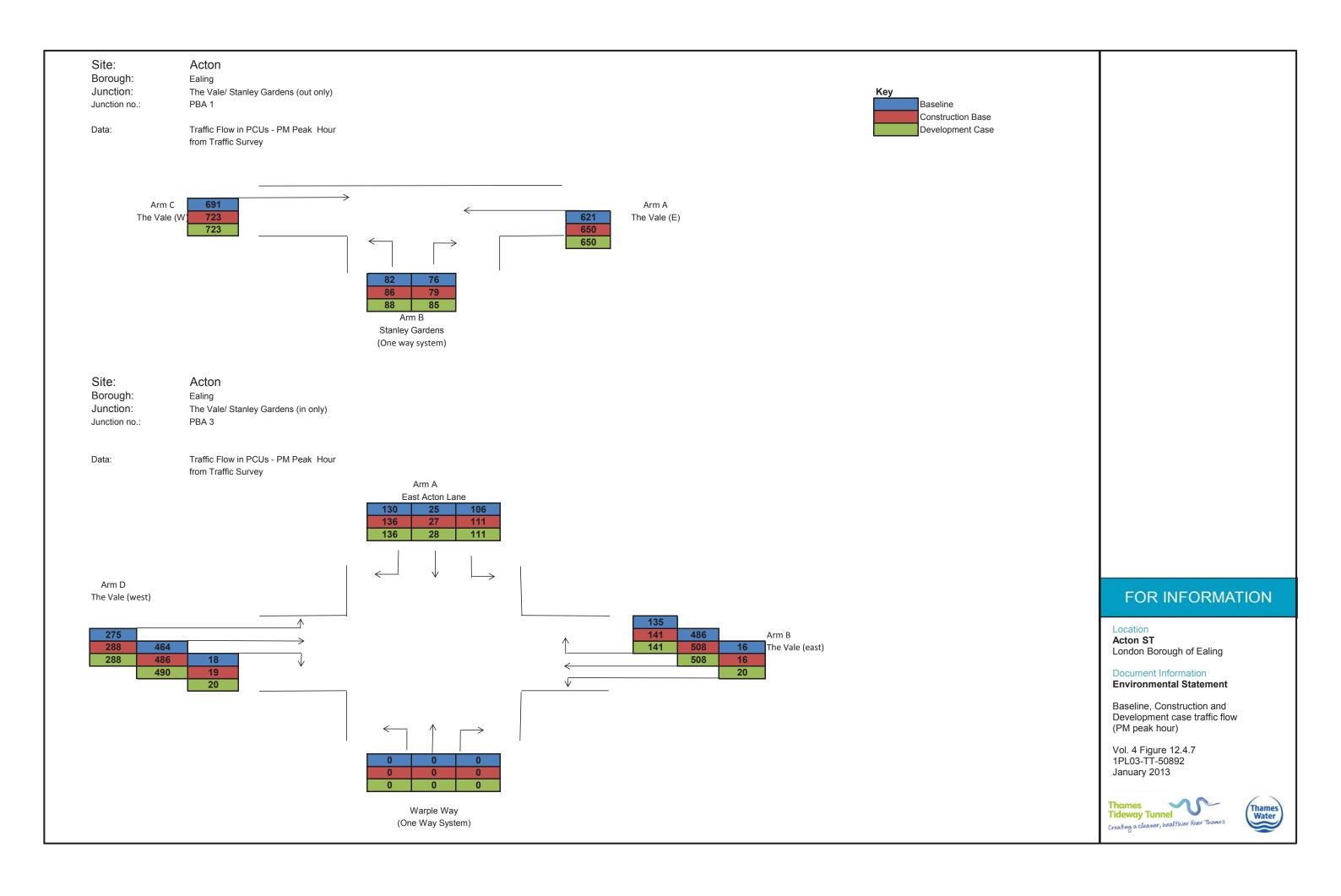


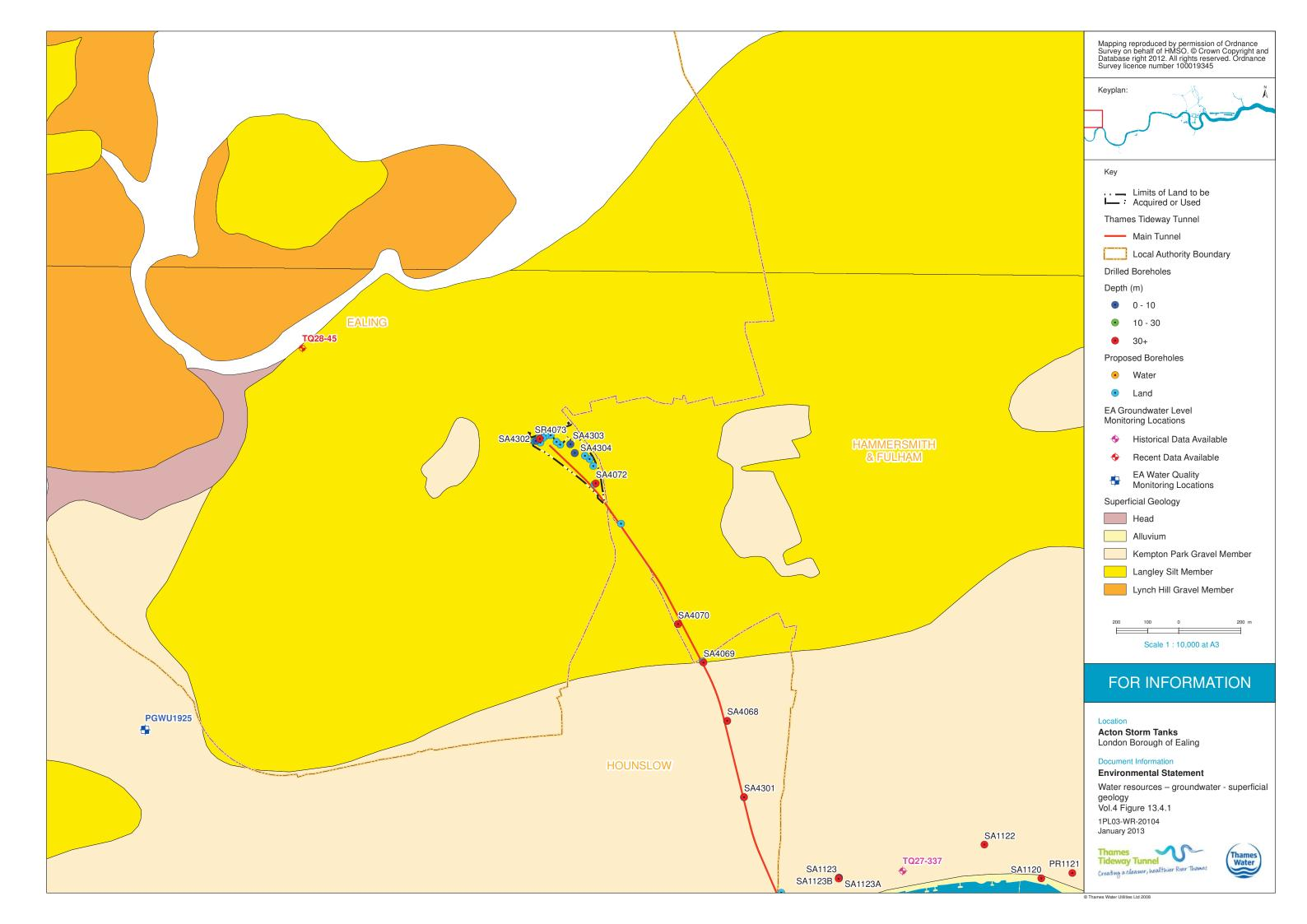


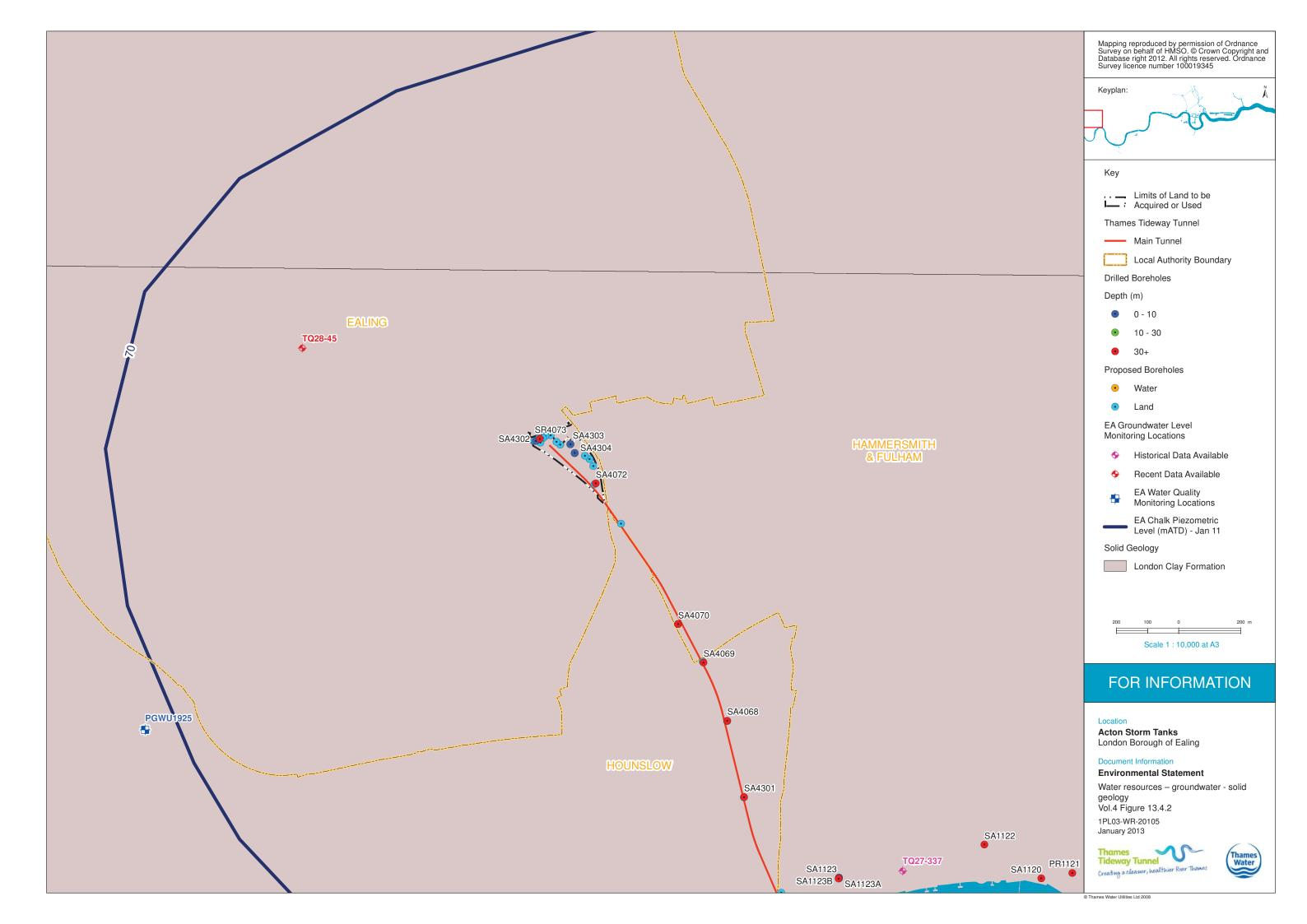


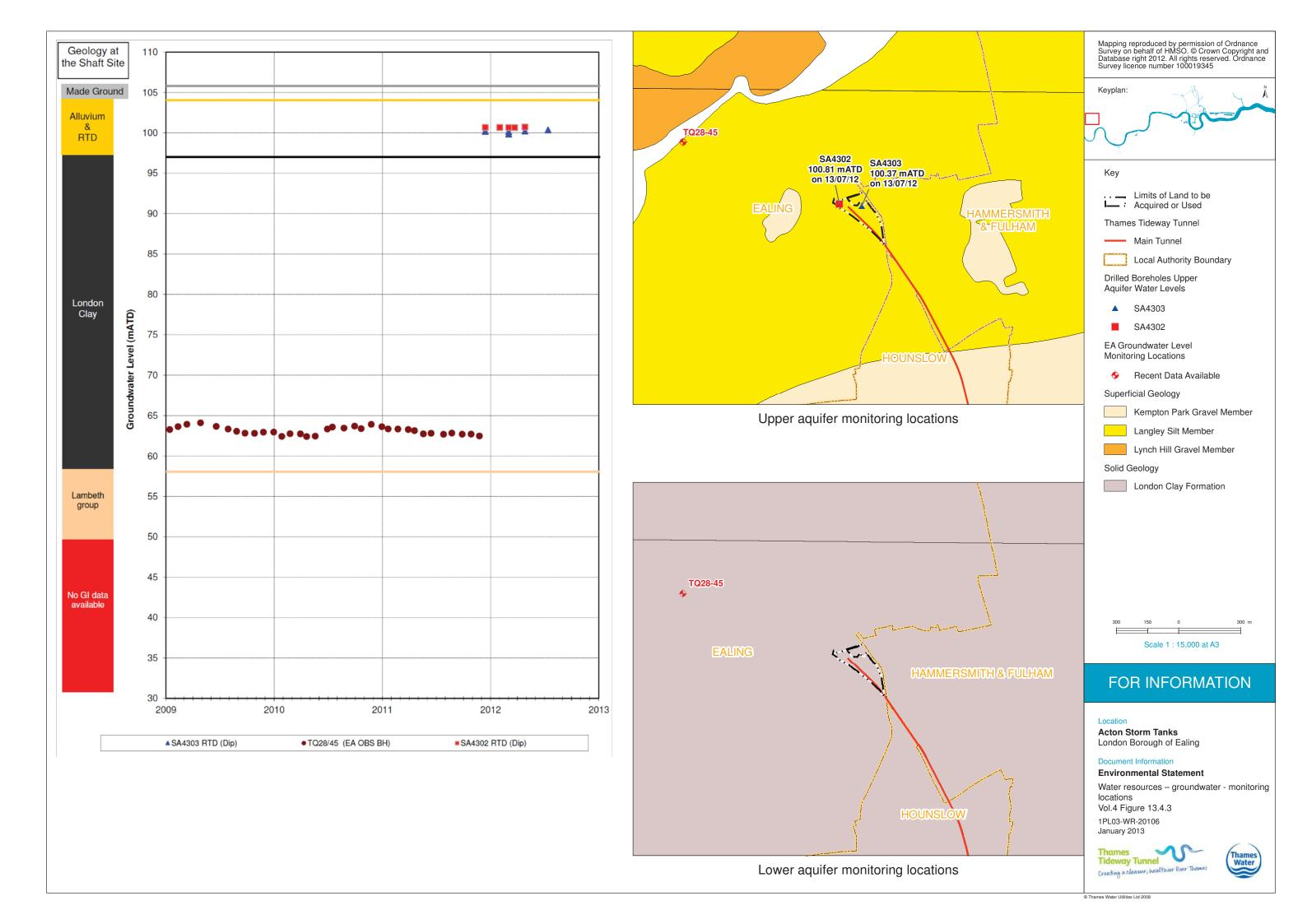


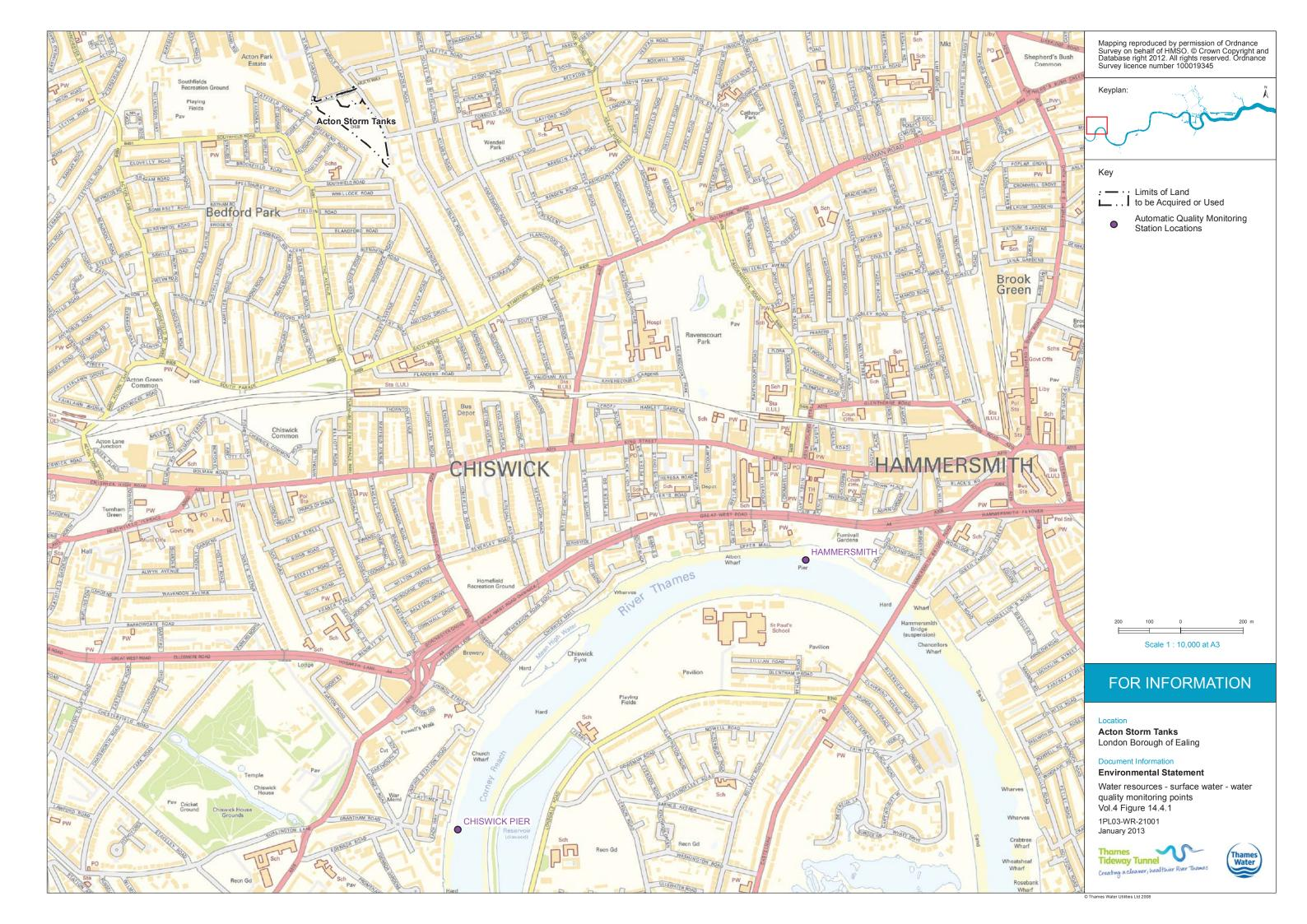




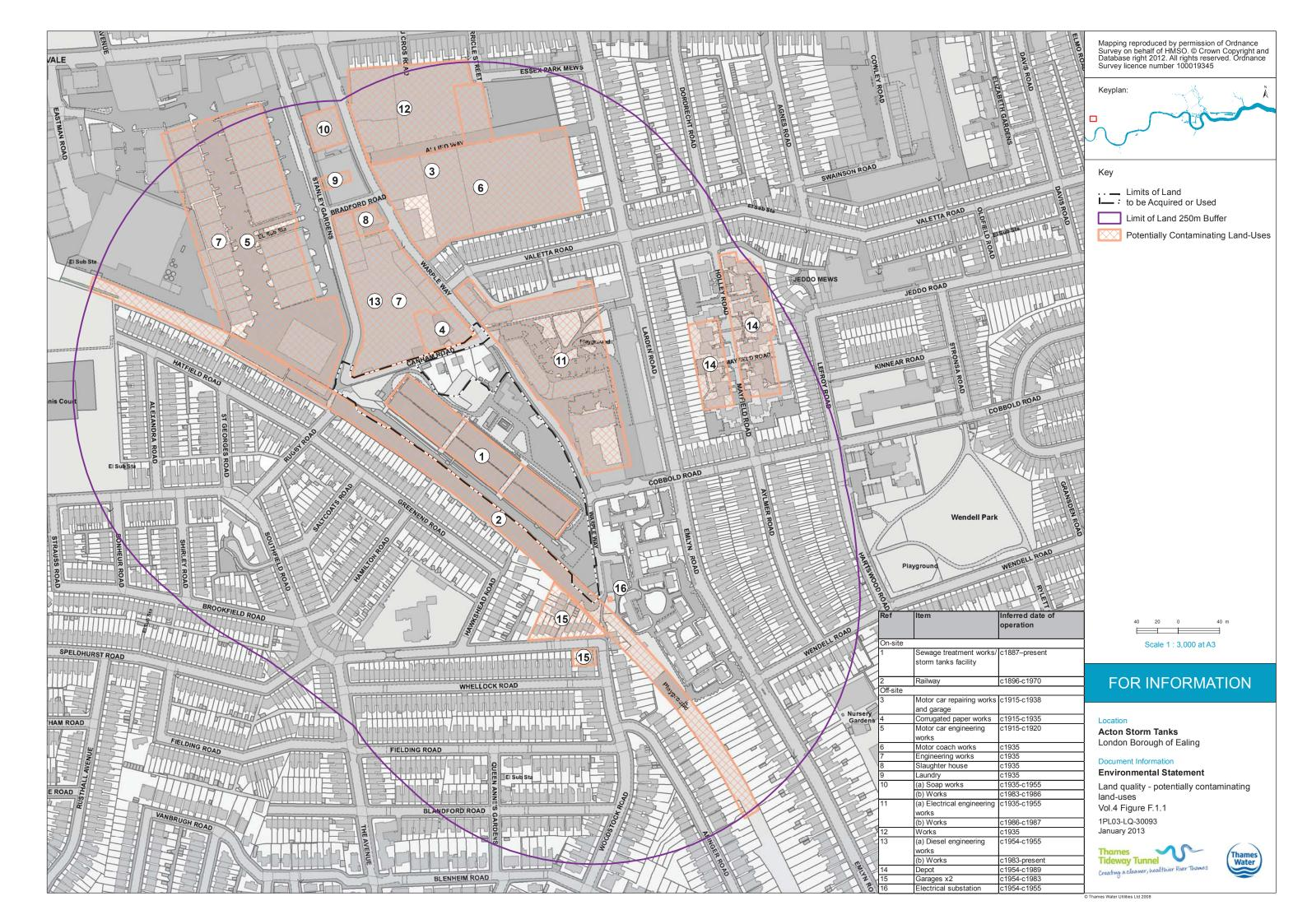


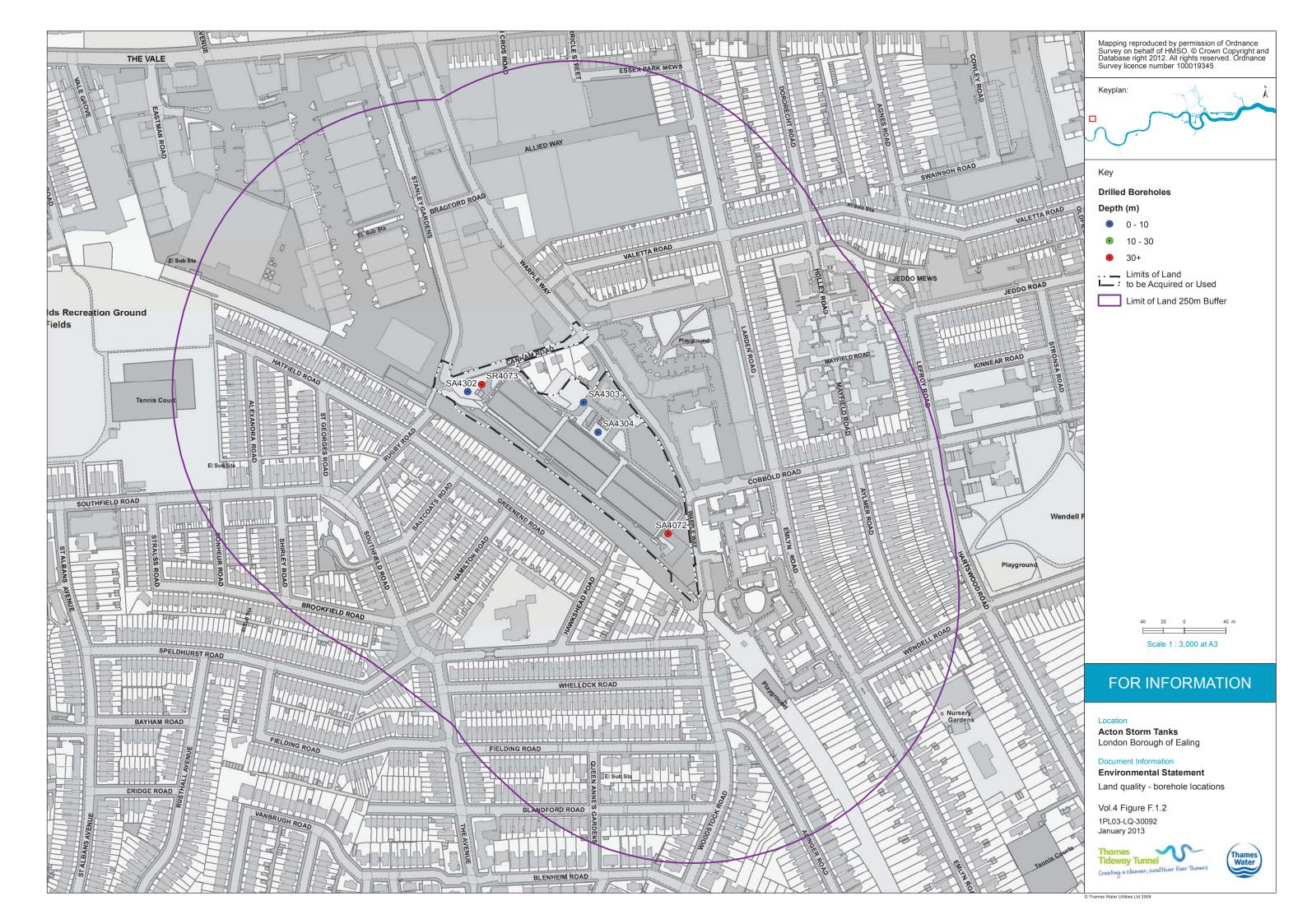


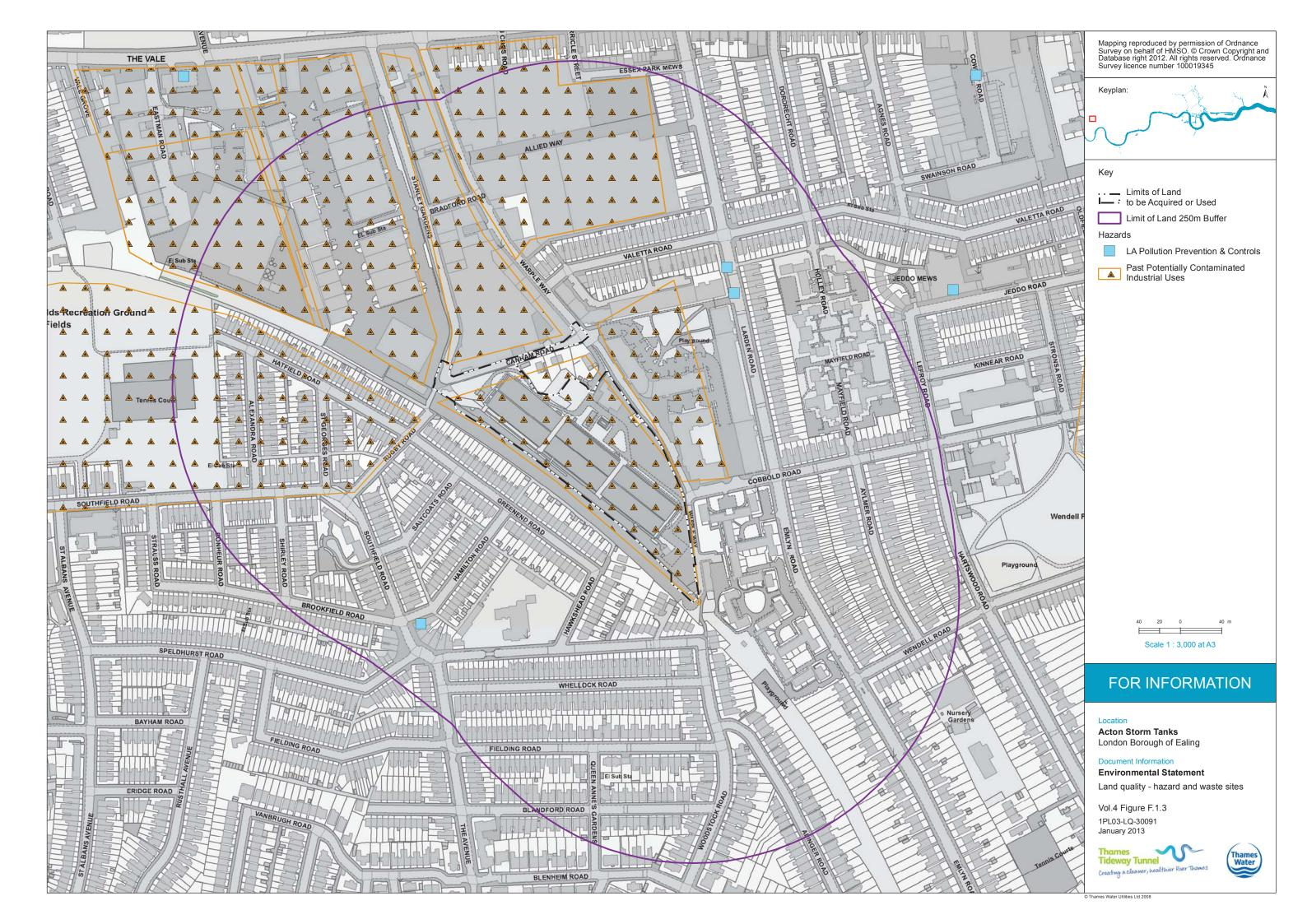


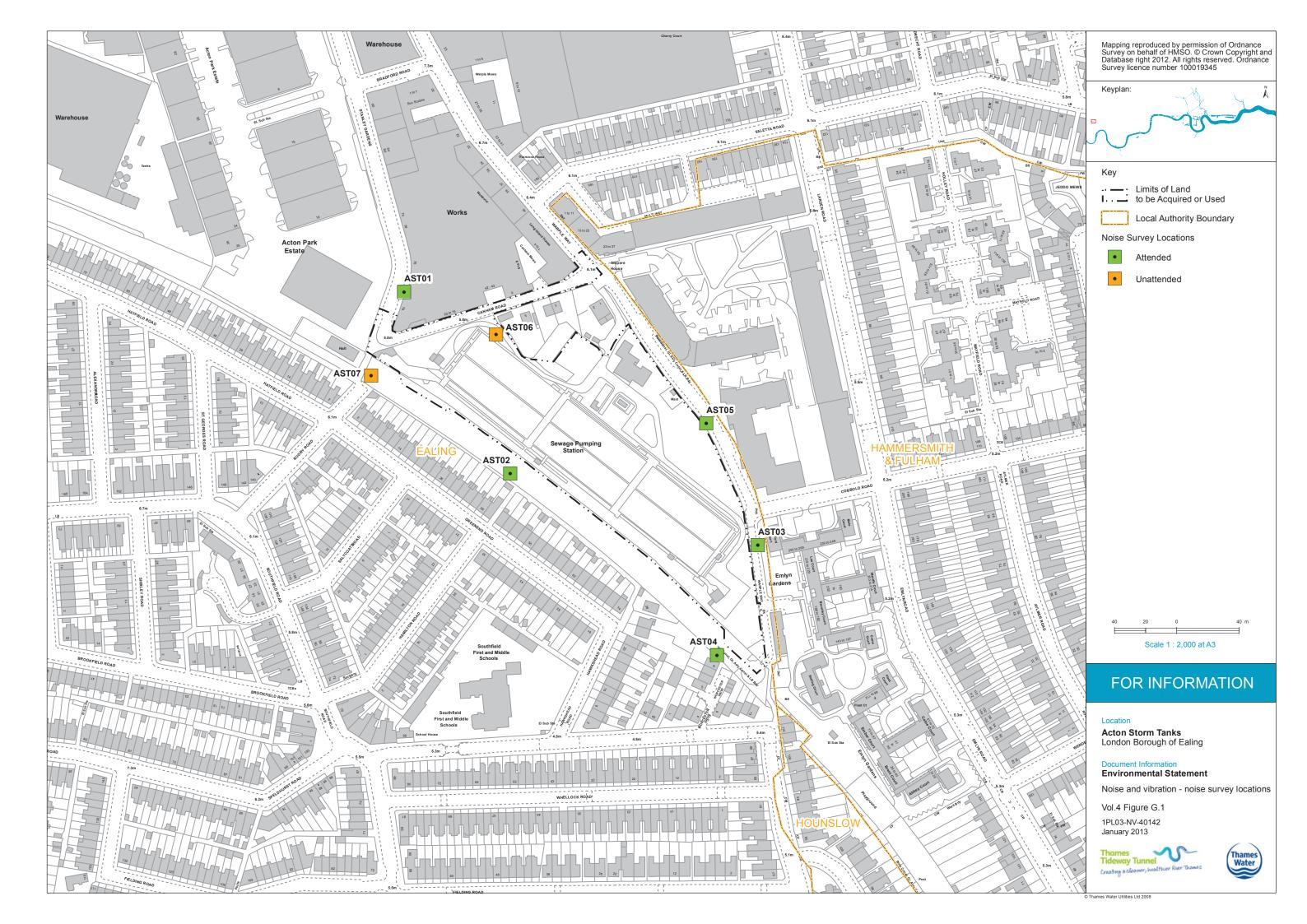















Copyright notice

Copyright © Thames Water Utilities Limited January 2013. All rights reserved.

Any plans, drawings, designs and materials (materials) submitted by Thames Water Utilities Limited (Thames Water) as part of this application for Development Consent to the Planning Inspectorate are protected by copyright. You may only use this material (including making copies of it) in order to (a) inspect those plans, drawings, designs and materials at a more convenient time or place; or (b) to facilitate the exercise of a right to participate in the pre-examination or examination stages of the application which is available under the Planning Act 2008 and related regulations. Use for any other purpose is prohibited and further copies must not be made without the prior written consent of Thames Water.

Thames Water Utilities Limited

Clearwater Court, Vastern Road, Reading RG1 8DB

The Thames Water logo and Thames Tideway Tunnel logo are © Thames Water Utilities Limited. All rights reserved.

