Thames Tideway Tunnel Thames Water Utilities Limited

Development Consent Order

Thames Water

September 2014

Thames
Tideway Tunn

Application Reference Number: WWO10001

Lidray Speed

Documents for Certification September 2014

We, Lindsay Speed and Sarah Fairbrother hereby certify that this is a true copy of the environmental statement referred to in Article 61 (1) (f) of the Thames Water Utilities Limited (Thames Tideway Tunnel) Order 2014.

jaran Firbuther

Thames Tideway Tunnel Thames Water Utilities Limited

Application for Development Consent

Application Reference Number: WWO10001

Environmental Statement

Doc Ref: 6.2.14 Volume 14: Kirtling Street figures

APFP Regulations 2009: Regulation **5(2)(a)**

Hard copy available in

Box **67** Folder **B** January 2013







This page is intentionally left blank

Thames Tideway Tunnel

Environmental Statement

List of contents

Environmenta	al Statement glossary and abbreviations
Volume 1	Introduction to the Environmental Statement
Volume 2	Environmental assessment methodology
Volume 3	Project-wide effects assessment
Volume 4	Acton Storm Tanks site assessment
Volume 5	Hammersmith Pumping Station site assessment
Volume 6	Barn Elms site assessment
Volume 7	Putney Embankment Foreshore site assessment
Volume 8	Dormay Street site assessment
Volume 9	King George's Park site assessment
Volume 10	Carnwath Road Riverside site assessment
Volume 11	Falconbrook Pumping Station site assessment
Volume 12	Cremorne Wharf Depot site assessment
Volume 13	Chelsea Embankment Foreshore site assessment
Volume 14	Kirtling Street site assessment
Volume 14 Volume 15	Kirtling Street site assessment Heathwall Pumping Station site assessment
Volume 15	Heathwall Pumping Station site assessment
Volume 15 Volume 16	Heathwall Pumping Station site assessment Albert Embankment Foreshore site assessment
Volume 15 Volume 16 Volume 17	Heathwall Pumping Station site assessment Albert Embankment Foreshore site assessment Victoria Embankment Foreshore site assessment
Volume 15 Volume 16 Volume 17 Volume 18	Heathwall Pumping Station site assessment Albert Embankment Foreshore site assessment Victoria Embankment Foreshore site assessment Blackfriars Bridge Foreshore site assessment
Volume 15 Volume 16 Volume 17 Volume 18 Volume 19	Heathwall Pumping Station site assessment Albert Embankment Foreshore site assessment Victoria Embankment Foreshore site assessment Blackfriars Bridge Foreshore site assessment Shad Thames Pumping Station site assessment
Volume 15 Volume 16 Volume 17 Volume 18 Volume 19 Volume 20	Heathwall Pumping Station site assessment Albert Embankment Foreshore site assessment Victoria Embankment Foreshore site assessment Blackfriars Bridge Foreshore site assessment Shad Thames Pumping Station site assessment Chambers Wharf site assessment
Volume 15 Volume 16 Volume 17 Volume 18 Volume 19 Volume 20 Volume 21	Heathwall Pumping Station site assessment Albert Embankment Foreshore site assessment Victoria Embankment Foreshore site assessment Blackfriars Bridge Foreshore site assessment Shad Thames Pumping Station site assessment Chambers Wharf site assessment King Edward Memorial Park Foreshore site assessment
Volume 15 Volume 16 Volume 17 Volume 18 Volume 19 Volume 20 Volume 21 Volume 22	Heathwall Pumping Station site assessment Albert Embankment Foreshore site assessment Victoria Embankment Foreshore site assessment Blackfriars Bridge Foreshore site assessment Shad Thames Pumping Station site assessment Chambers Wharf site assessment King Edward Memorial Park Foreshore site assessment Earl Pumping Station site assessment
Volume 15 Volume 16 Volume 17 Volume 18 Volume 19 Volume 20 Volume 21 Volume 22 Volume 23	Heathwall Pumping Station site assessment Albert Embankment Foreshore site assessment Victoria Embankment Foreshore site assessment Blackfriars Bridge Foreshore site assessment Shad Thames Pumping Station site assessment Chambers Wharf site assessment King Edward Memorial Park Foreshore site assessment Earl Pumping Station site assessment Deptford Church Street site assessment
Volume 15 Volume 16 Volume 17 Volume 18 Volume 19 Volume 20 Volume 21 Volume 22 Volume 23 Volume 24	 Heathwall Pumping Station site assessment Albert Embankment Foreshore site assessment Victoria Embankment Foreshore site assessment Blackfriars Bridge Foreshore site assessment Shad Thames Pumping Station site assessment Chambers Wharf site assessment King Edward Memorial Park Foreshore site assessment Earl Pumping Station site assessment Deptford Church Street site assessment Greenwich Pumping Station site assessment

This page is intentionally blank

Thames Tideway Tunnel

Environmental Statement

Volume 14 Kirtling Street site assessment

List of contents

- Section 1 Introduction
- Section 2 Site context
- Section 3 Proposed development
- Section 4 Air quality and odour
- Section 5 Ecology aquatic
- Section 6 Ecology terrestrial
- Section 7 Historic environment
- Section 8 Land quality
- Section 9 Noise and vibration
- Section 10 Socio-economics
- Section 11 Townscape and visual
- Section 12 Transport
- Section 13 Water resources groundwater
- Section 14 Water resources surface water
- Section 15 Water resources flood risk

Volume 14 Kirtling Street figures

- Section 1 Plans from the Book of Plans
- Section 2 Environmental impact assessment figures

Volume 14 Kirtling Street appendices

- Appendix A Introduction Appendix B Air quality and odour Appendix C Ecology - aquatic Appendix D Ecology - terrestrial Appendix E Historic environment Appendix F Land quality Appendix G Noise and vibration Appendix H Socio-economics
- Appendix I Townscape and visual

ort
resources – groundwater
resources – surface water
esources – flood risk
pment schedule

Thames Tideway Tunnel

Environmental Statement

Volume 14 Kirtling Street figures

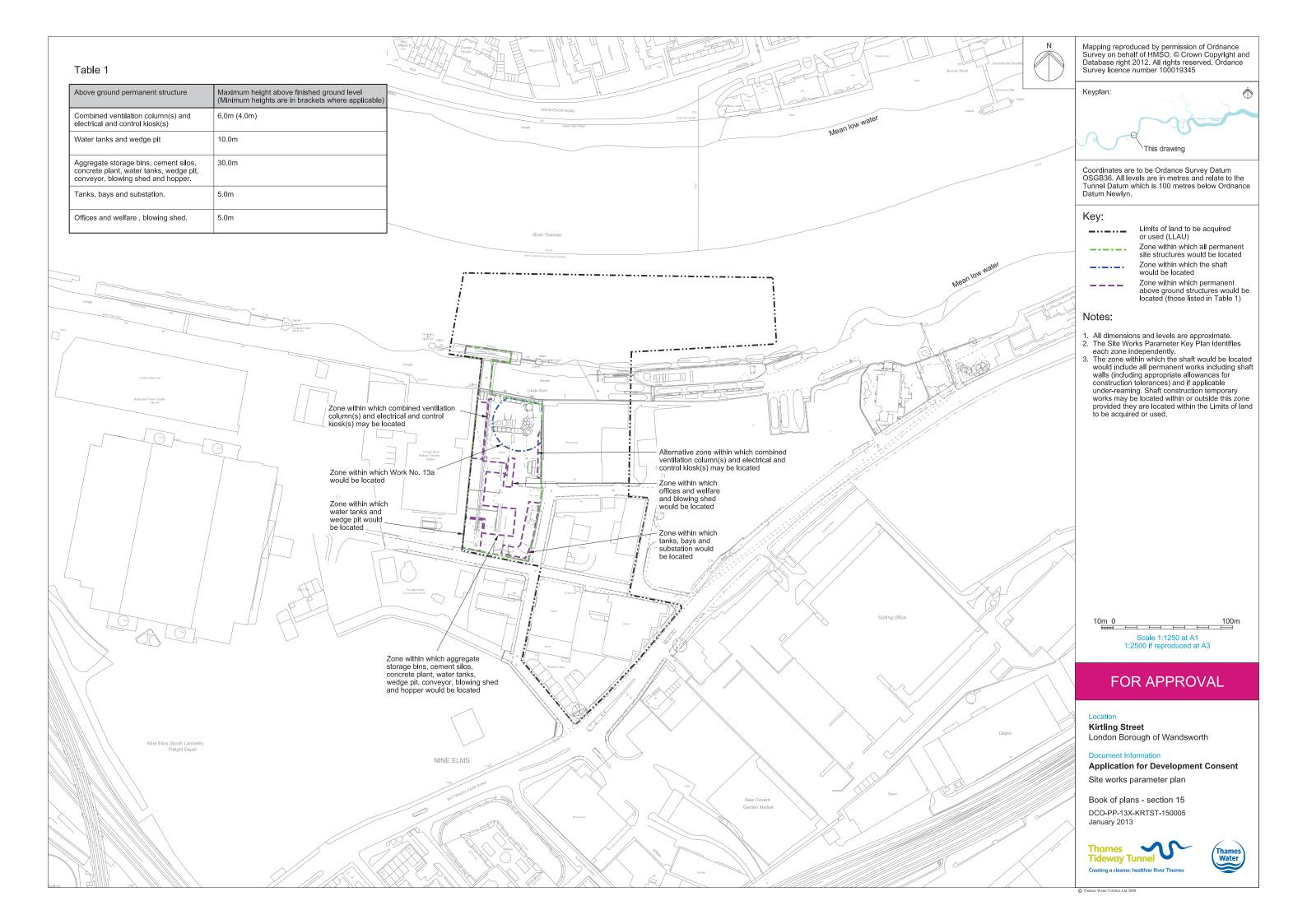
List of contents

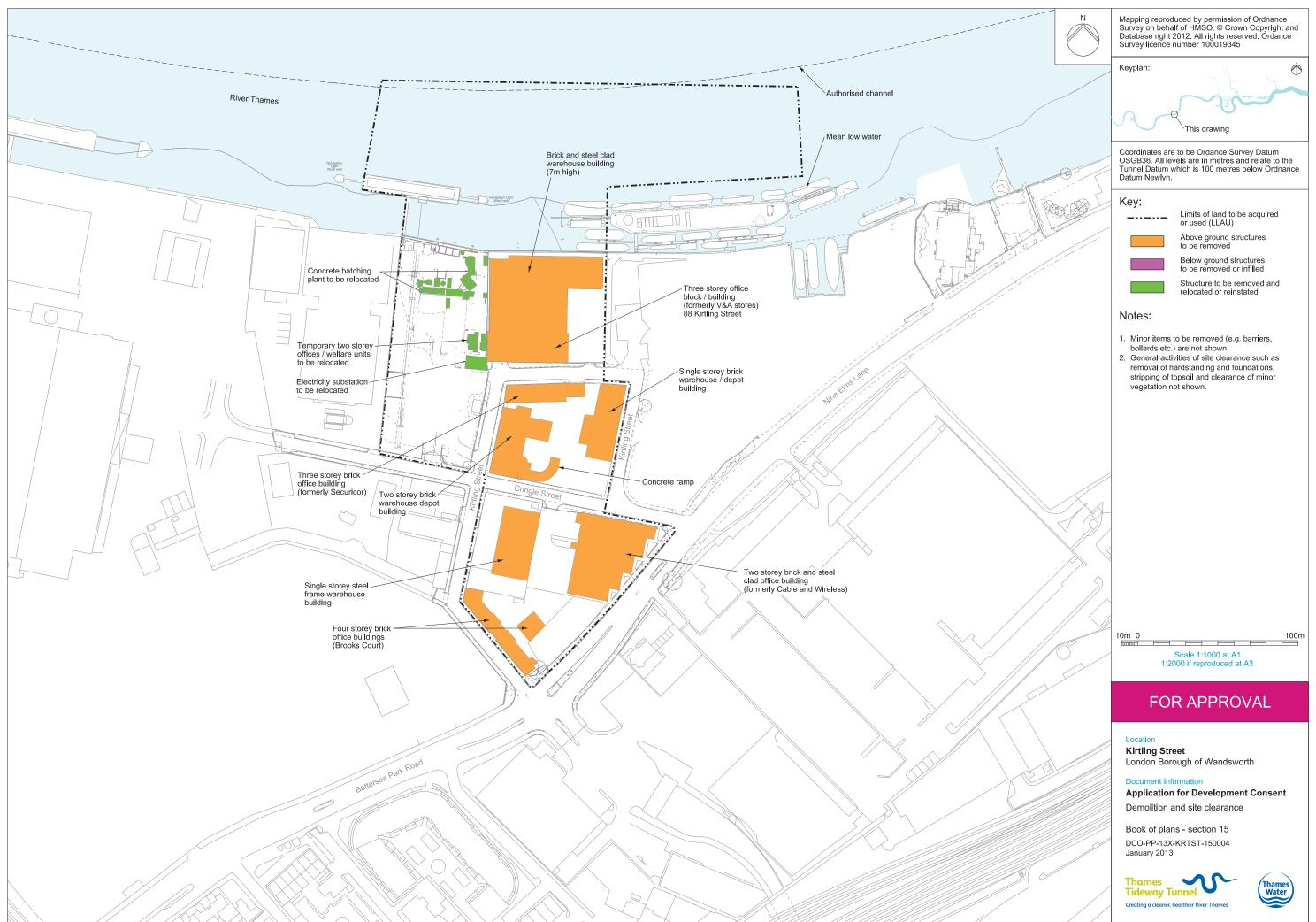
Section 1: Plans from the Book of Plans	
Site works parameter plan	
Demolition and site clearance plan	
Access plan	
Proposed landscape plan	
Kiosk and ventilation column design intent	
Construction phase 1	
Construction phase 2	
Construction phase 3	
Construction phase 4	
Transport – existing highway layout	
Transport - highway layout during construction area 1 - phases 1 - 3	
Transport - highway layout during construction area 1 – phases 1 – 3 (with	
Battersea PS)	
Transport - permanent highway layout area 1 work	
Transport - permanent highway layout area 1 work (with Battersea PS)	
Section 2: Environmental impact assessment figures	
Site location plan	Vol 14 Figure 2.1.1
Land use	Vol 14 Figure 2.1.2
Environmental setting	Vol 14 Figure 2.1.3
Base case and cumulative development projects	Vol 14 Figure 3.5.1
Air quality and odour - air quality monitoring sites	Vol 14 Figure 4.4.1
Air quality and odour - H2S monitoring locations	Vol 14 Figure 4.4.2
Air quality and odour - modelled air quality receptors	Vol 14 Figure 4.4.3
Air quality and odour - annual mean NO2 for 2010 baseline	Vol 14 Figure 4.5.1
Air quality and odour - annual mean NO2 for peak construction year base	
case	Vol 14 Figure 4.5.2
Air quality and odour - annual mean NO2 for peak construction year	
development case	Vol 14 Figure 4.5.3
Air quality and odour - annual mean NO2 Impact for peak construction year	Vol 14 Figure 4.5.4
Air quality and odour - annual mean PM10 for 2010 baseline	Vol 14 Figure 4.5.5
Air quality and odour - annual mean PM10 for peak construction year base	
case	Vol 14 Figure 4.5.6
Air quality and odour - annual mean PM10 for peak construction year	
development case	Vol 14 Figure 4.5.7
Air quality and odour - annual mean PM10 Impact for peak construction year	Vol 14 Figure 4.5.8

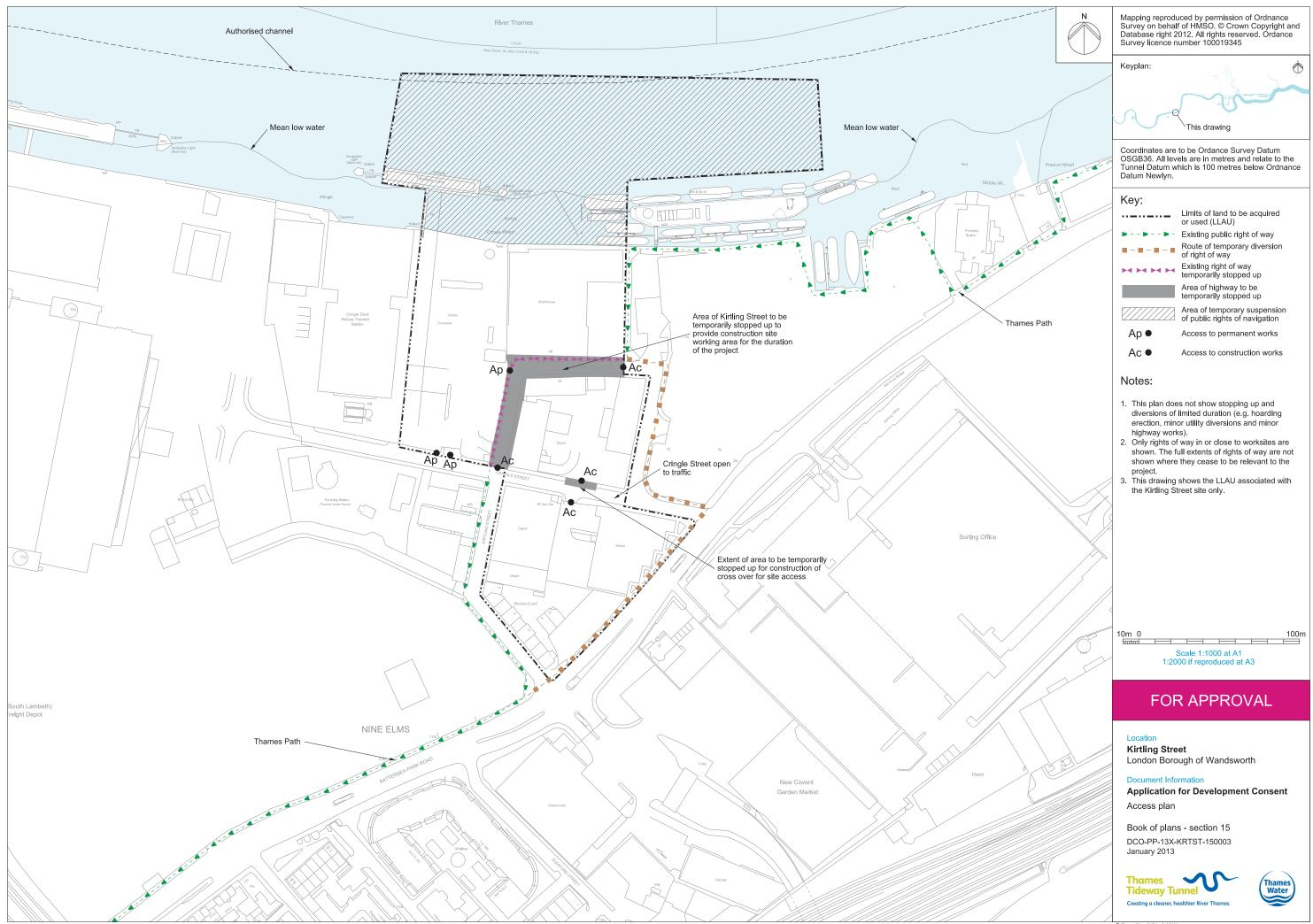
Aquatic ecology - habitats and sampling locations	Vol 14 Figure 5.4.1
Terrestrial ecology - designated sites	Vol 14 Figure 6.4.1
Terrestrial ecology - Phase 1 Habitat Survey	Vol 14 Figure 6.4.2
Terrestrial ecology - bat triggering (remote recording) and bat activity survey	Vol 14 Figure 6.4.3
Terrestrial ecology - wintering birds survey	Vol 14 Figure 6.4.4
Terrestrial ecology - black redstart survey	Vol 14 Figure 6.4.5
Terrestrial ecology - invasive plant survey	Vol 14 Figure 6.4.6
Historic environment - historic environment features map	Vol 14 Figure 7.4.1
Historic environment - historic character and setting of heritage assets	Vol 14 Figure 7.4.2
Noise and vibration - receptor locations	Vol 14 Figure 9.4.1
Socio-economics - context plan	Vol 14 Figure 10.4.1
Townscape and visual - Development pattern and scale	Vol 14 Figure 11.4.1
Townscape and visual - Aerial photo showing pattern of vegetation	Vol 14 Figure 11.4.2
Townscape and visual - Transport routes	Vol 14 Figure 11.4.3
Townscape and visual - Townscape character areas	Vol 14 Figure 11.4.4
Townscape and visual – Viewpoints	Vol 14 Figure 11.4.5
Townscape and visual – Viewpoint 1.4 Construction phase verifiable	¥
photomontage	Vol 14 Figure 11.5.1
Townscape and visual – Viewpoint 1.7 Construction phase verifiable	
photomontage	Vol 14 Figure 11.5.2
Townscape and visual – Viewpoint 1.7 Operational phase verifiable	
photomontage	Vol 14 Figure 11.6.1
Construction Traffic Routes	Vol 14 Figure 12.2.1
Site Location Plan	Vol 14 Figure 12.4.1
Pedestrian and Cycle Network	Vol 14 Figure 12.4.2
Public Transport	Vol 14 Figure 12.4.3
Parking	Vol 14 Figure 12.4.4
Survey Location Plans	Vol 14 Figure 12.4.5
Baseline, Construction and Development case traffic flow (AM peak hour)	Vol 14 Figure 12.4.6
Baseline, Construction and Development case traffic flow (PM peak hour)	Vol 14 Figure 12.4.7
Water resources - Groundwater - superficial geology	Vol 14 Figure 13.4.1
Water resources - groundwater - solid geology	Vol 14 Figure 13.4.2
Water resources - groundwater - monitoring locations	Vol 14 Figure 13.4.3
Water resources - groundwater - regional groundwater hydrograph	Vol 14 Figure 13.4.4
Water resources - groundwater - GSHPs and unlicensed abstractions	Vol 14 Figure 13.4.5
Water resources - surface water - water quality monitoring points	Vol 14 Figure 14.4.1
Flood risk – EA flood zones	Vol 14 Figure 15.3.1
Land quality - potentially contaminating land-uses	Vol 14 Figure F.1.1
Land quality - borehole locations	Vol 14 Figure F.1.2
Land quality - hazard and waste sites	Vol 14 Figure F.1.3
Noise and vibration - noise survey locations	Vol 14 Figure G.1.

1 Plans from the Book of Plans

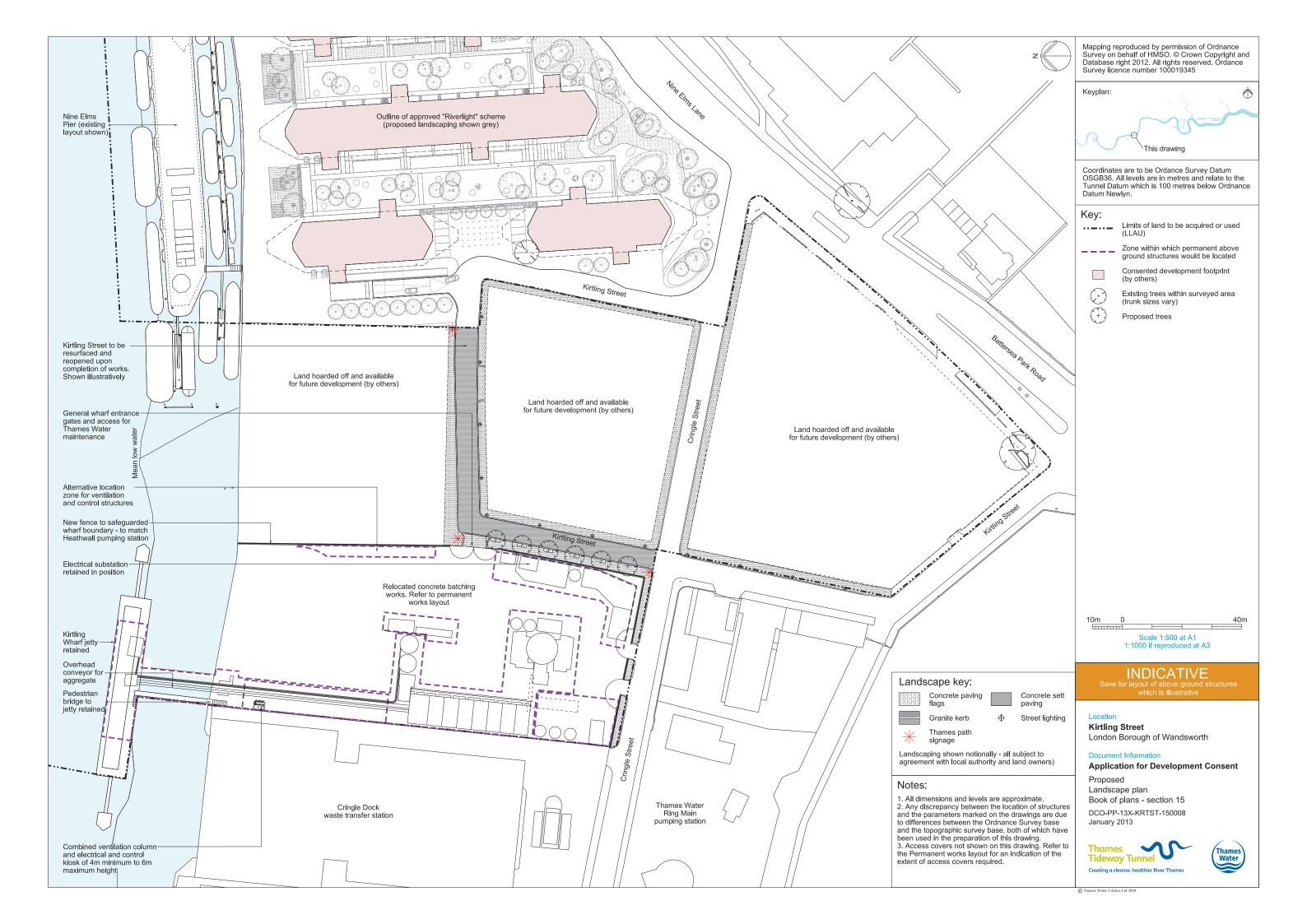
This page is intentionally blank

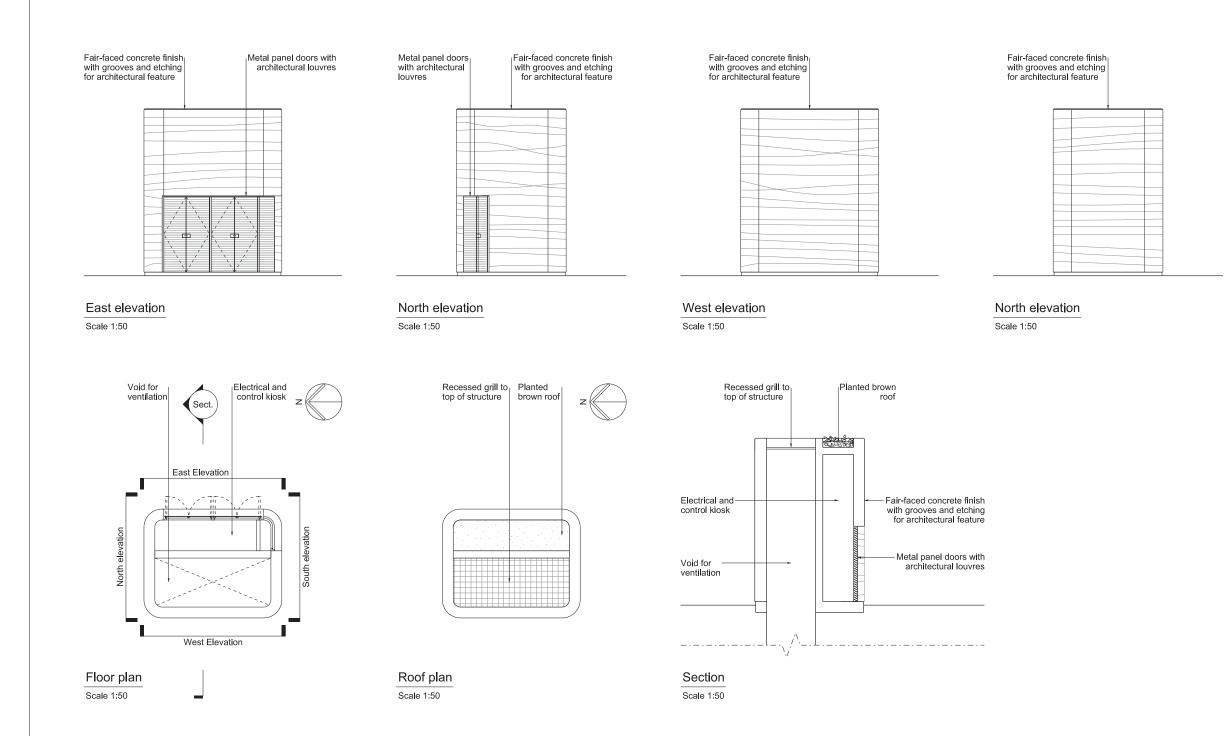




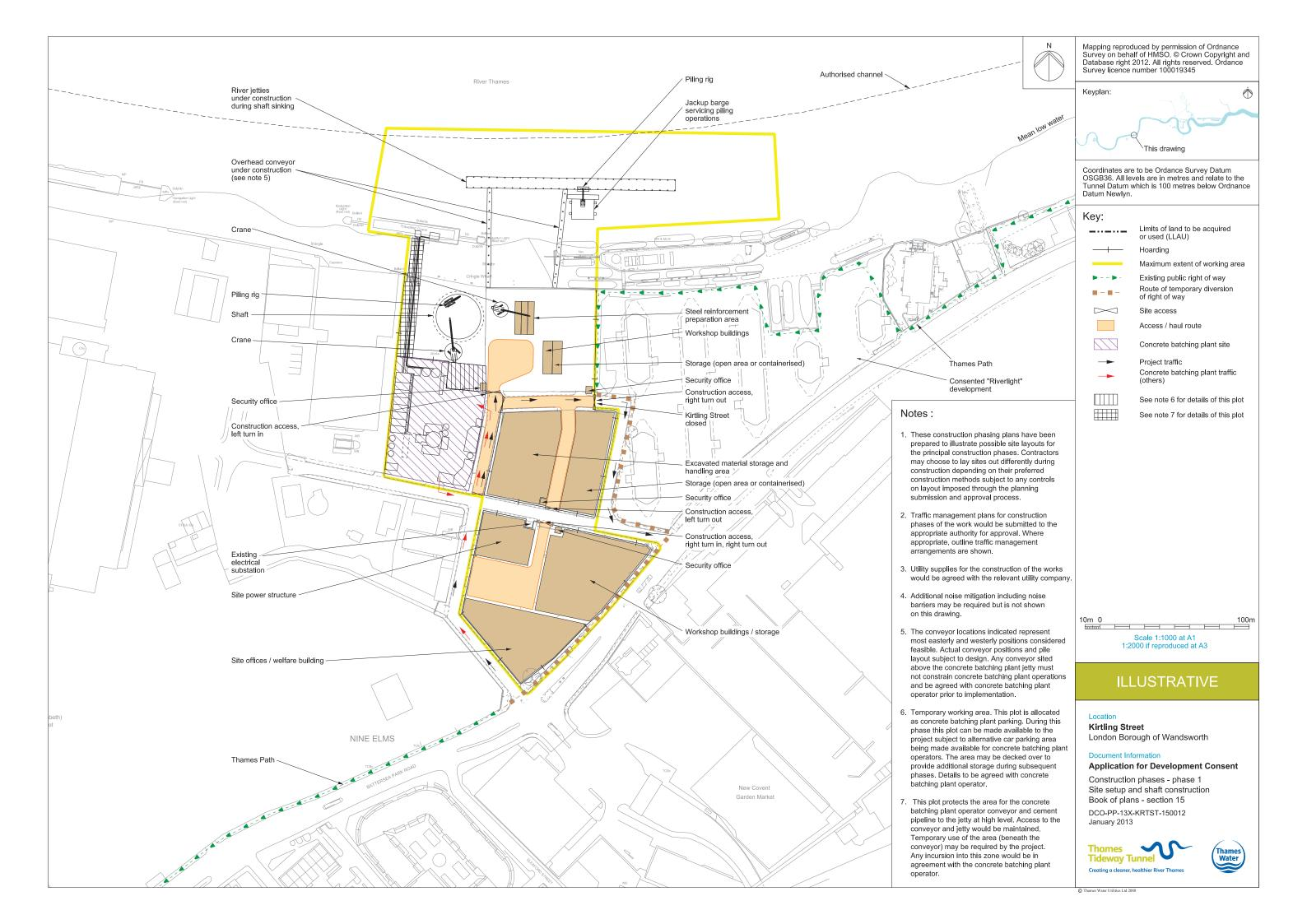


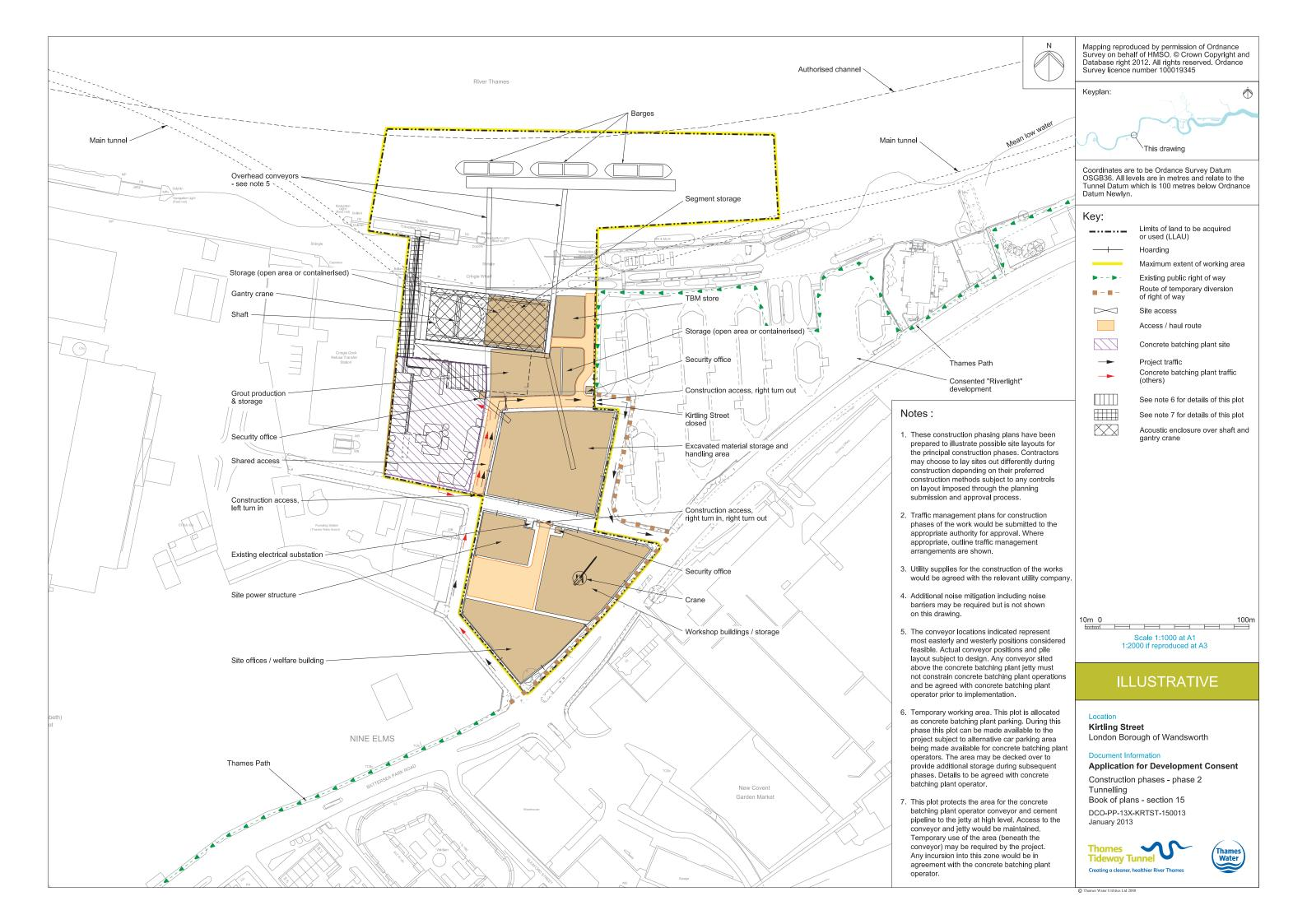
Thames Water Utilities Ltd 2008

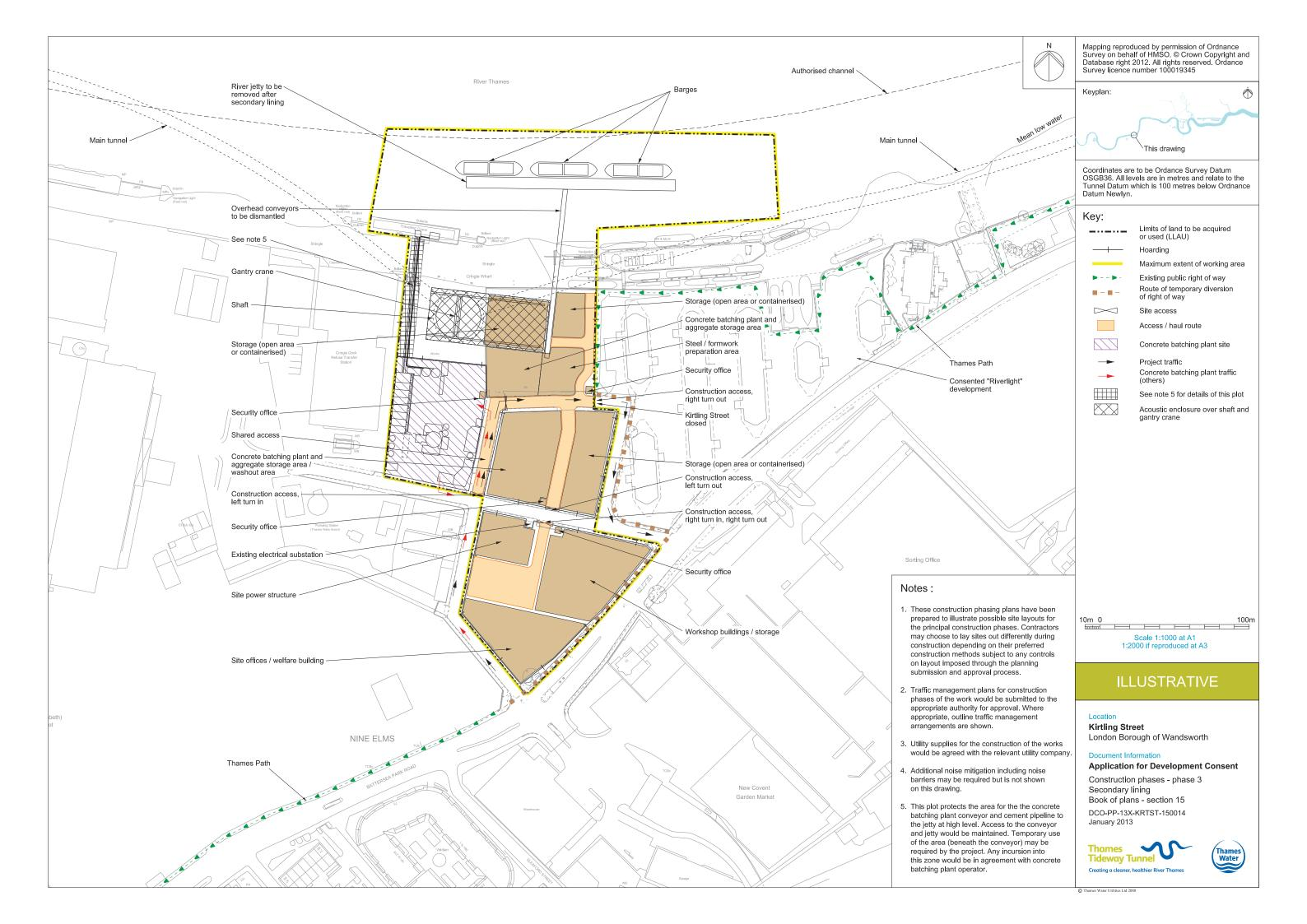


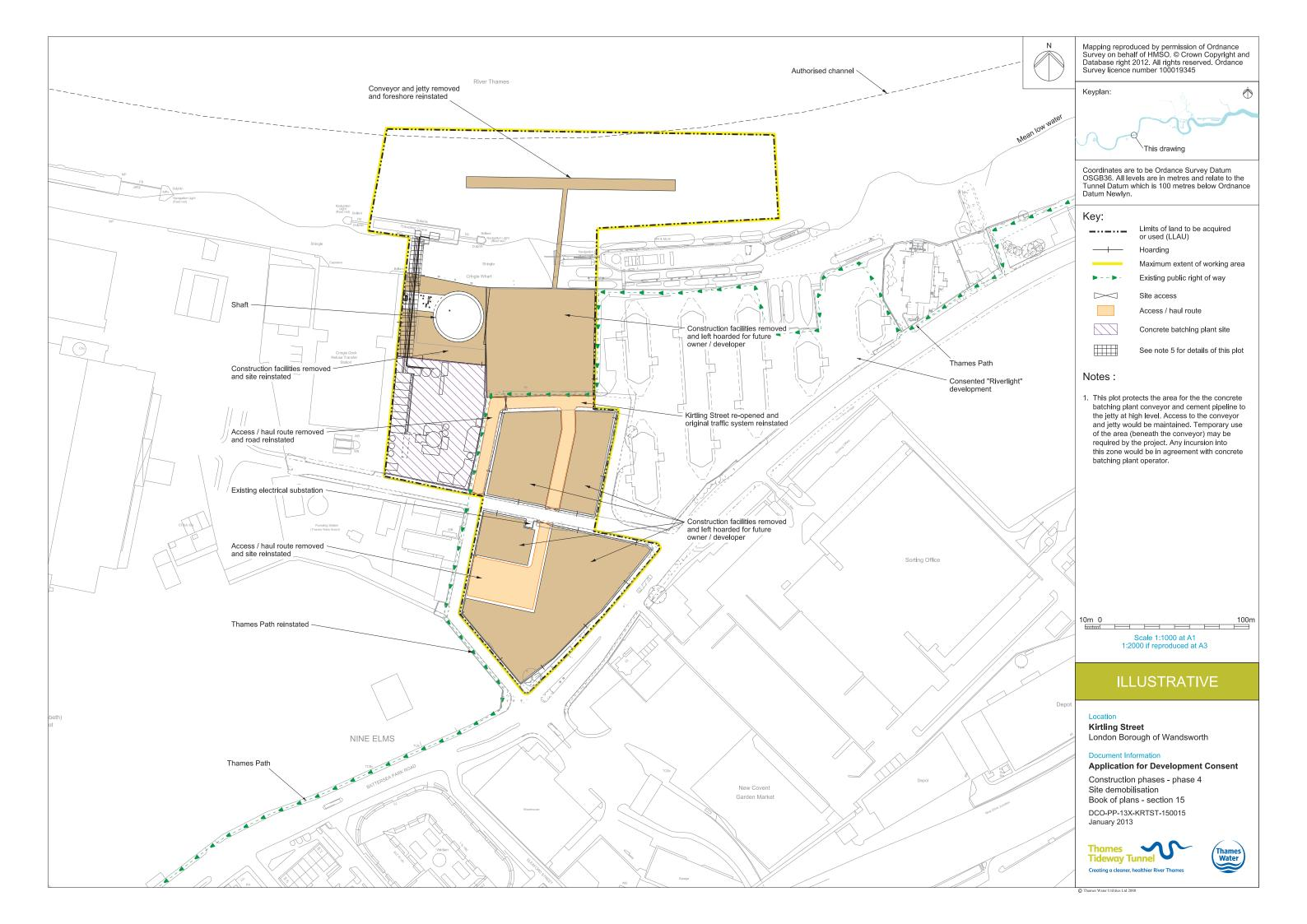


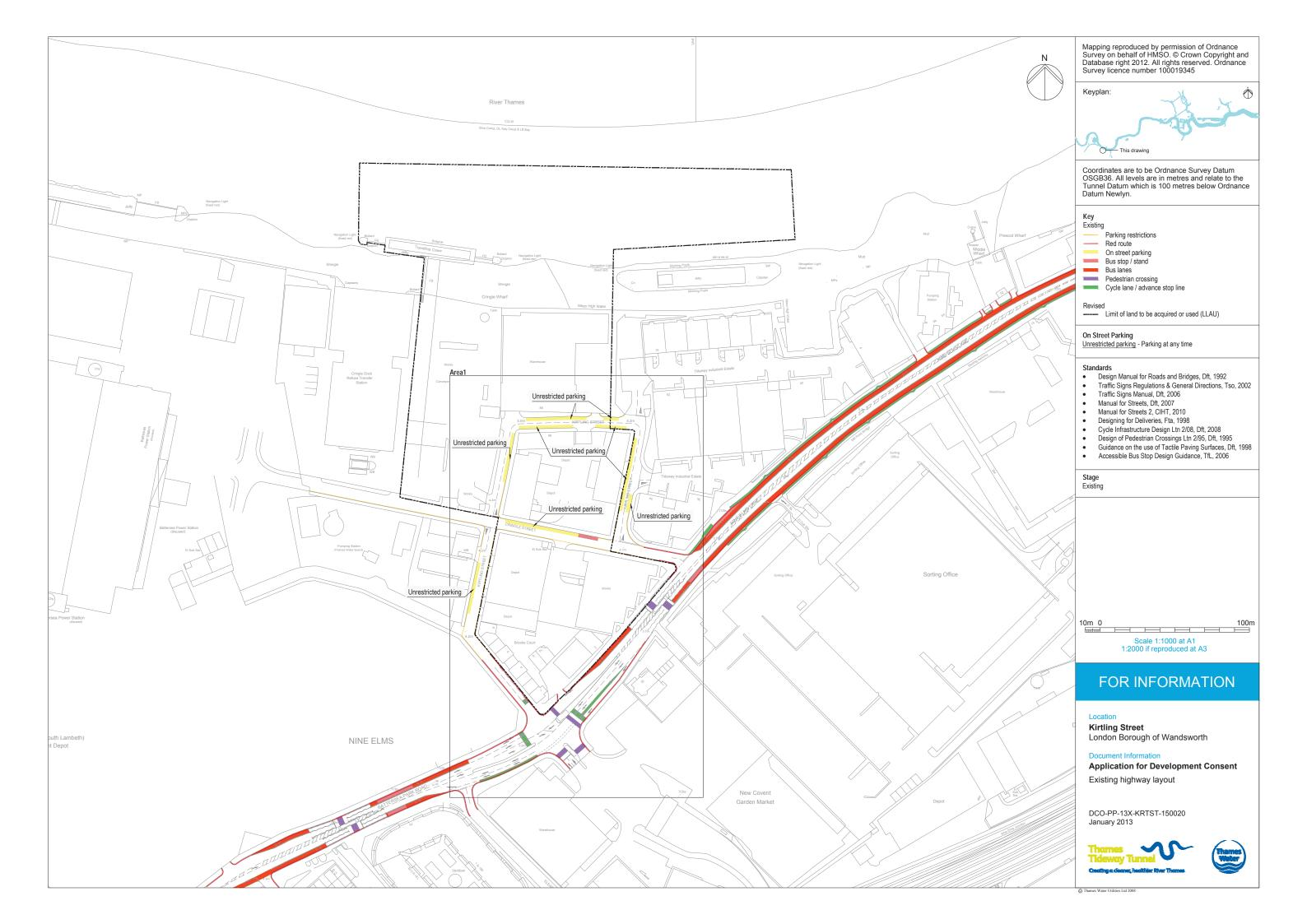
Mapping reproduced by permission of Ordnance Survey on behalf of HMSO. © Crown Copyright and Database right 2012. All rights reserved. Ordance Survey licence number 100019345 Keyplan: Ő This drawing Coordinates are to be Ordance Survey Datum OSGB36. All levels are in metres and relate to the Tunnel Datum which is 100 metres below Ordnance Datum Newlyn. Notes: 1. All dimensions and levels are approximate. 1m 0 4m ------T -Scale 1:50 at A1 1:100 if reproduced at A3 **ILLUSTRATIVE** Location Kirtling Street London Borough of Wandsworth Document Information Application for Development Consent Kiosk and ventilation column Design intent Book of plans - section 15 DCO-PP-13X-KRTST-150011 January 2013 Thames Thames Water **Tideway Tunnel** Creating a cleaner, healthier River Thame

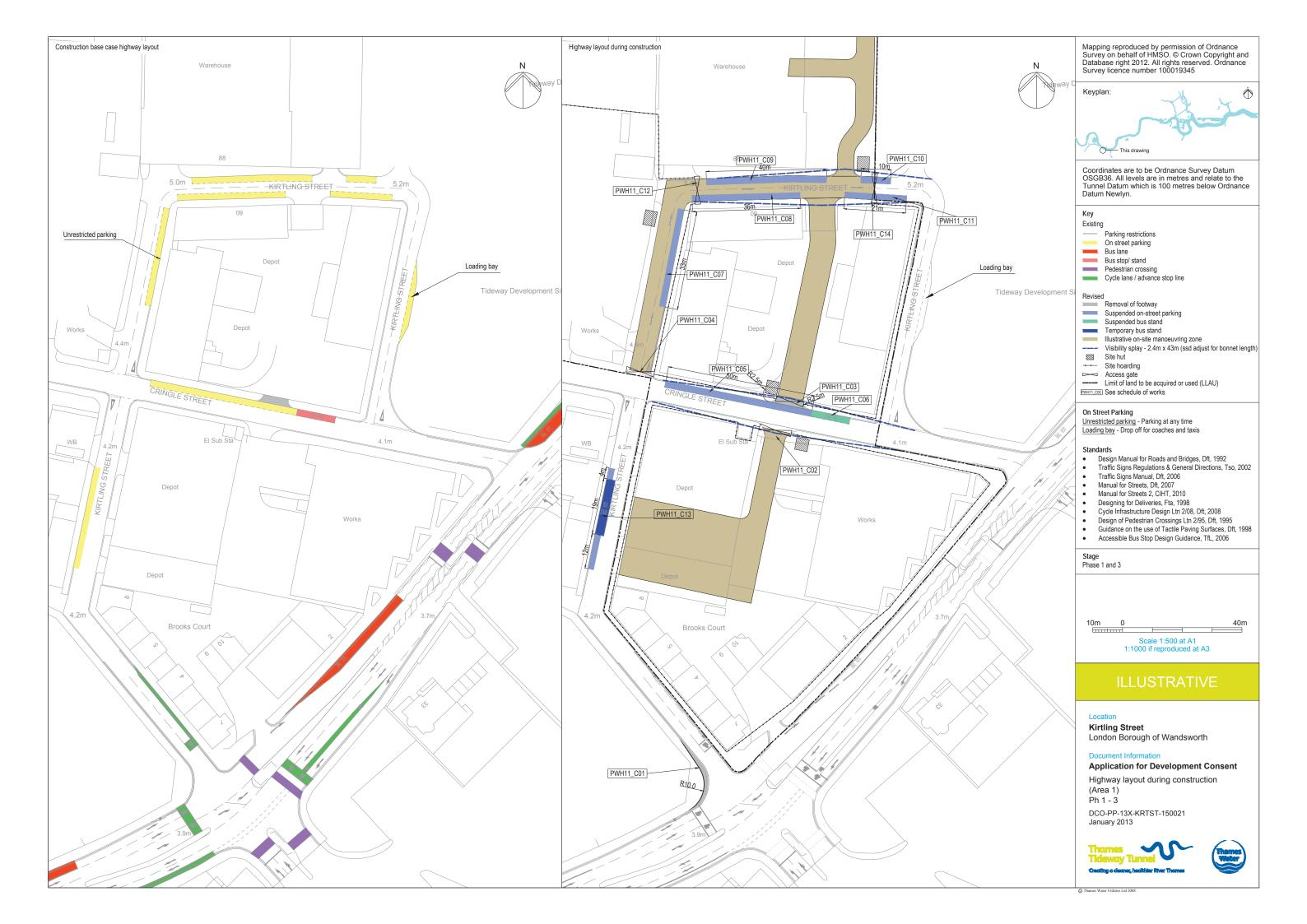






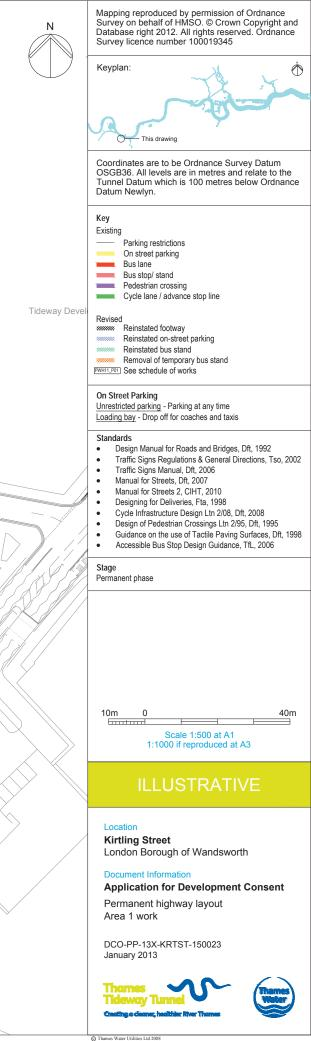




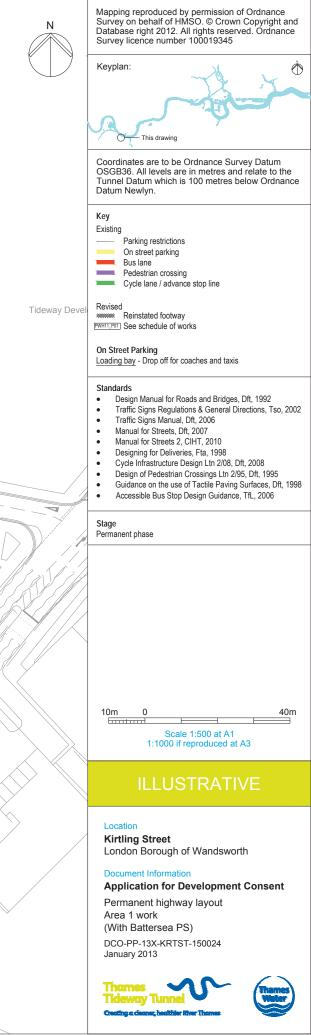






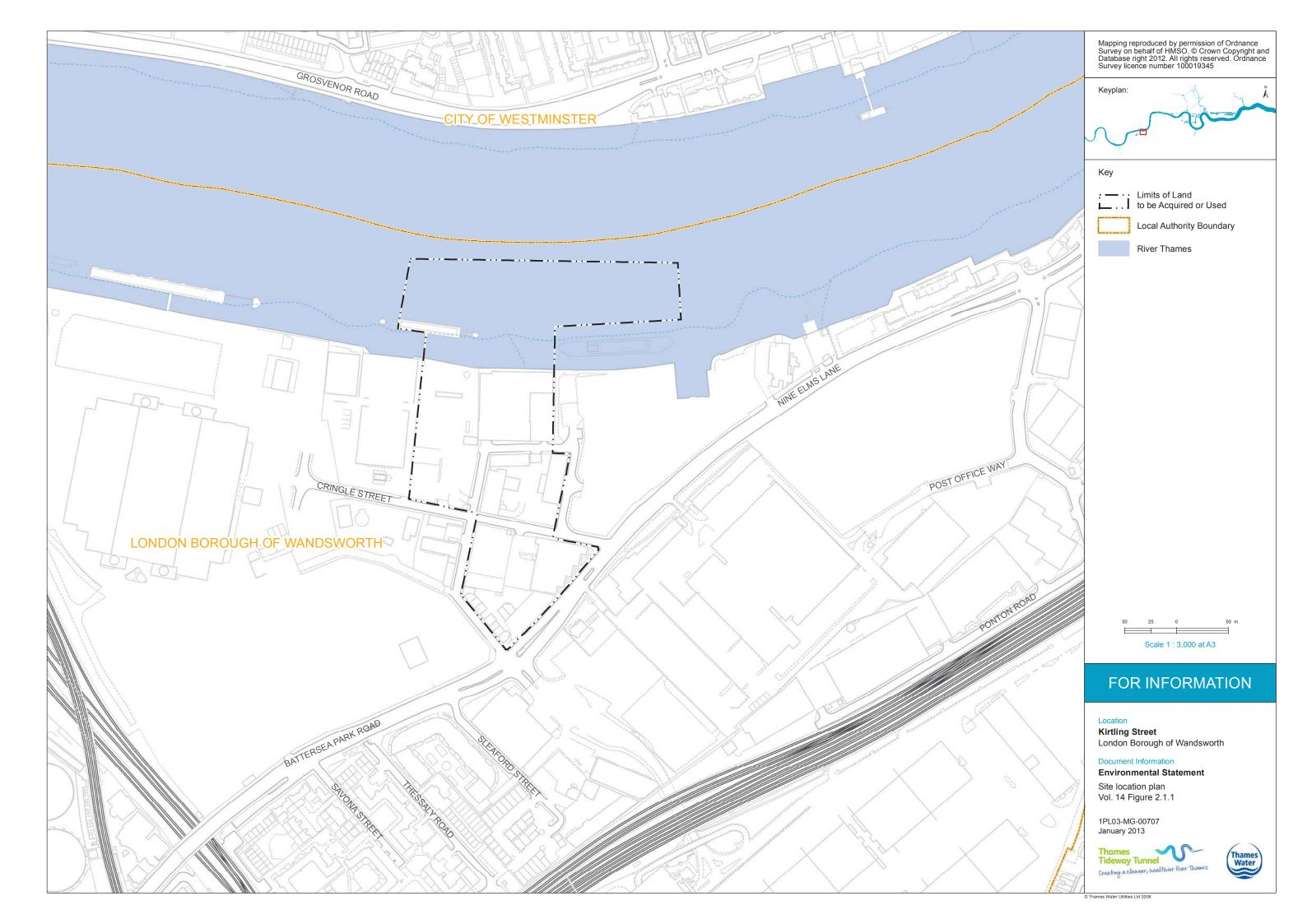


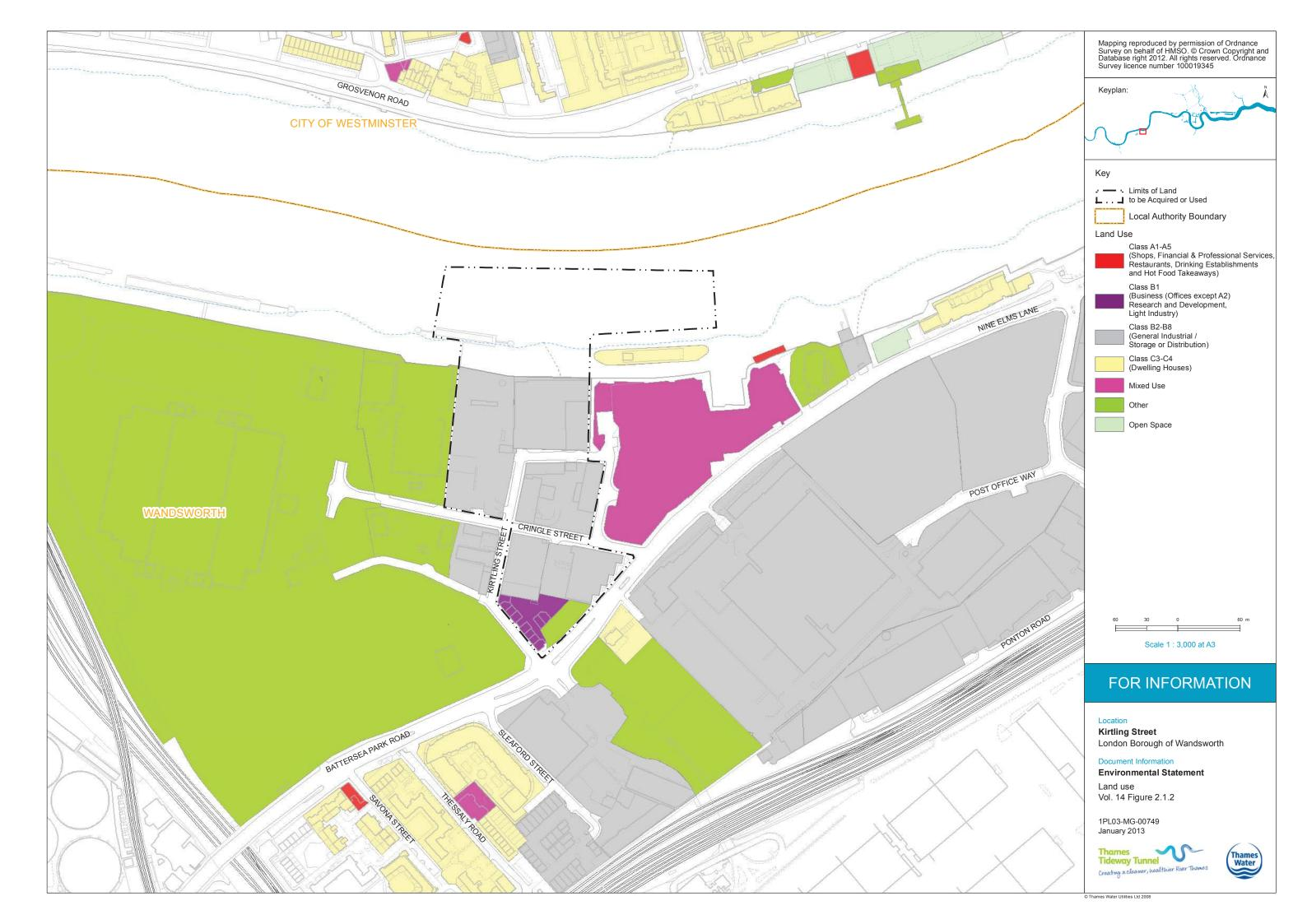


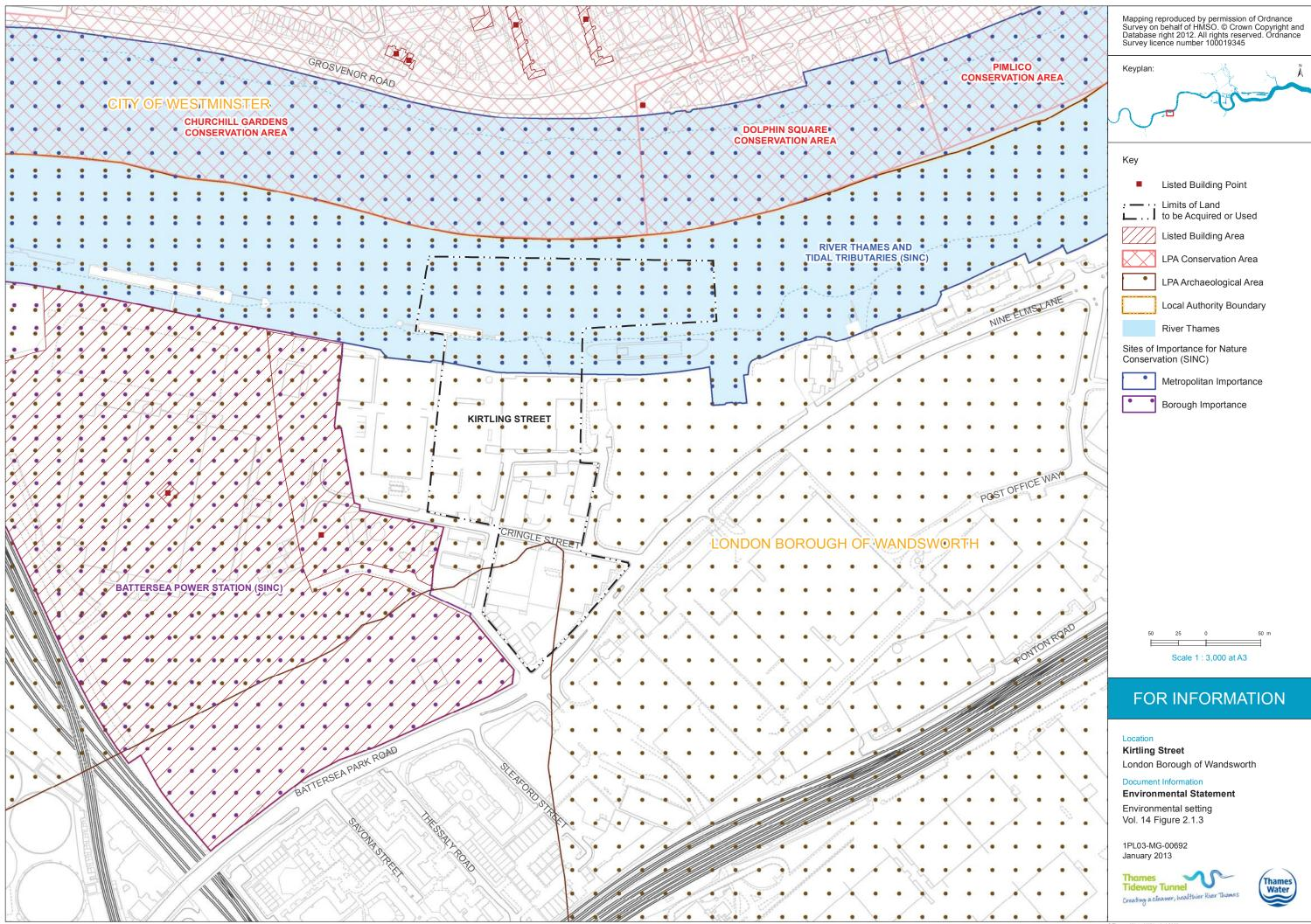


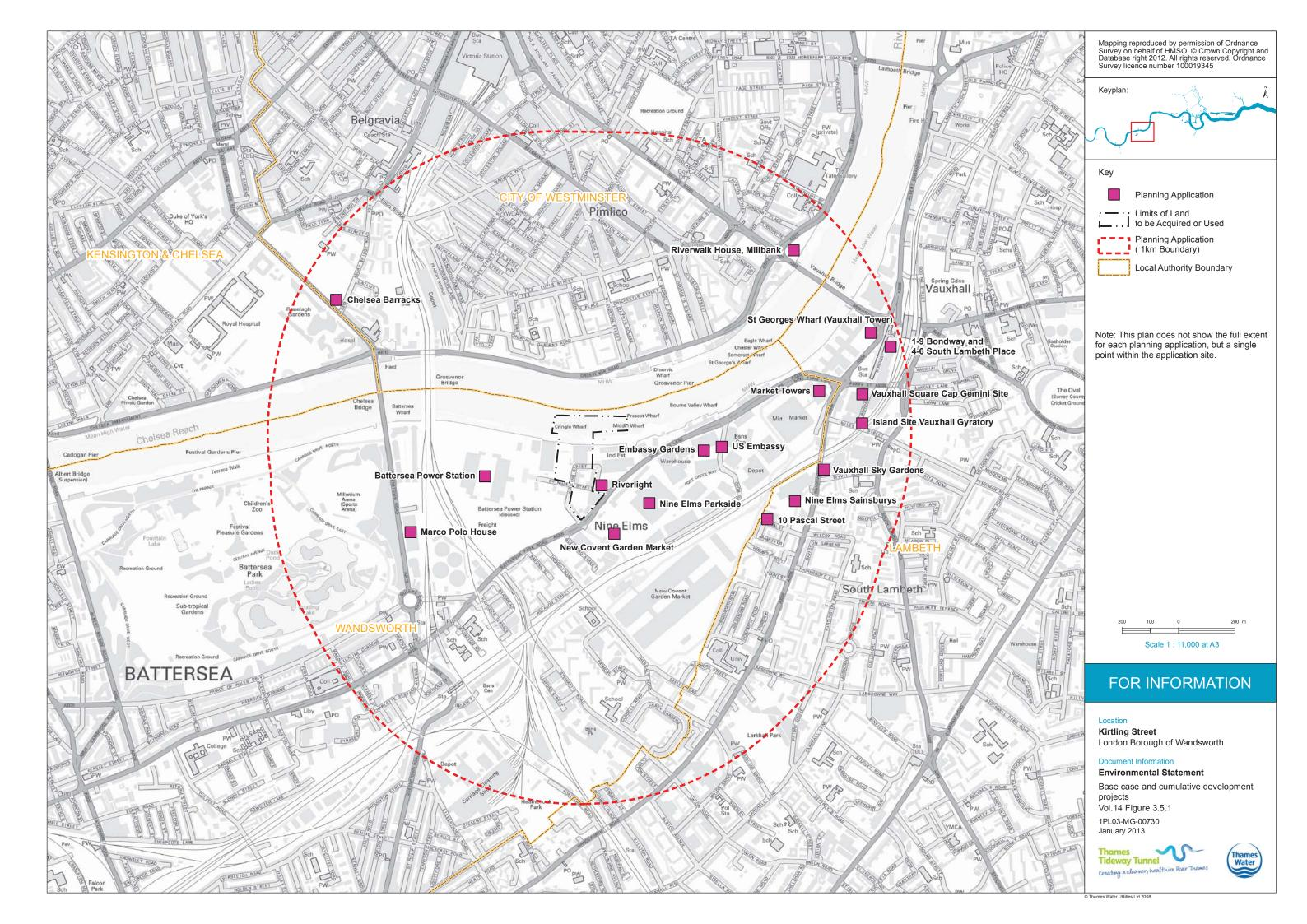
2 Environmental impact assessment figures

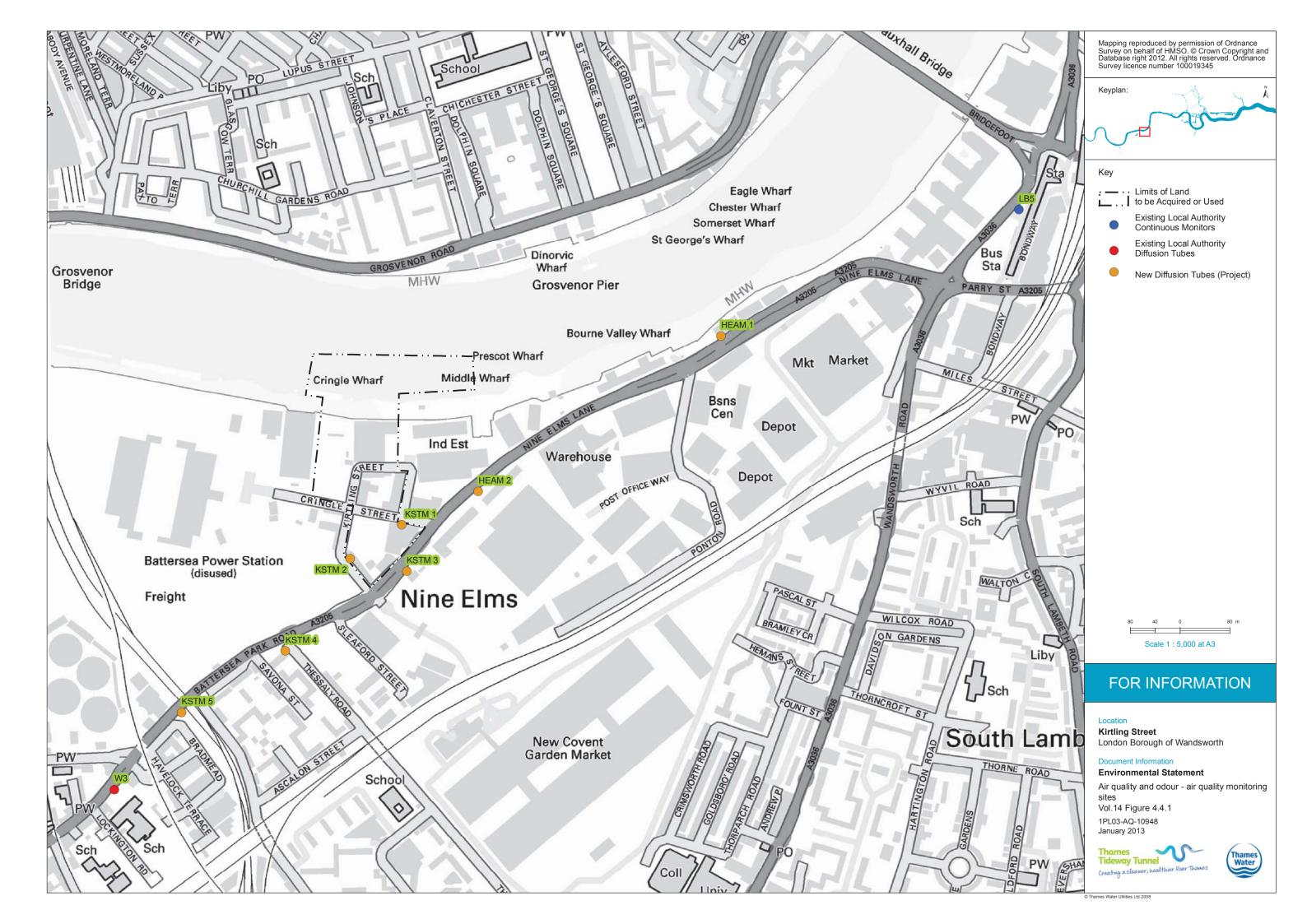
This page is intentionally blank

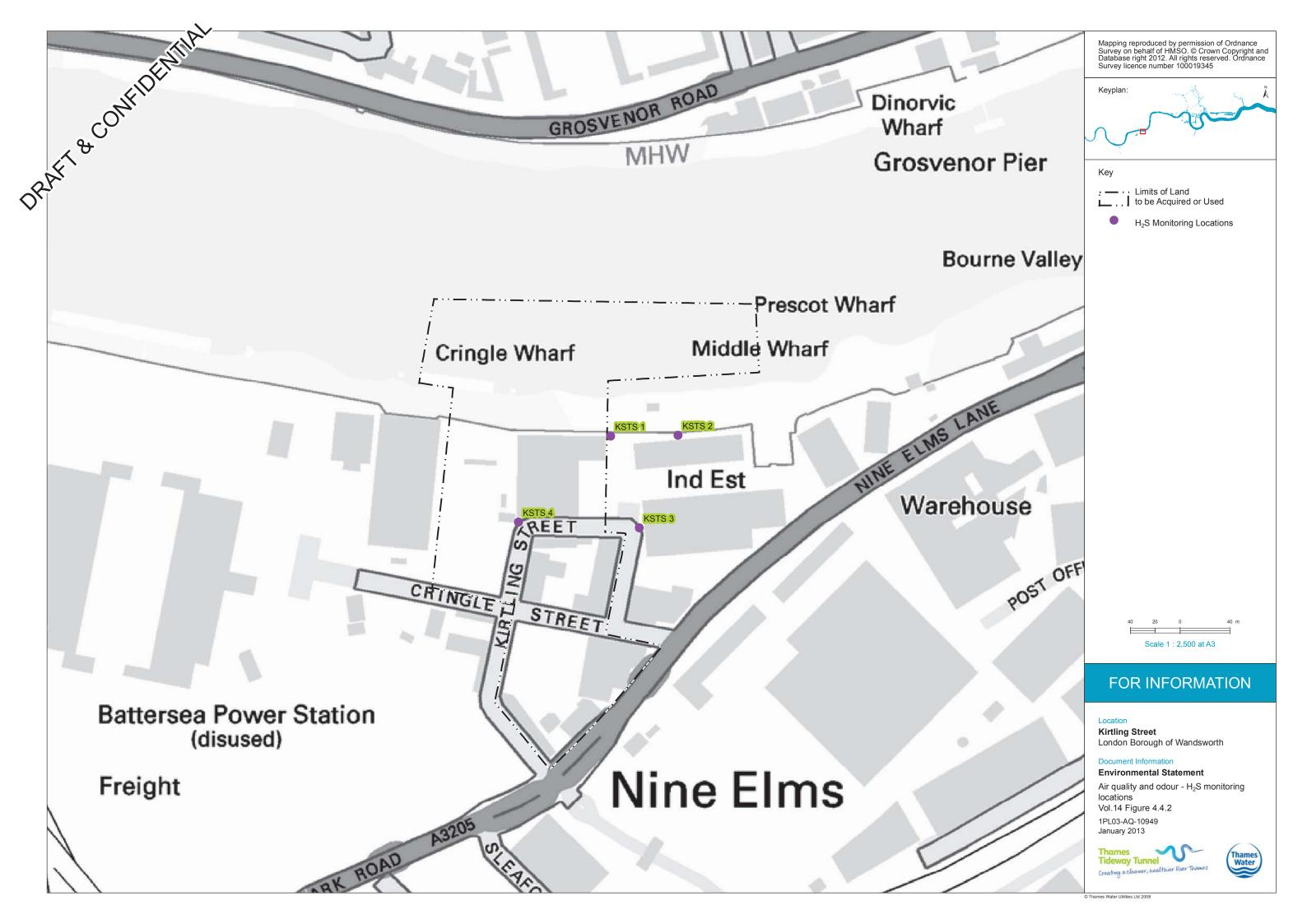


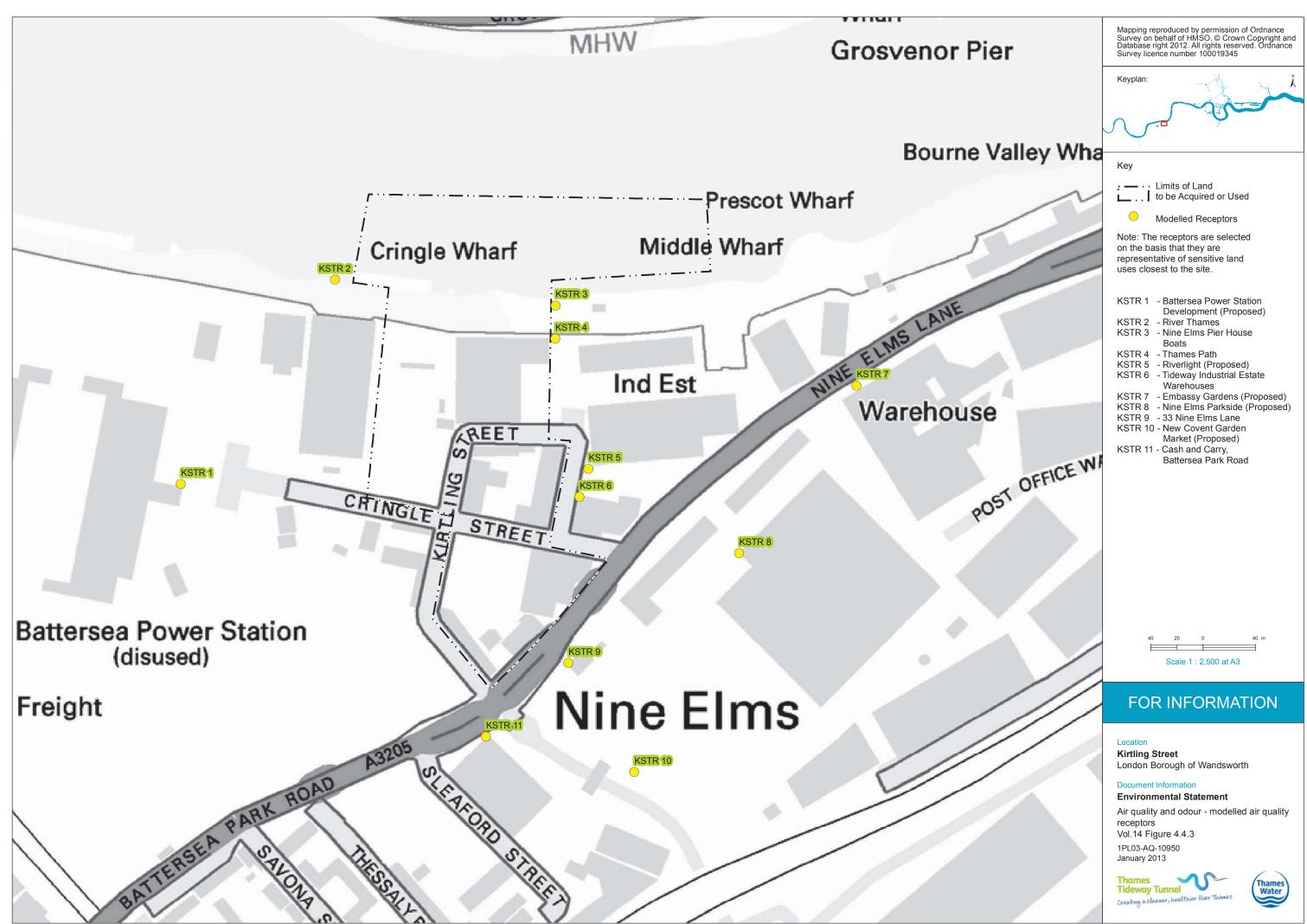






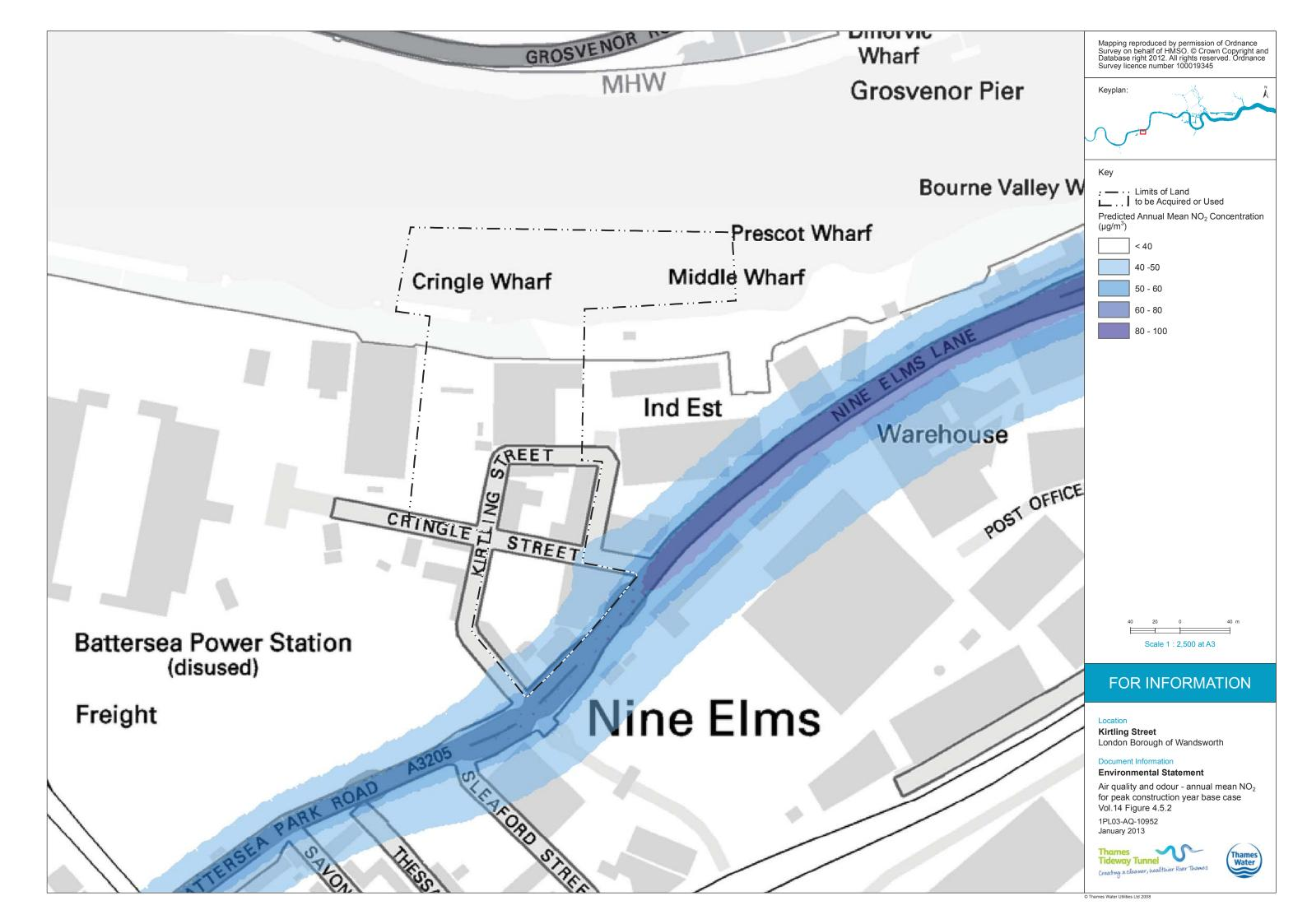


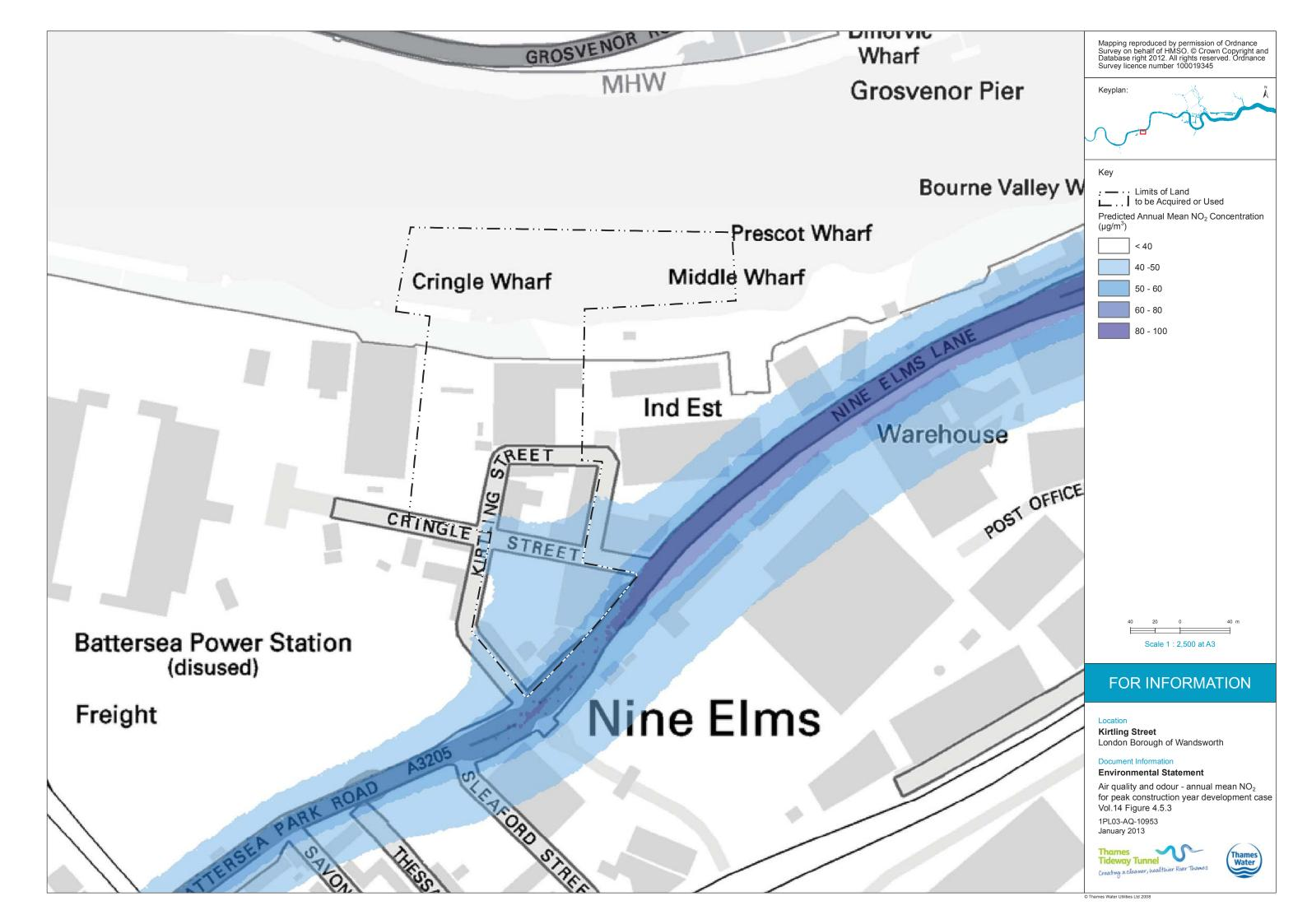


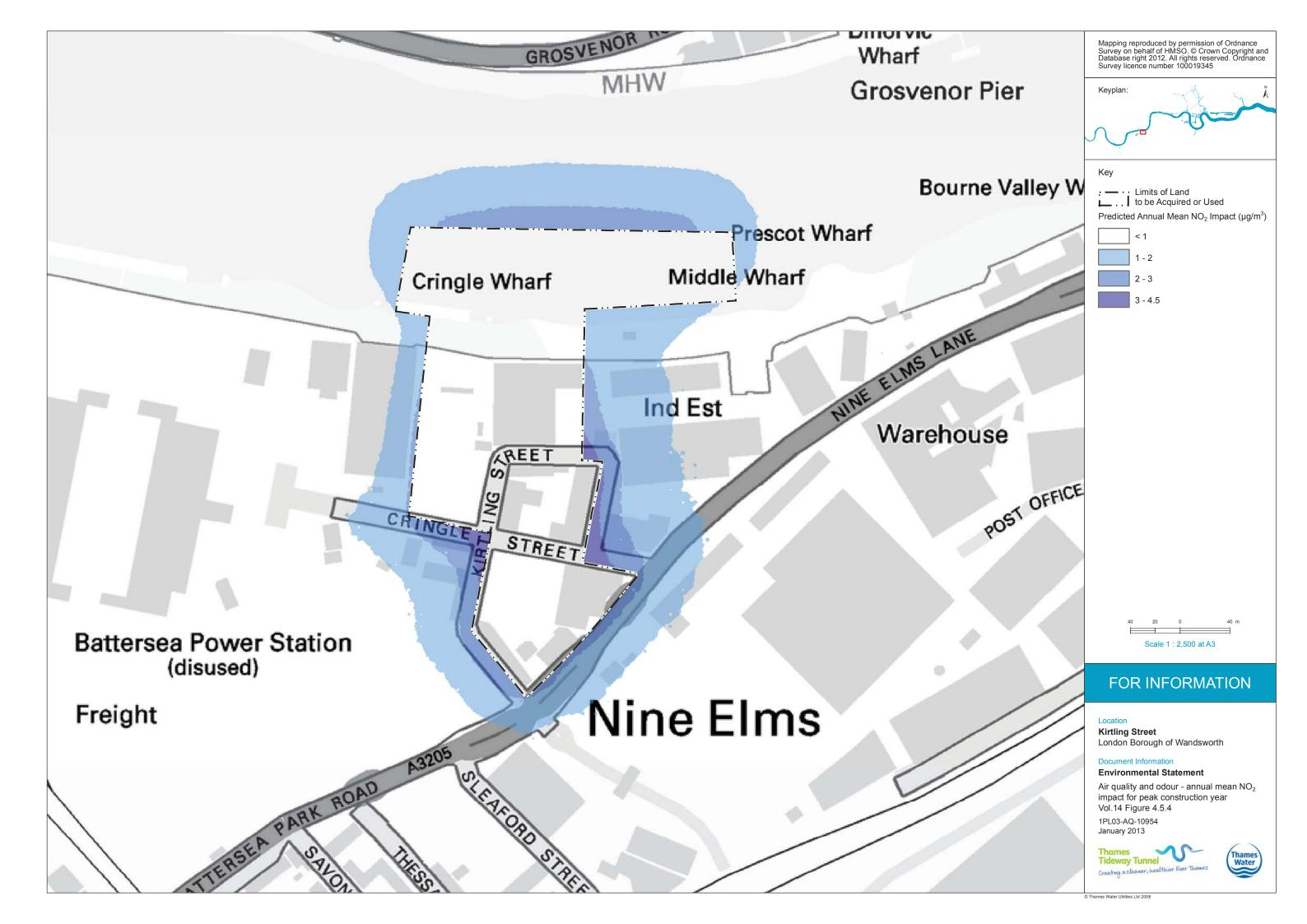


Thames Water Utilities Ltd 2008

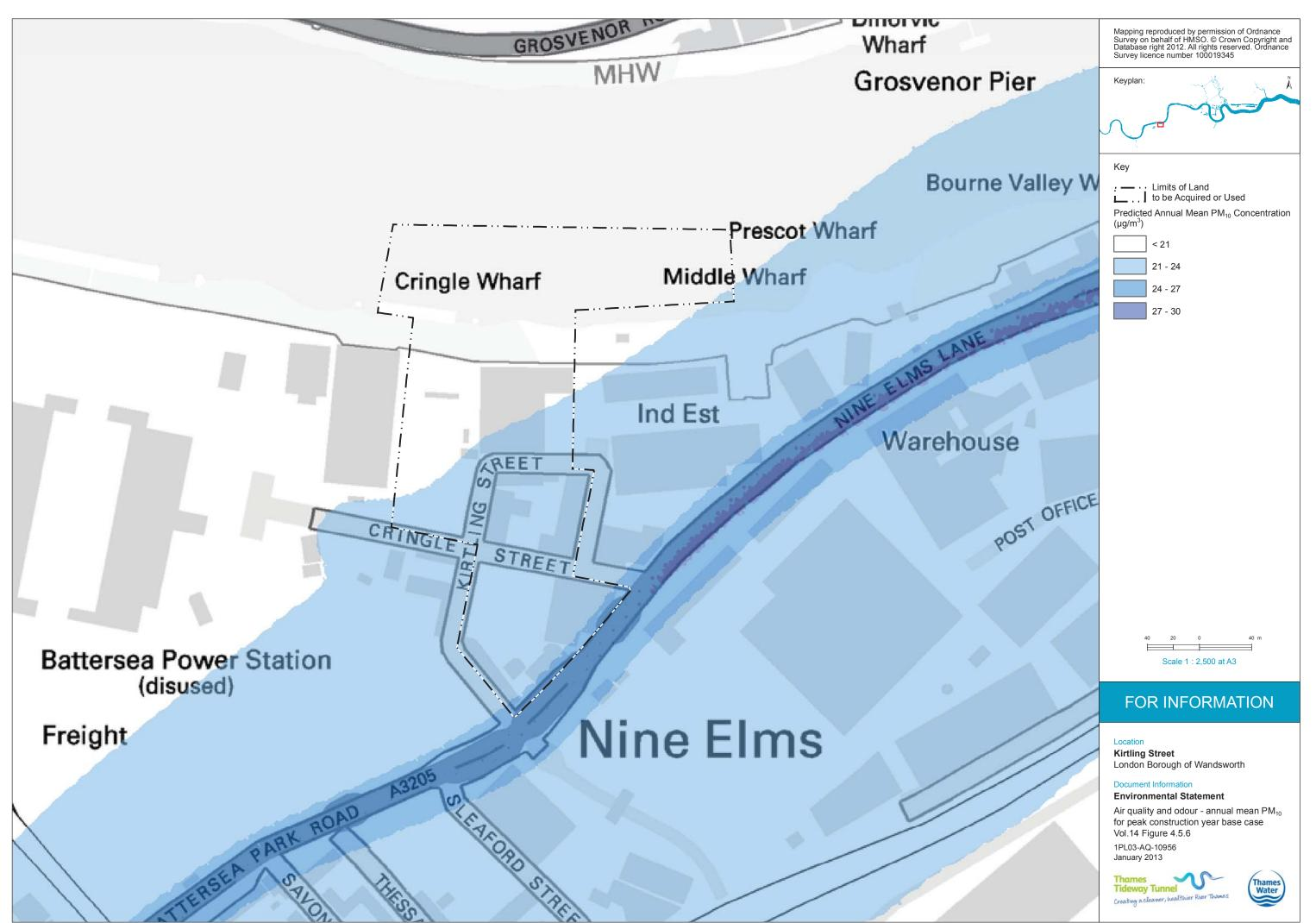


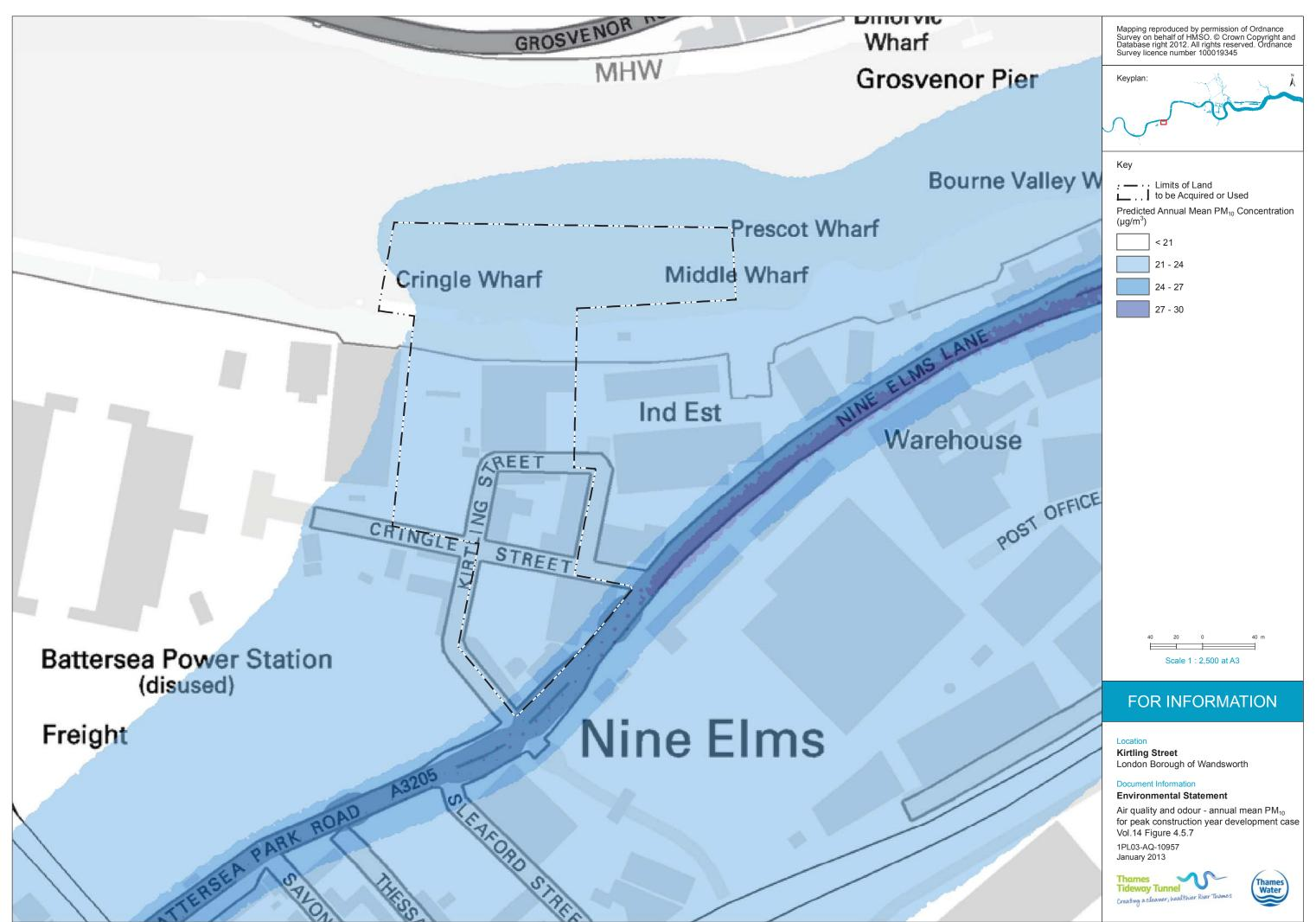


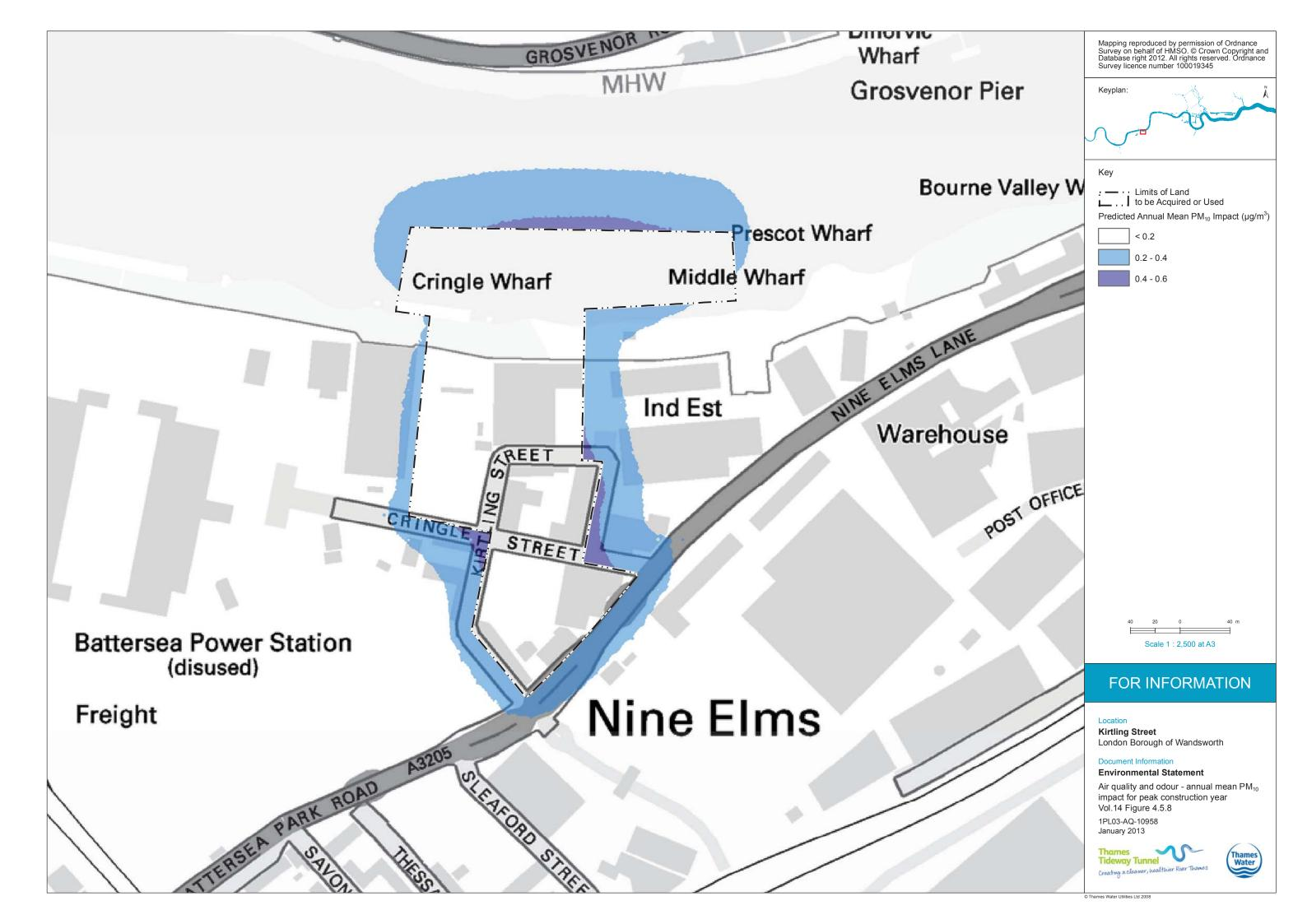


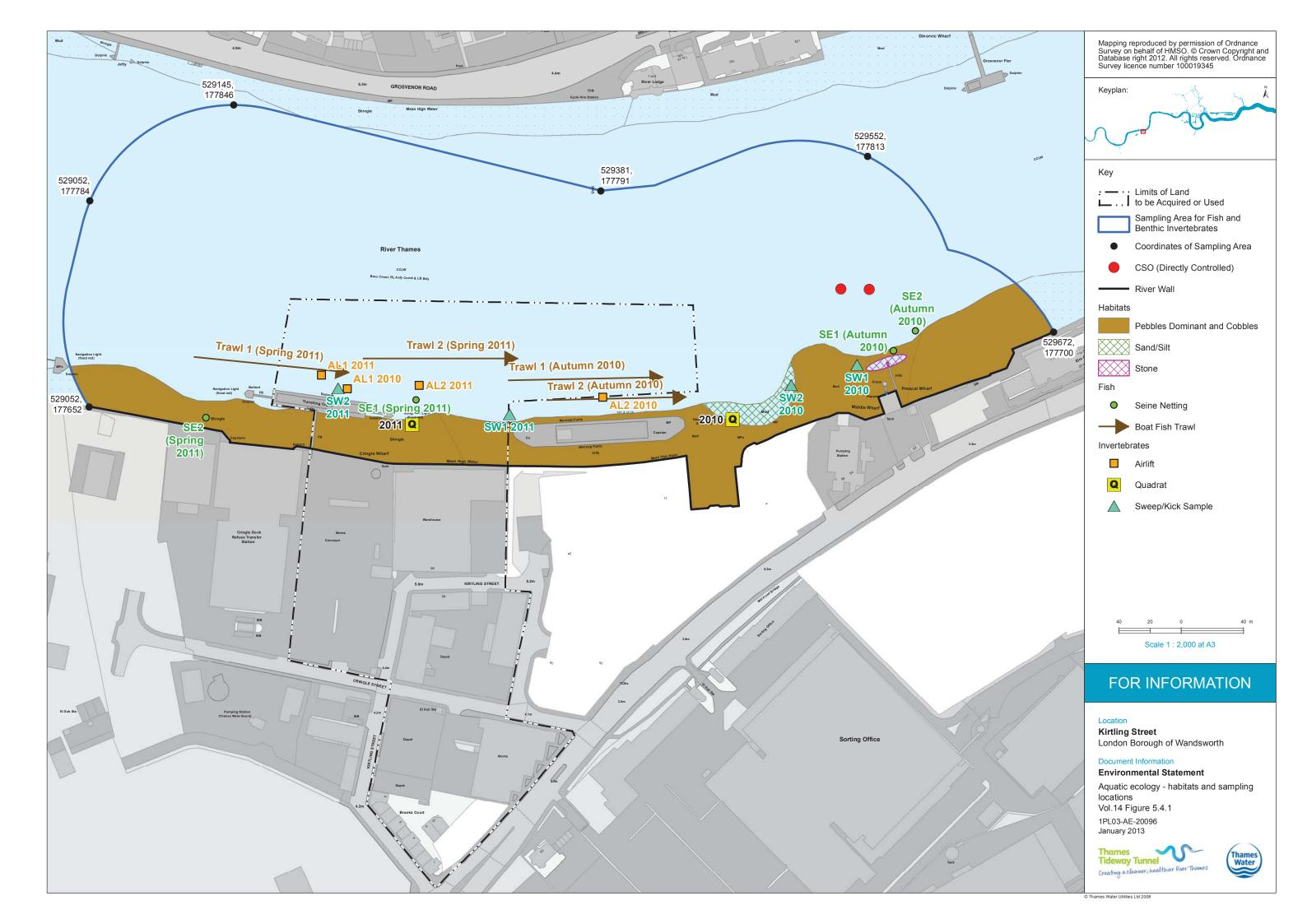




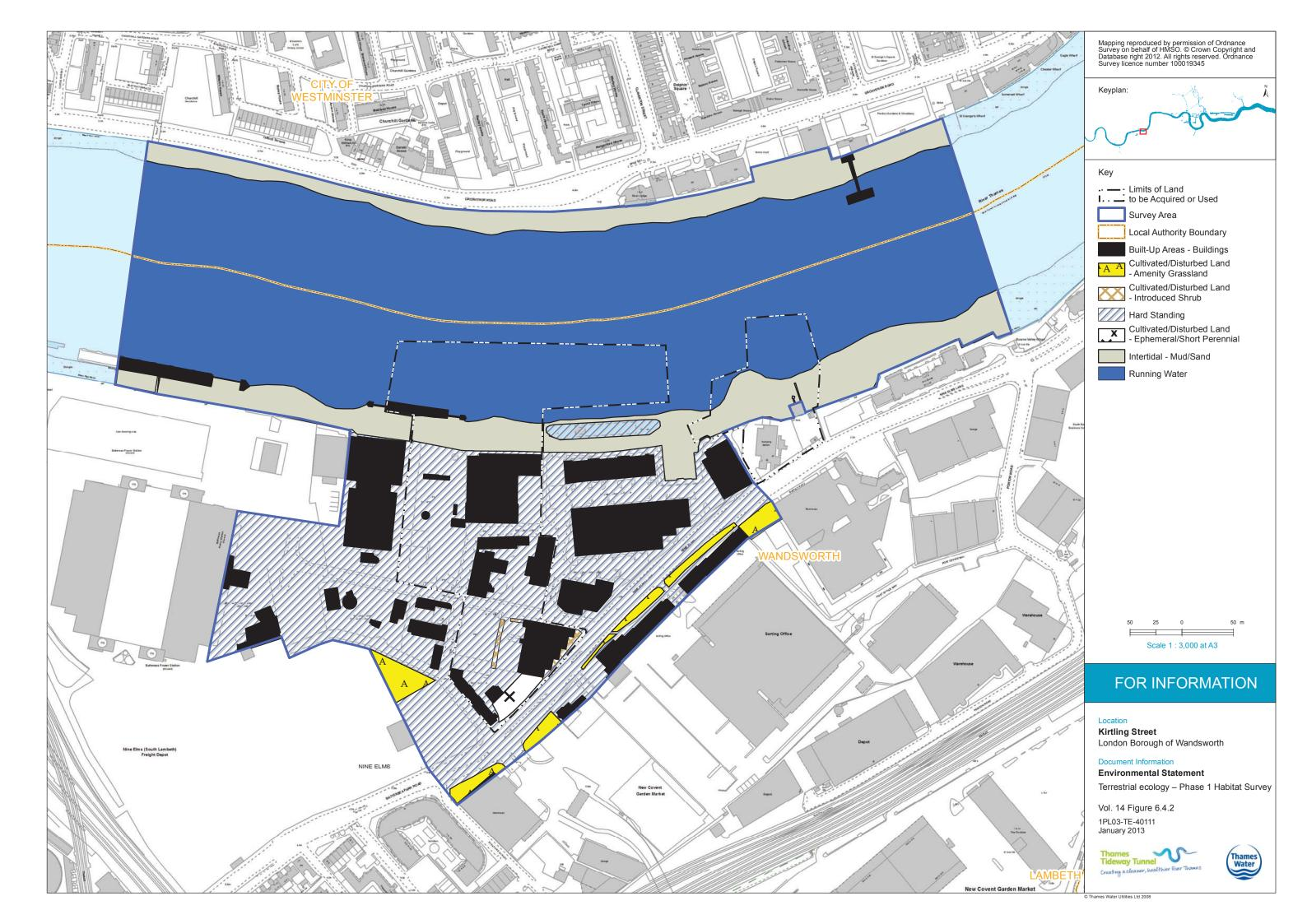


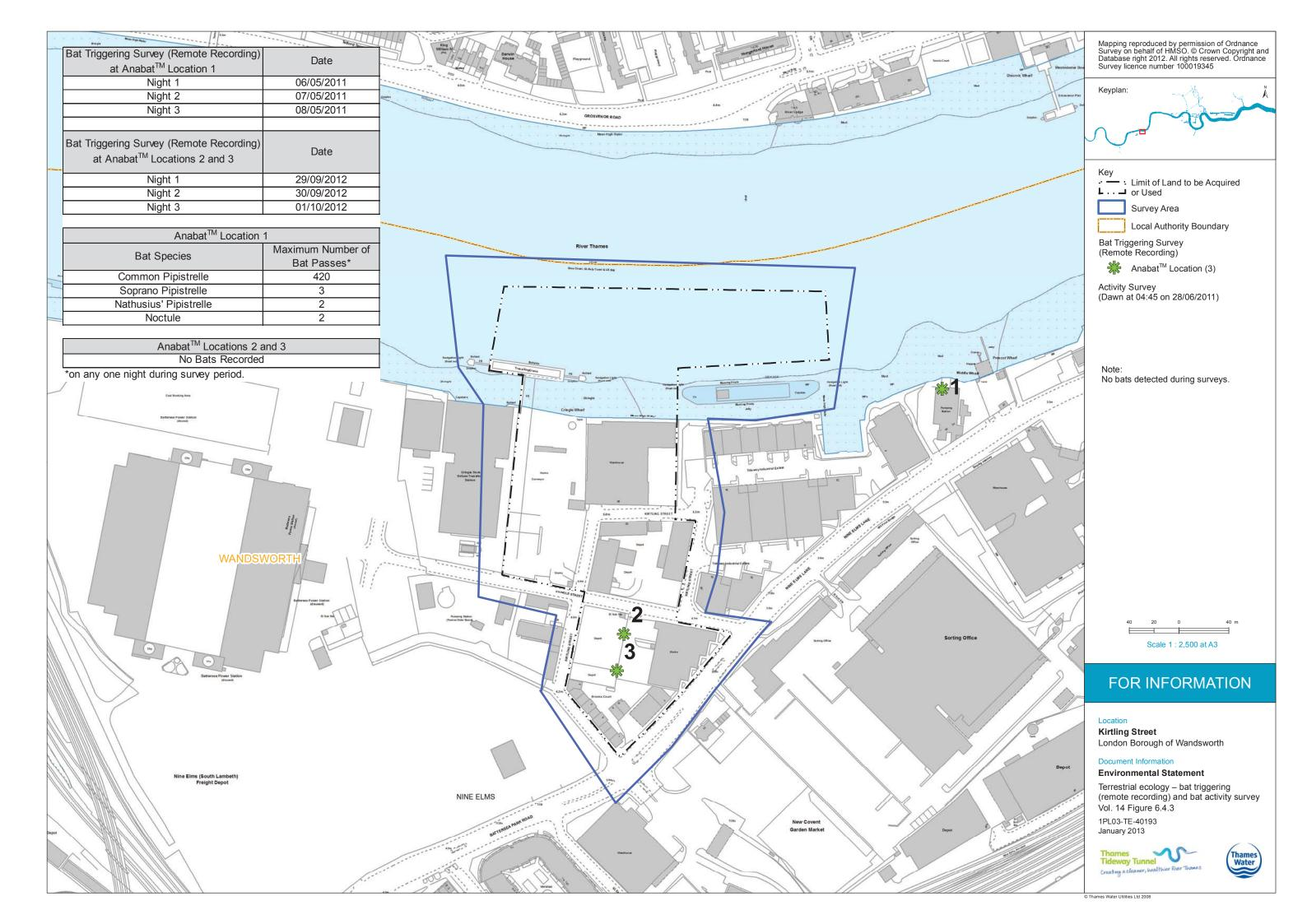


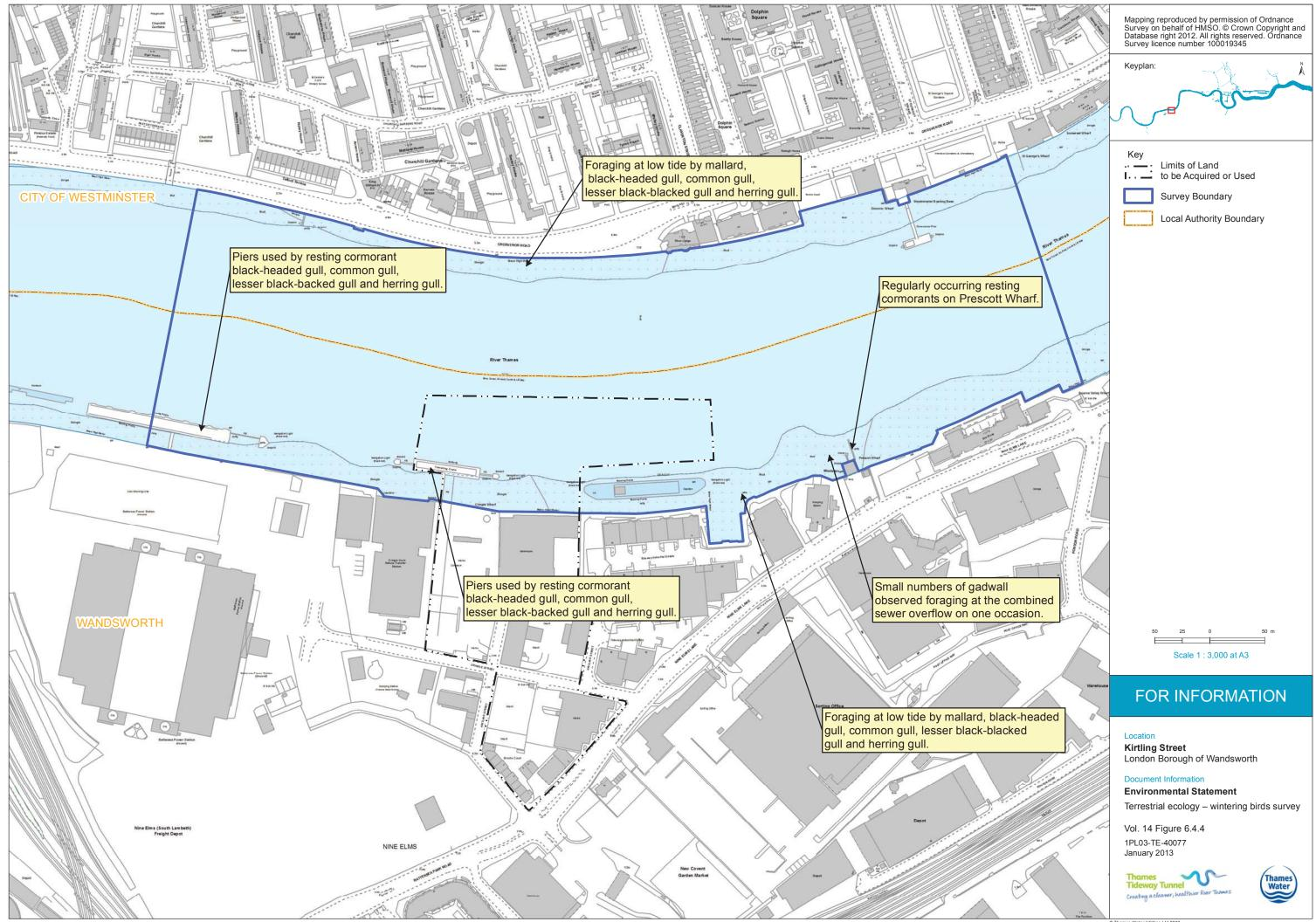




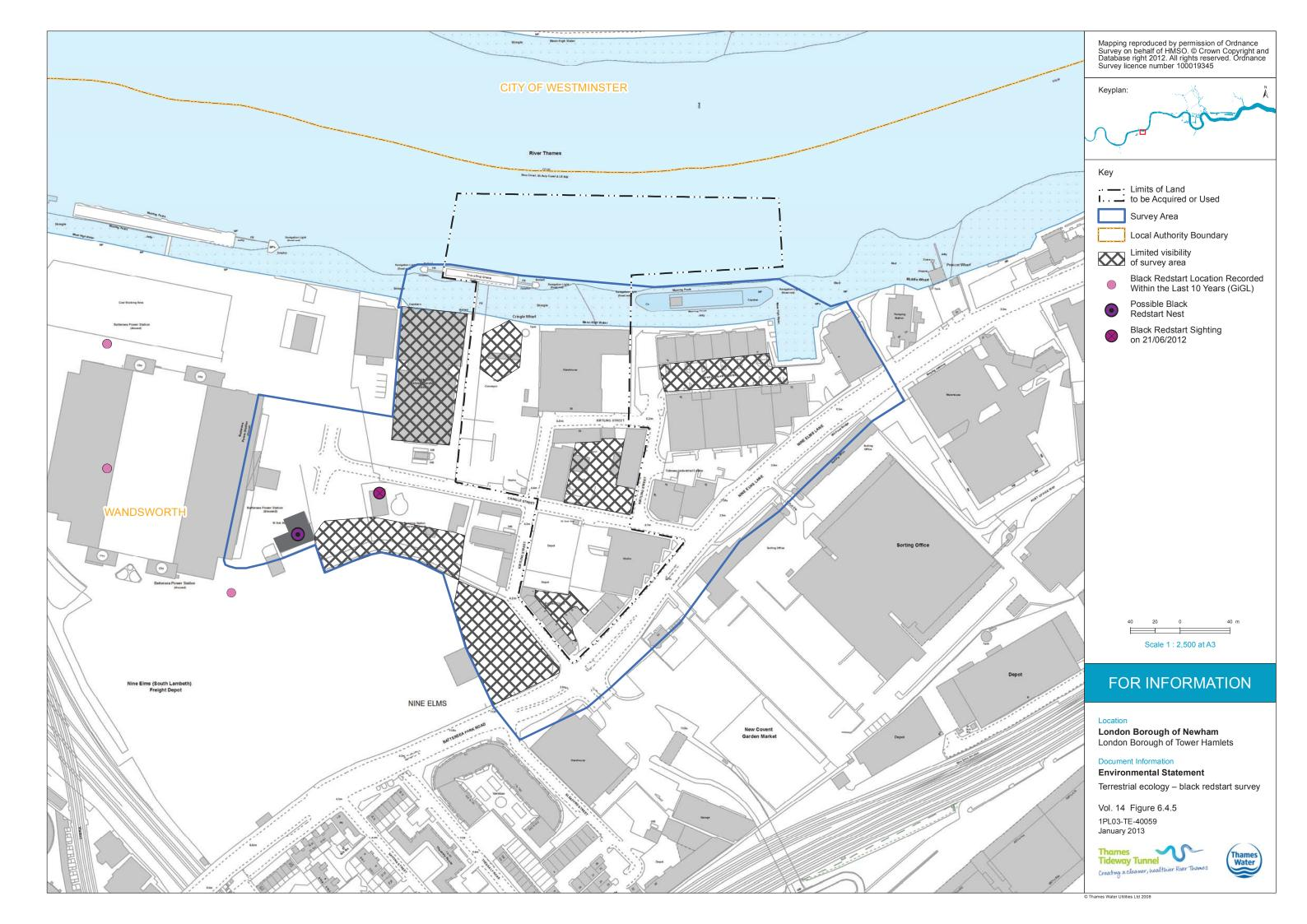


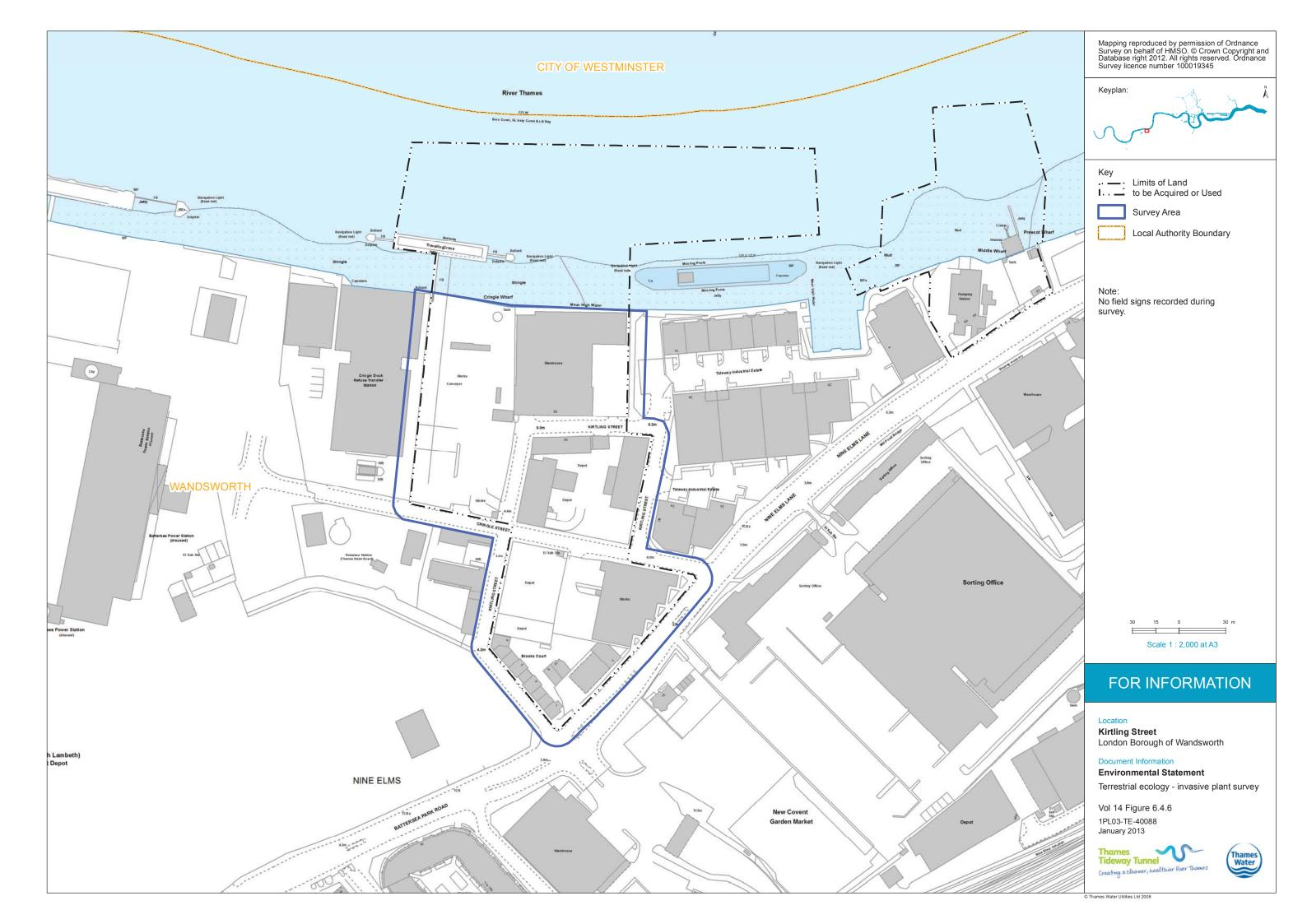


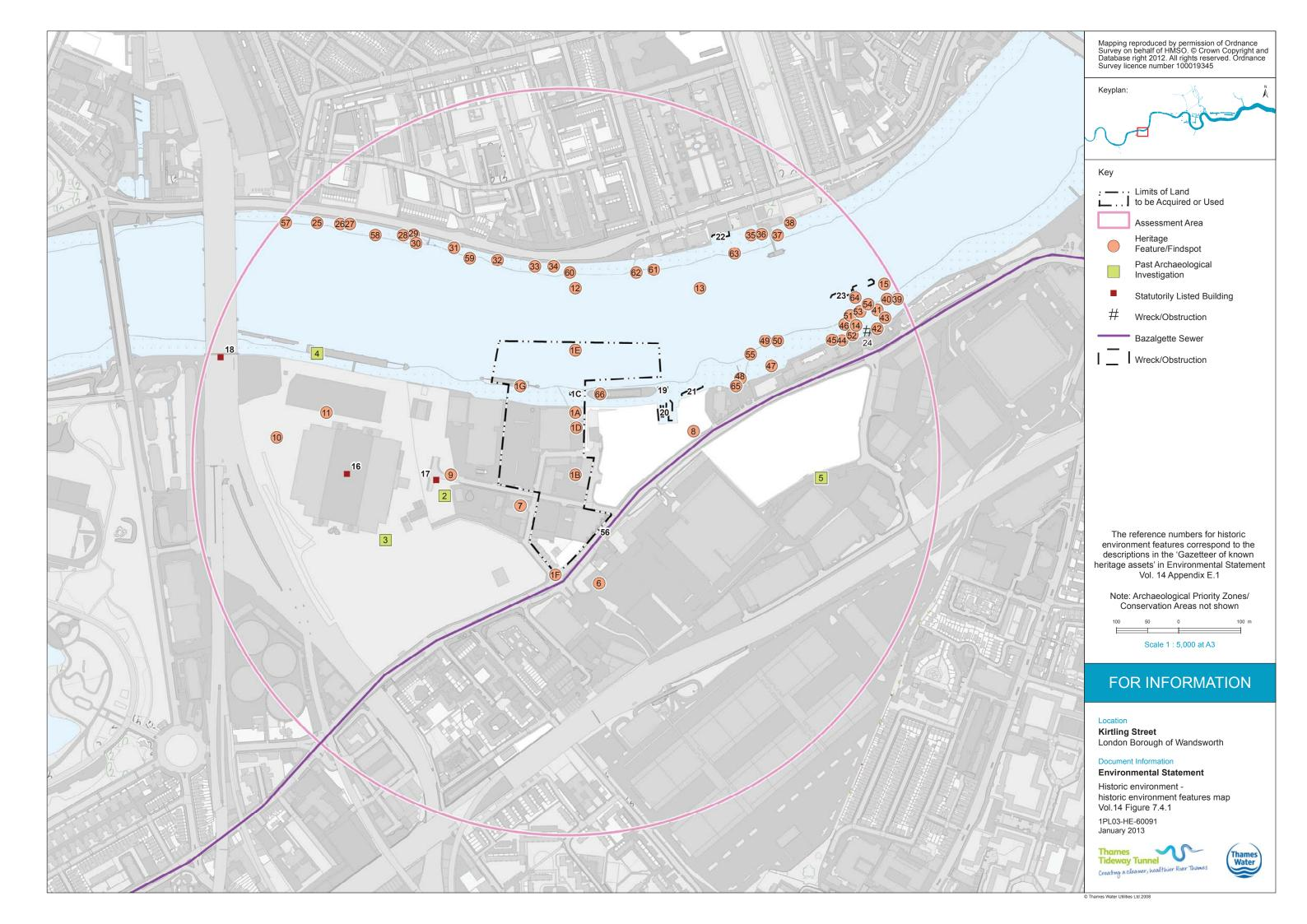


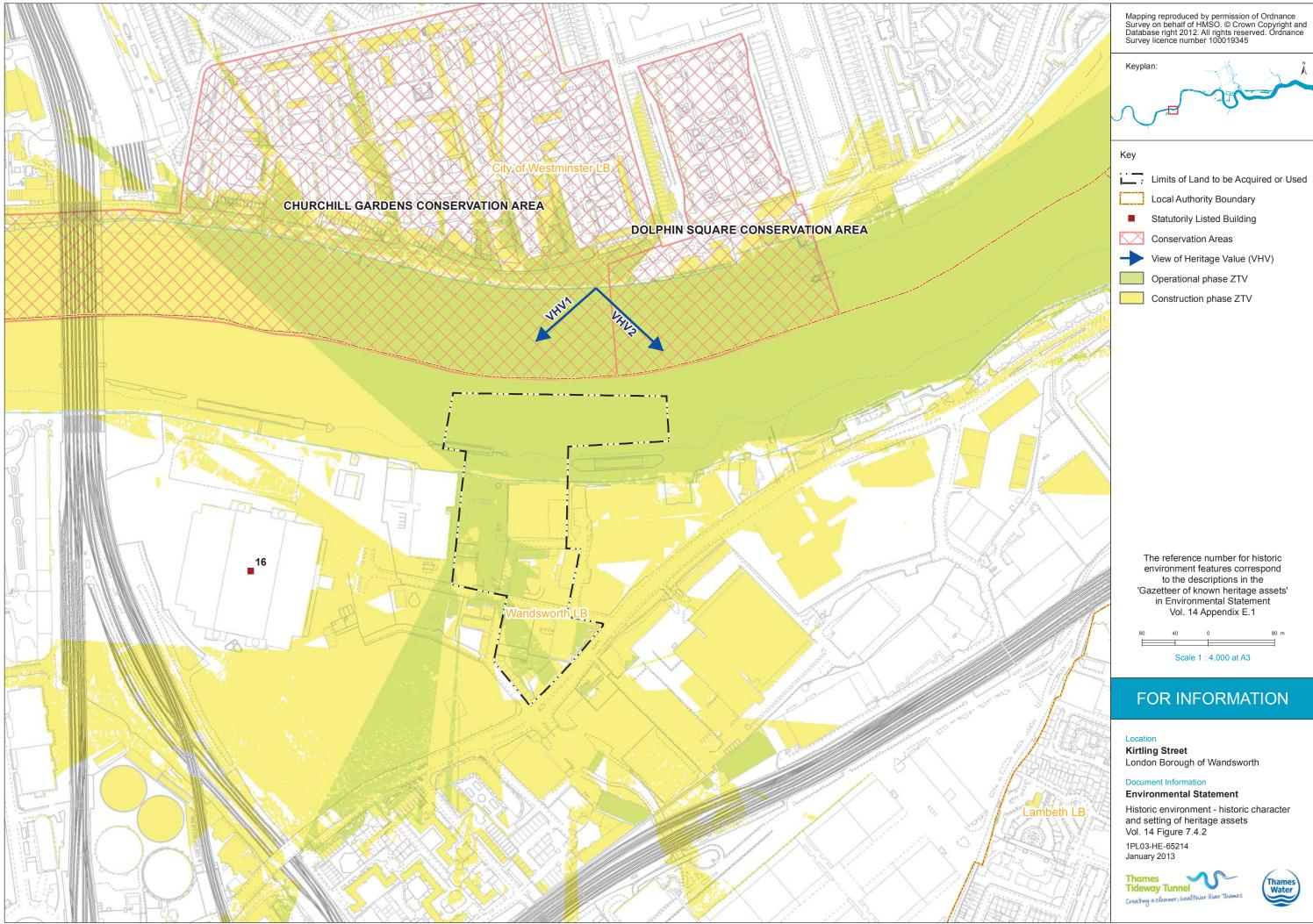


© Thames Water Utilities Ltd 200

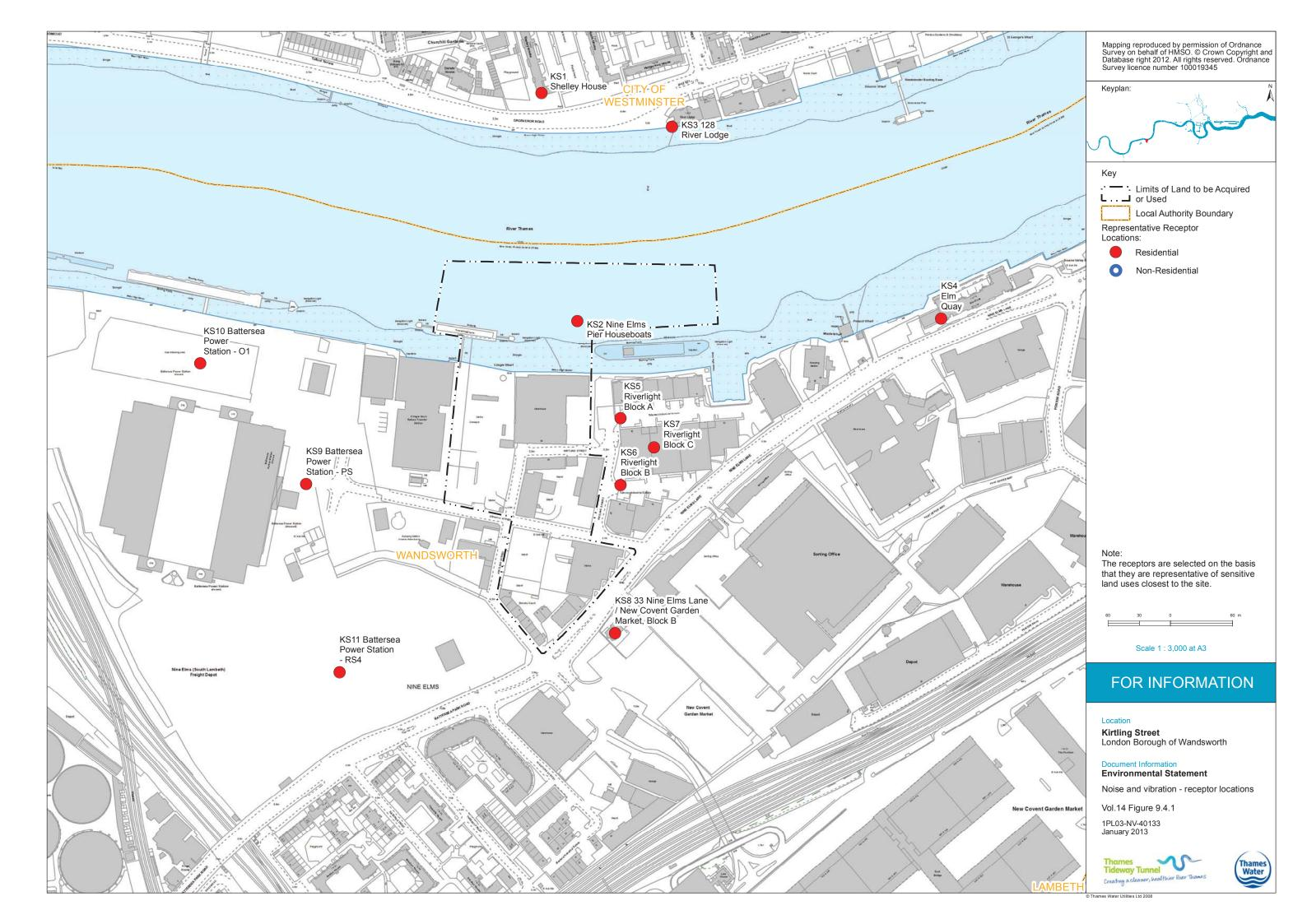


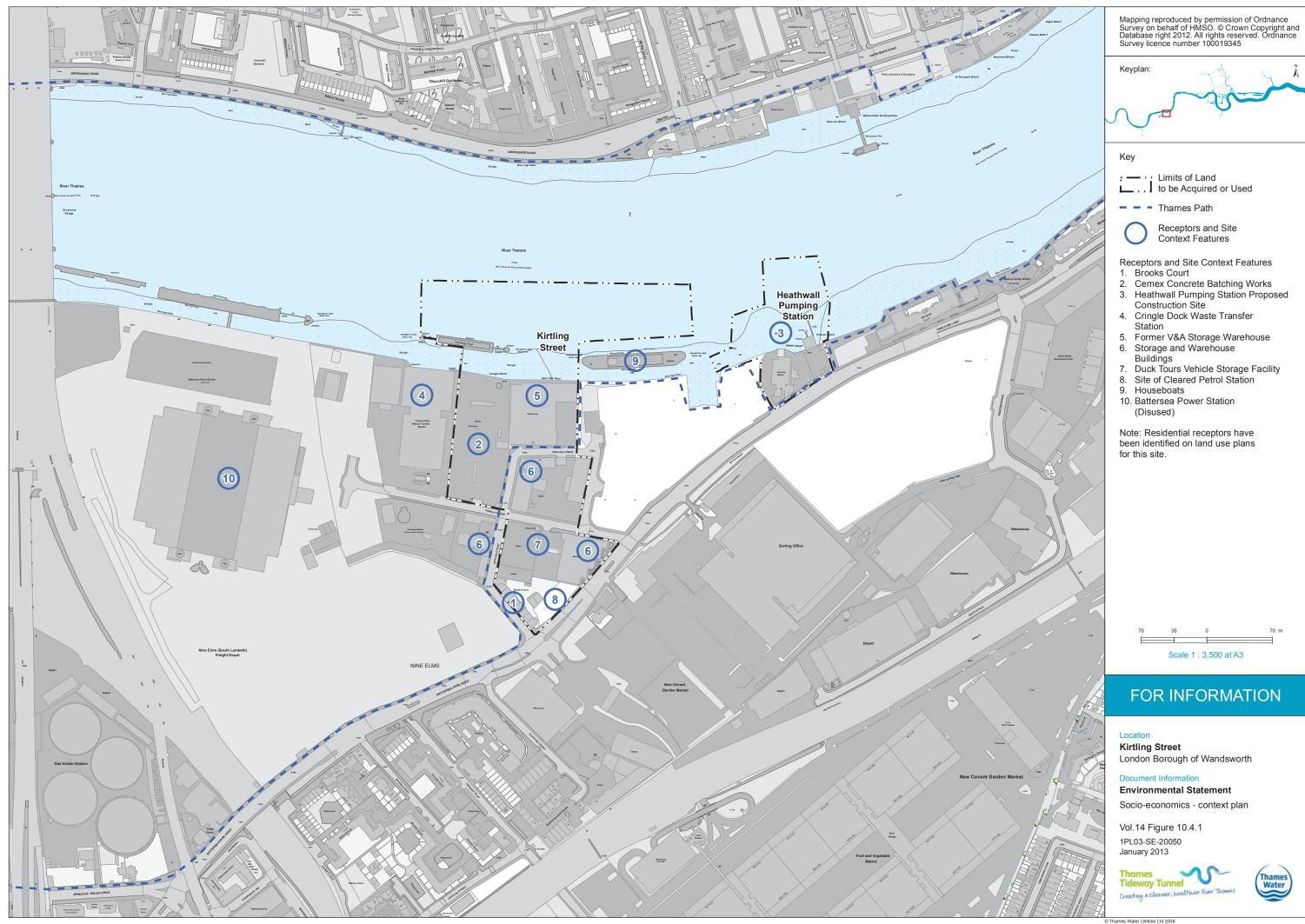


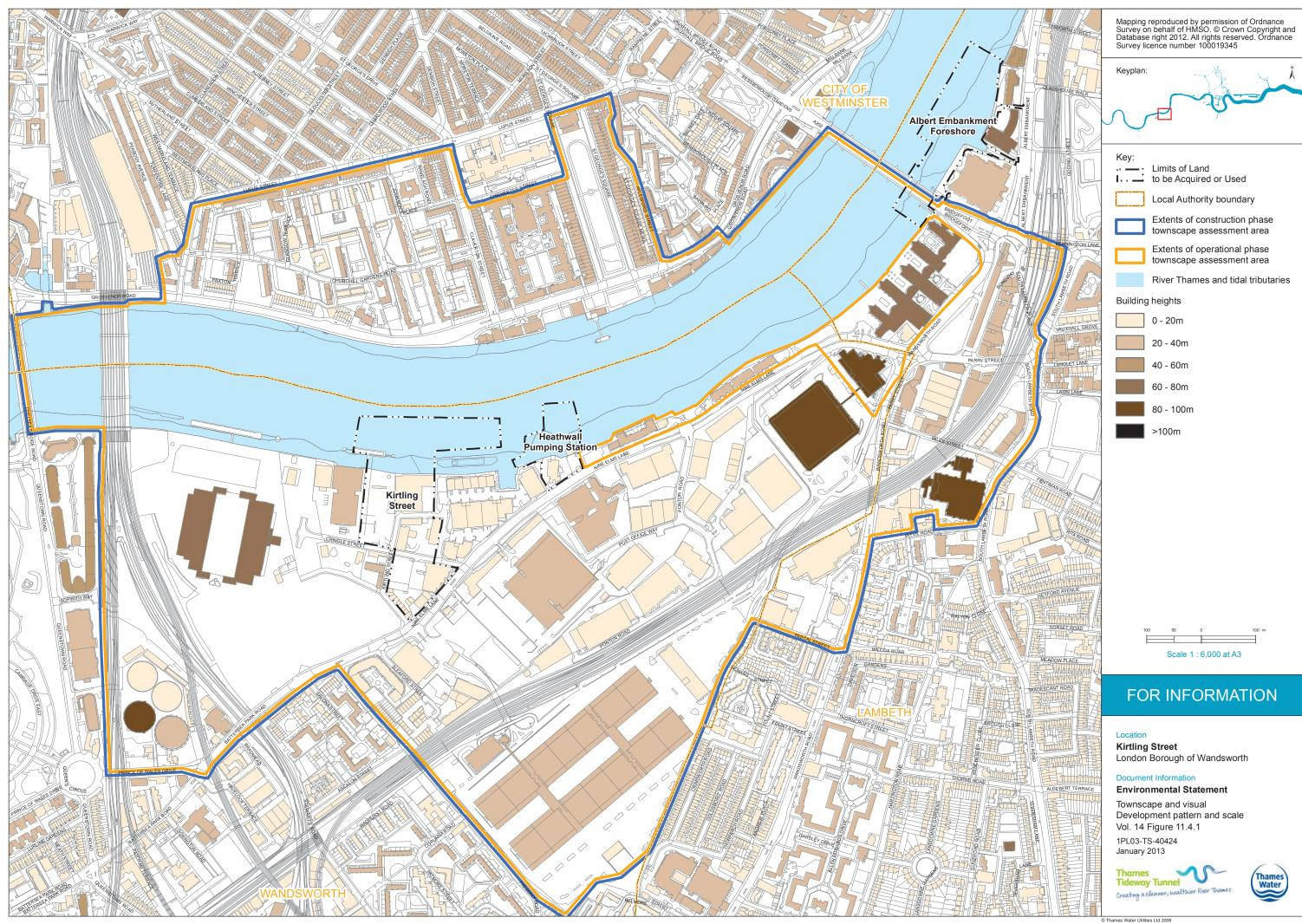


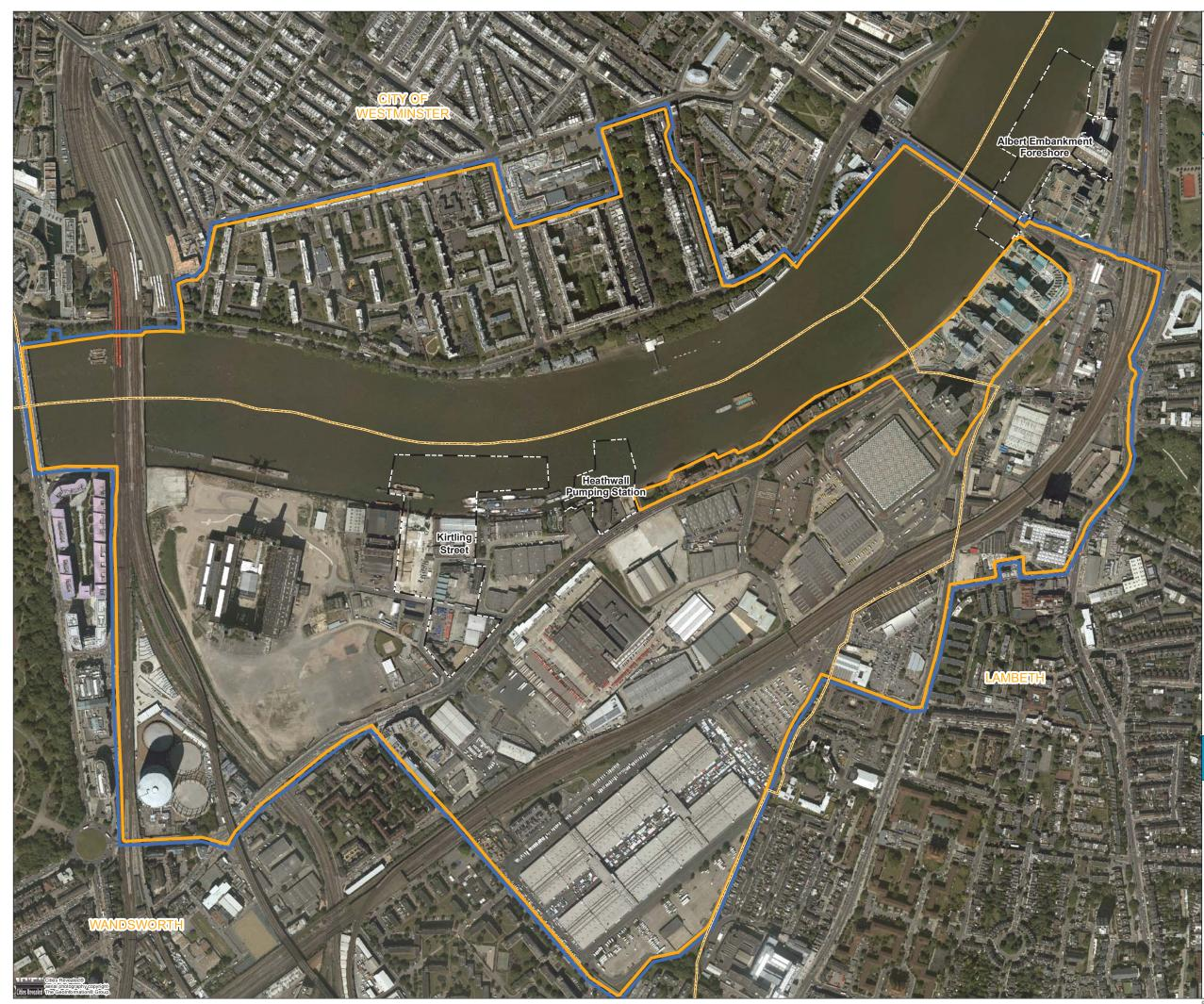


Thames Water Utilities Ltd 2008




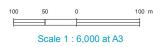






Mapping reproduced by permission of Ordnance Survey on behalf of HMSO. © Crown Copyright and Database right 2012. All rights reserved. Ordnance Survey licence number 100019345





FOR INFORMATION

Location Kirtling Street London Borough of Wandsworth

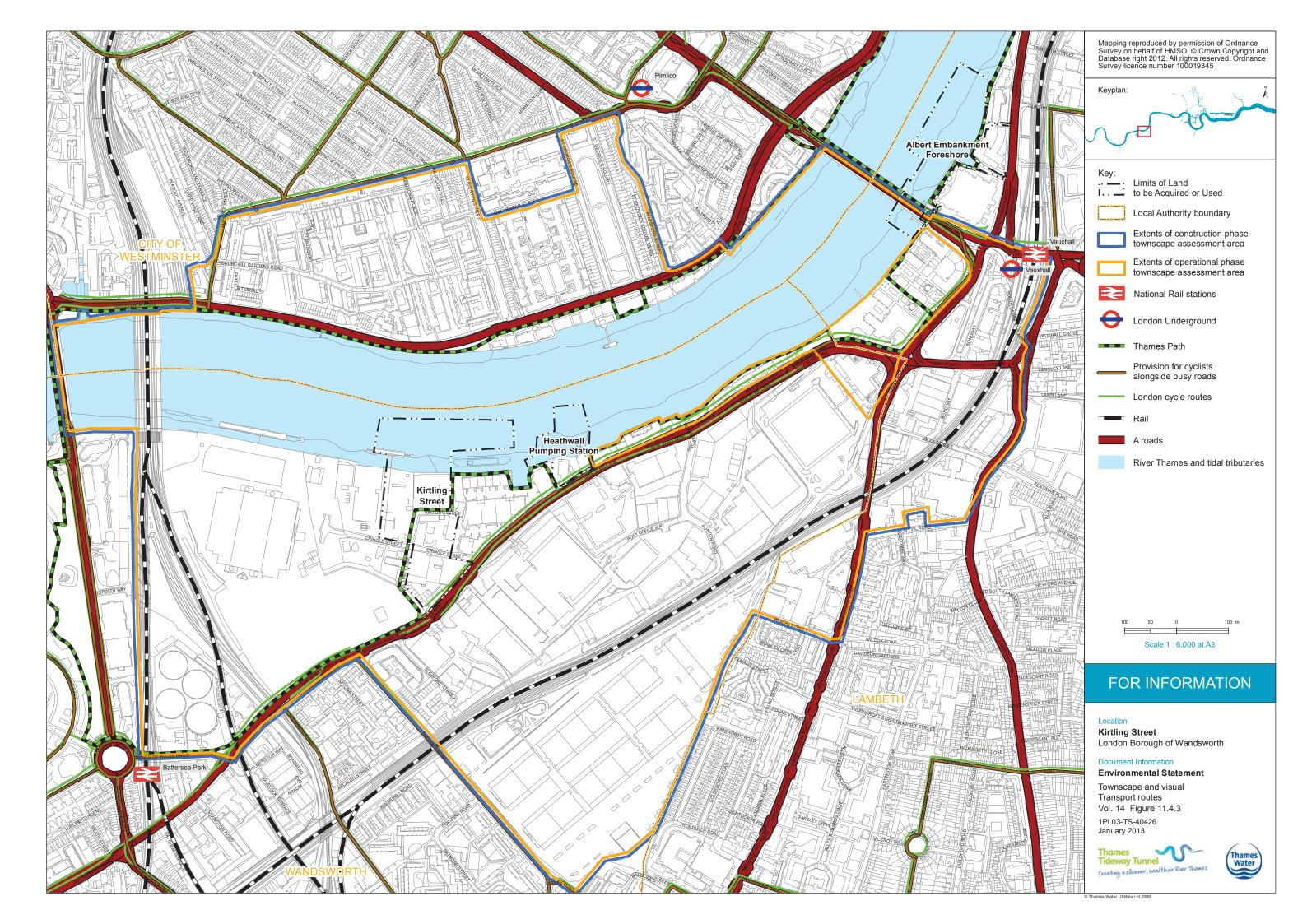
Document Information

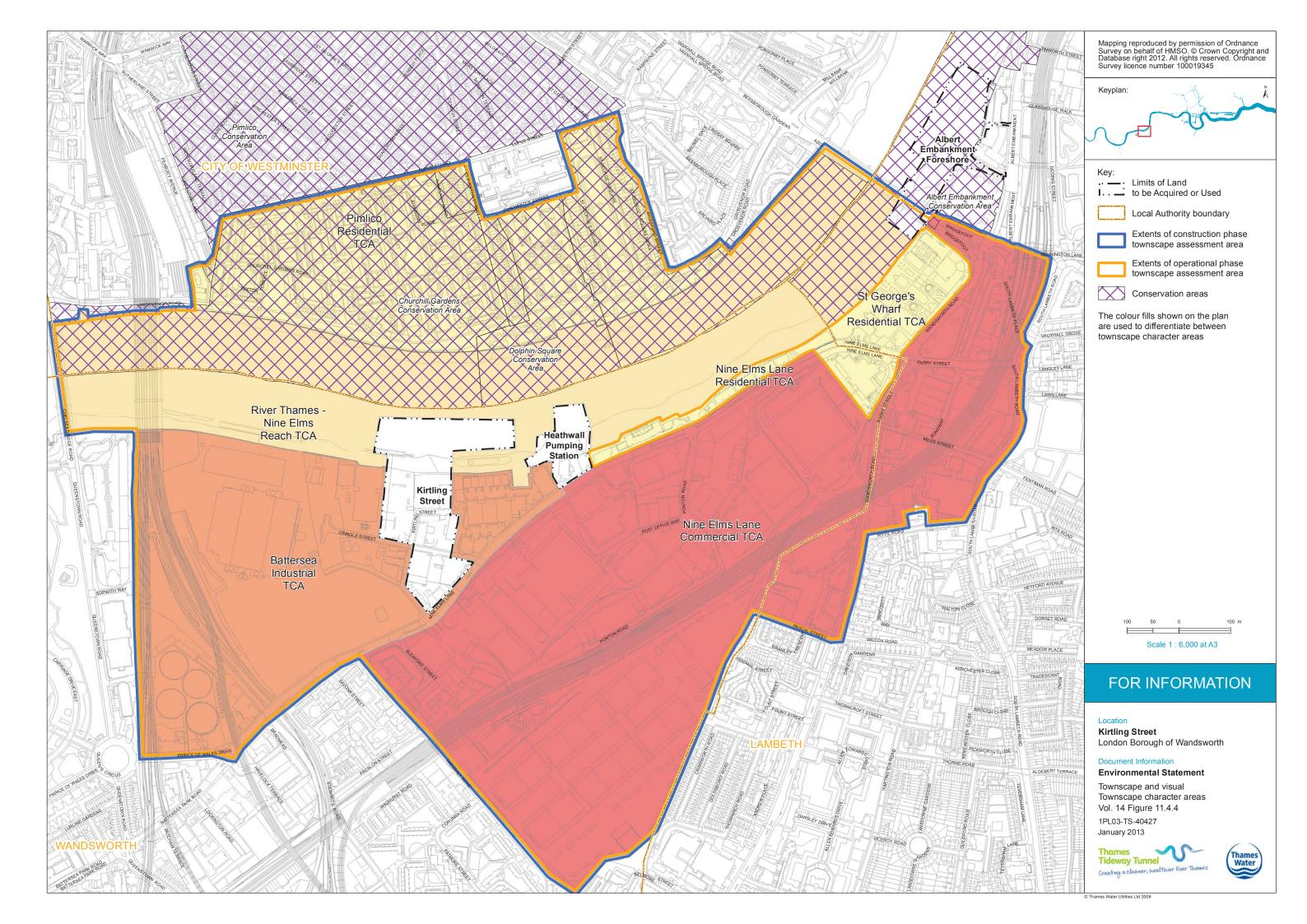
Environmental Statement

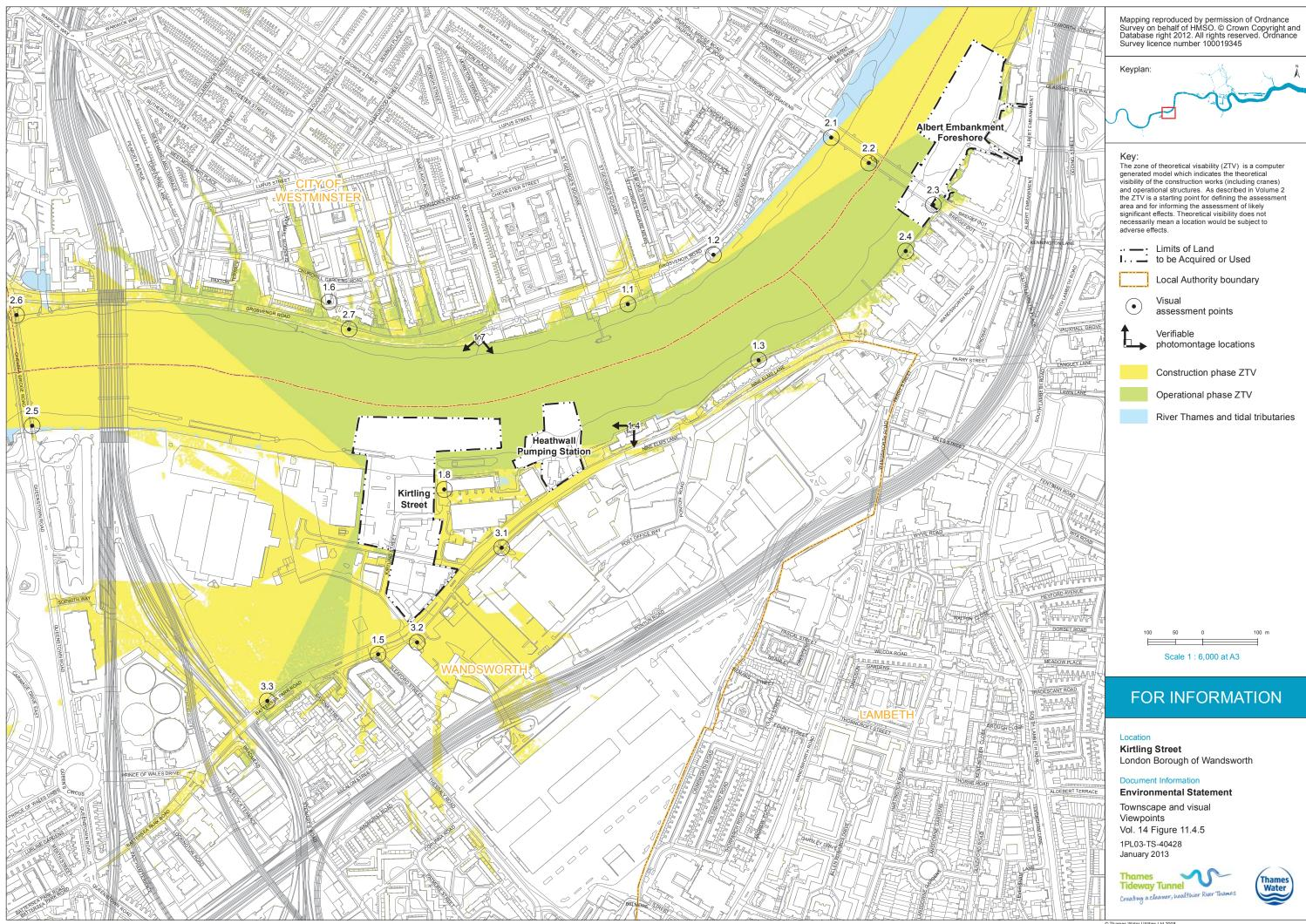
Townscape and visual Aerial photo showing pattern of vegetation Vol. 14 Figure 11.4.2 1PL03-TS-40425 January 2013







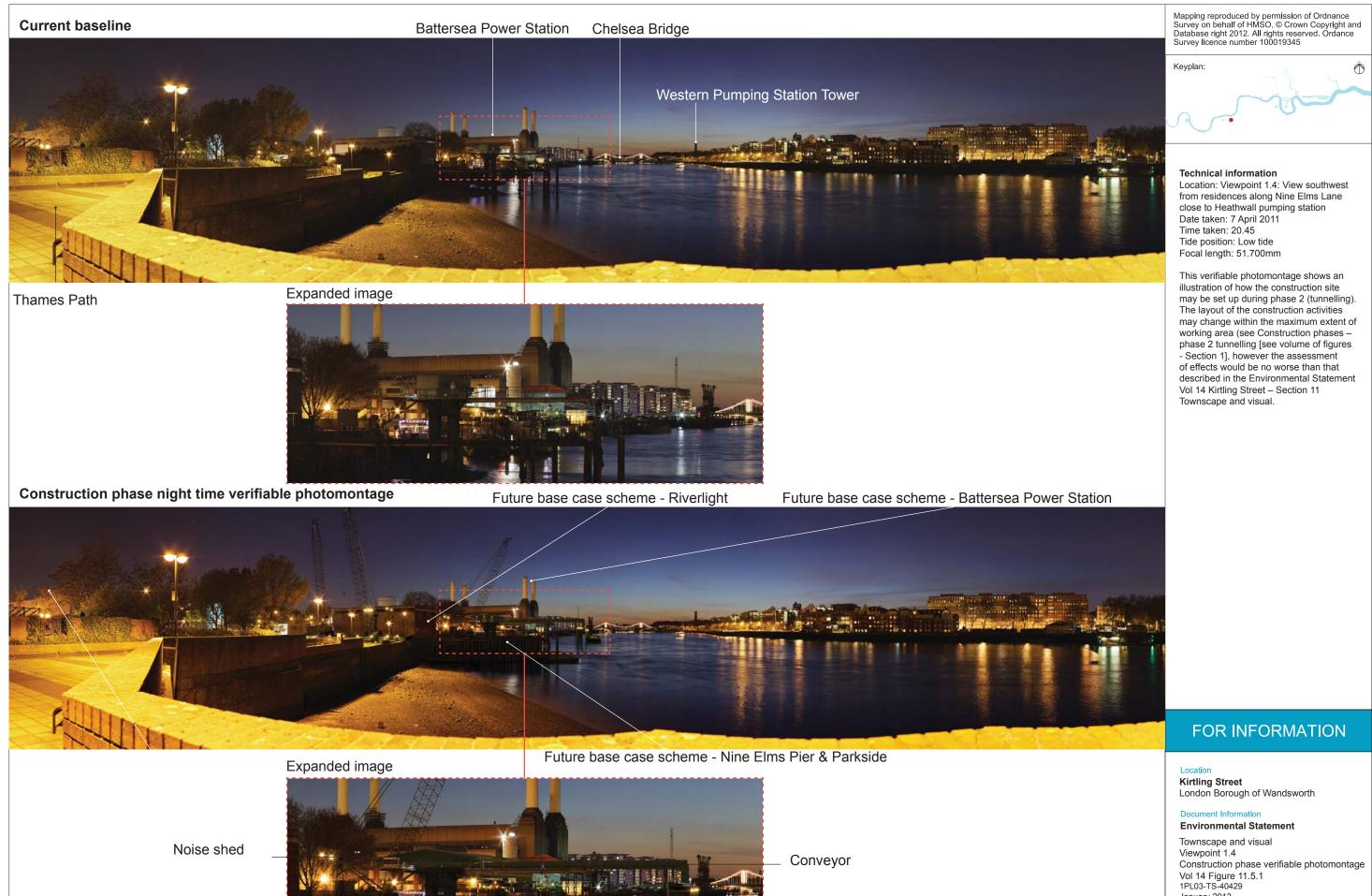




Thame Water

100 m


C Thames Water Utilities Ltd 2008




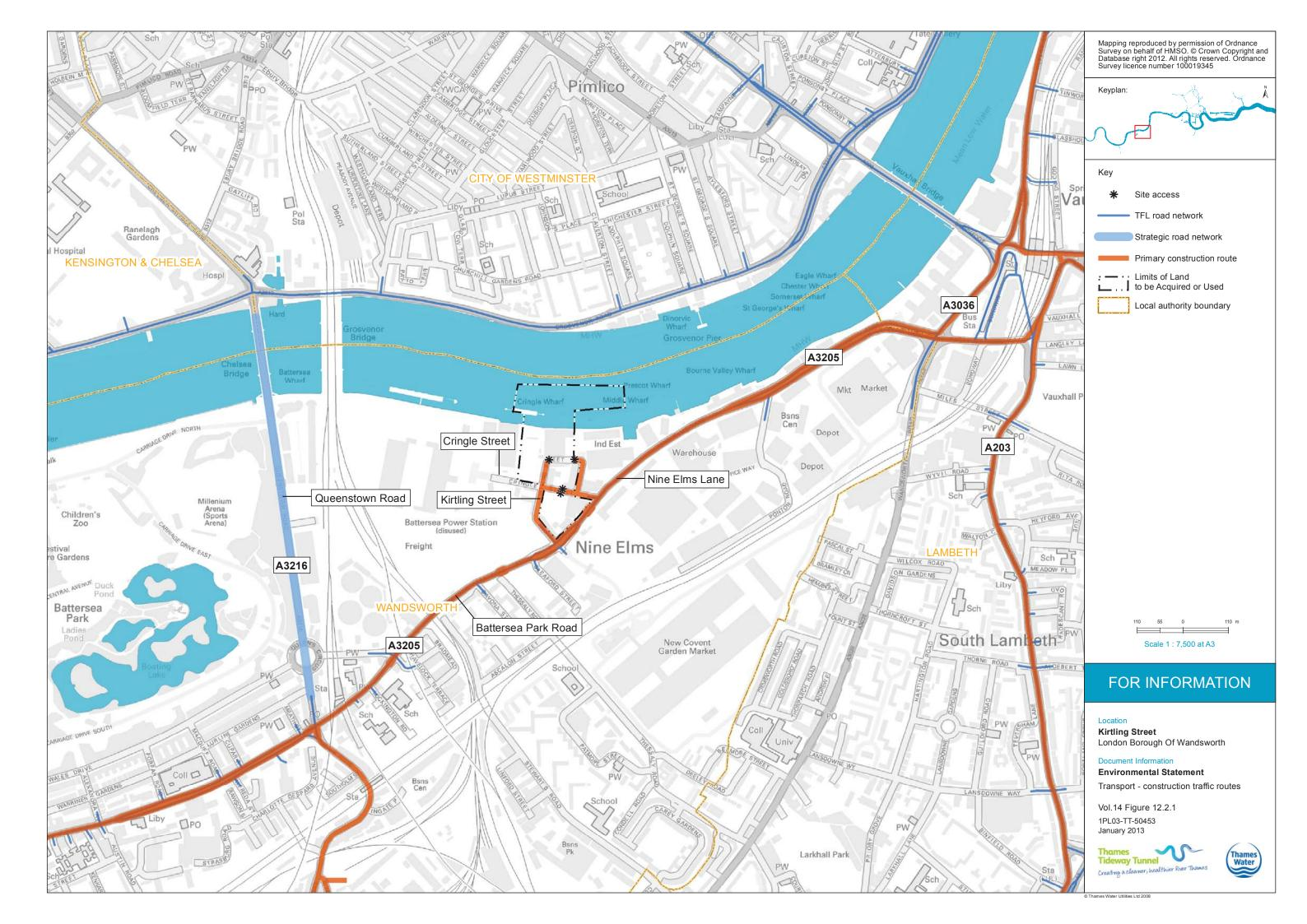
Barges at jetty with lighting to enable 24 hour working as required

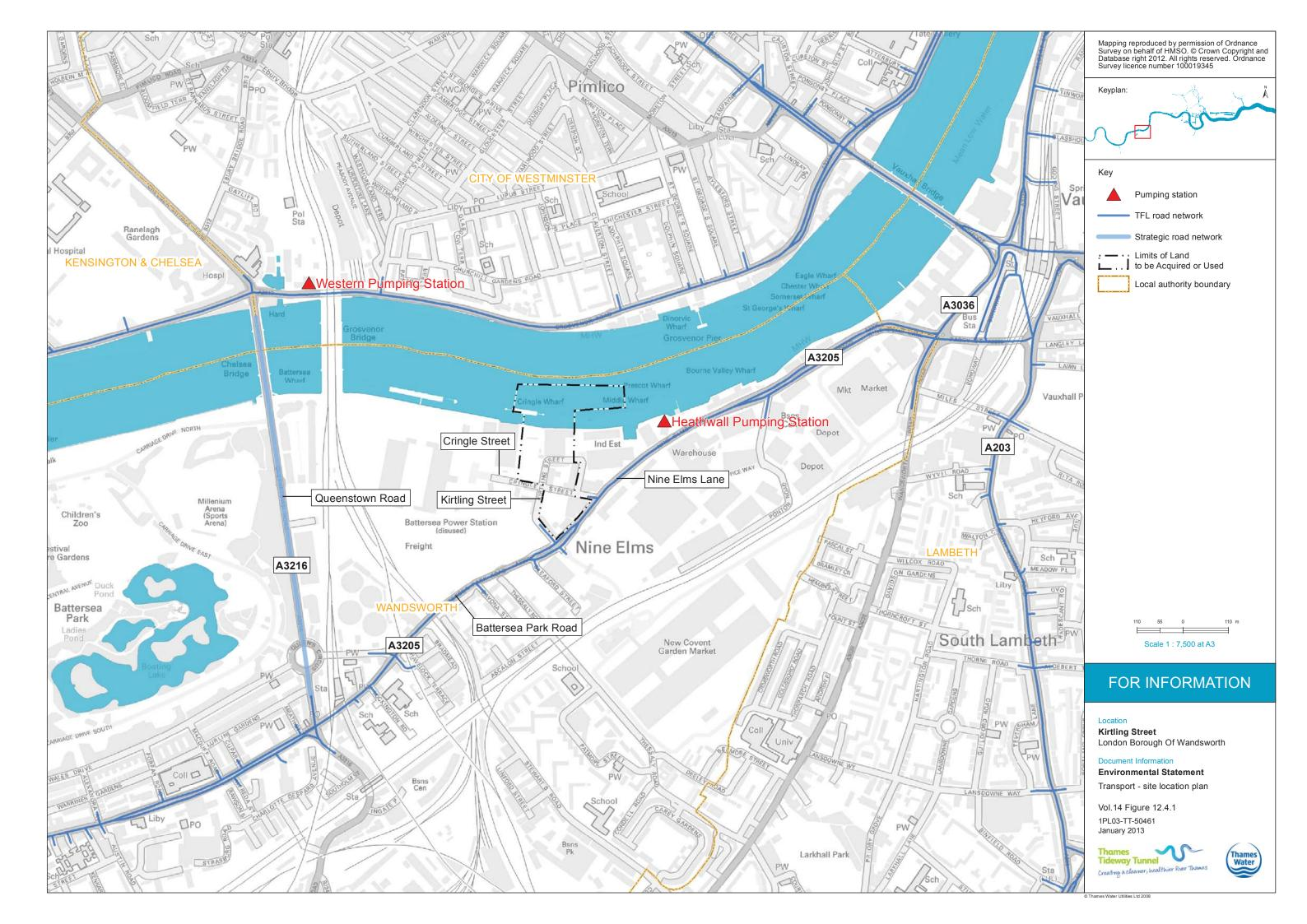
January 2013

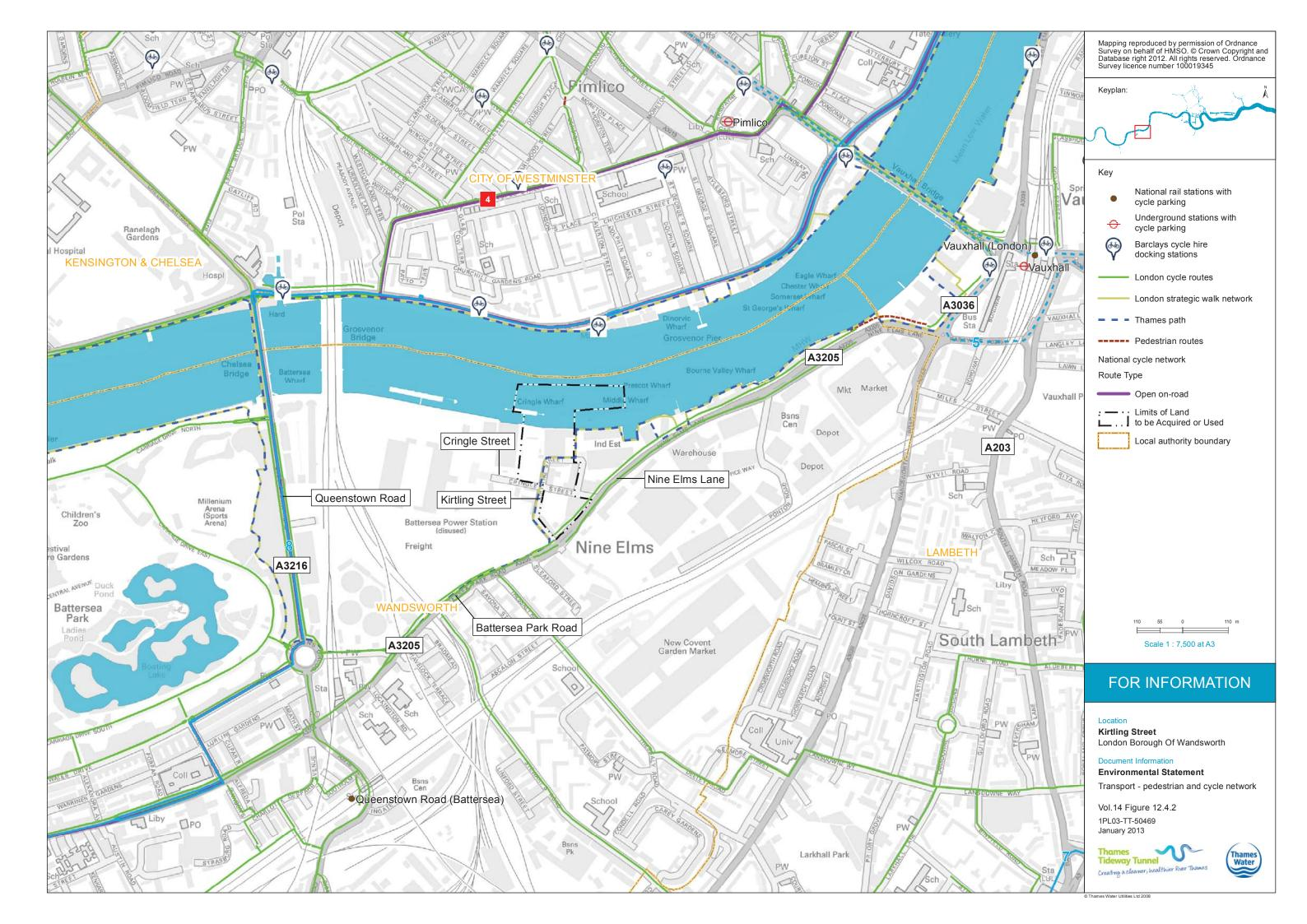


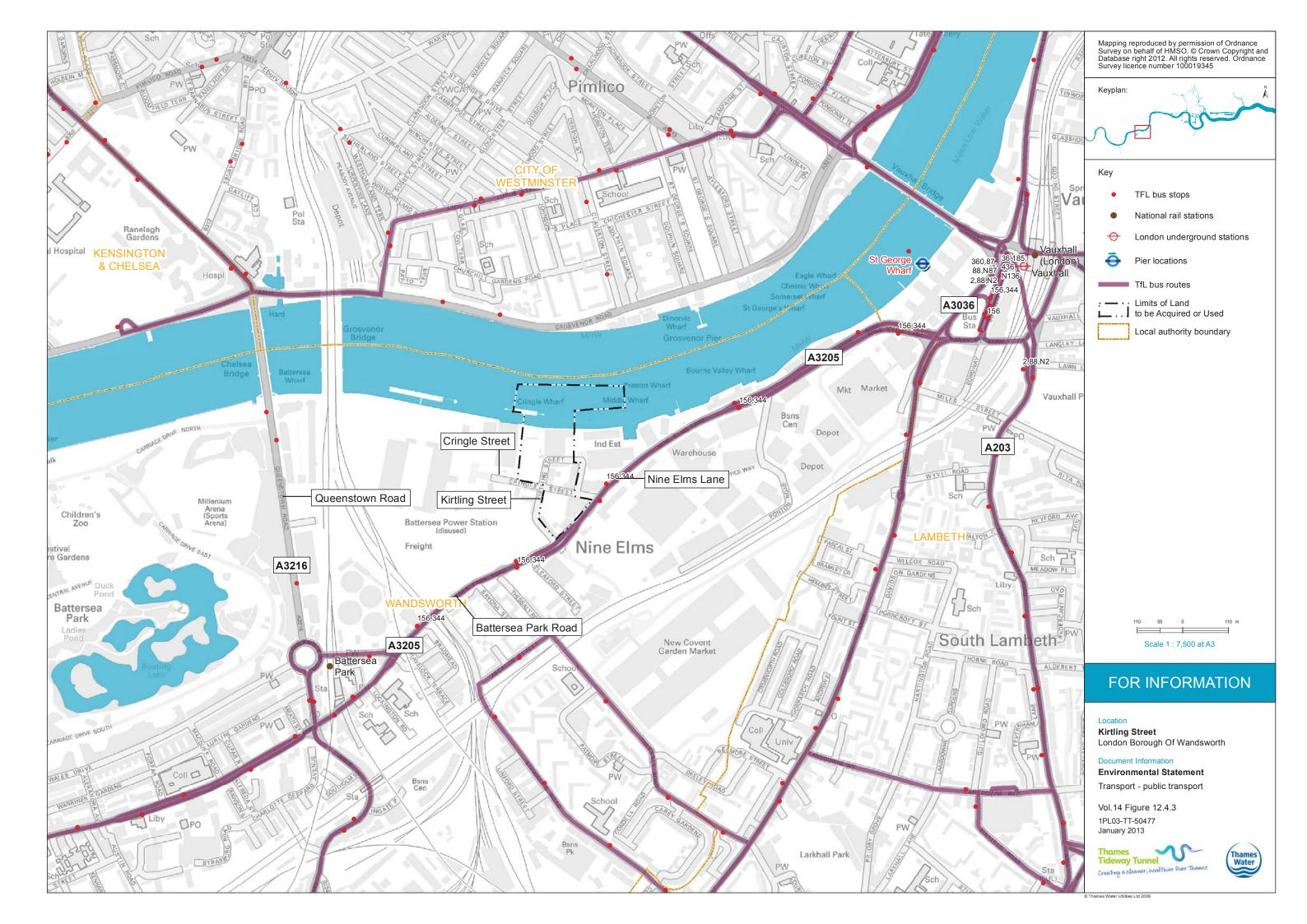


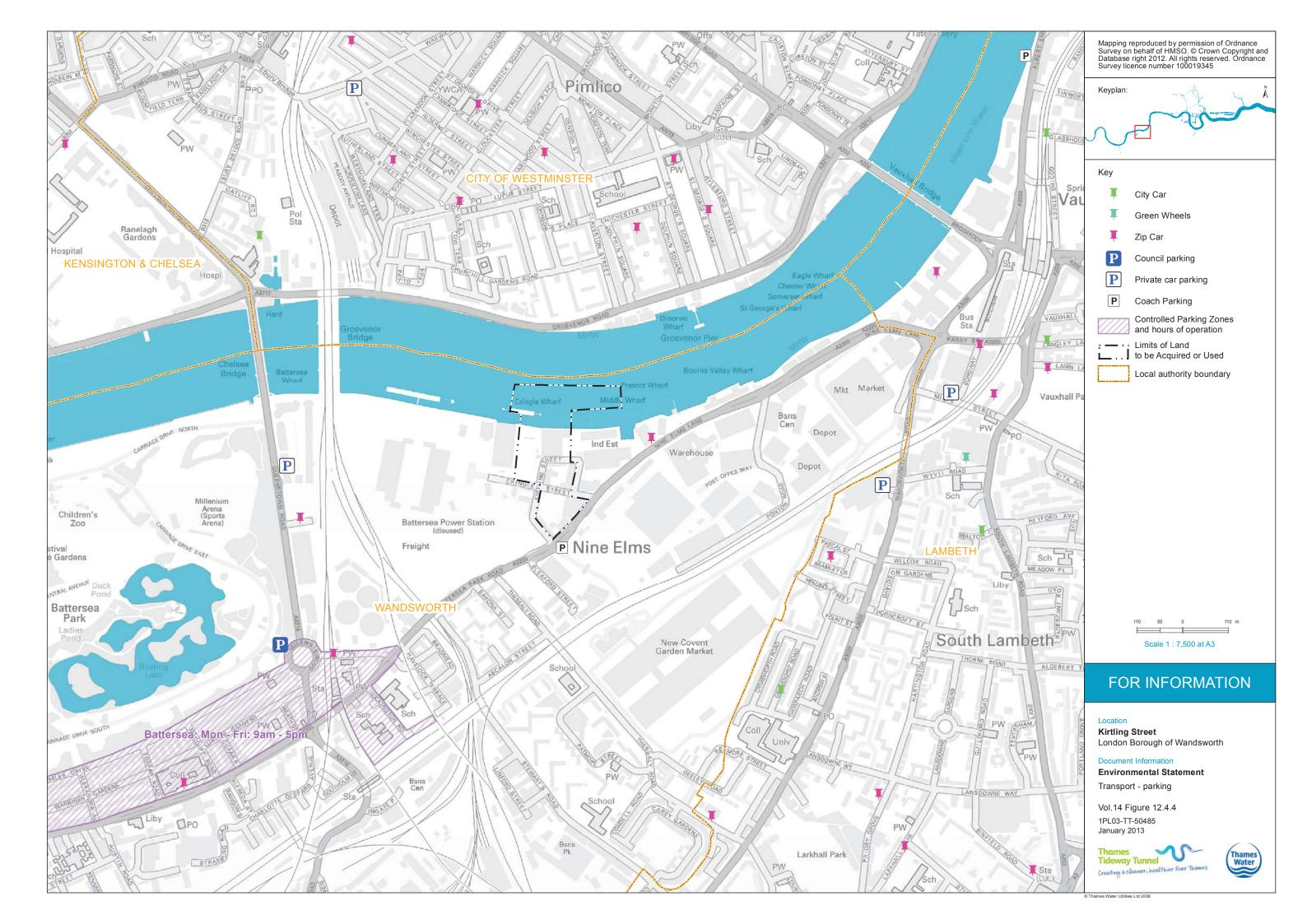


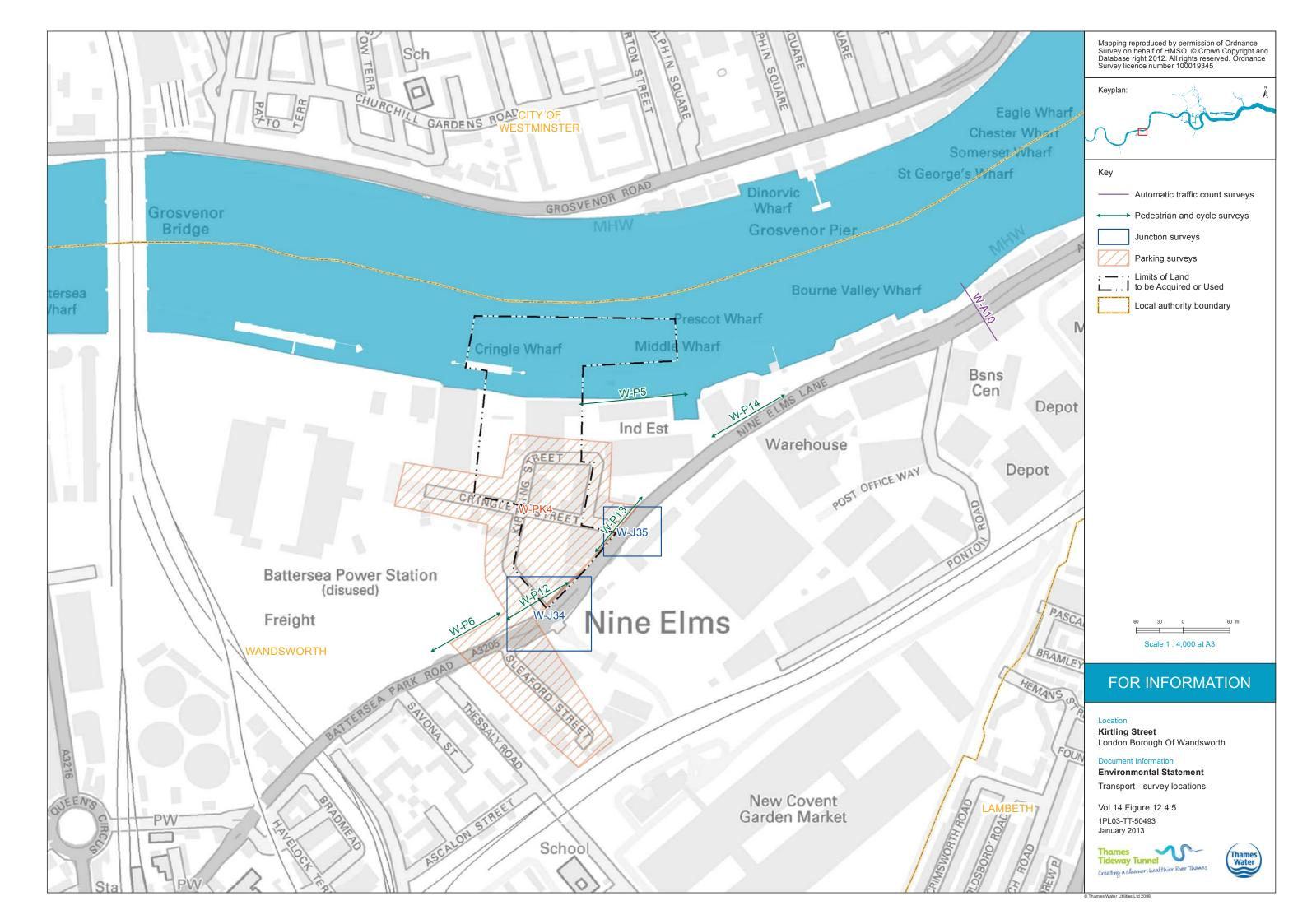


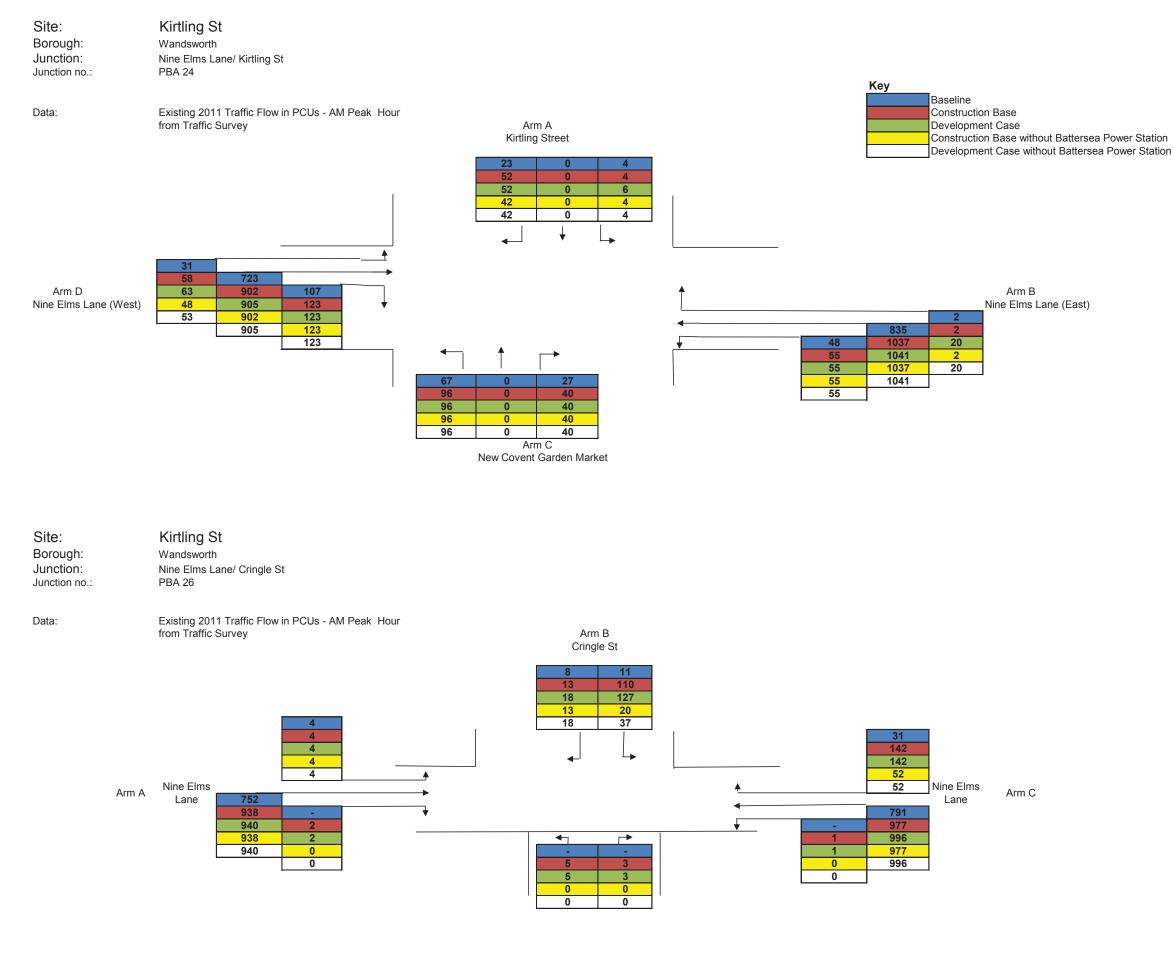












FOR INFORMATION

Location Kirtling Street London Borough of Wandsworth

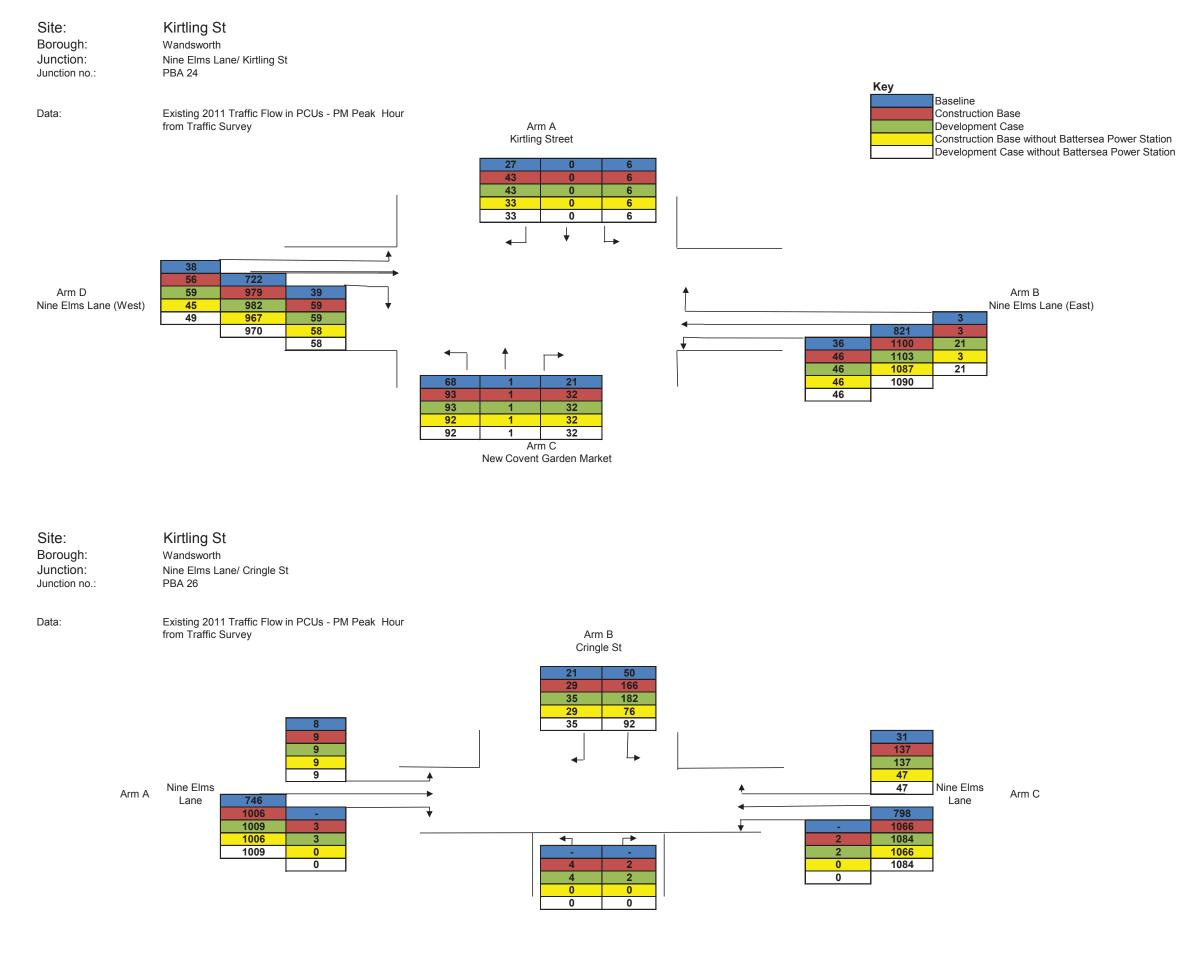
Document Information Environmental Statement

Baseline, Construction and Development case traffic flow (AM peak hour)

Vol. 14 Figure 12.4.6 1PL03-TT-50864 January 2013

Thames Tideway Tunnel Creating a cleaner, healthier River Thanes





FOR INFORMATION

Location Kirtling Street London Borough of Wandsworth

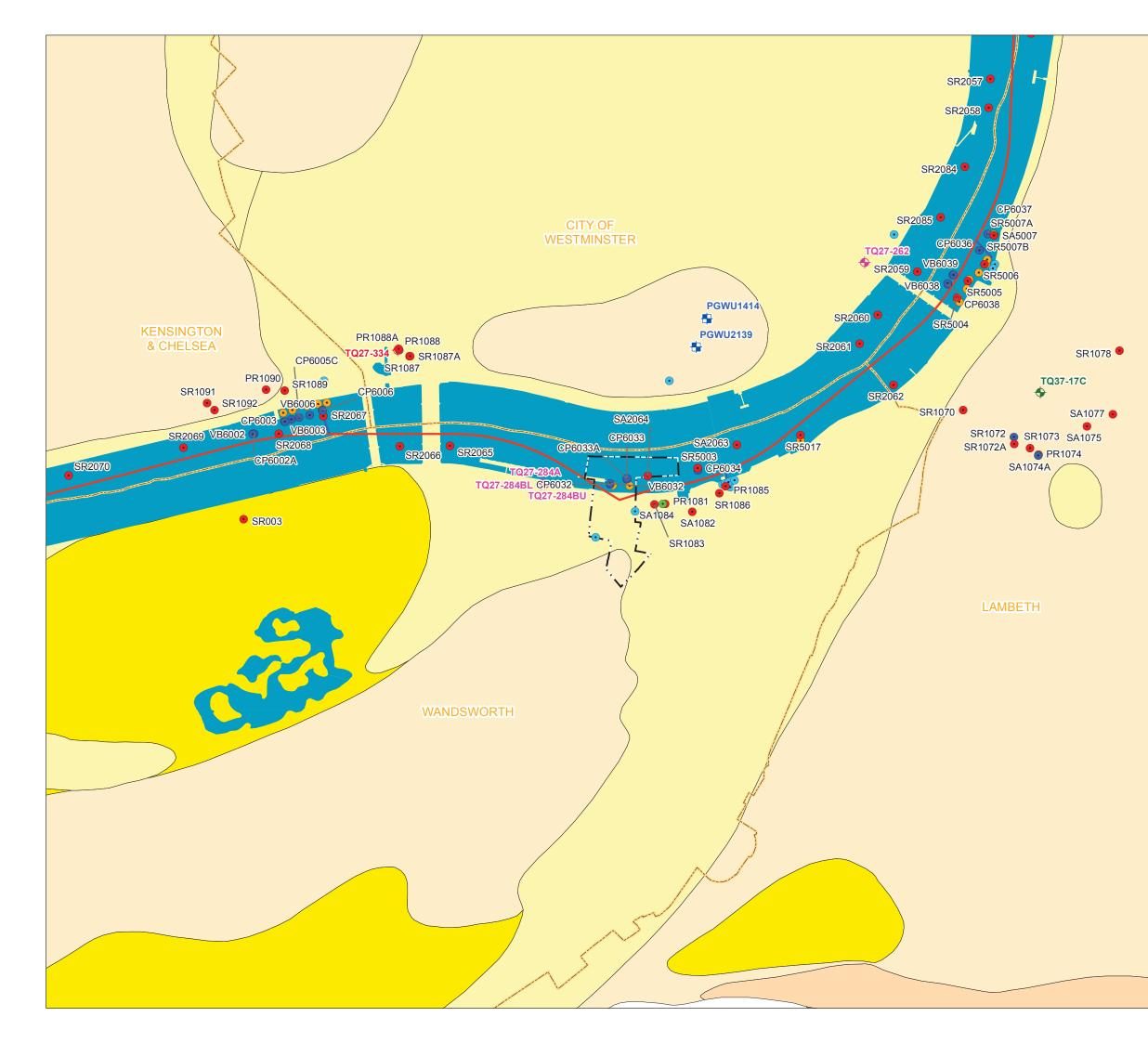
Document Information Environmental Statement

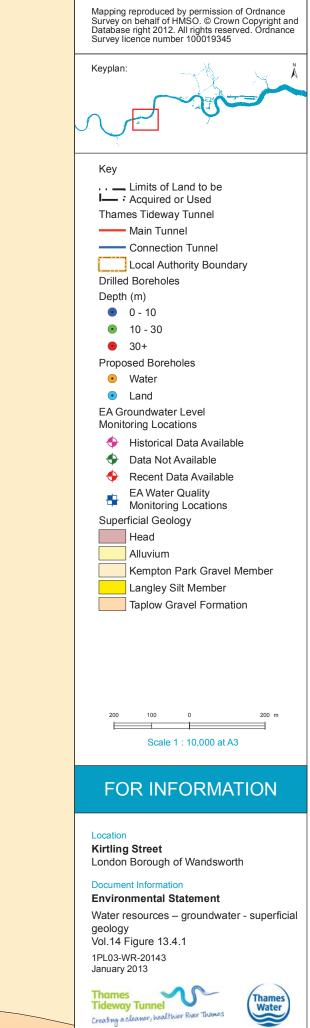
Baseline, Construction and Development case traffic flow (PM peak hour)

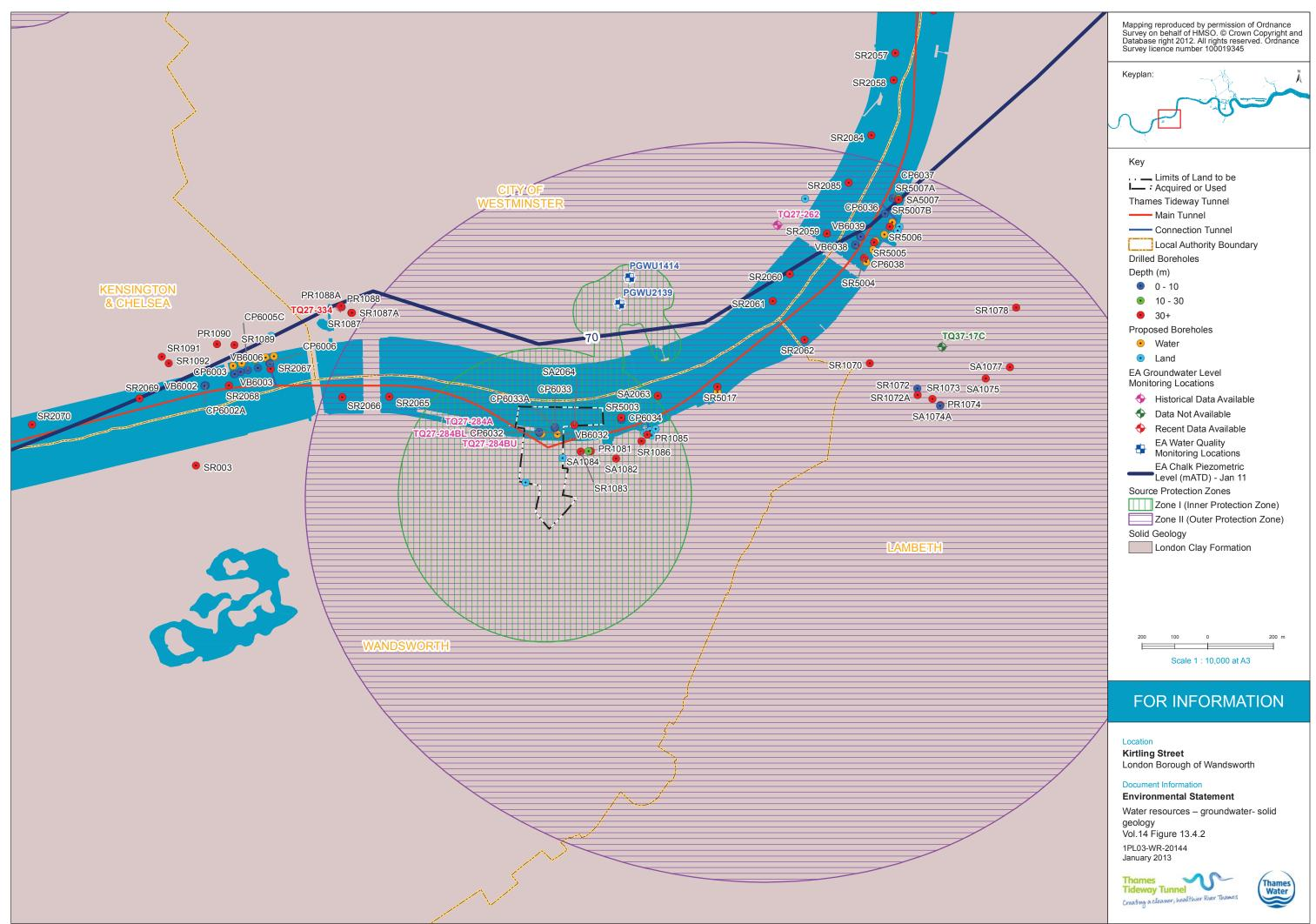
Vol. 14 Figure 12.4.7 1PL03-TT-50888 January 2013

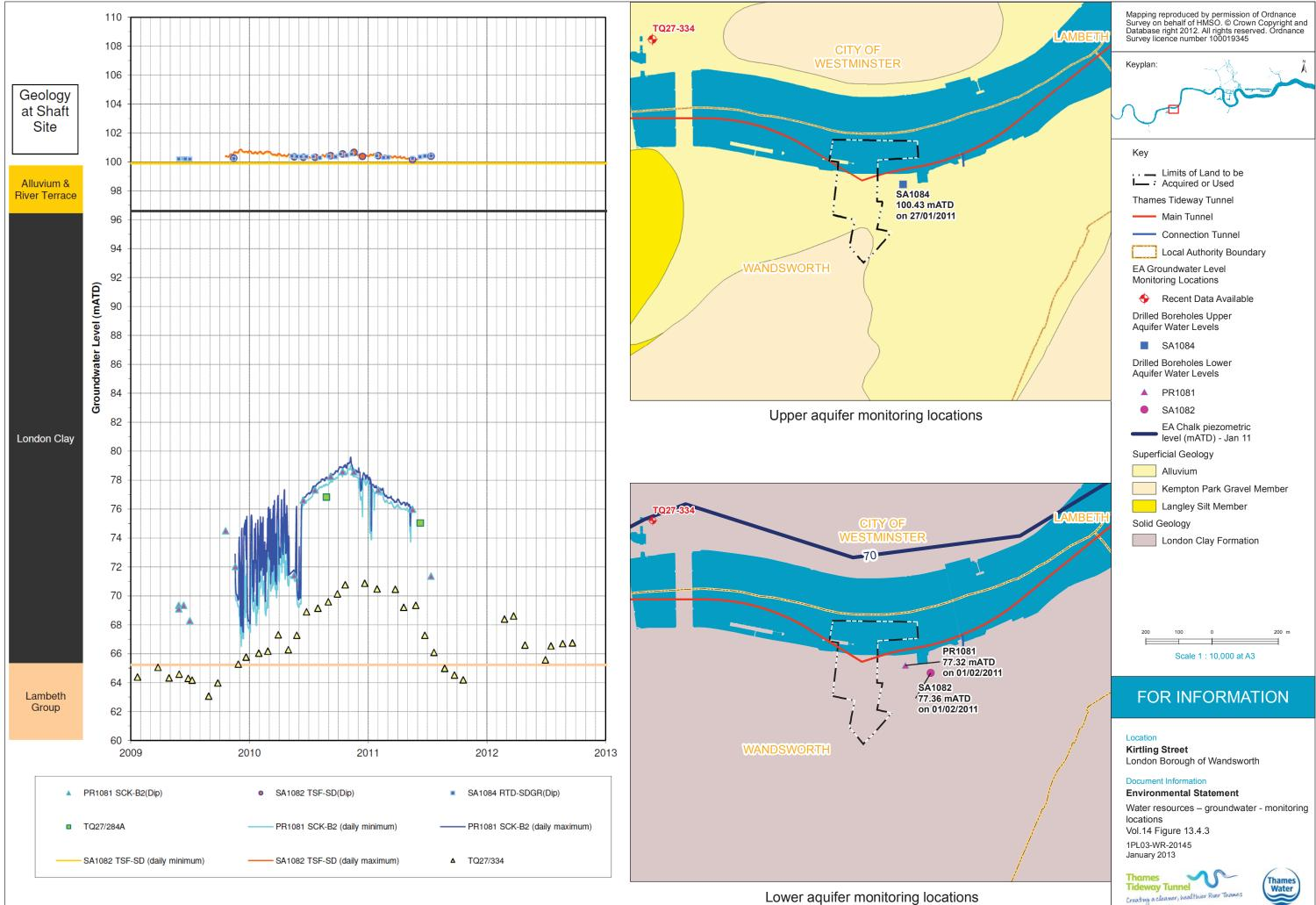
S Thames **Tideway Tunnel** Creating a cleaner, healthier River Thames

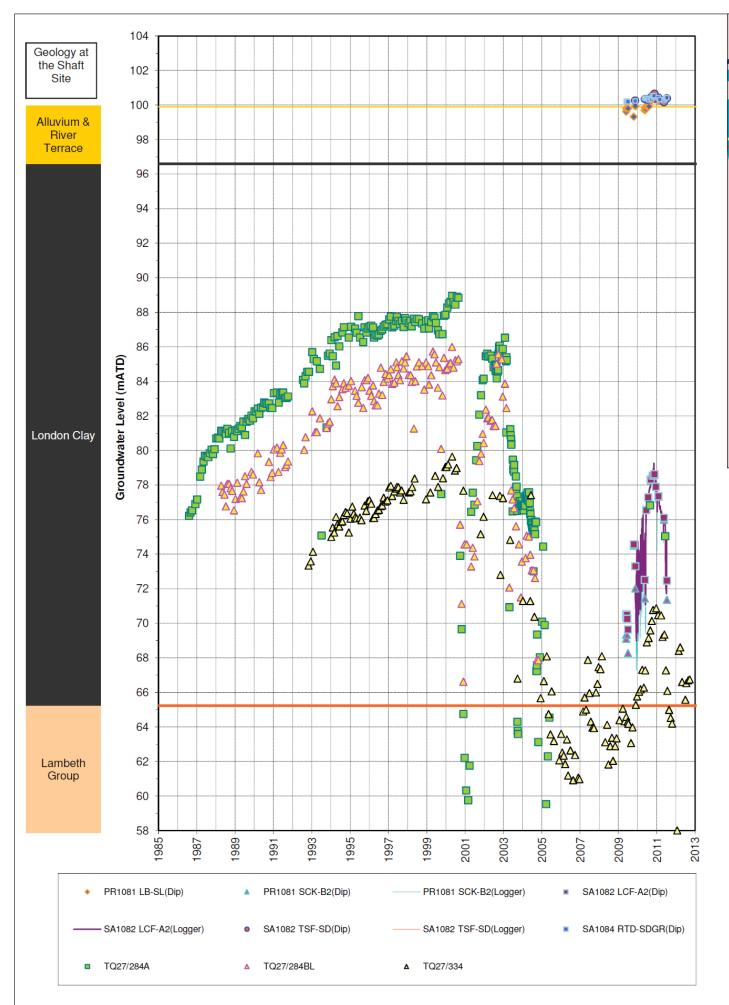


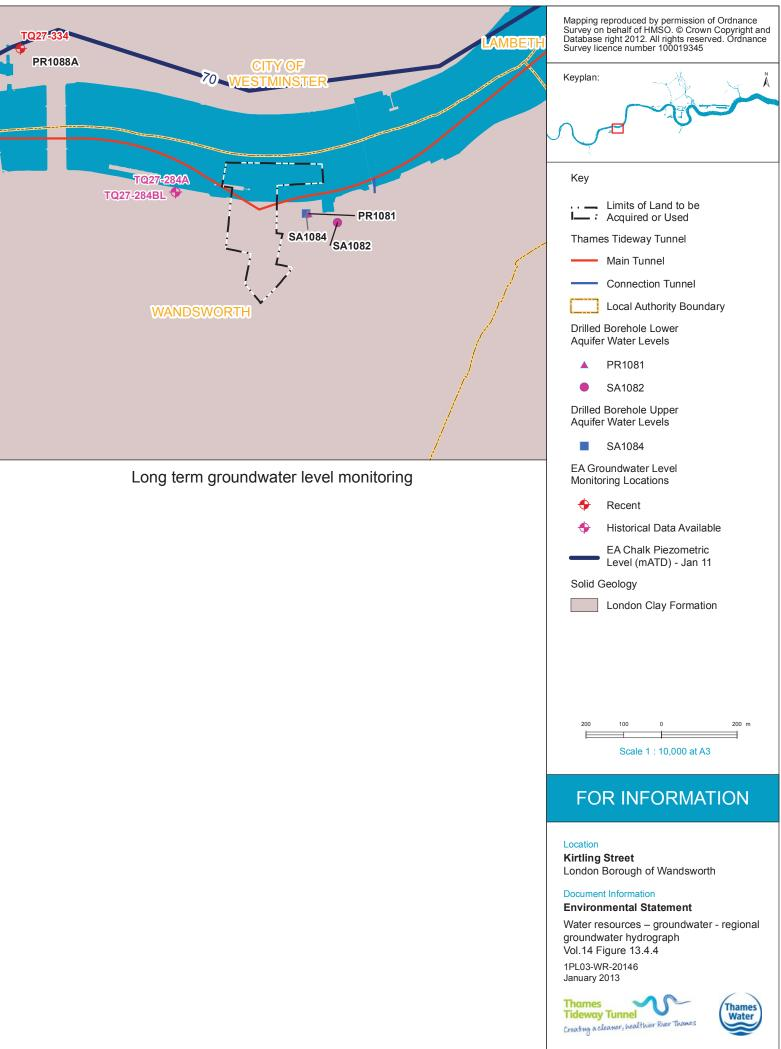


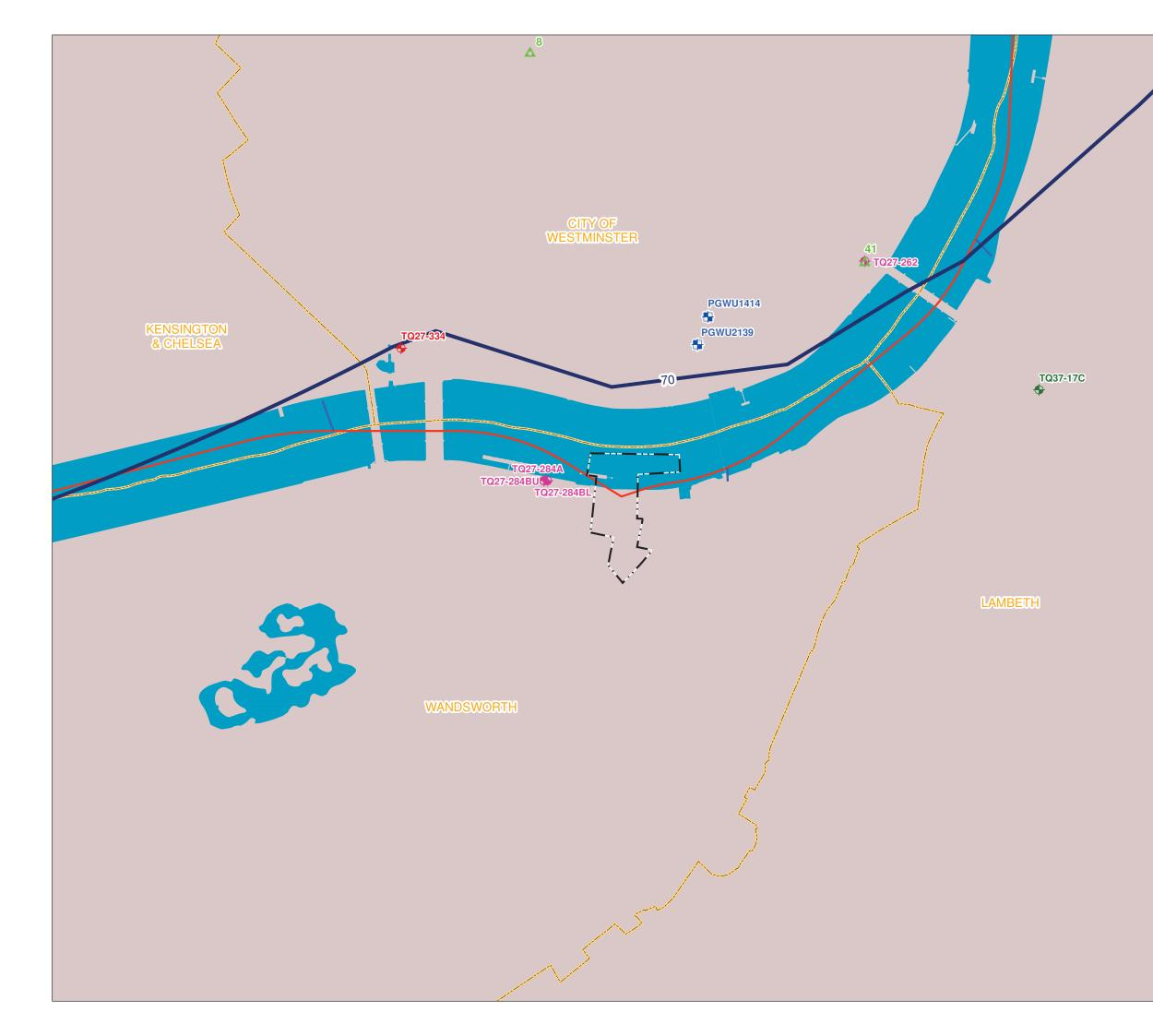




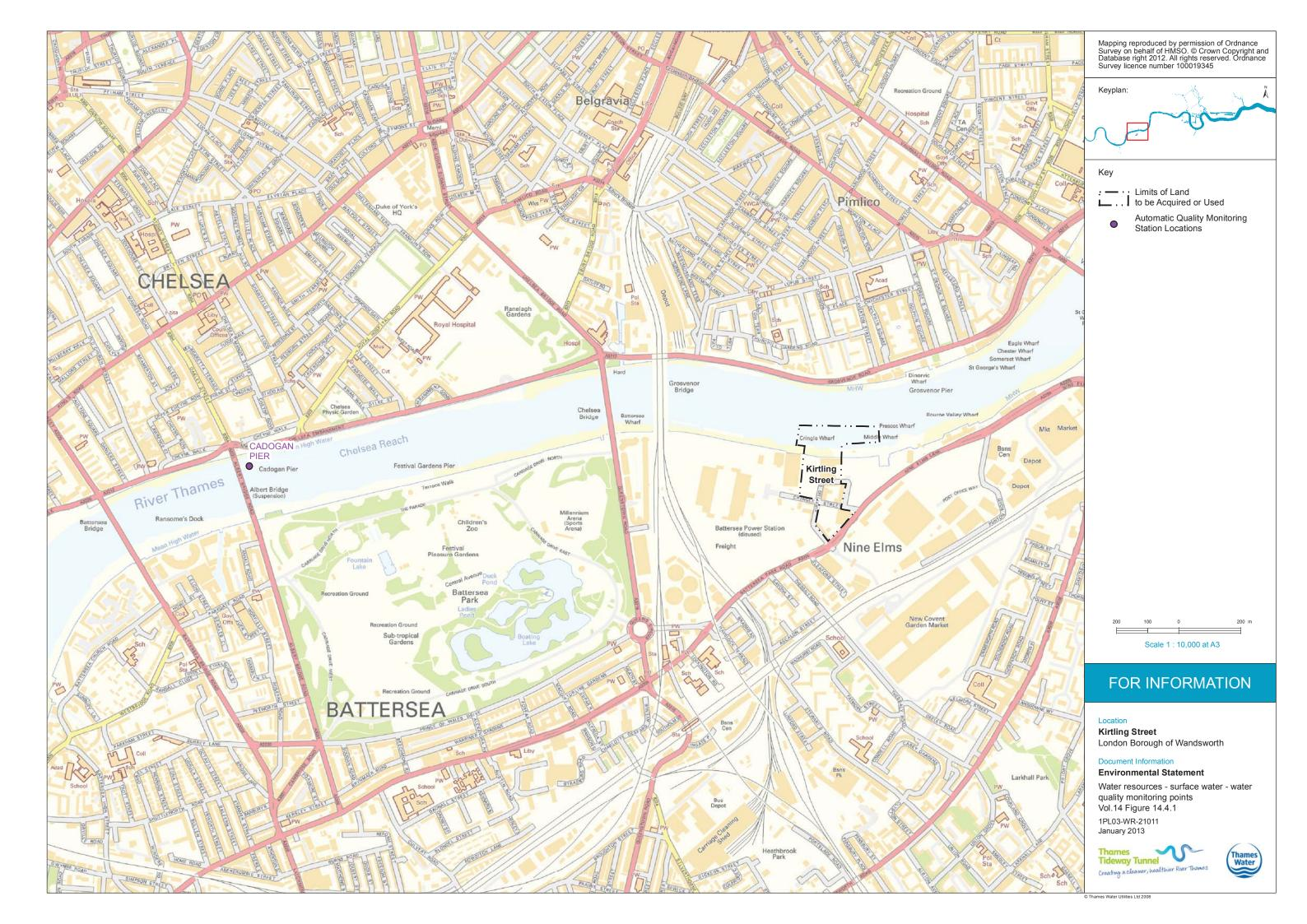


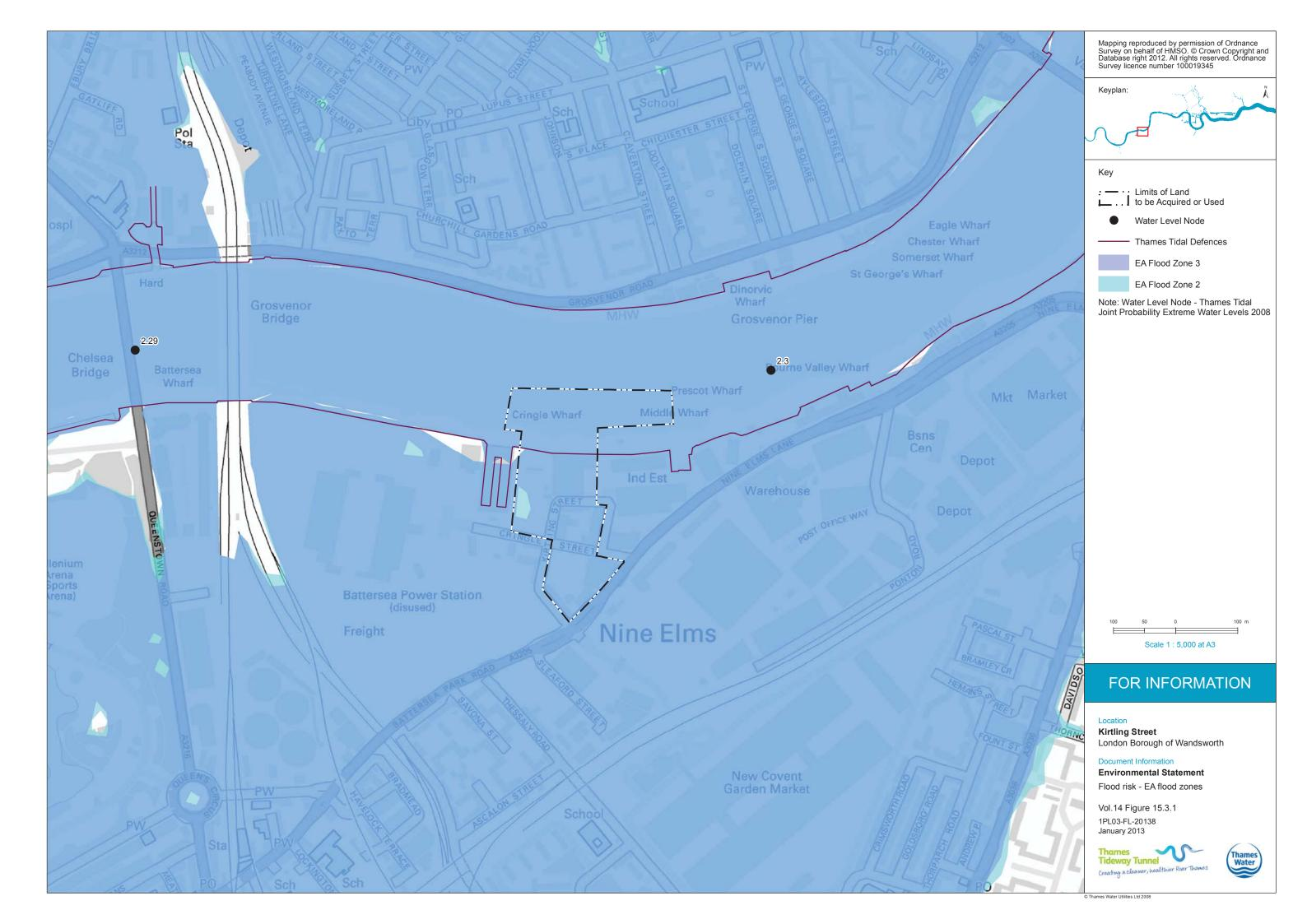


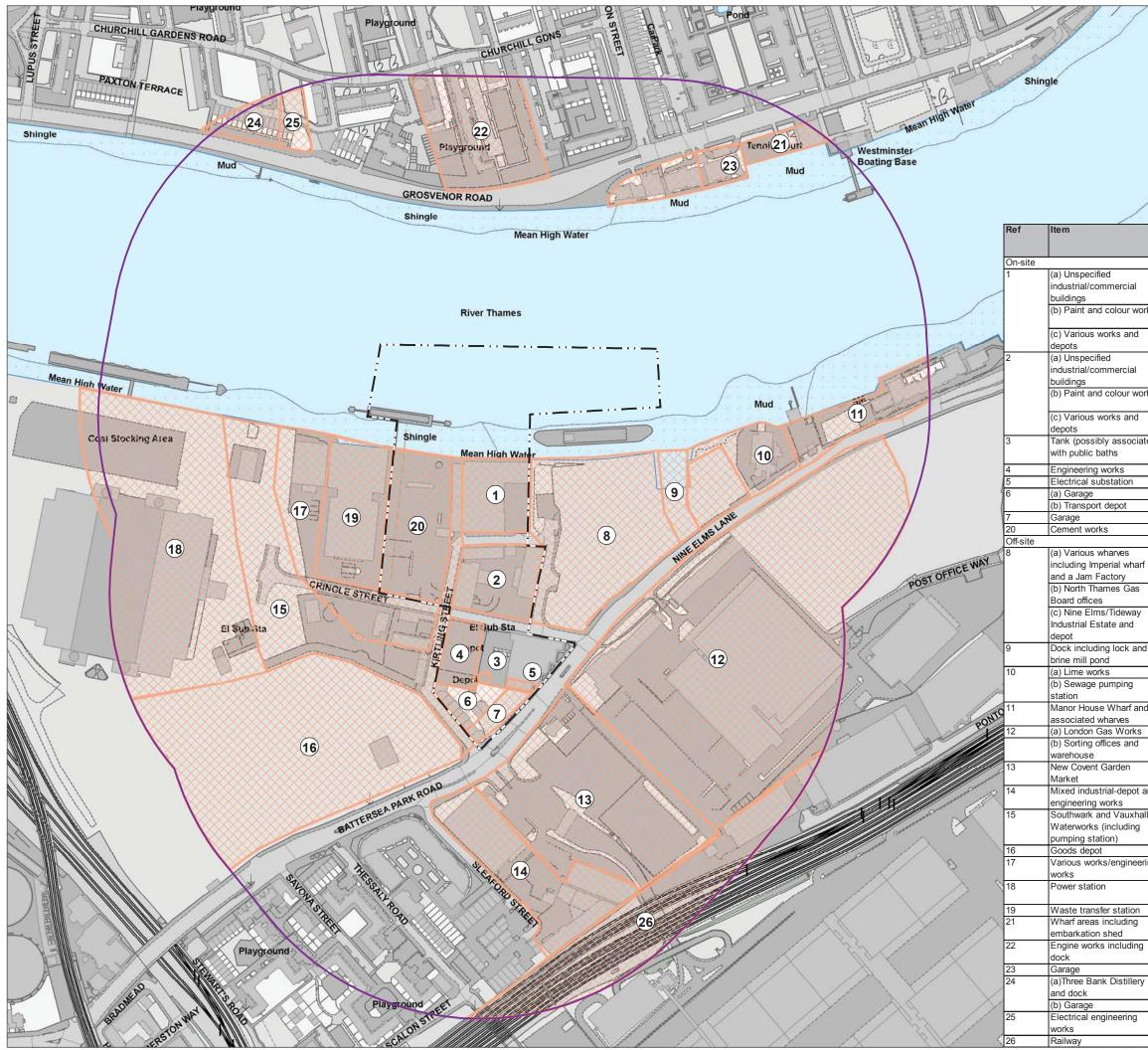




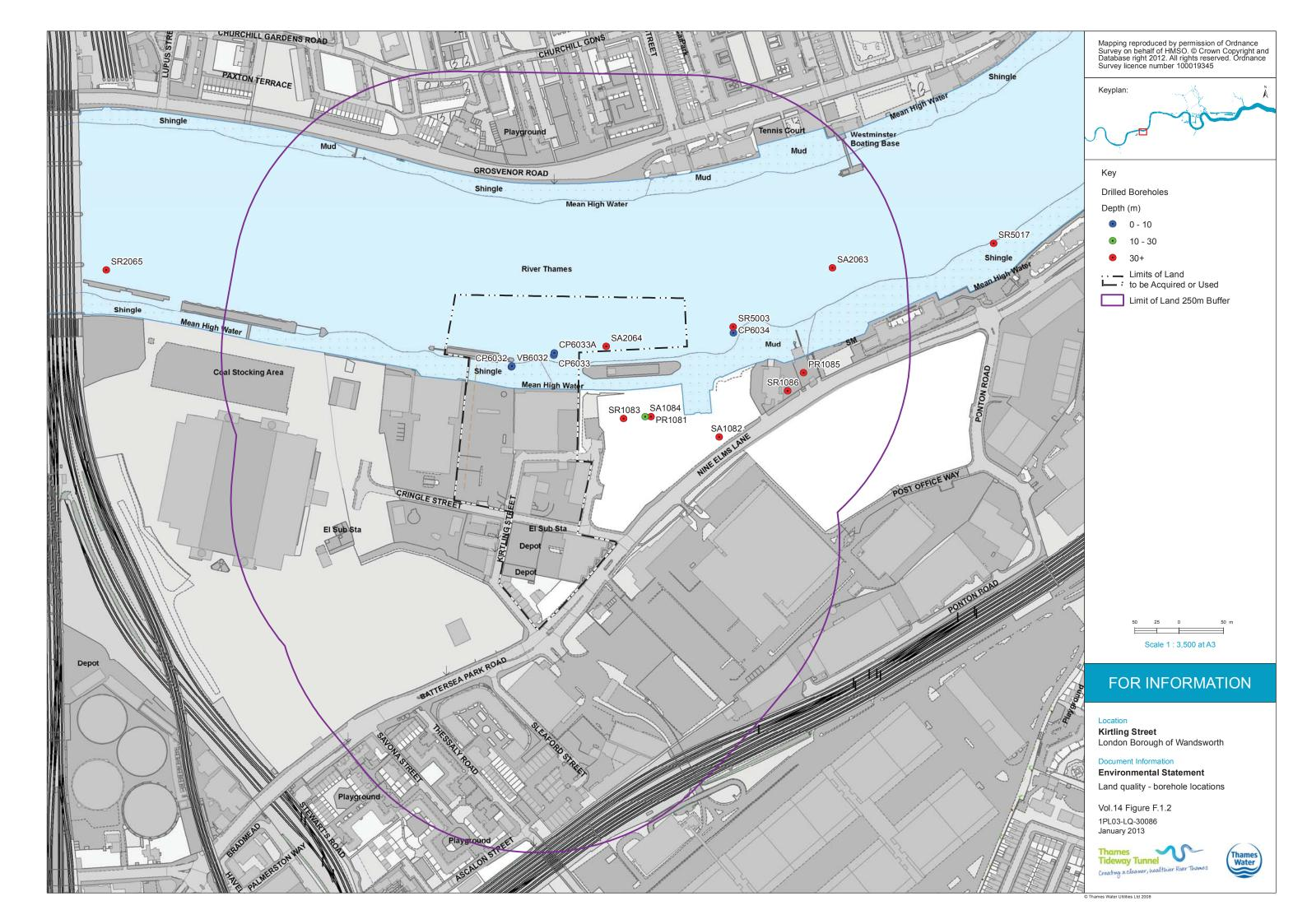
Mapping reproduced by permission of Ordnance		
Mapping reproduced by permission of Ordnance Survey on behalf of HMSO. © Crown Copyright and Database right 2012. All rights reserved. Ordnance Survey licence number 100019345		
Keyplan:		
NE Y		
Кеу		
Limits of Land to be _ : Acquired or Used Thames Tideway Tunnel		
Main Tunnel Connection Tunnel		
Local Authority Boundary GSHP Scheme		
Chalk EA Groundwater Level		
Monitoring Locations - test Historical Data Available 		
 Data Not Available Recent Data Available 		
EA Water Quality Monitoring Locations		
EA Chalk Piezometric Level (mATD) - Jan 11 Solid Geology		
London Clay Formation		
200 100 0 200 m		
Scale 1 : 10,000 at A3		
FOR INFORMATION		
Location Kirtling Street London Borough of Wandsworth		
Document Information Environmental Statement		
Water resources – groundwater - GSHPs and unlicensed abstractions Vol.14 Figure 13.4.5		
1PL03-WR-20147 January 2013		
Thames Tideway Tunnel Creating a cleaner, lead thier River Thankes		

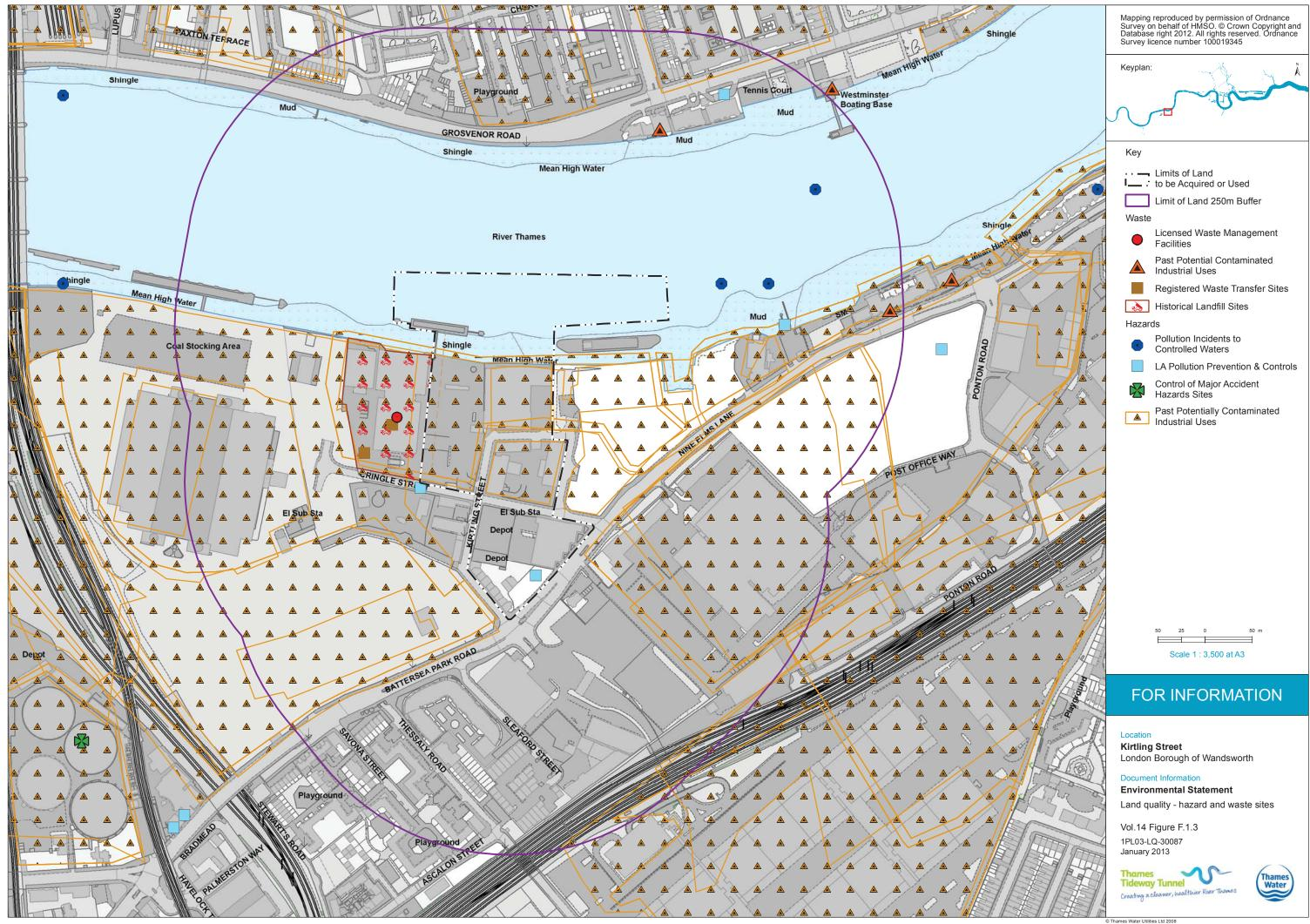


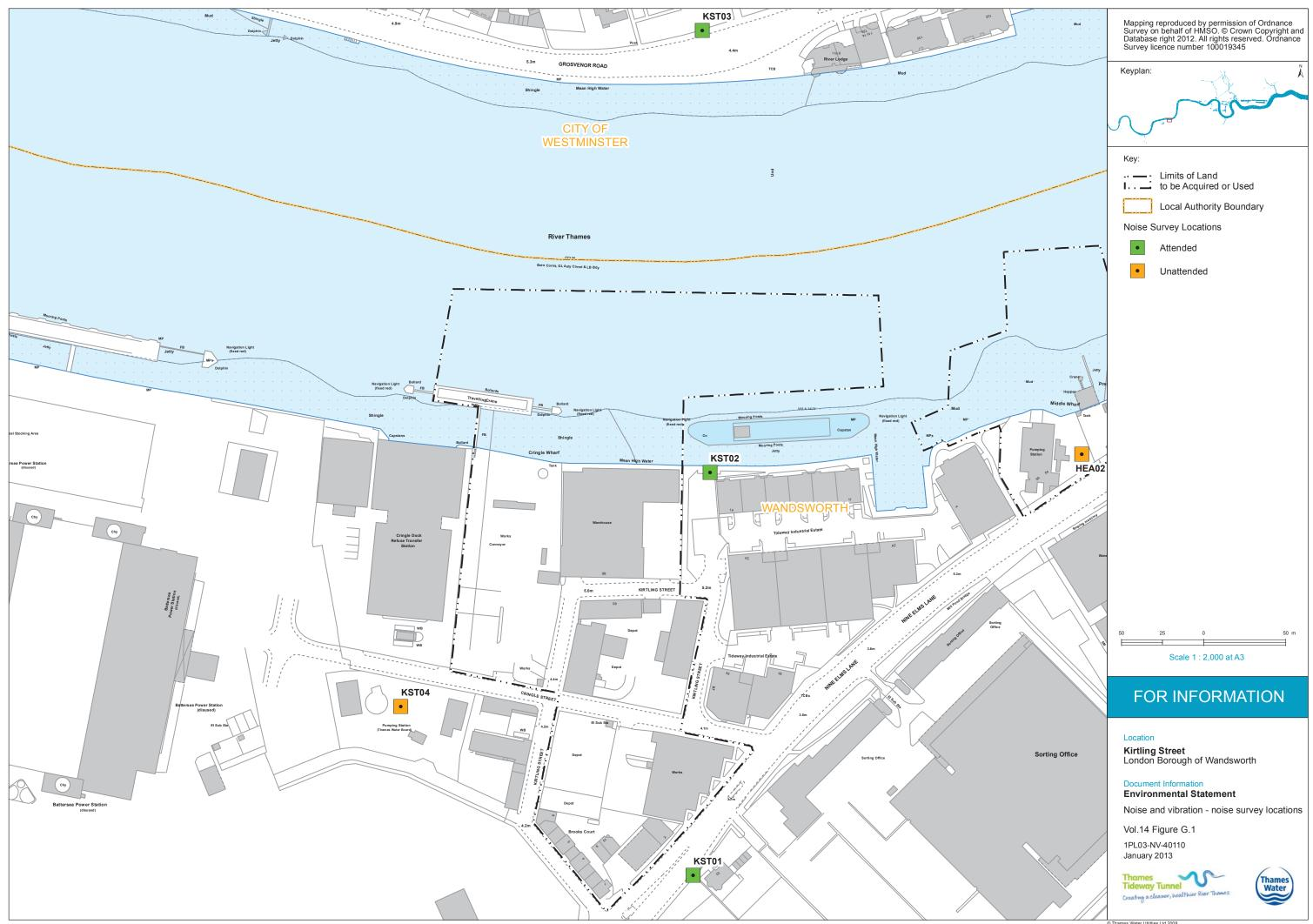




/	C. Star	Mapping reproduced by permission of Ordnance Survey on behalf of HMSO. © Crown Copyright and Database right 2012. All rights reserved. Ordnance Survey licence number 100019345
	A A A A A A A A A A A A A A A A A A A	Keyplan:
		Key
/		Limits of Land
	Inferred date of	Limit of Land 250m Buffer
	operation	Potentially Contaminating Land-Uses
	c1896-c1916	
orks	c1916-c1952	
	c1952-present	
	c1896-c1916	
orks	c1916-c1952	
	c1952-present	
ated	c1916-c1961	
	c1916-c1951	
	c1951-c1990	
	c1951-c1961	
	c1961-c1990	
	c1976-c1990	
	c1976-c1999	
rf	prior to c1875-c1975	
;	c1975-c1987	
/	c1987-present	
nd	prior to c1875-c1986	
	prior to c1875-c1896 c1916	
nd	c1896-c1975 Prior to c1875-c1976	50 25 0 50 m
S	c1976-onwards	Scale 1 : 3,500 at A3
	c1976-present	
and	c1976-present	FOR INFORMATION
all	Prior to c1875-c1938	Location
	c1920-c1987	
ering		Kirtling Street London Borough of Wandsworth
	c1929-c1983 (cease of generation)	Document Information Environmental Statement
1	c1986-present c1875-c1950	Land quality - potentially contaminating land-uses
g	c1875-c1950	Vol.14 Figure F.1.1 1PL03-LQ-30085
y	c1952-c1986 c1875-c1896	January 2013
	01016 01052	Thomes Thames
	c1916-c1953 c1951-c1953	Tideway Tunnel Creating a cleaner, healthier River Thomas
	c1874-present	
	c1874-present	© Thames Water Utilities Ltd 2008







Copyright notice

Copyright © Thames Water Utilities Limited January 2013. All rights reserved.

Any plans, drawings, designs and materials (materials) submitted by Thames Water Utilities Limited (Thames Water) as part of this application for Development Consent to the Planning Inspectorate are protected by copyright. You may only use this material (including making copies of it) in order to (a) inspect those plans, drawings, designs and materials at a more convenient time or place; or (b) to facilitate the exercise of a right to participate in the pre-examination or examination stages of the application which is available under the Planning Act 2008 and related regulations. Use for any other purpose is prohibited and further copies must not be made without the prior written consent of Thames Water.

Thames Water Utilities Limited

Clearwater Court, Vastern Road, Reading RG1 8DB

The Thames Water logo and Thames Tideway Tunnel logo are © Thames Water Utilities Limited. All rights reserved.

DCO-DT-000-ZZZZZ-060214

