Thames Tideway Tunnel

Thames Water Utilities Limited

Application for Development Consent

Application Reference Number: WWO10001

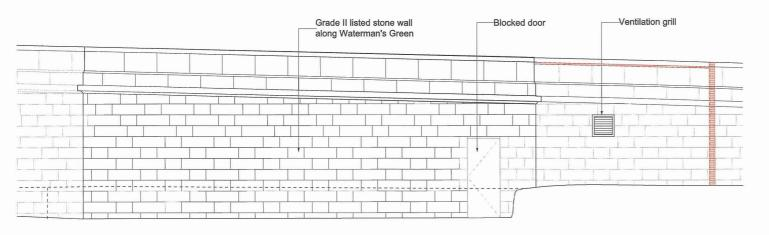


Section 5 – Approved Plans

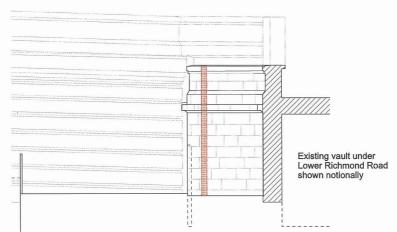
Doc Ref: **APP120.05 Rev 2**







As Existing: Waterman's Green wall elevation showing extent of loss



As Existing: Waterman's Green side elevation

Mapping reproduced by permission of Ordnance Survey on behalf of HMSO. © Crown Copyright and Database right 2012. All rights reserved. Ordance Survey licence number 100019345

Ŏ

This drawing

Coordinates are to be Ordance Survey Datum OSGB36. All levels are in metres and relate to the Tunnel Datum which is 100 metres below Ordnance

Key:

Maximum permanent extent of loss of listed buildings / structures

Notes:

All dimensions and levels are approximate.
Drawing is based on as-constructed drawings and topographical survey and not on heritage survey.

We, Lindsay Speed and Sarah Fairbrother, are authorised by the Secretaries of State for Communities and Local Government and Environment, Food and Rural Affairs, to hereby certify that this plan is a true copy of a plan referred to in Article 61 (1) (d) and schedule 2 part 4 of the Thames Water Utilities Limited (Thames Tideway Tunnel) Order 2014.

Lidsay Speed Faran Firknother

24 September 2014

Scale 1:50 at A1 1:100 if reproduced at A3

FOR INFORMATION

Putney Embankment Foreshore London Borough of Wandsworth

Document Information

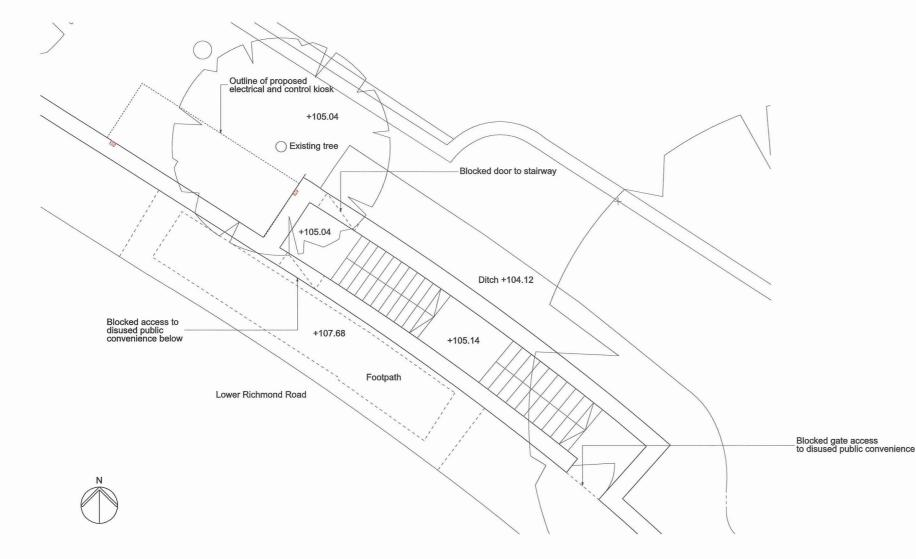
Application for Development Consent

As existing listed structure interface -Kiosk Book of plans - section 8

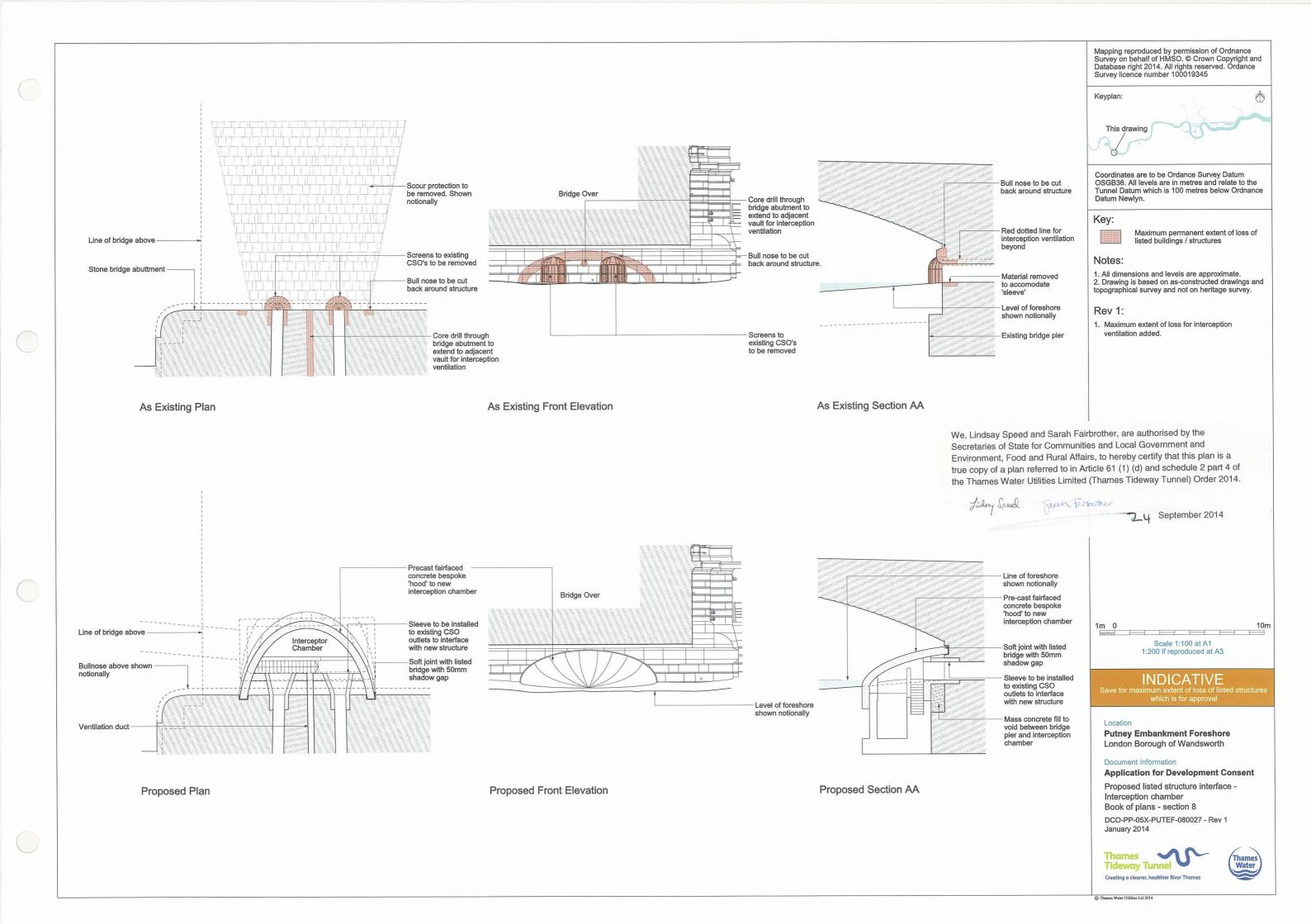
DCO-PP-05X-PUTEF-080024 January 2013

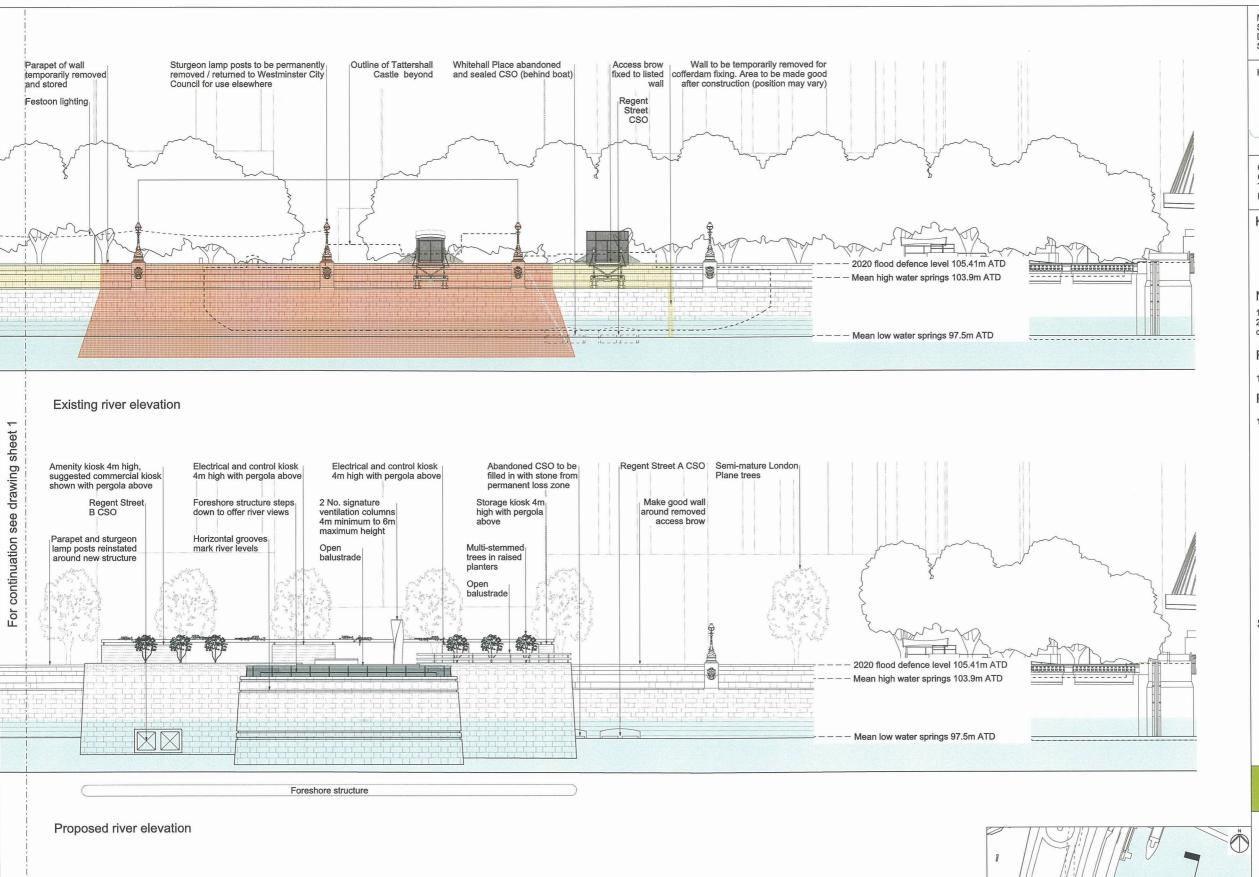






As Existing: Waterman's Green plan showing extent of loss





Mapping reproduced by permission of Ordnance Survey on behalf of HMSO. © Crown Copyright and Database right 2014. All rights reserved. Ordnance Survey licence number 100019345


Keyplan: This drawing

Coordinates are to be Ordnance Survey Datum OSGB36. All levels are in metres and relate to the Tunnel Datum which is 100 metres below Ordnance Datum Newlyn.

Key:



Maximum temporary extent of loss of listed buildings / structures



Notes:

1. All dimensions and levels are approximate. 2. Drawing to be read in conjunction with

Rev 1:

1. Key plan amended. Continuation sheet added.

Rev 2:

1. Maximum height of signature ventilation

Sheet Layout:

Scale 1:200 at A1

ILLUSTRATIVE

1:400 if reproduced at A3

Victoria Embankment Foreshore City of Westminster

Document Information

Application for Development Consent

As existing and proposed river elevation Impact on listed structure (sheet 2 of 2) Book of plans - section 18

DCO-PP-16X-VCTEF-180016 - Rev 2 March 2014





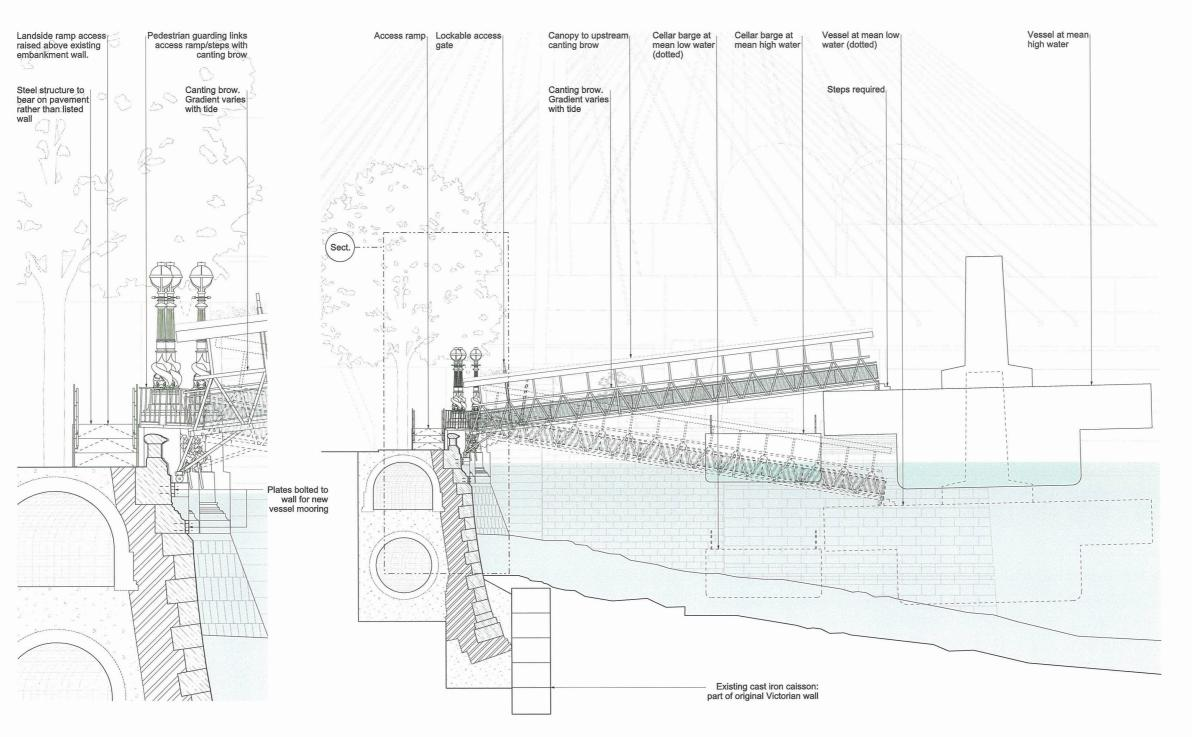
10m

We, Lindsay Speed and Sarah Fairbrother, are authorised by the Secretaries of State for Communities and Local Government and Environment, Food and Rural Affairs, to hereby certify that this plan is a true copy of a plan referred to in Article 61 (1) (d) and schedule 2 part 4 of the Thames Water Utilities Limited (Thames Tideway Tunnel) Order 2014.





Zγ September 2014



Detail section (in both temporary and permanent cases)

See proposed landscape plan sheet 2 of 2 for location details

Proposed South elevation at high tide

Scale 1:100

We, Lindsay Speed and Sarah Fairbrother, are authorised by the Secretaries of State for Communities and Local Government and Environment, Food and Rural Affairs, to hereby certify that this plan is a true copy of a plan referred to in Article 61 (1) (d) and schedule 2 part 4 of the Thames Water Utilities Limited (Thames Tideway Tunnel) Order 2014.





24 September 2014

Mapping reproduced by permission of Ordnance Survey on behalf of HMSO. © Crown Copyright and Database right 2013. All rights reserved. Ordance Survey licence number 100019345

This drawing

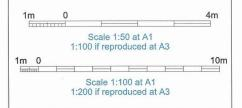
Coordinates are to be Ordance Survey Datum OSGB36. All levels are in metres and relate to the Tunnel Datum which is 100 metres below Ordnance Datum Newlyn.

Notes:

1. All dimensions and levels are approximate.

Rev 1:

Permanent vessel mooring access ramp revised.
Key plan amended. Drawing status amended.



ILLUSTRATIVE

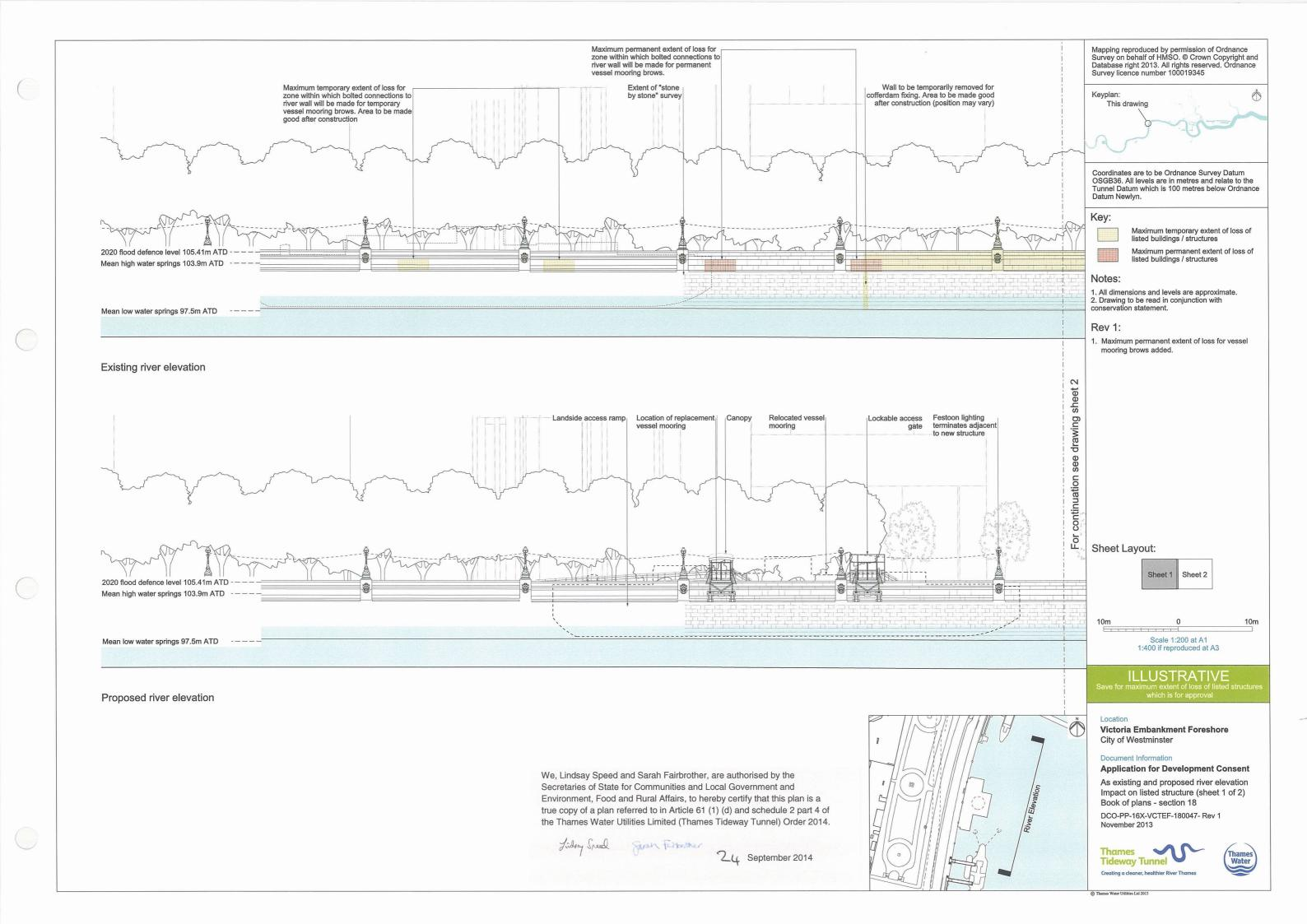
Victoria Embankment Foreshore City of Westminster

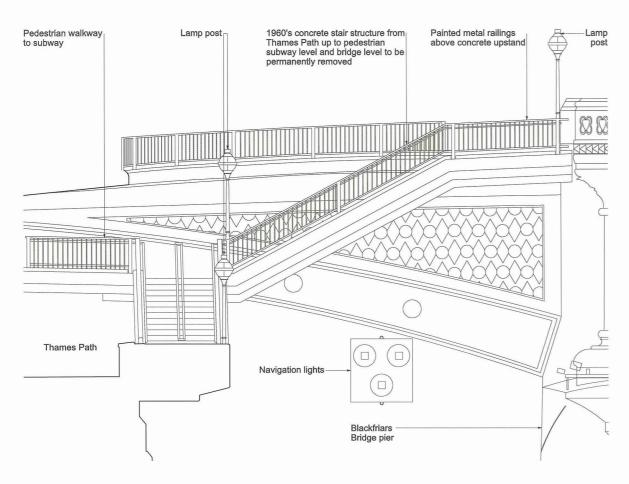
Application for Development Consent

Proposed Mooring access details Book of plans - section 18 DCO-PP-16X-VCTEF-180027 - Rev 1 September 2013



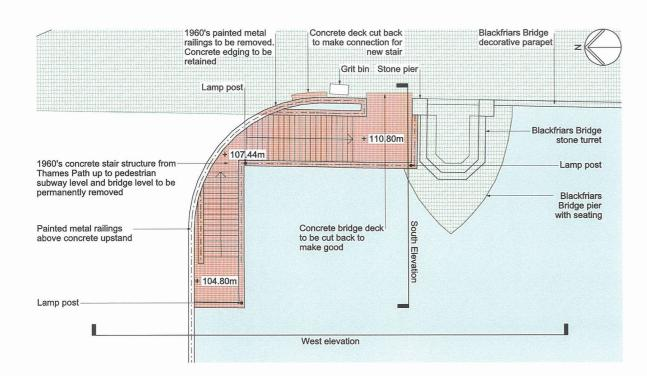






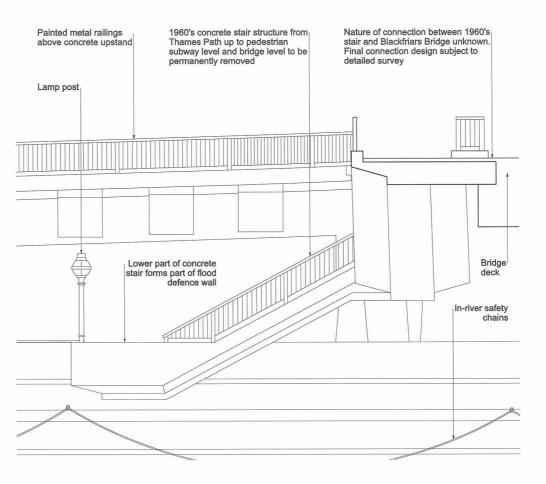
West stair West elevation

Scale 1:50



West stair bridge level

Scale 1:100



West stair South elevation

Scale 1:50

We, Lindsay Speed and Sarah Fairbrother, are authorised by the Secretaries of State for Communities and Local Government and Environment, Food and Rural Affairs, to hereby certify that this plan is a true copy of a plan referred to in Article 61 (1) (d) and schedule 2 part 4 of the Thames Water Utilities Limited (Thames Tideway Tunnel) Order 2014.

Lidsay Spead gran Firknether

24 September 2014

Mapping reproduced by permission of Ordnance Survey on behalf of HMSO. © Crown Copyright and Database right 2012. All rights reserved. Ordance Survey licence number 100019345

Keyplan:

This drawing

Coordinates are to be Ordance Survey Datum OSGB36. All levels are in metres and relate to the Tunnel Datum which is 100 metres below Ordnance Datum Newlyn.

Key:




Listed buildings / structures within LLAU (plan only)

Maximum permanent extent of loss of listed buildings / structures (plan only)

Notes:

- 1. All dimensions and levels are approximate.
- Drawing is based on as-constructed drawings and topographical survey and not on heritage survey.



FOR INFORMATION

Blackfriars Bridge Foreshore City of London

Document Information

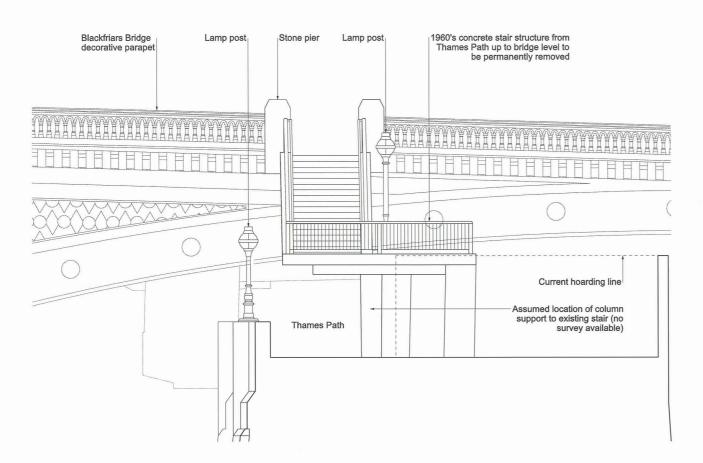
Application for Development Consent

As existing listed structure interface -Bridge stairs (west) Book of plans - section 19 DCO-PP-17X-BLABF-190041 January 2013



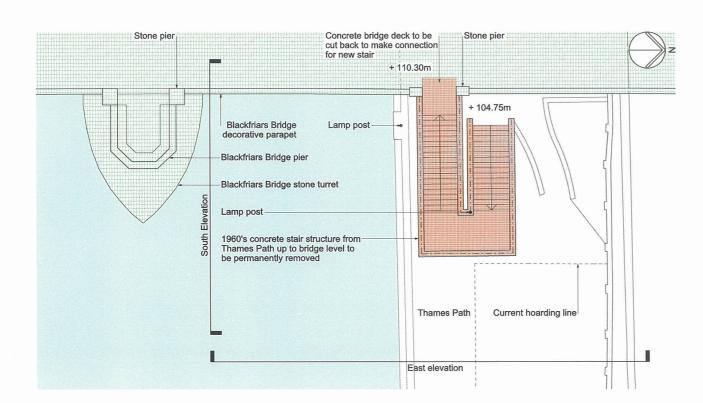






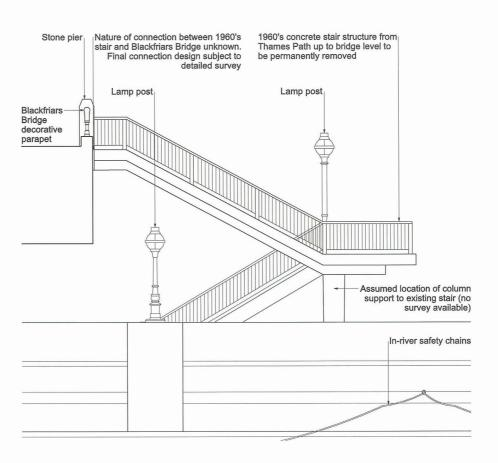
East stair East elevation

Scale 1:50



East stair bridge level

Scale 1:100



East stair South elevation

Scale 1:50

We, Lindsay Speed and Sarah Fairbrother, are authorised by the Secretaries of State for Communities and Local Government and Environment, Food and Rural Affairs, to hereby certify that this plan is a true copy of a plan referred to in Article 61 (1) (d) and schedule 2 part 4 of the Thames Water Utilities Limited (Thames Tideway Tunnel) Order 2014.





24 September 2014

Mapping reproduced by permission of Ordnance Survey on behalf of HMSO. © Crown Copyright and Database right 2012. All rights reserved. Ordance Survey licence number 100019345

Keyplan:



Coordinates are to be Ordance Survey Datum OSGB36. All levels are in metres and relate to the Tunnel Datum which is 100 metres below Ordnance Datum Newlyn.

Key:

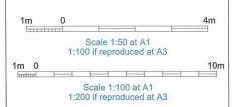


Listed buildings / structures within LLAU (plan only)

Maximum permanent extent of loss of listed buildings / structures (plan only)

Notes:

- 1. All dimensions and levels are approximate.
- Drawing is based on as-constructed drawings and topographical survey and not on heritage survey.



FOR INFORMATION

Blackfriars Bridge Foreshore City of London

Document Information

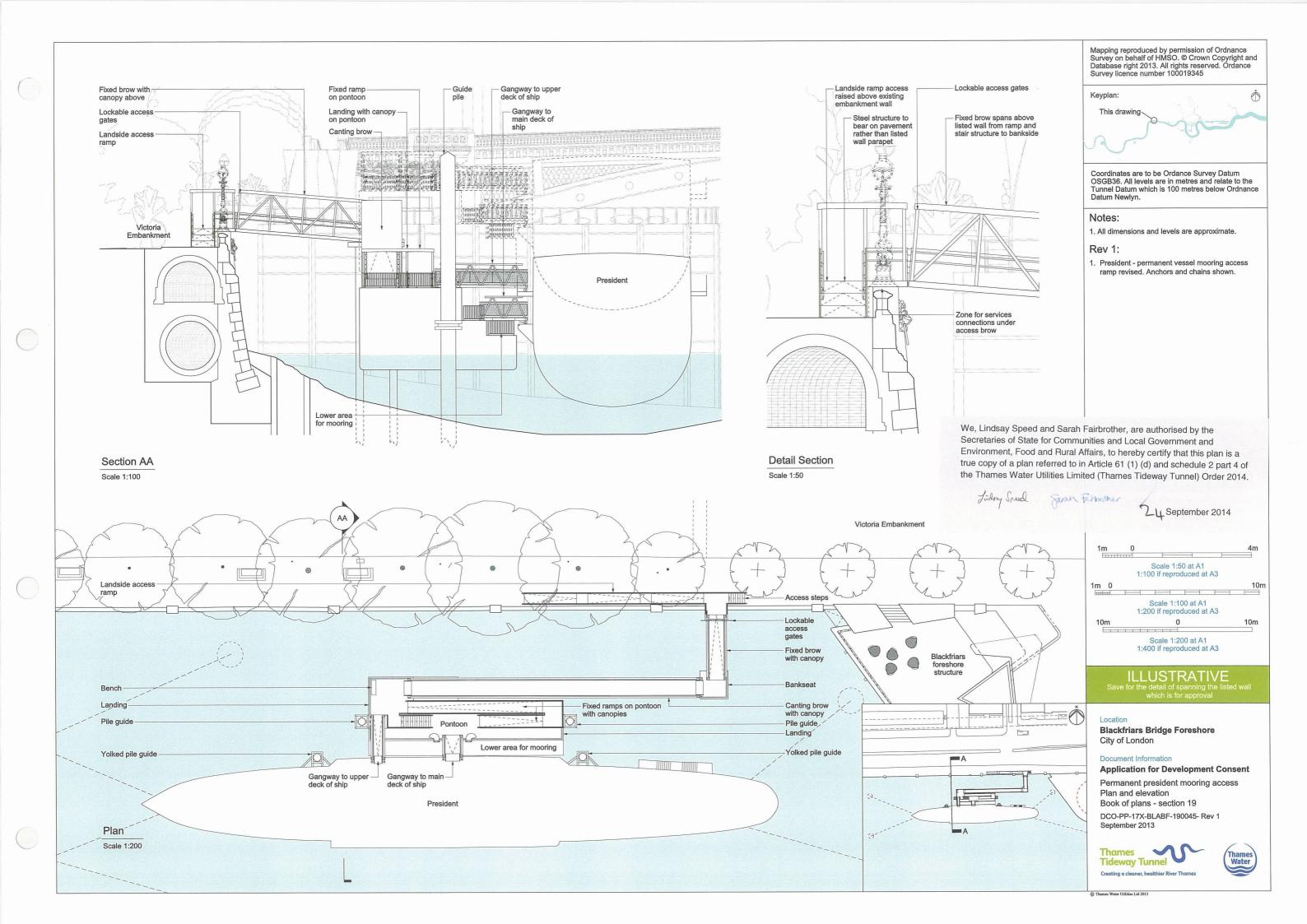
Application for Development Consent

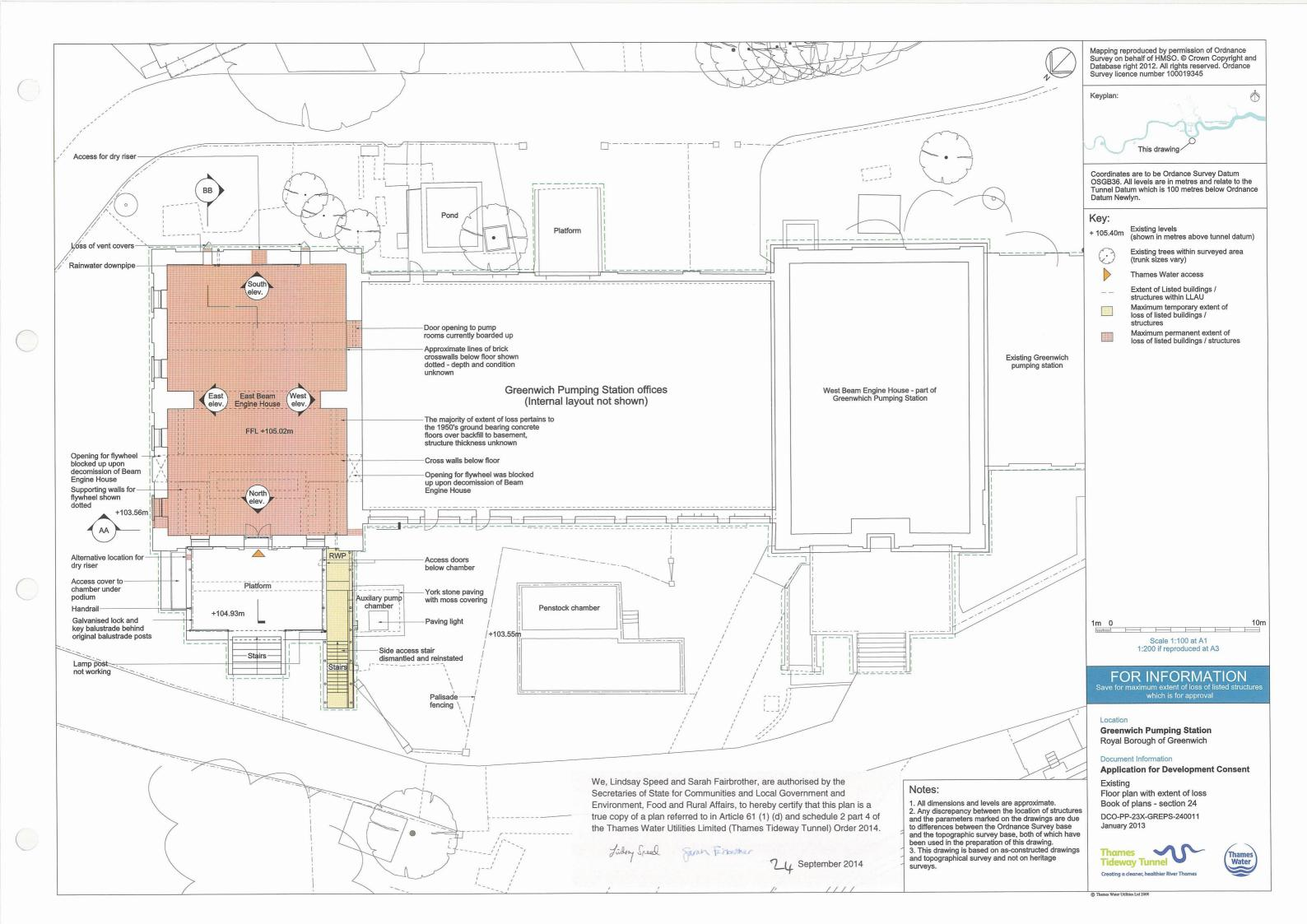
As existing listed structure interface -Bridge stairs (east) Book of plans - section 19 DCO-PP-17X-BLABF-190043 January 2013





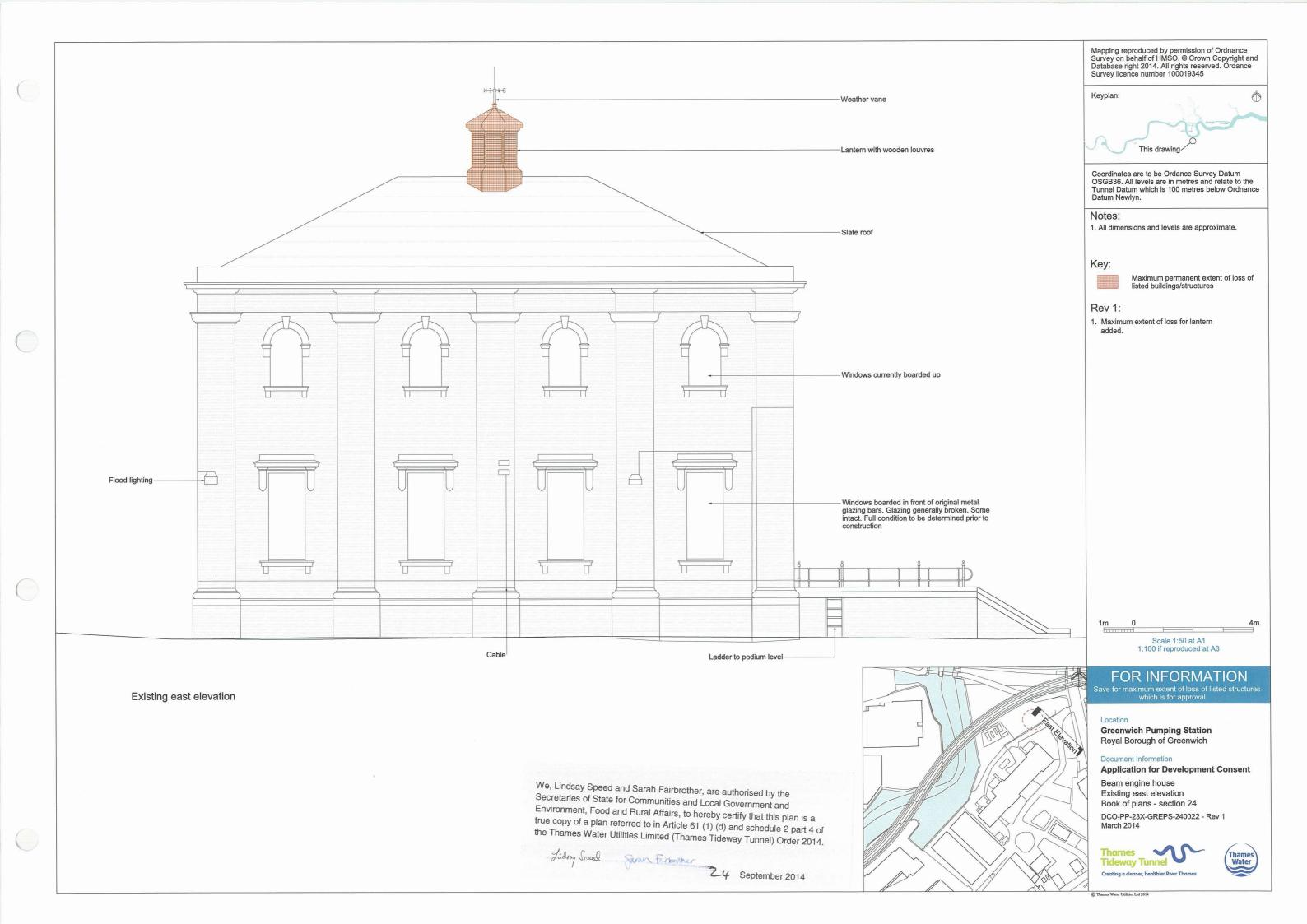
Thames Water

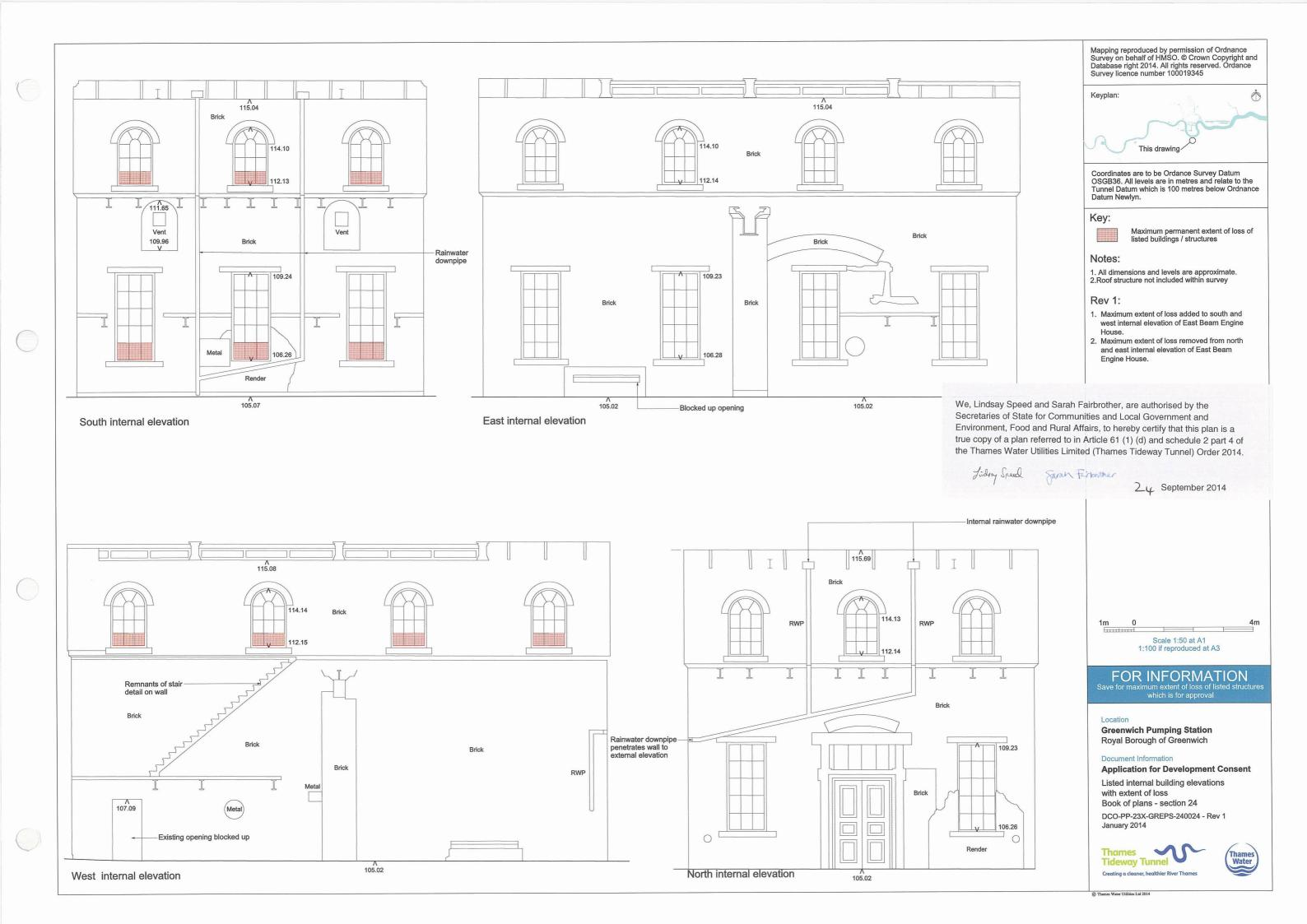












Copyright notice

Copyright © Thames Water Utilities Limited September 2014. All rights reserved.

Any plans, drawings, designs and materials (materials) submitted by Thames Water Utilities Limited (Thames Water) as part of this application for Development Consent to the Planning Inspectorate are protected by copyright. You may only use this material (including making copies of it) in order to (a) inspect those plans, drawings, designs and materials at a more convenient time or place; or (b) to facilitate the exercise of a right to participate in the pre-examination or examination stages of the application which is available under the Planning Act 2008 and related regulations. Use for any other purpose is prohibited and further copies must not be made without the prior written consent of Thames Water.

Thames Water Utilities Limited

Clearwater Court, Vastern Road, Reading RG1 8DB

The Thames Water logo and Thames Tideway Tunnel logo are © Thames Water Utilities Limited. All rights reserved.

