Thames Tideway Tunnel Thames Water Utilities Limited

Application for Development Consent

Application Reference Number: WWO10001

Book of Plans


Doc Ref: **2.28**

Beckton Sewage Treatment Works

APFP Regulations 2009: Regulation **5(2)(k), (o)**







Application for Development Consent: Book of Plans

List of Volumes

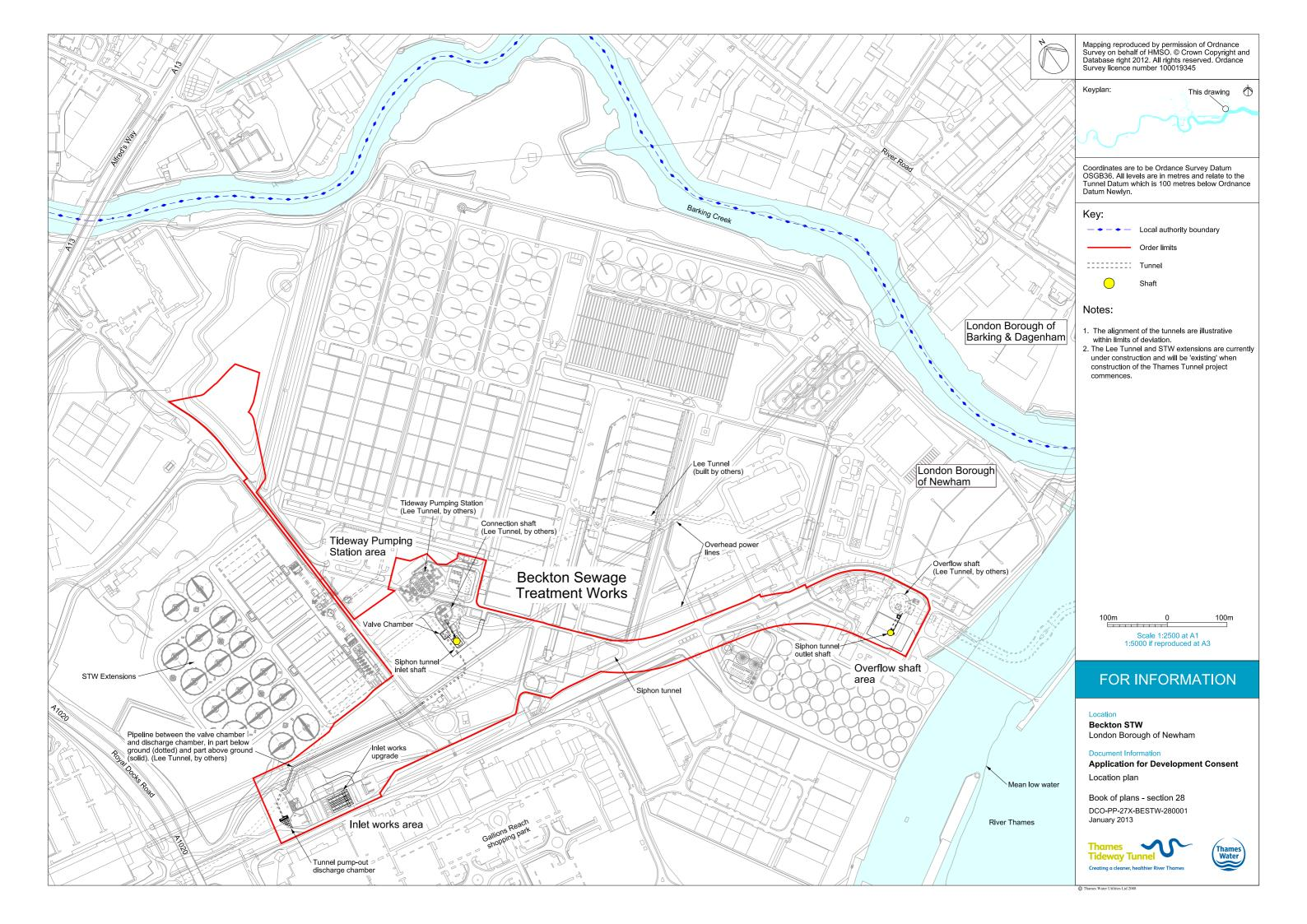
Box	Volume	Section	Location	Drawing type or site location
	1	1	Project-wide drawings	Works plan and sections
		2	Project-wide drawings	Land acquisition plans
		3	Project-wide drawings	Land plans
		4	Project-wide drawings	Crown and special category land plans
		5	Site drawings	Acton Storm Tanks
		6	Site drawings	Hammersmith Pumping Station
	2	7	Site drawings	Barn Elms
61		8	Site drawings	Putney Embankment Foreshore
		9	Site drawings	Carnwath Road Riverside
	3	10	Site drawings	Dormay Street
		11	Site drawings	King George's Park
		12	Site drawings	Falconbrook Pumping Station
		13	Site drawings	Cremorne Wharf Depot
		14	Site drawings	Chelsea Embankment Foreshore
		15	Site drawings	Kirtling Street
		16	Site drawings	Heathwall Pumping Station
	4	17	Site drawings	Albert Embankment Foreshore
		18	Site drawings	Victoria Embankment Foreshore
		19	Site drawings	Blackfriars Bridge Foreshore
		20	Site drawings	Shad Thames Pumping Station
	5	21	Site drawings	Chambers Wharf
62		22	Site drawings	Earl Pumping Station
		23	Site drawings	Deptford Church Street
		24	Site drawings	Greenwich Pumping Station
		25	Site drawings	King Edward Memorial Park Foreshore
	6	26	Site drawings	Bekesbourne Street
		27	Site drawings	Abbey Mils Pumping Station
		28	Site drawings	Beckton Sewage Treatment Works.
		29	Project-wide drawings	Ventilation columns

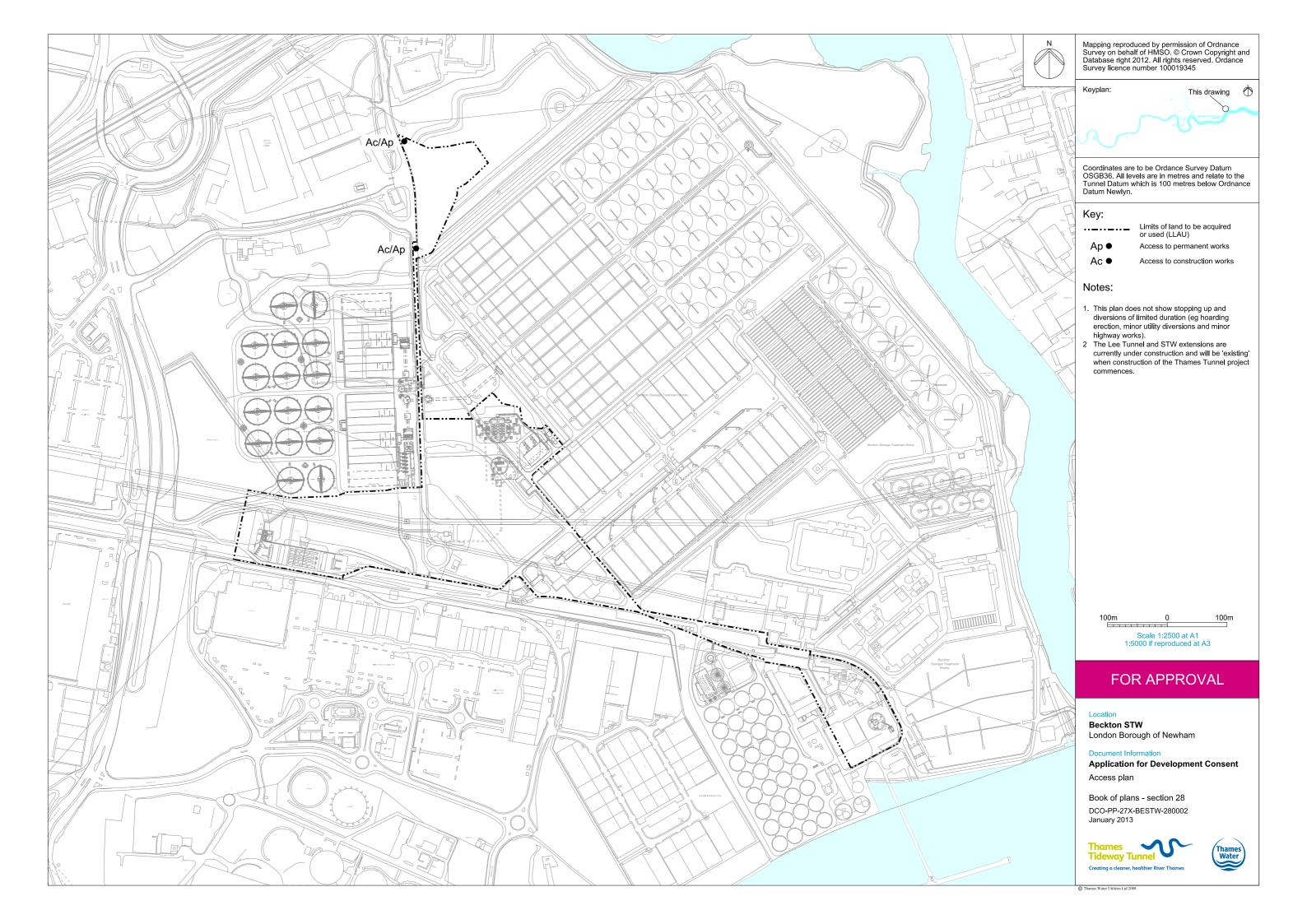
This volume is Volume 6

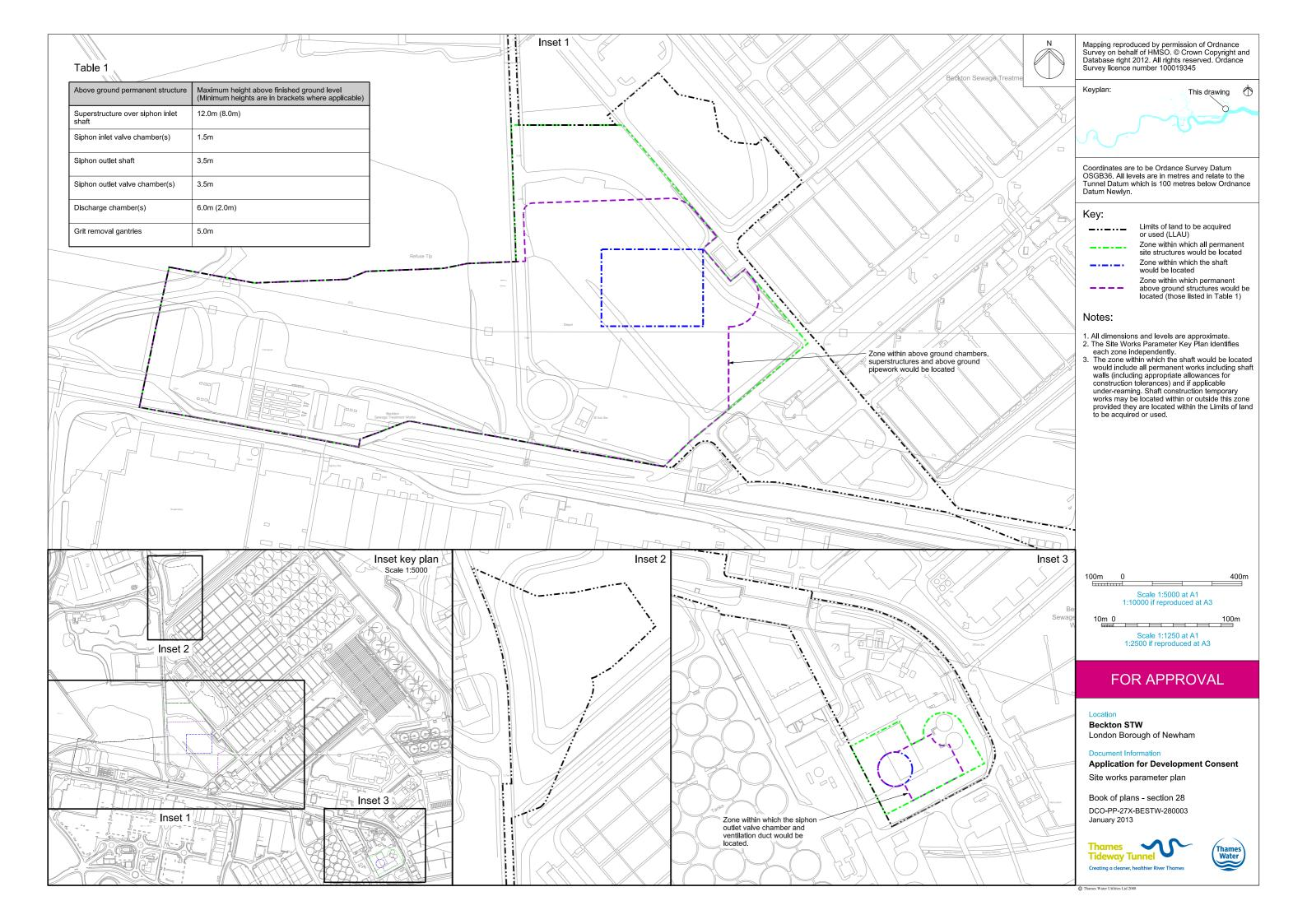
Volume 6

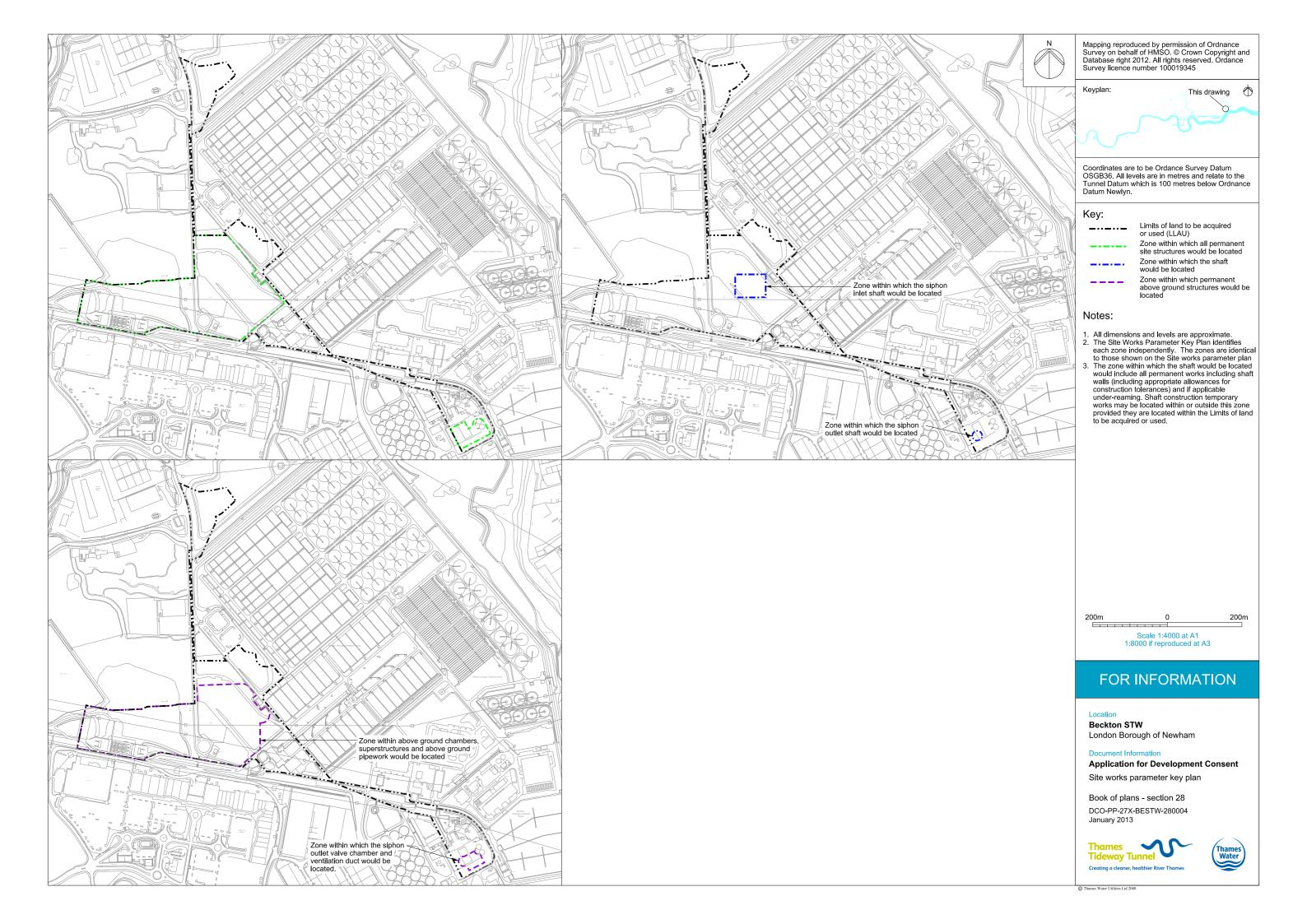
Drawing Title	Sheet No.	Drawing number				
Section 28: Beckton Sewage Treatment Works						
Location plan		DCO-PP-27X-BESTW-280001				
Access plan		DCO-PP-27X-BESTW-280002				
Site works parameter plan		DCO-PP-27X-BESTW-280003				
Site works parameter key plan		DCO-PP-27X-BESTW-280004				
Permanent works layout	1 of 4	DCO-PP-27X-BESTW-280005				
Permanent works layout	2 of 4	DCO-PP-27X-BESTW-280006				
Permanent works layout	3 of 4	DCO-PP-27X-BESTW-280007				
Permanent works layout	4 of 4	DCO-PP-27X-BESTW-280008				
Construction phases - phase 1 Site A Setup, shaft construction & siphon tunnelling		DCO-PP-27X-BESTW-280009				
Construction phases - phase 1 Site B Setup, shaft construction & other structures		DCO-PP-27X-BESTW-280010				
Construction phases - phase 2 Site A Flow transfer and other structures		DCO-PP-27X-BESTW-280011				
Highway layout during construction*	1 of 2	DCO-PP-27X-BESTW-280013				
Highway layout during construction*	2 of 2	DCO-PP-27X-BESTW-280014				
Permanent highway layout*	1 of 2	DCO-PP-27X-BESTW-280015				
Permanent highway layout*	2 of 2	DCO-PP-27X-BESTW-280016				

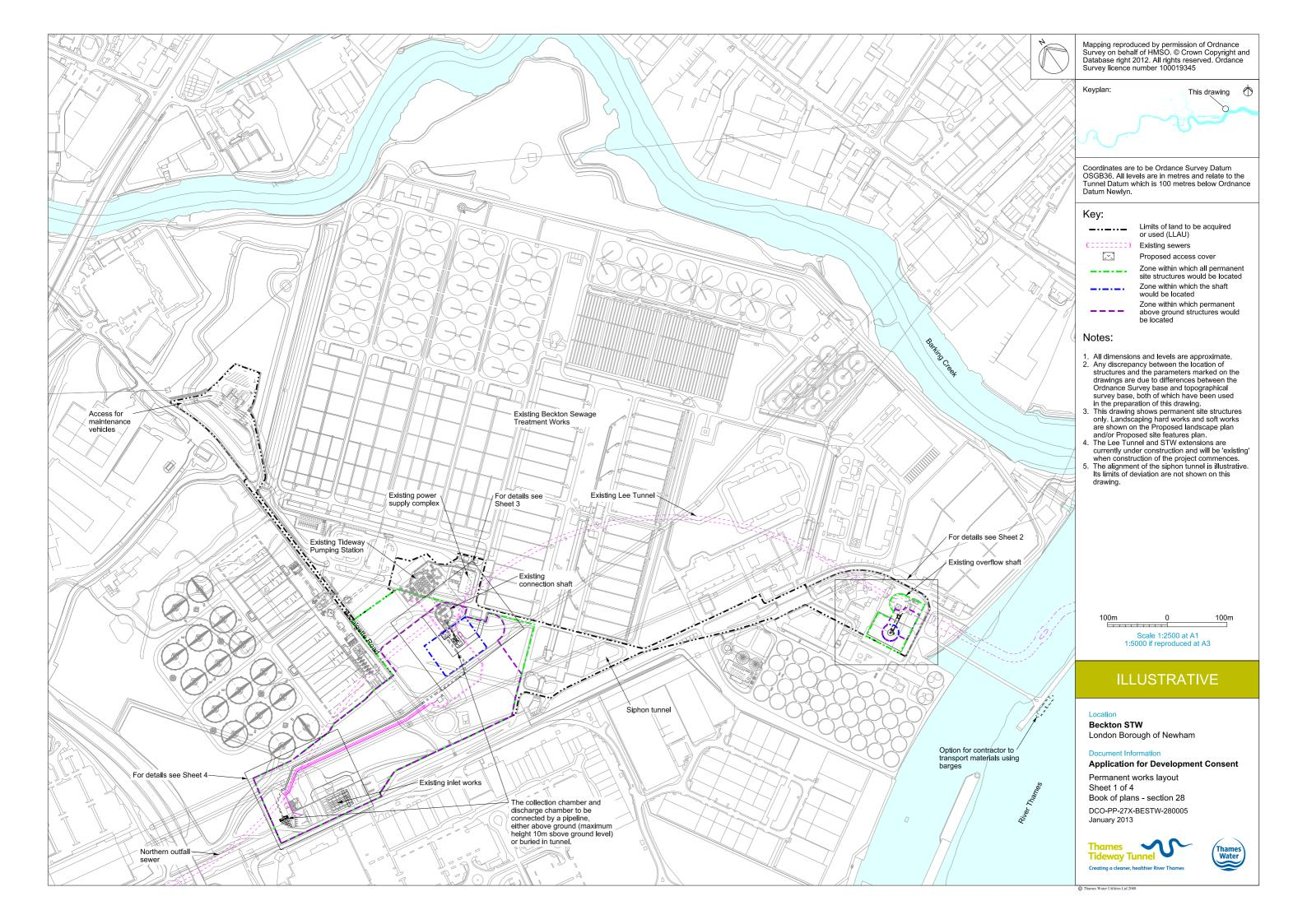
^{*} Schedules of associated highway works are located in the *Transport Assessment*

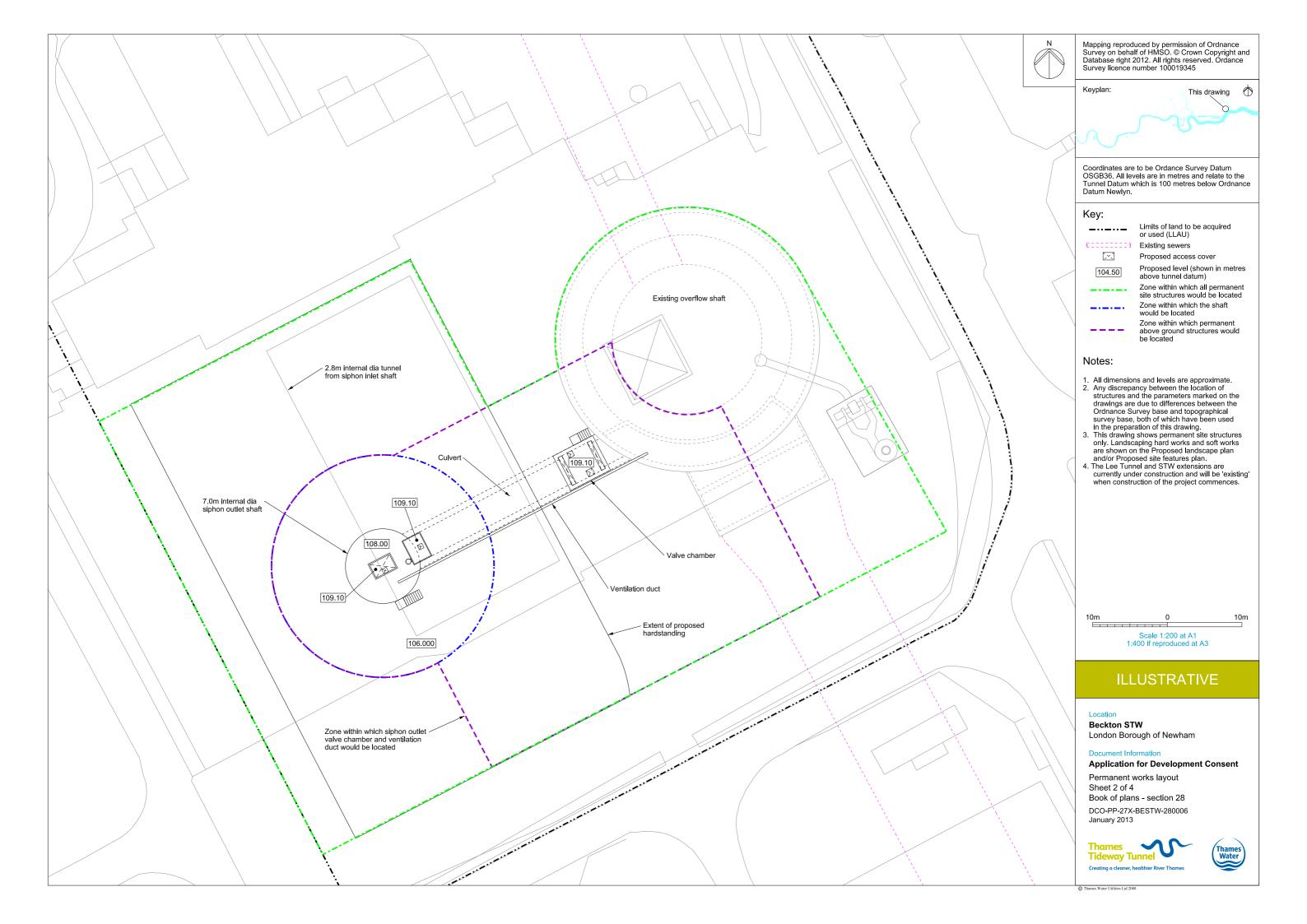


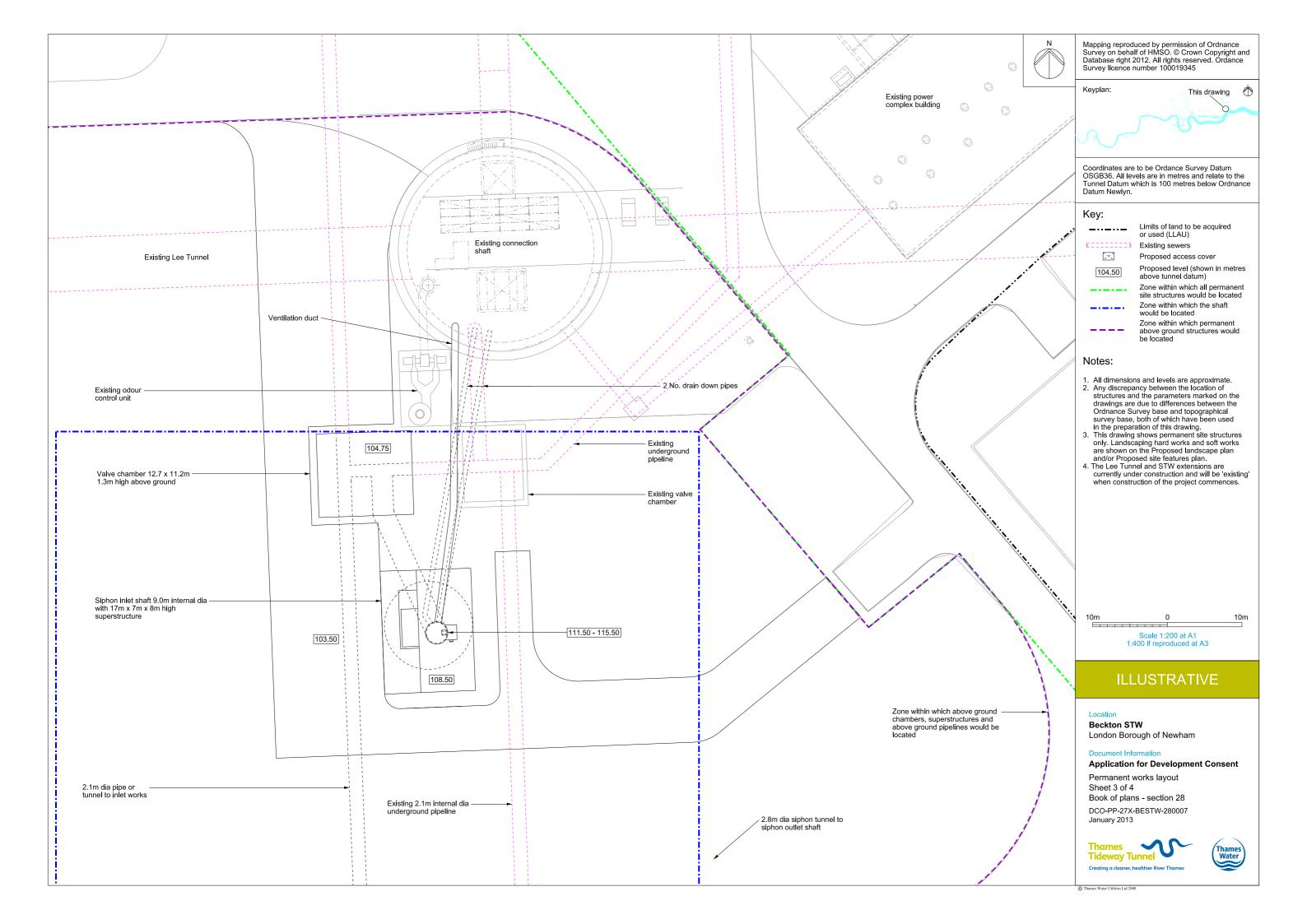


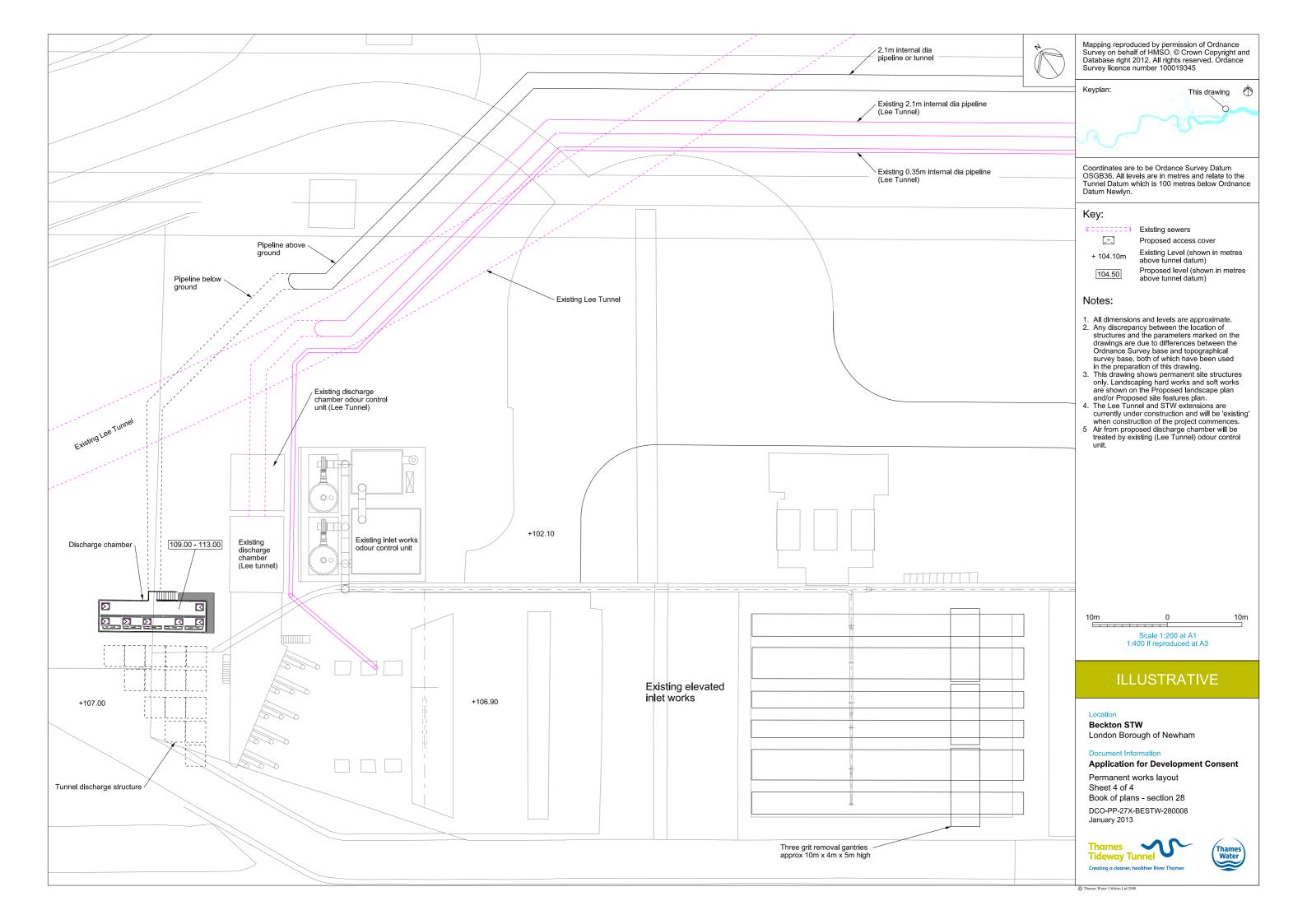


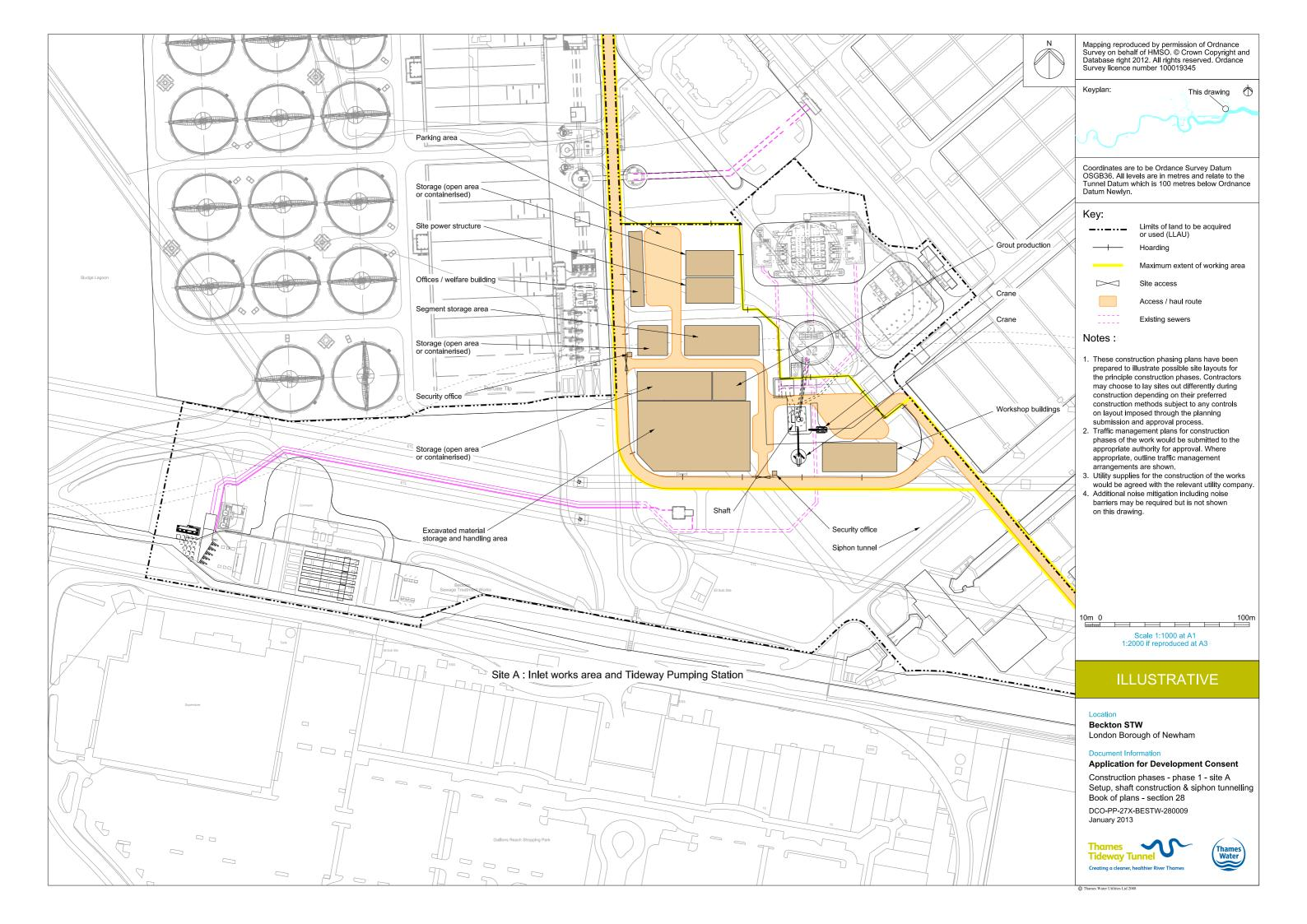


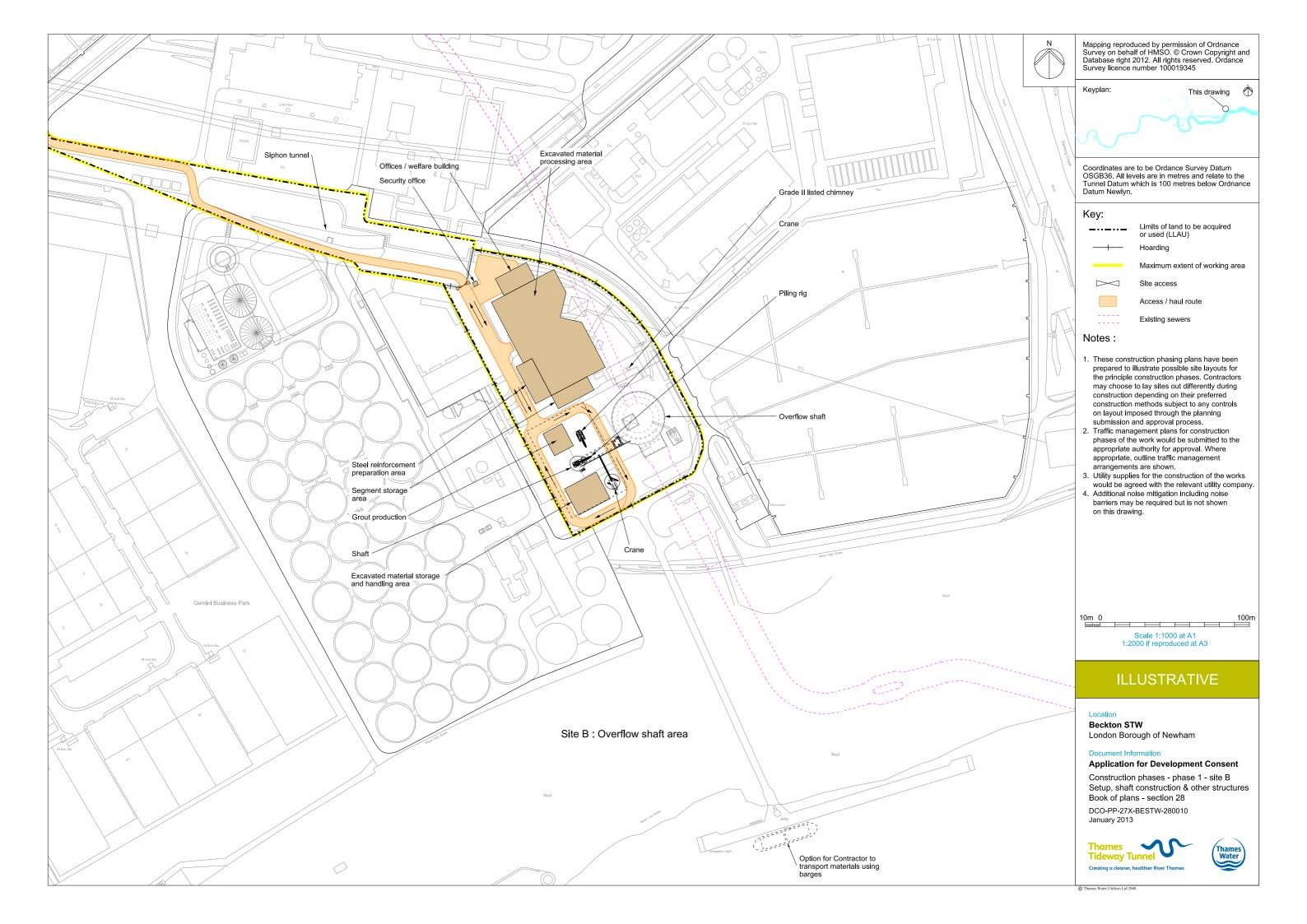


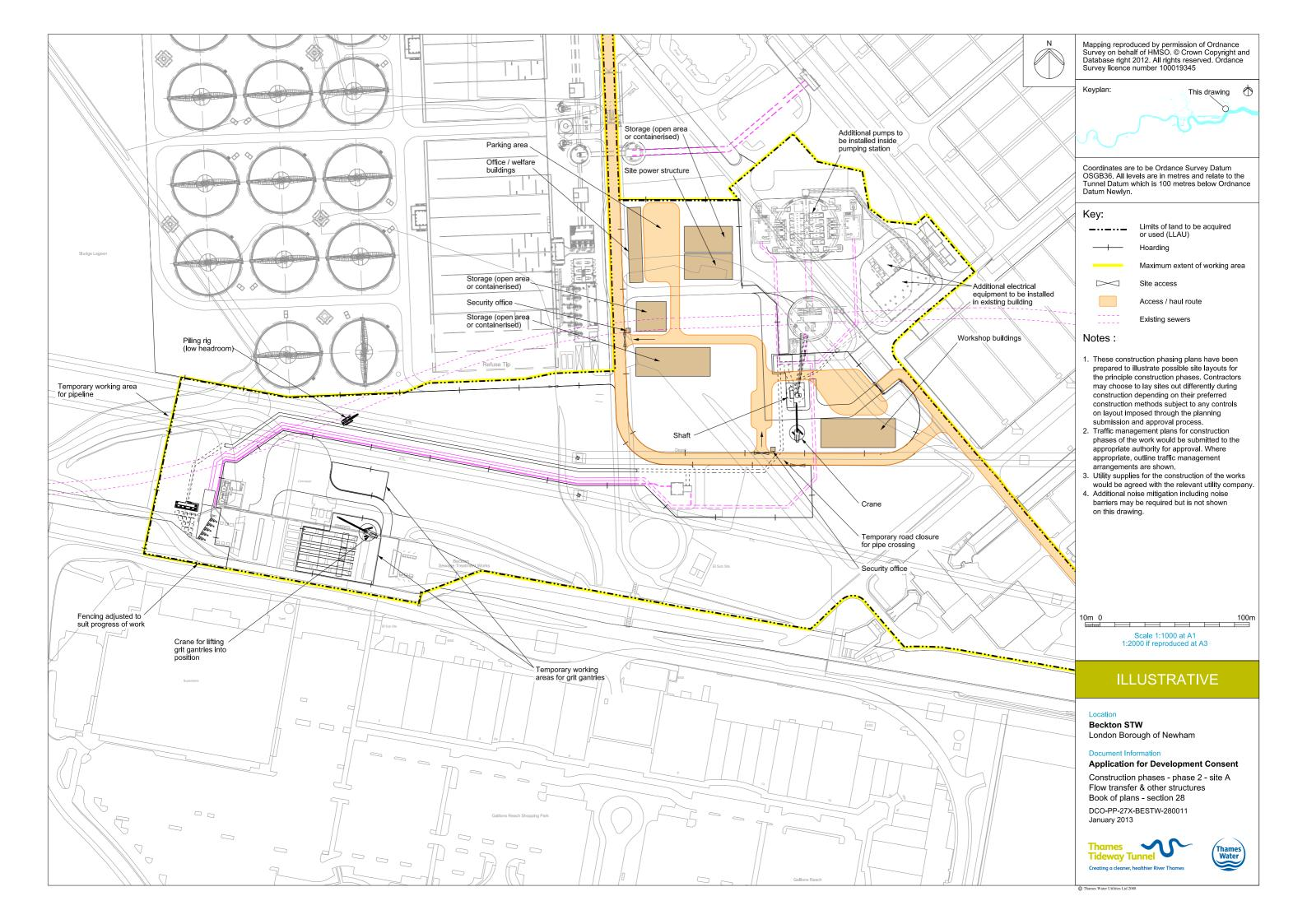


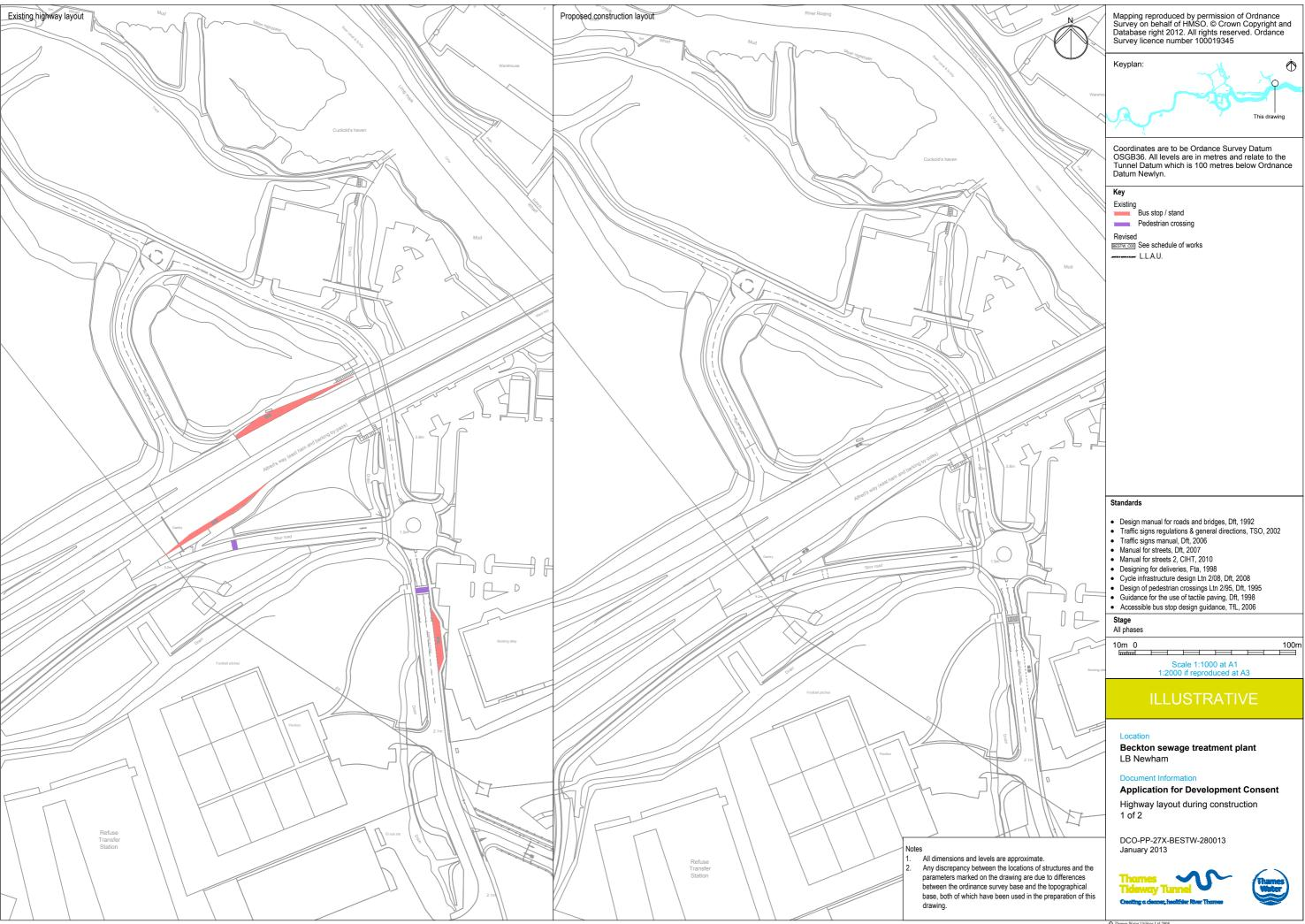


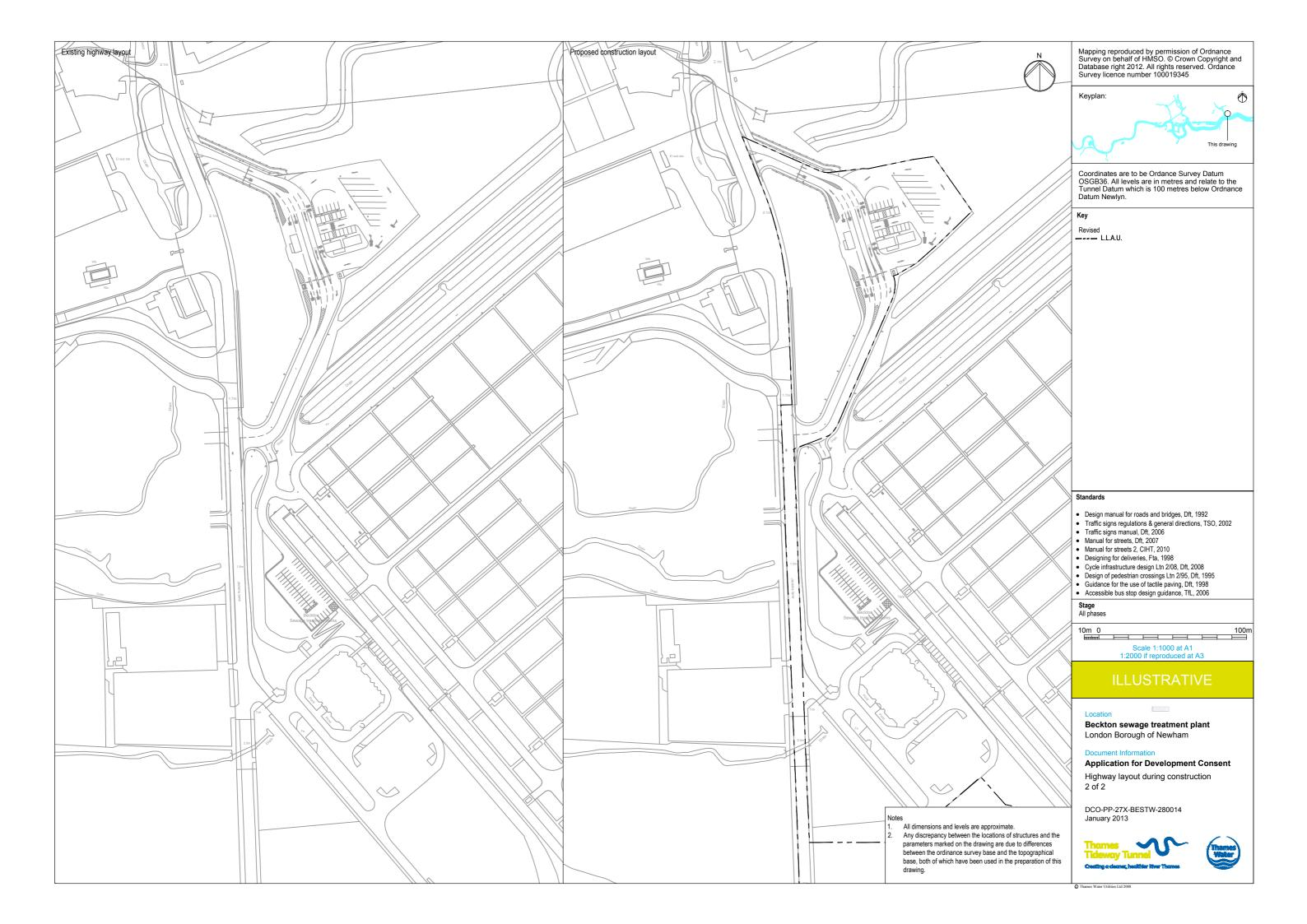


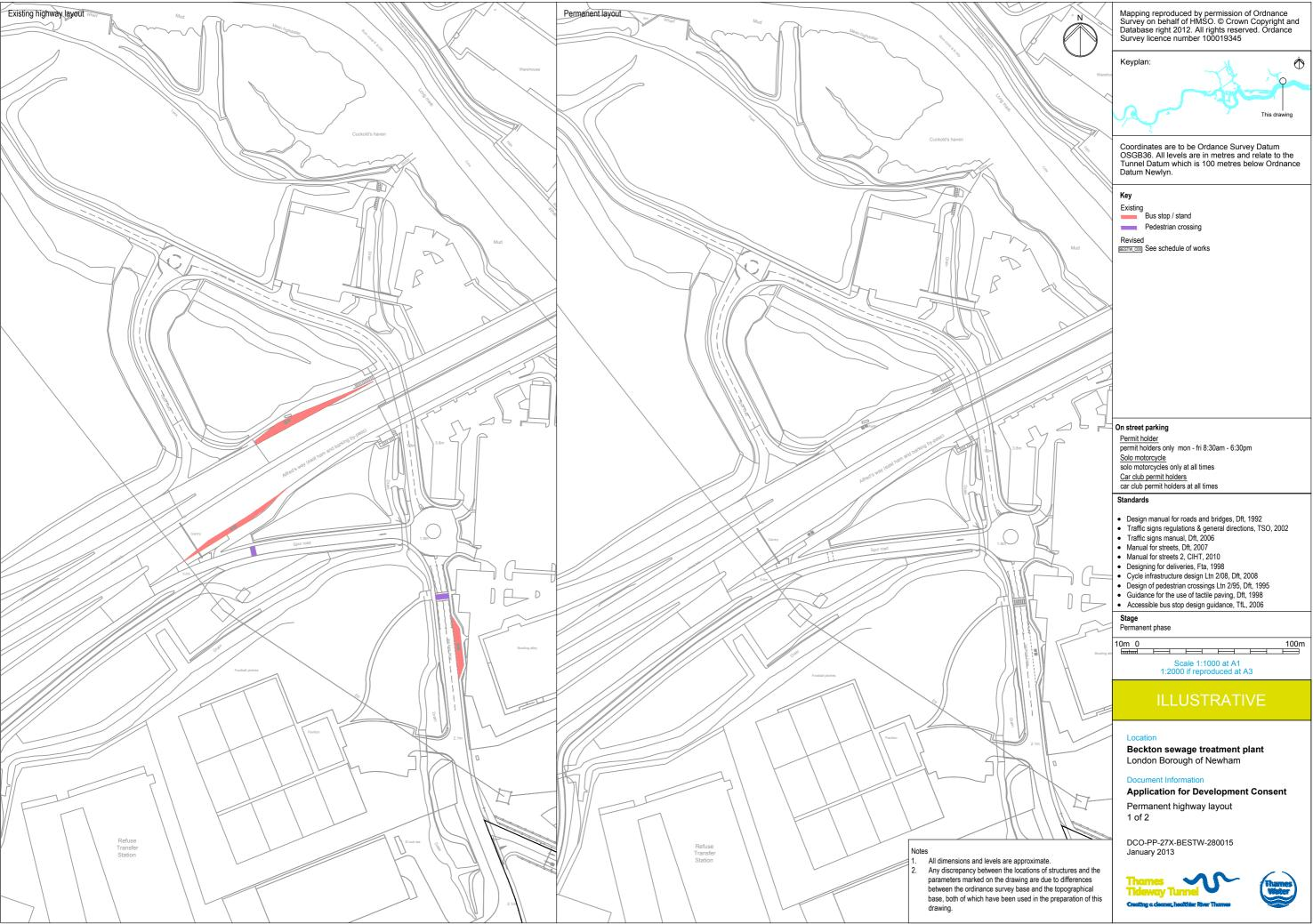














Copyright notice

Copyright © Thames Water Utilities Limited January 2013. All rights reserved.

Any plans, drawings, designs and materials (materials) submitted by Thames Water Utilities Limited (Thames Water) as part of this application for Development Consent to the Planning Inspectorate are protected by copyright. You may only use this material (including making copies of it) in order to (a) inspect those plans, drawings, designs and materials at a more convenient time or place; or (b) to facilitate the exercise of a right to participate in the pre-examination or examination stages of the application which is available under the Planning Act 2008 and related regulations. Use for any other purpose is prohibited and further copies must not be made without the prior written consent of Thames Water.

Thames Water Utilities Limited

Clearwater Court, Vastern Road, Reading RG1 8DB

The Thames Water logo and Thames Tideway Tunnel logo are © Thames Water Utilities Limited. All rights reserved.

