**Thames Tideway Tunnel** Thames Water Utilities Limited

# **Application for Development Consent**

Application Reference Number: WWO10001

# Book of Plans

Doc Ref: 2.20
Shad Thames Pumping Station

APFP Regulations 2009: Regulation **5(2)(k), (o)** 

Hard copy available in

Box **62** Folder **B** January 2013






This page is intentionally left blank

## **Application for Development Consent: Book of Plans**

Box	Folder/Volume	Section	Location	Drawing type or site location
61		1	Project-wide drawings	Works plan and sections
	1	2	Project-wide drawings	Land acquisition plans
		3	Project-wide drawings	Land plans
		4	Project-wide drawings	Crown and special category land plans
		5	Site drawings	Acton Storm Tanks
		6	Site drawings	Hammersmith Pumping Station
	2	7	Site drawings	Barn Elms
		8	Site drawings	Putney Embankment Foreshore
		9	Site drawings	Carnwath Road Riverside
	3	10	Site drawings	Dormay Street
		11	Site drawings	King George's Park
		12	Site drawings	Falconbrook Pumping Station
		13	Site drawings	Cremorne Wharf Depot
		14	Site drawings	Chelsea Embankment Foreshore
		15	Site drawings	Kirtling Street
62	4	16	Site drawings	Heathwall Pumping Station
		17	Site drawings	Albert Embankment Foreshore
		18	Site drawings	Victoria Embankment Foreshore
		19	Site drawings	Blackfriars Bridge Foreshore
	5	20	Site drawings	Shad Thames Pumping Station
		21	Site drawings	Chambers Wharf
		22	Site drawings	Earl Pumping Station
		23	Site drawings	Deptford Church Street
		24	Site drawings	Greenwich Pumping Station
	6	25	Site drawings	King Edward Memorial Park Foreshore
		26	Site drawings	Bekesbourne Street
		27	Site drawings	Abbey Mils Pumping Station
		28	Site drawings	Beckton Sewage Treatment Works.
		29	Project-wide drawings	Ventilation columns
				-

## List of Volumes

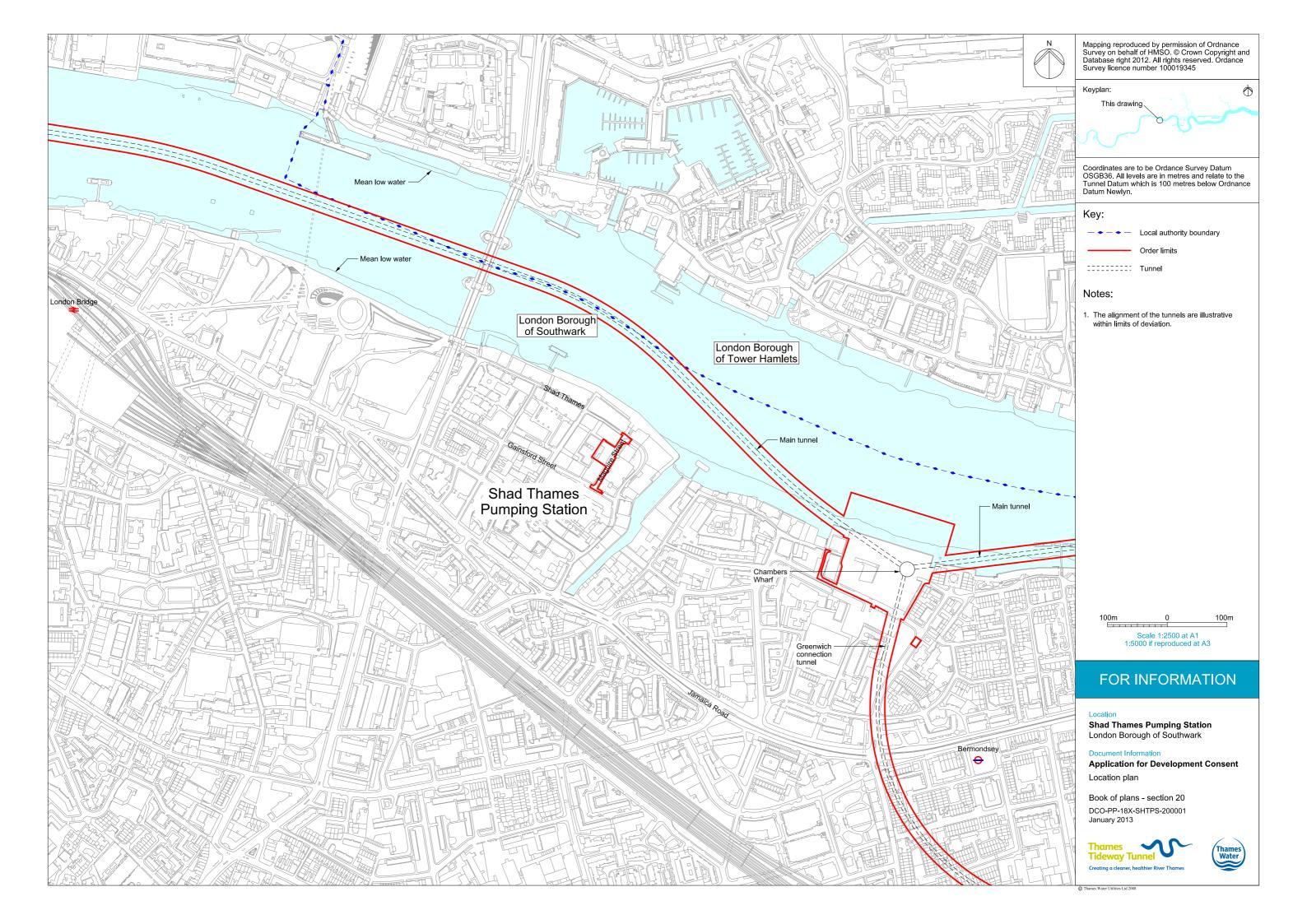
This volume is Volume 5

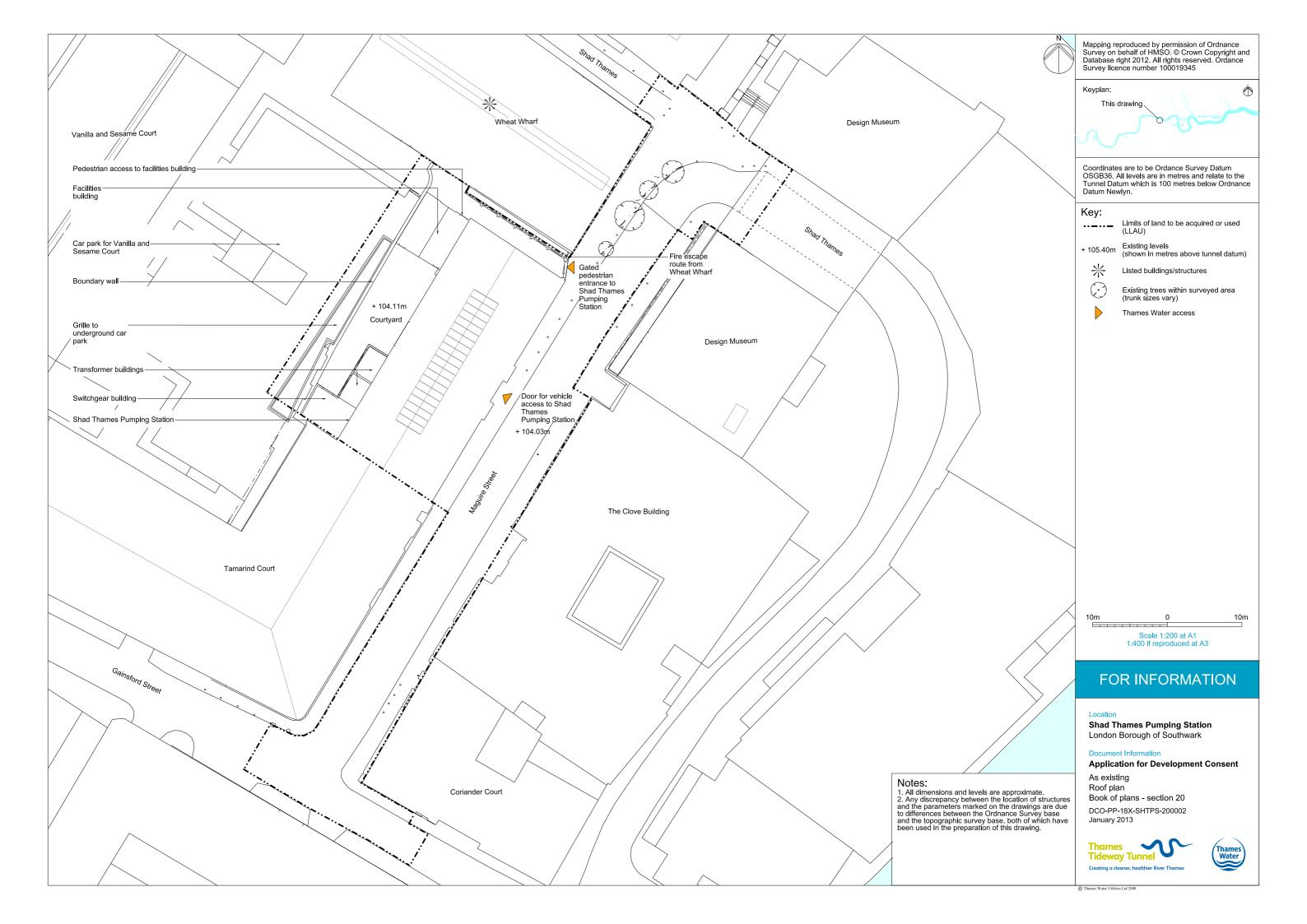


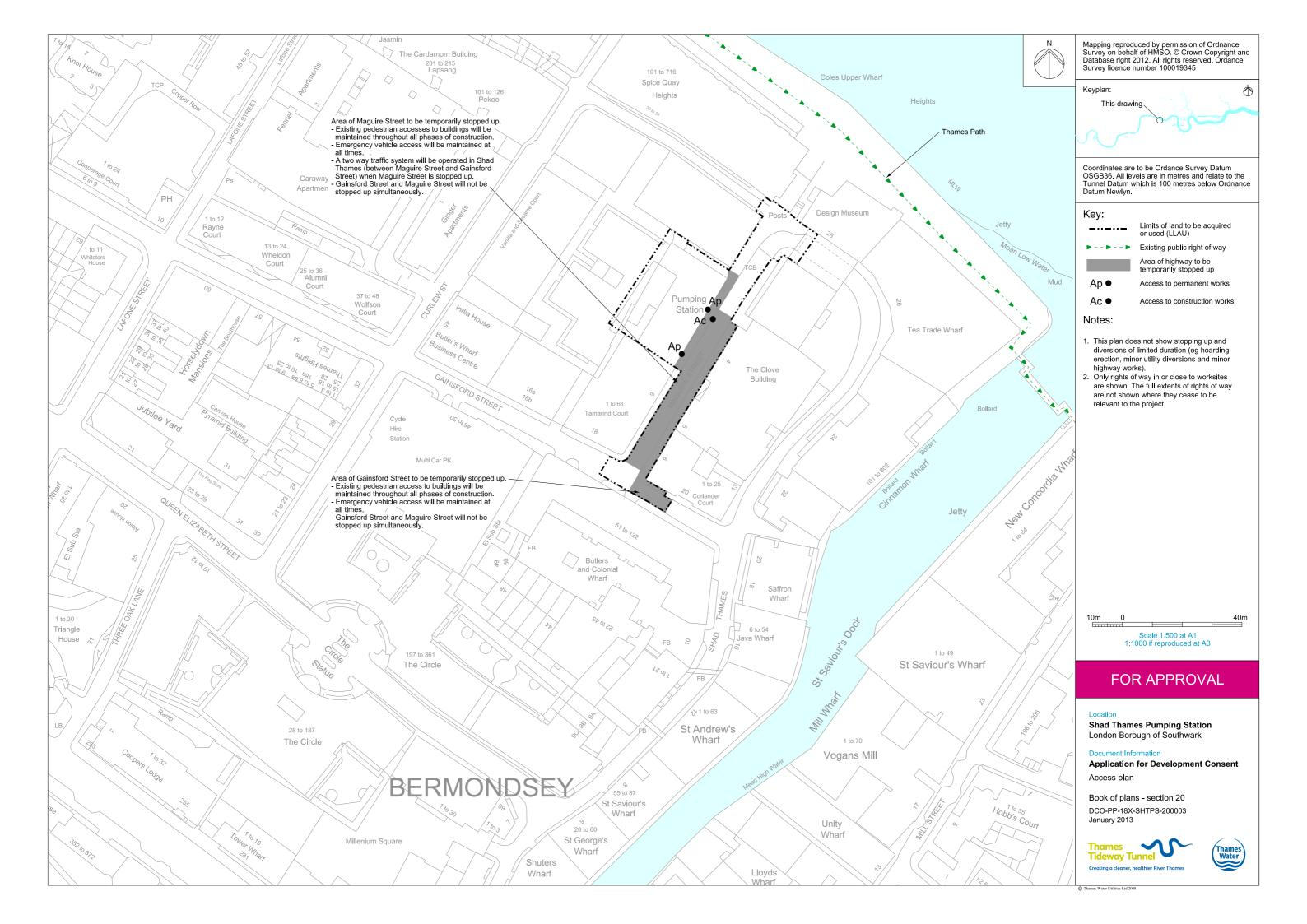
List	of	contents
LISt		oomento

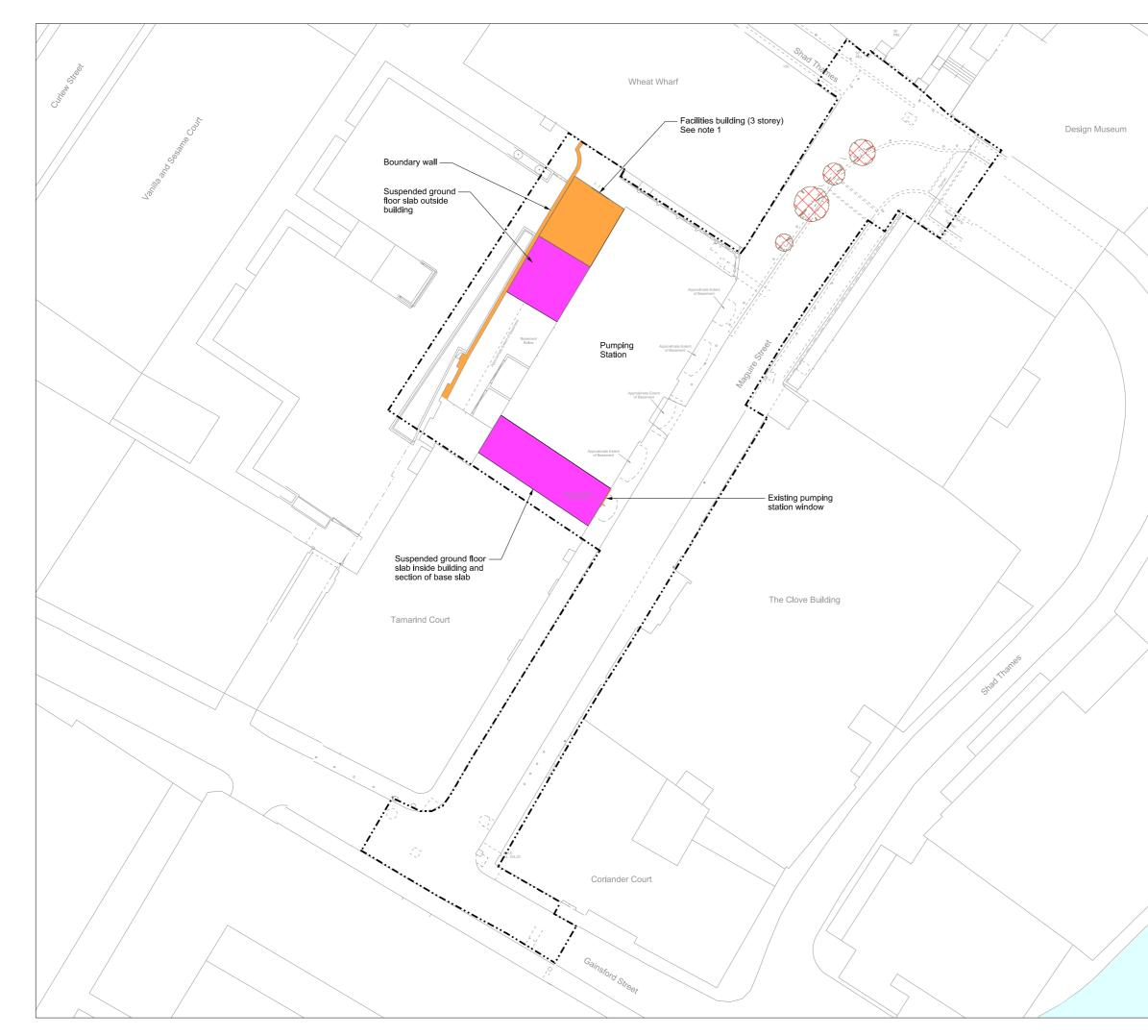
Drawing Title	Sheet No.	Drawing number
Section 20: Shad Thames Pumping Station		
Location plan		DCO-PP-18X-SHTPS-200001
As existing roof plan		DCO-PP-18X-SHTPS-200002
Access plan		DCO-PP-18X-SHTPS-200003
Demolition and site clearance		DCO-PP-18X-SHTPS-200004
Site works parameter plan		DCO-PP-18X-SHTPS-200005
Permanent works layout		DCO-PP-18X-SHTPS-200006
Proposed roof plan		DCO-PP-18X-SHTPS-200007
Building ground floor layout plan		DCO-PP-18X-SHTPS-200008
Building first floor layout plan		DCO-PP-18X-SHTPS-200009
As existing and proposed west elevation		DCO-PP-18X-SHTPS-200010
As existing and proposed east elevation		DCO-PP-18X-SHTPS-200011
As existing north and south elevations		DCO-PP-18X-SHTPS-200012
Proposed north and south elevation and Section AA		DCO-PP-18X-SHTPS-200013
Construction phases - phase 1 Pumping station modification works		DCO-PP-18X-SHTPS-200014
Construction phases - phase 2 Pumping station modification works		DCO-PP-18X-SHTPS-200015
Construction phases - phase 3 Pumping station modification works		DCO-PP-18X-SHTPS-200016
Highway layout during construction - Phase 1*		DCO-PP-18X-SHTPS-200022
Highway layout during construction - Phase 2*		DCO-PP-18X-SHTPS-200023
Highway layout during construction - Phase 3*		DCO-PP-18X-SHTPS-200024
Permanent highway layout*		DCO-PP-18X-SHTPS-200025

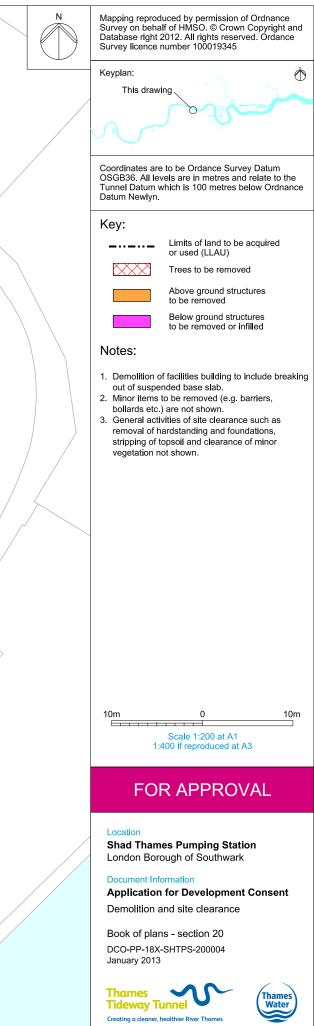
\* Schedules of associated highway works are located in the Transport Assessment

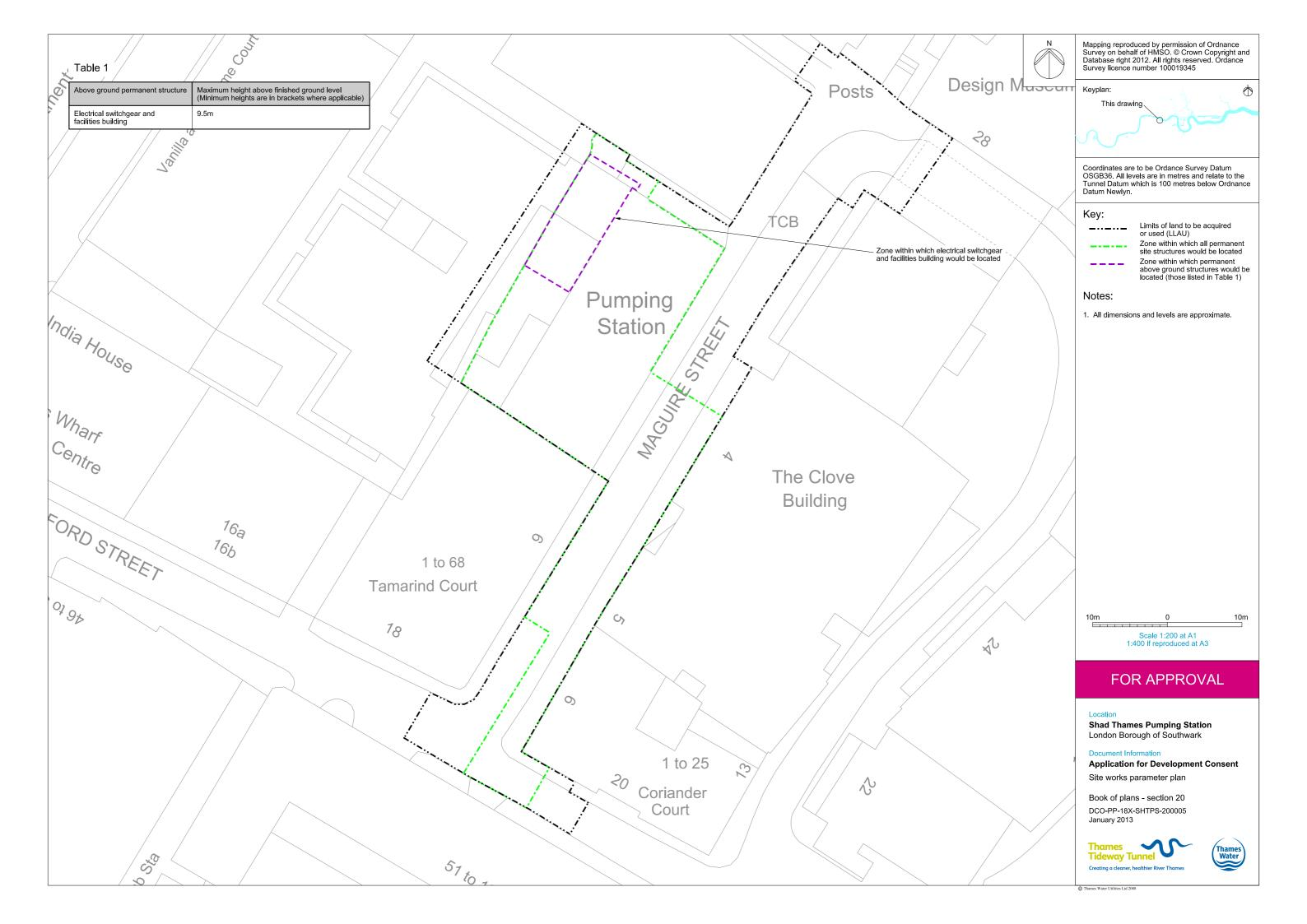


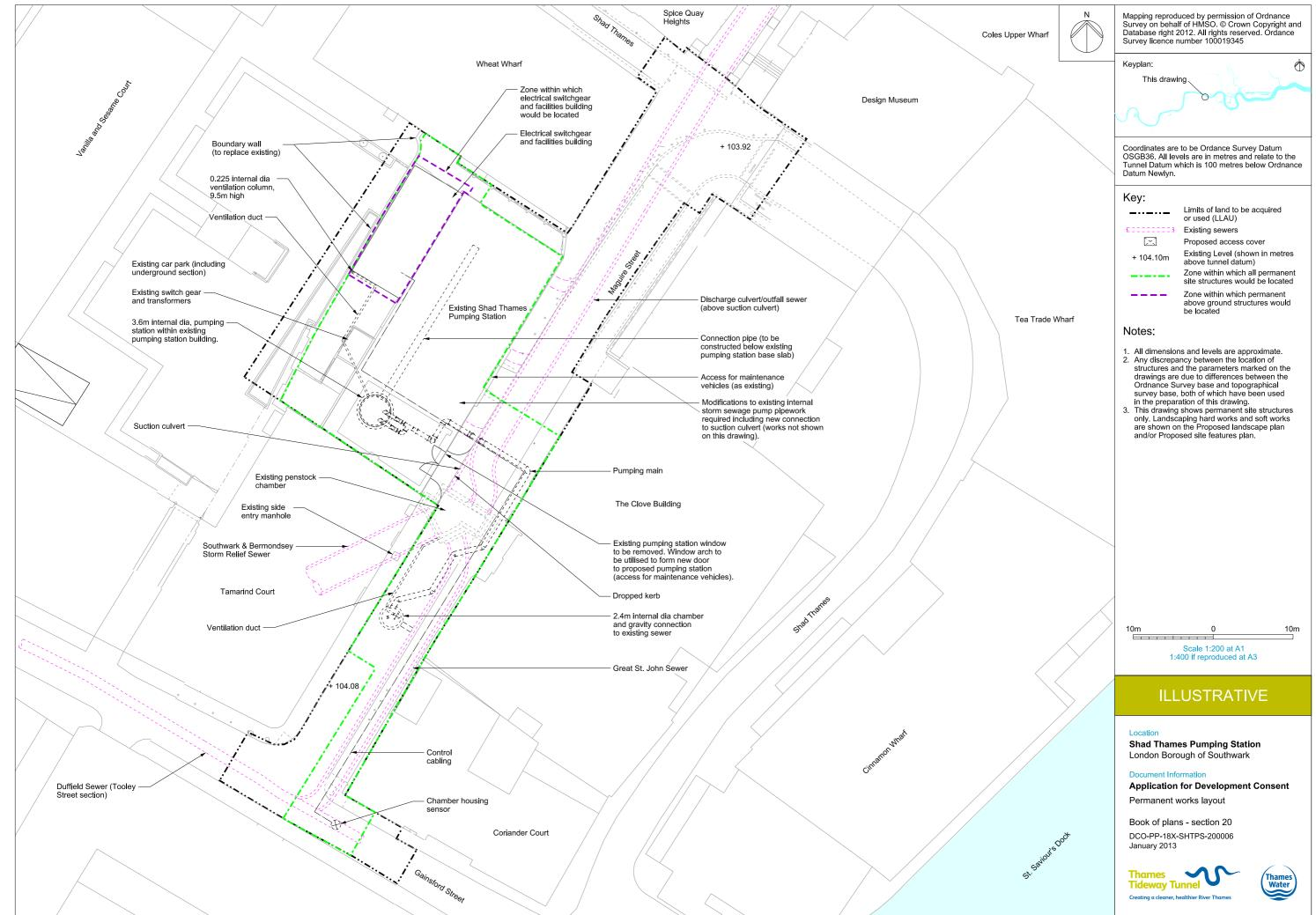


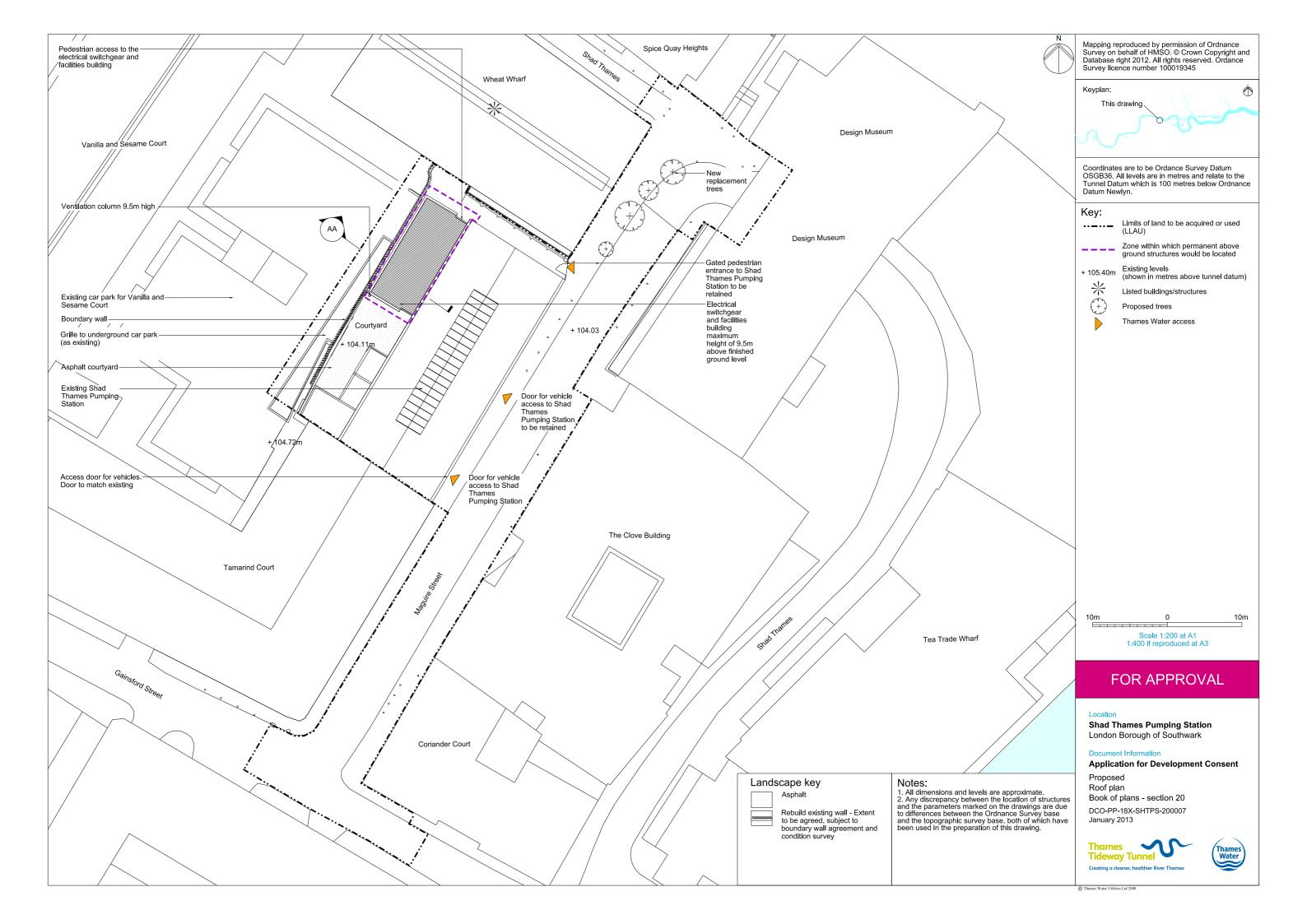


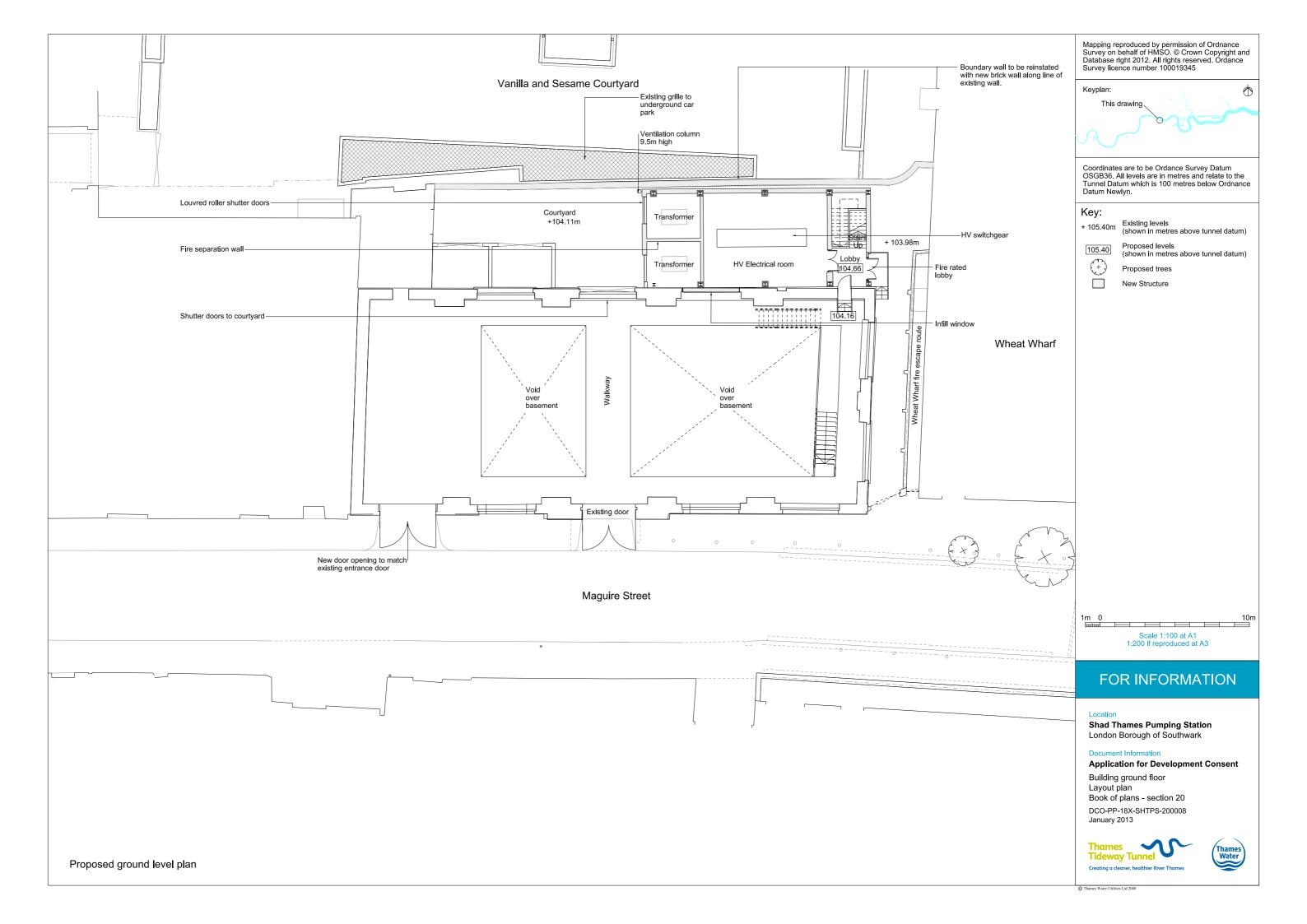


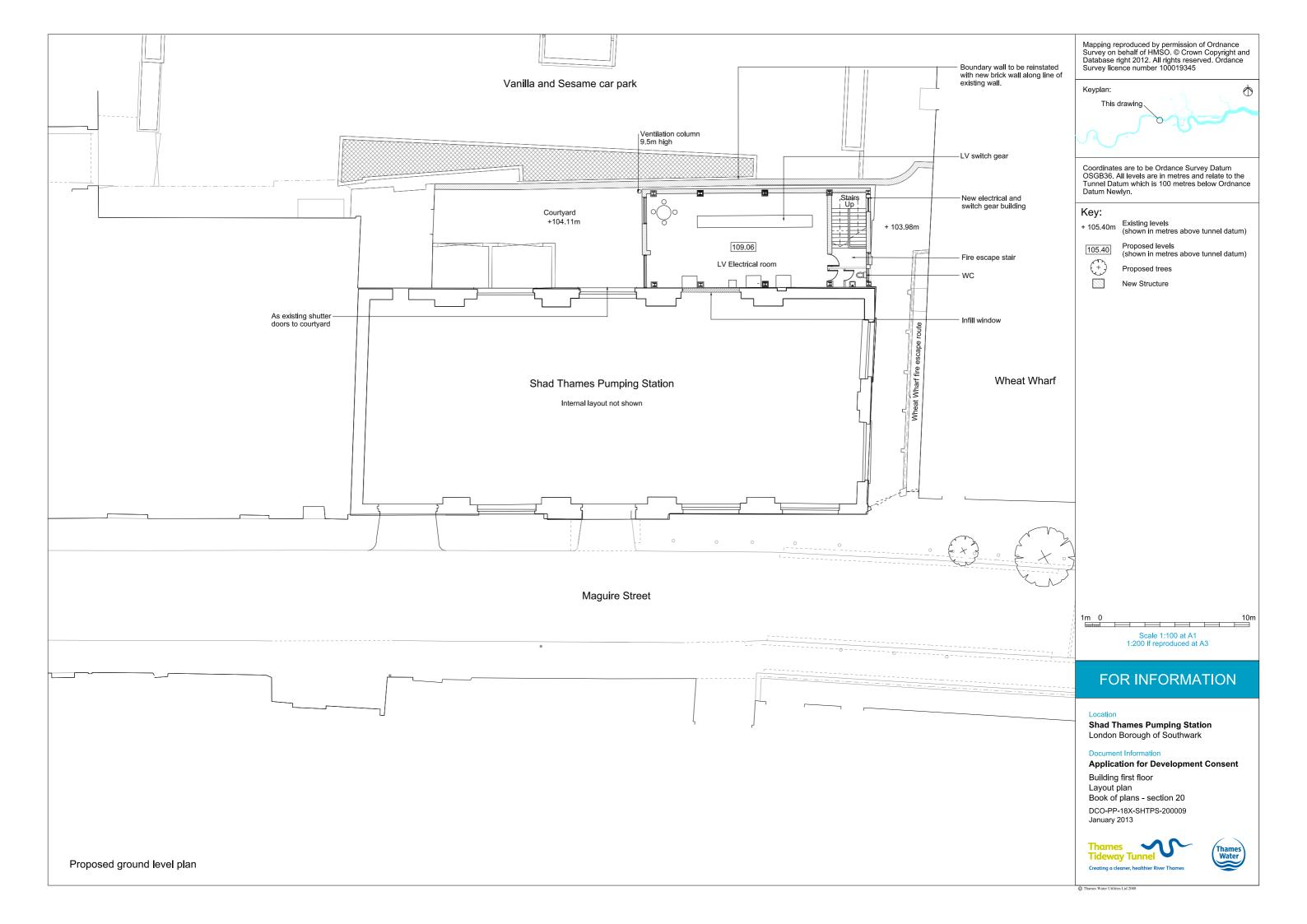


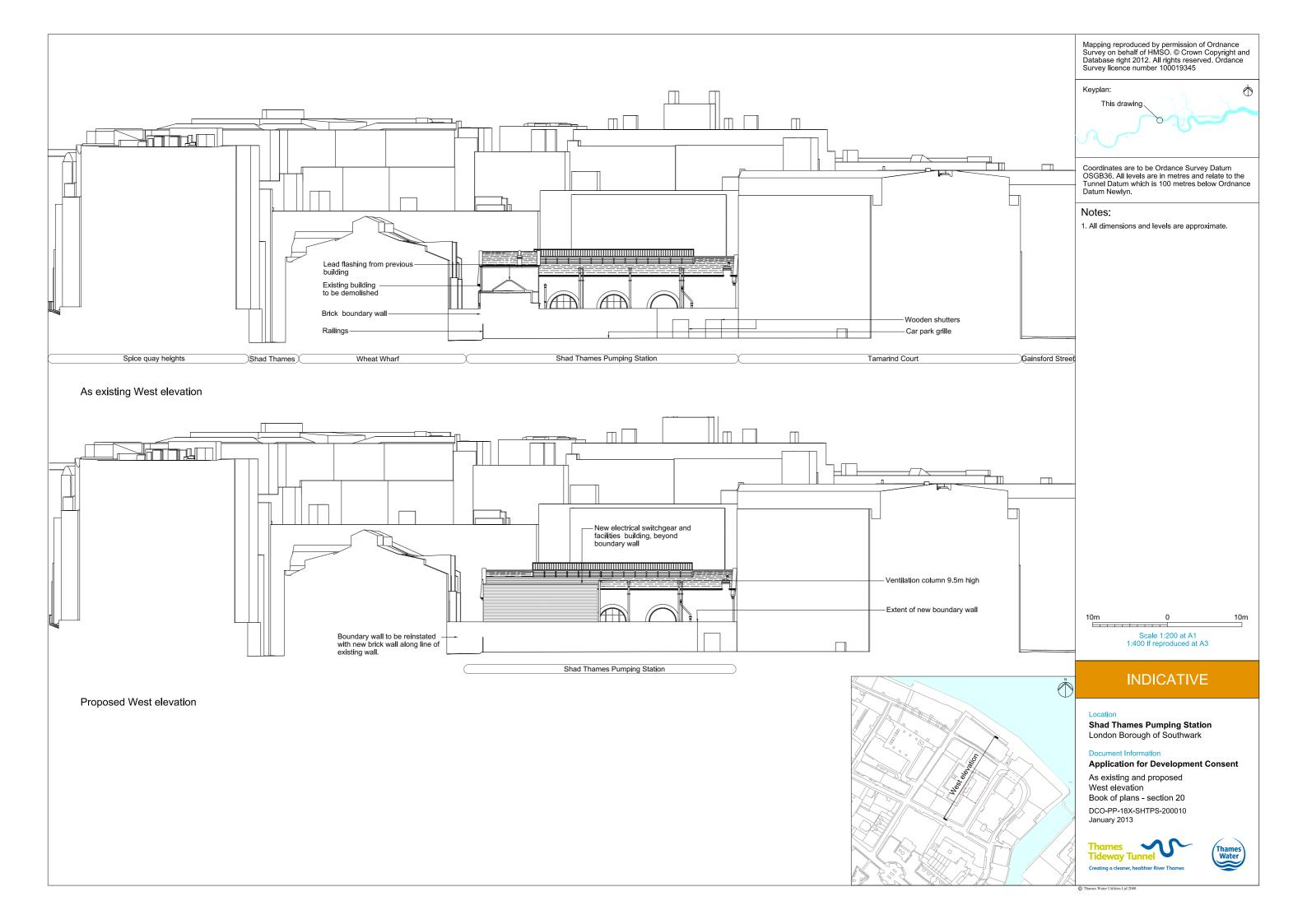


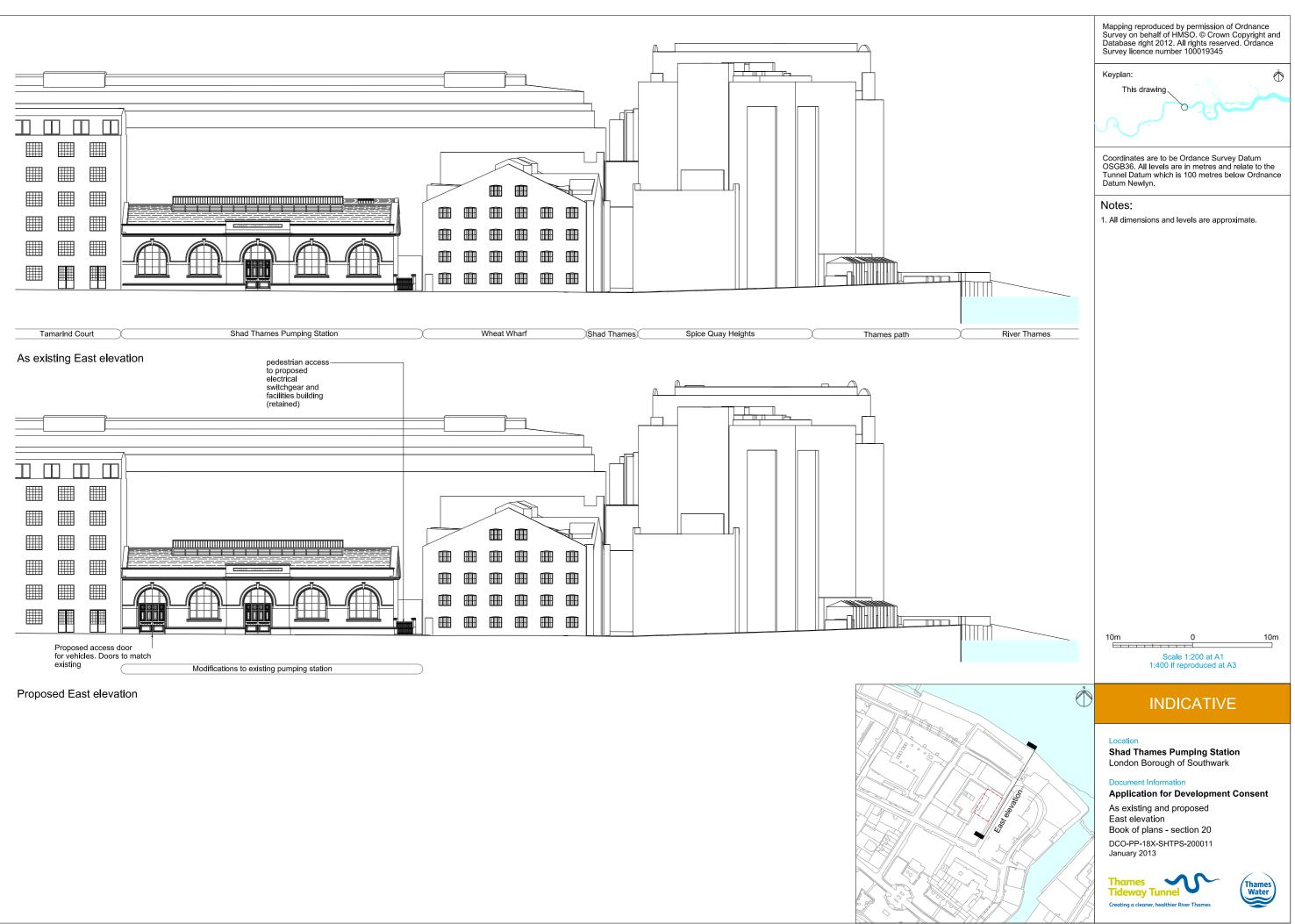




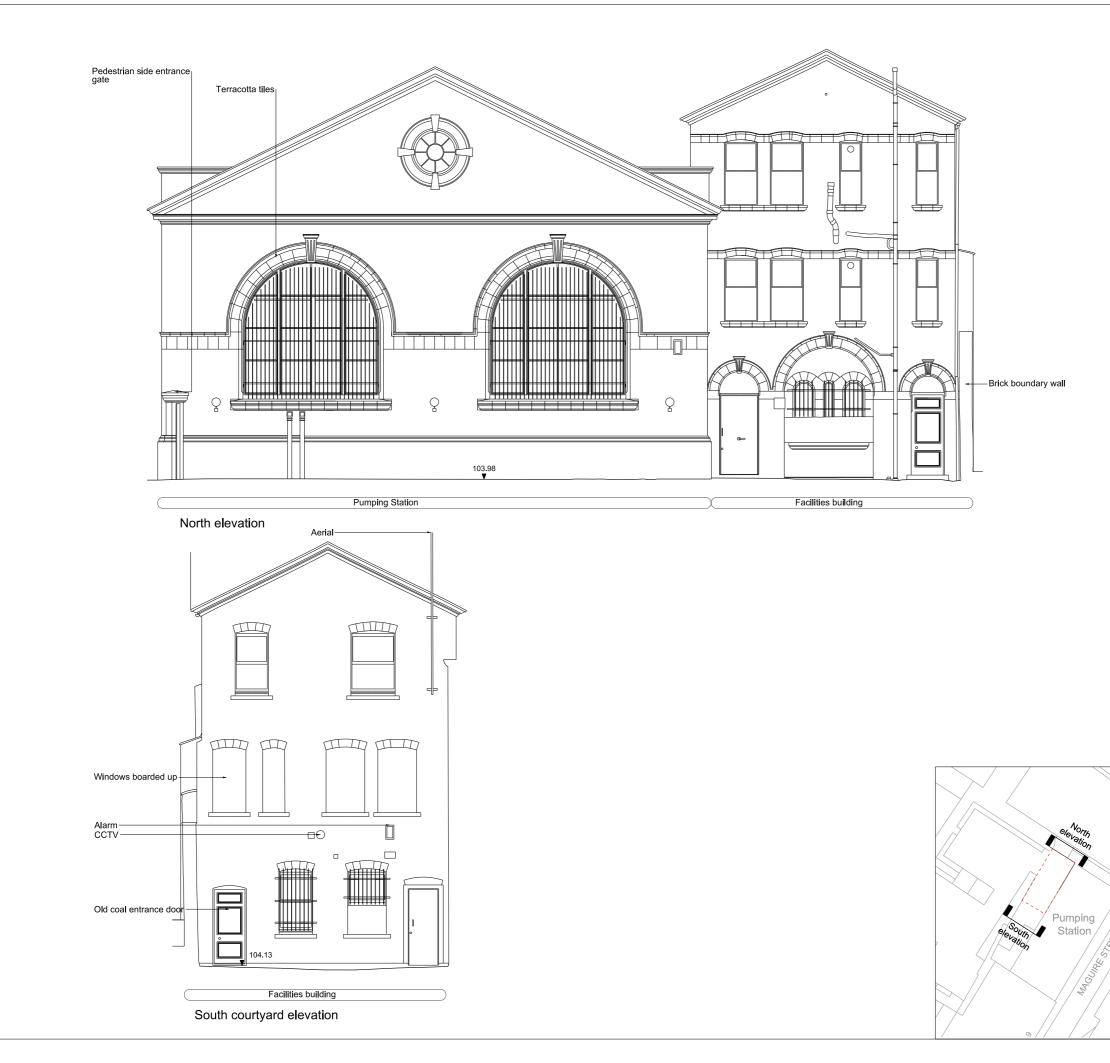





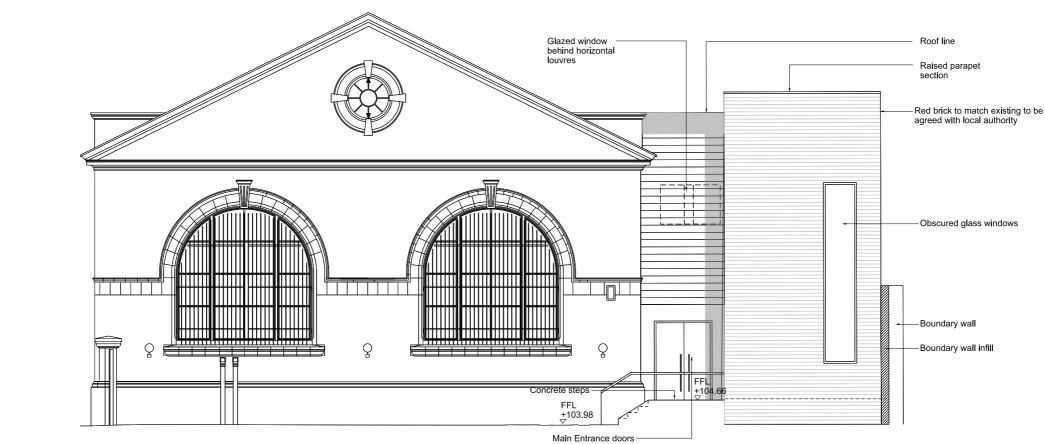




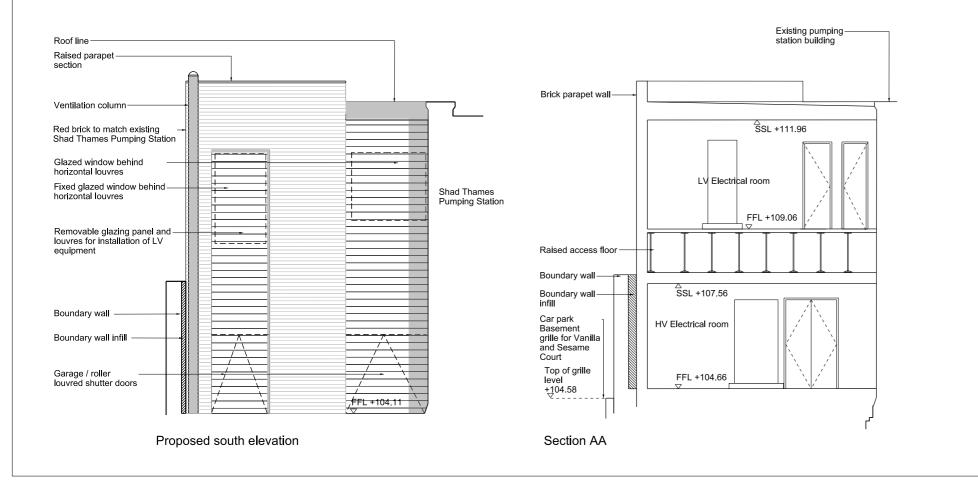
C Thames Water Utilities Ltd 2008

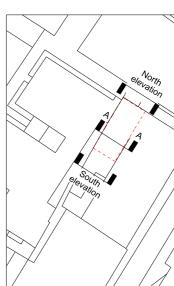




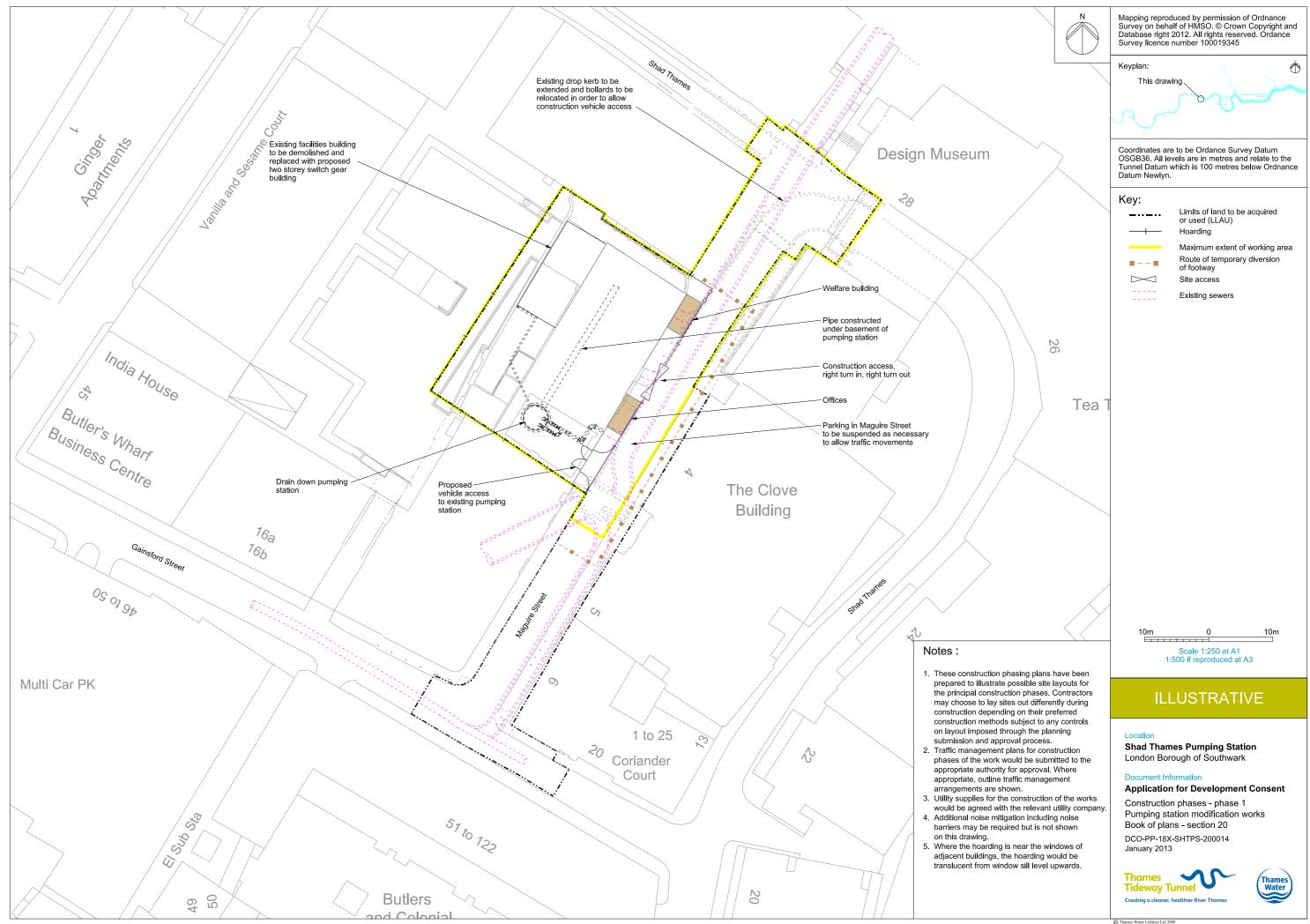


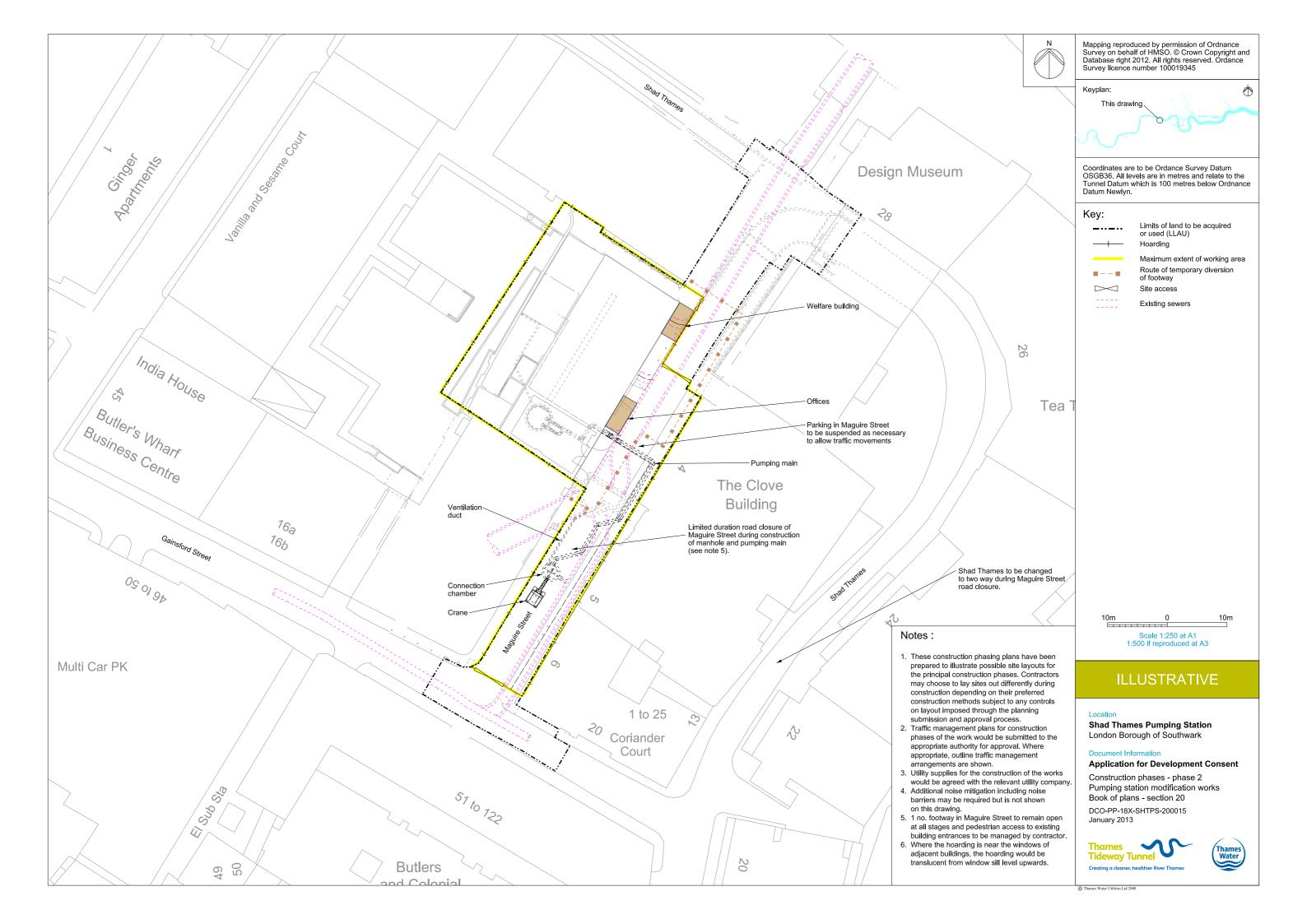
Proposed north elevation

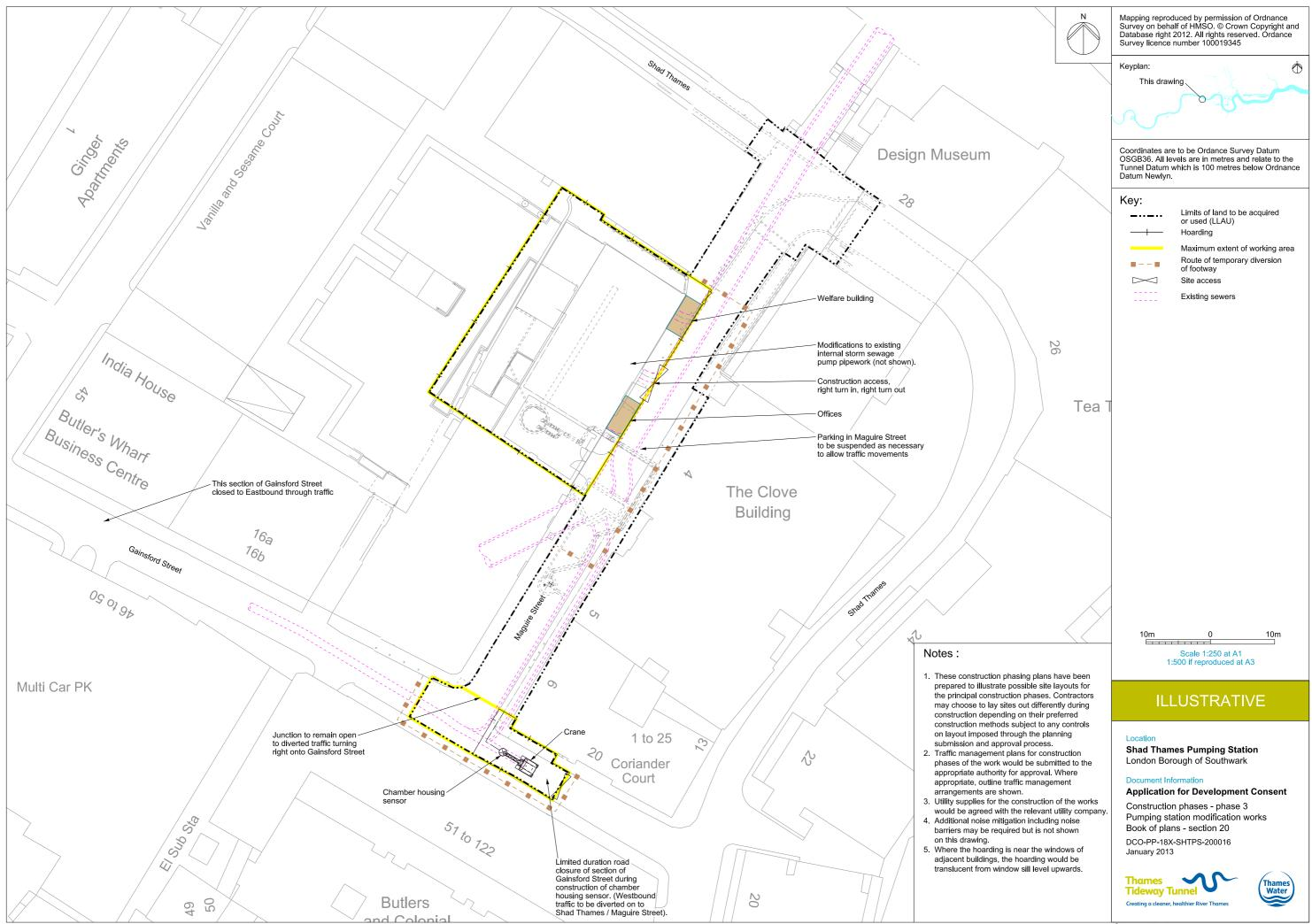




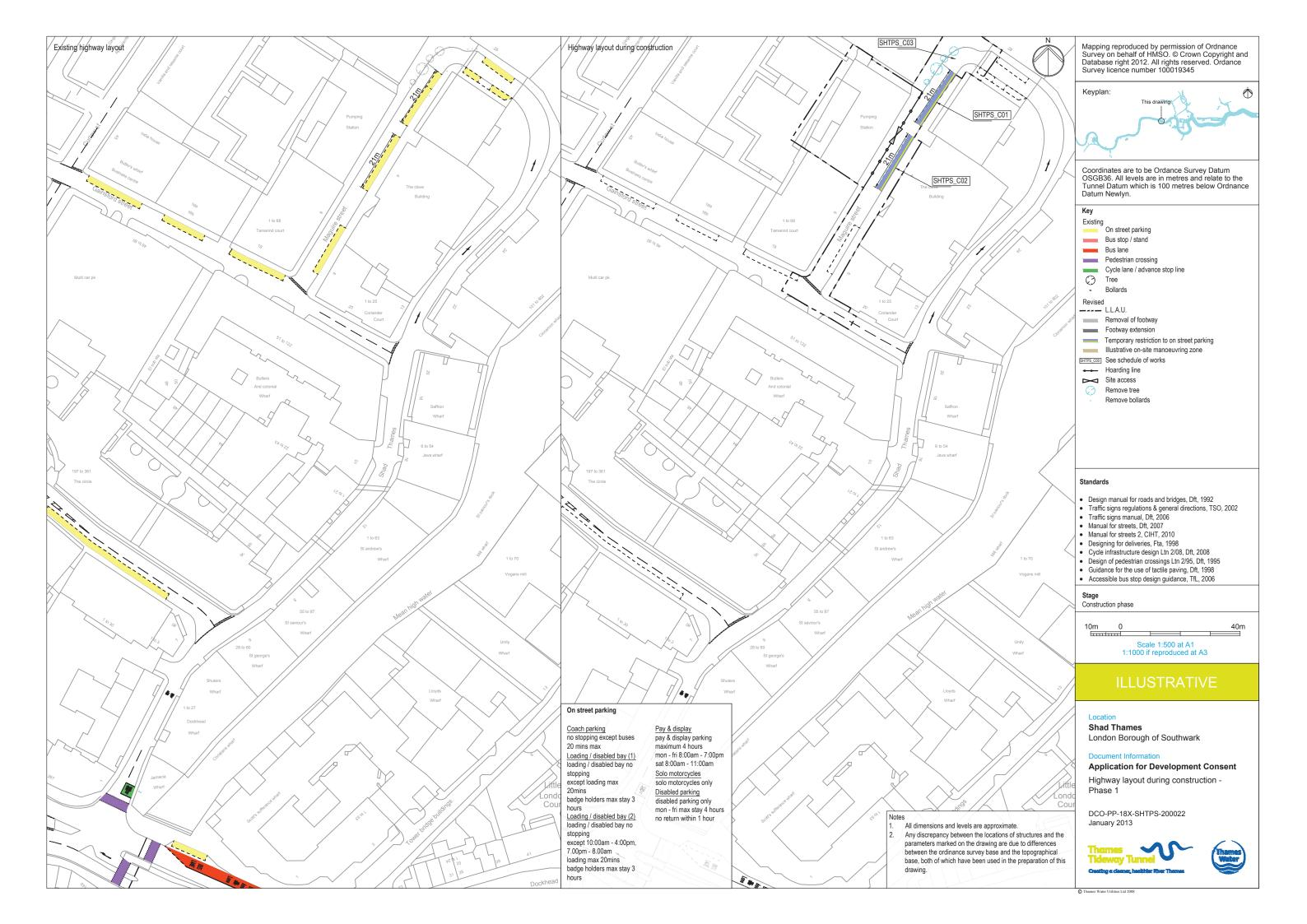
Mapping reproduced by permission of Ordnance Survey on behalf of HMSO. © Crown Copyright and Database right 2012. All rights reserved. Ordance Survey licence number 100019345 Keyplan: Ď This drawing Coordinates are to be Ordance Survey Datum OSGB36. All levels are in metres and relate to the Tunnel Datum which is 100 metres below Ordnance Datum Newlyn. 4m 1m \_\_\_\_\_ Scale 1:50 at A1 1:100 if reproduced at A3  $\bigcirc$ FOR INFORMATION Locatio Shad Thames Pumping Station London Borough of Southwark Document Information Application for Development Consent Proposed north and south elevations and Section AA Book of plans - section 20 DCO-PP-18X-SHTPS-200013 January 2013 Thames ~ Thames **Tideway Tunnel** Creating a Thames Water Utilities Ltd 2008

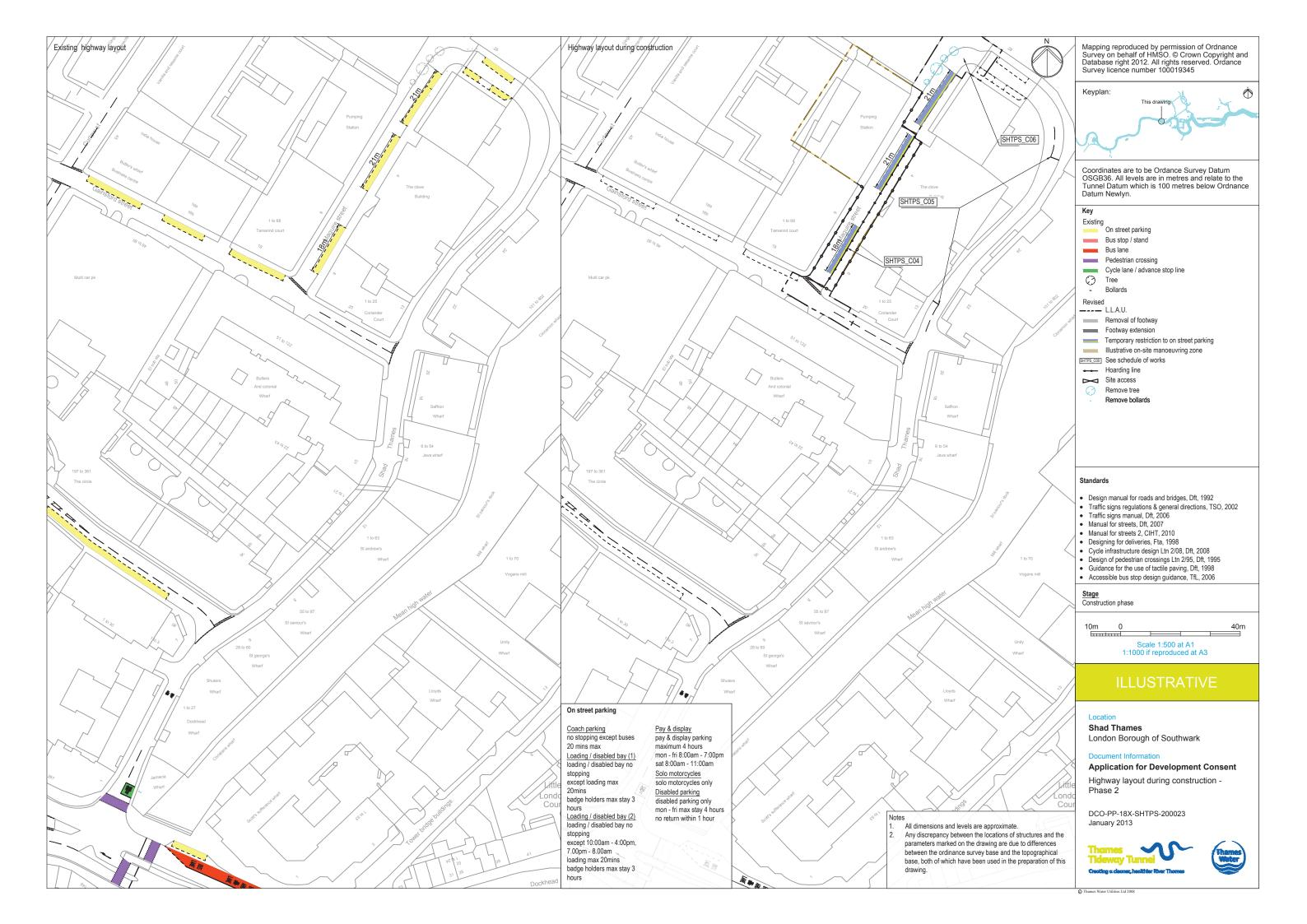


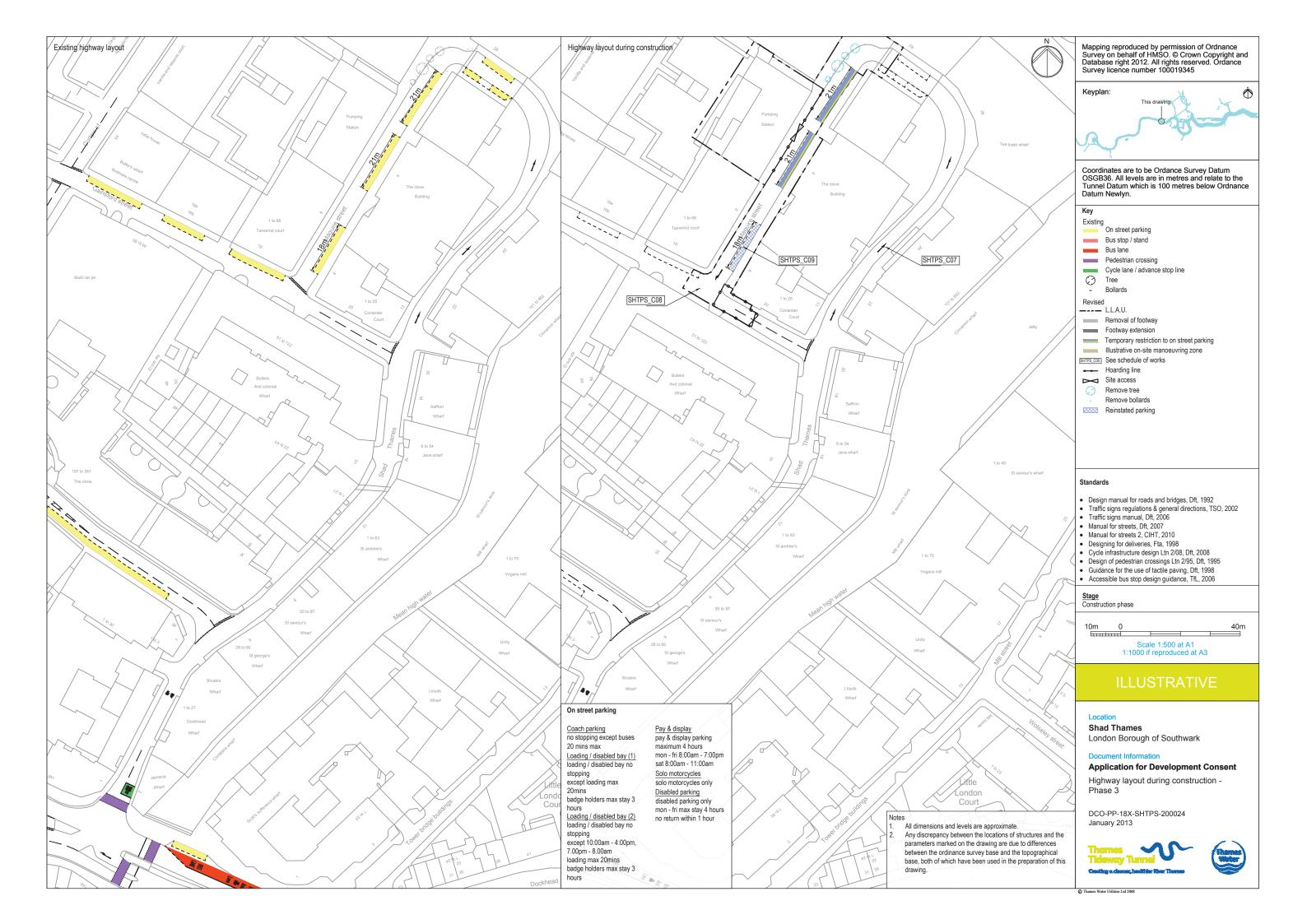


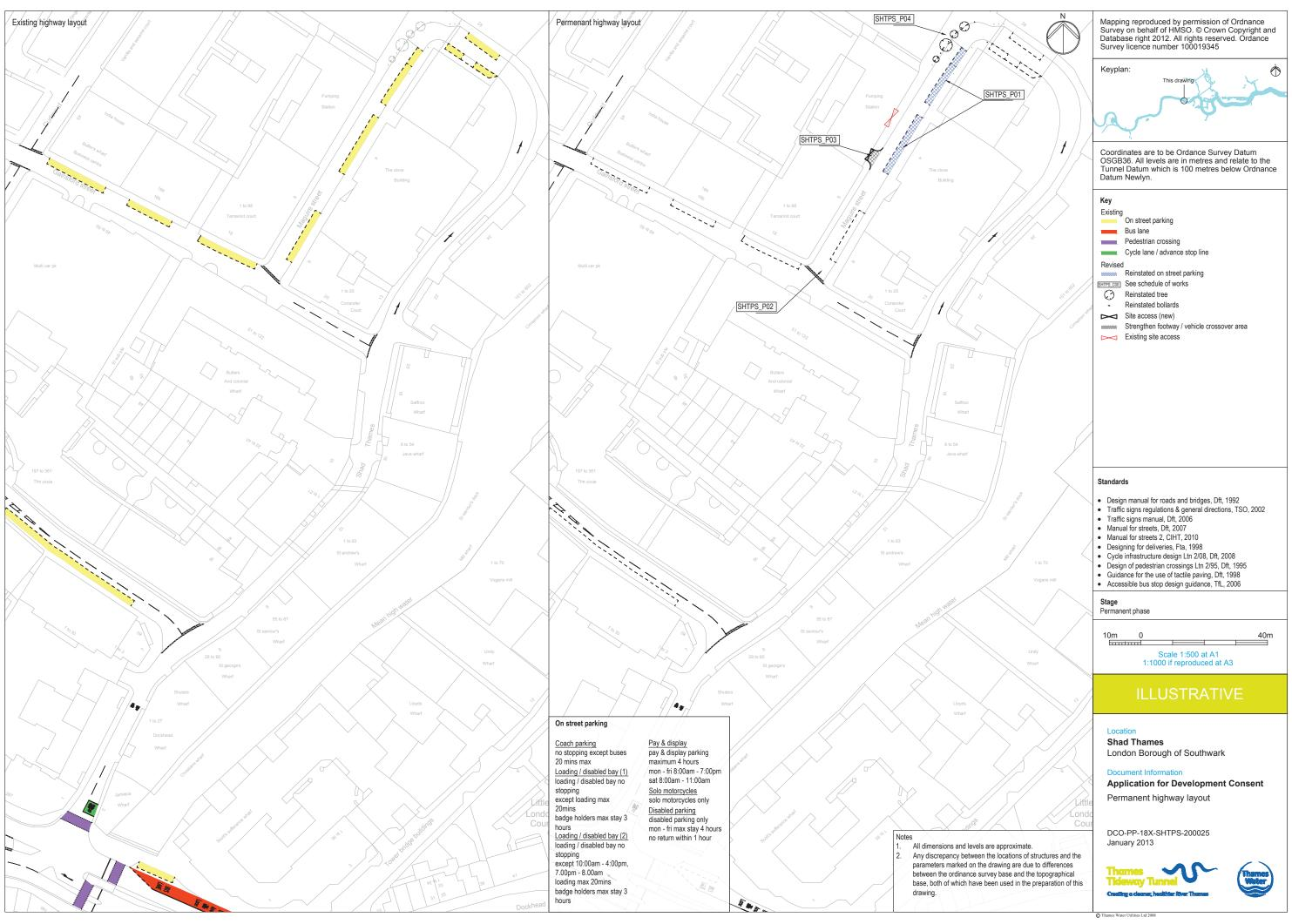


C Thames Water Utilities Ltd 2008









This page is intentionally left blank

### Copyright notice

Copyright © Thames Water Utilities Limited January 2013. All rights reserved.

Any plans, drawings, designs and materials (materials) submitted by Thames Water Utilities Limited (Thames Water) as part of this application for Development Consent to the Planning Inspectorate are protected by copyright. You may only use this material (including making copies of it) in order to (a) inspect those plans, drawings, designs and materials at a more convenient time or place; or (b) to facilitate the exercise of a right to participate in the pre-examination or examination stages of the application which is available under the Planning Act 2008 and related regulations. Use for any other purpose is prohibited and further copies must not be made without the prior written consent of Thames Water.

#### Thames Water Utilities Limited

Clearwater Court, Vastern Road, Reading RG1 8DB

The Thames Water logo and Thames Tideway Tunnel logo are © Thames Water Utilities Limited. All rights reserved.

DCO-DT-000-ZZZZZ-022000

