Thames Tideway Tunnel Thames Water Utilities Limited

Application for Development Consent

Application Reference Number: WWO10001

Book of Plans

Doc Ref: 2.10
Dormay Street

APFP Regulations 2009: Regulation **5(2)(k), (o)**

Hard copy available in

Box **61** Folder **C** January 2013





This page is intentionally left blank

Application for Development Consent: Book of Plans

Box	Volume	Section	Location	Drawing type or site location
	1	1	Project-wide drawings	Works plan and sections
		2	Project-wide drawings	Land acquisition plans
		3	Project-wide drawings	Land plans
		4	Project-wide drawings	Crown and special category land plans
	2	5	Site drawings	Acton Storm Tanks
		6	Site drawings	Hammersmith Pumping Station
		7	Site drawings	Barn Elms
61		8	Site drawings	Putney Embankment Foreshore
		9	Site drawings	Carnwath Road Riverside
	3	10	Site drawings	Dormay Street
		11	Site drawings	King George's Park
		12	Site drawings	Falconbrook Pumping Station
		13	Site drawings	Cremorne Wharf Depot
		14	Site drawings	Chelsea Embankment Foreshore
		15	Site drawings	Kirtling Street
	4	16	Site drawings	Heathwall Pumping Station
		17	Site drawings	Albert Embankment Foreshore
		18	Site drawings	Victoria Embankment Foreshore
		19	Site drawings	Blackfriars Bridge Foreshore
		20	Site drawings	Shad Thames Pumping Station
	5	21	Site drawings	Chambers Wharf
62		22	Site drawings	Earl Pumping Station
		23	Site drawings	Deptford Church Street
	6	24	Site drawings	Greenwich Pumping Station
		25	Site drawings	King Edward Memorial Park Foreshore
		26	Site drawings	Bekesbourne Street
		27	Site drawings	Abbey Mils Pumping Station
		28	Site drawings	Beckton Sewage Treatment Works.
		29	Project-wide drawings	Ventilation columns
,	•	•	•	

List of Volumes

This volume is Volume 3

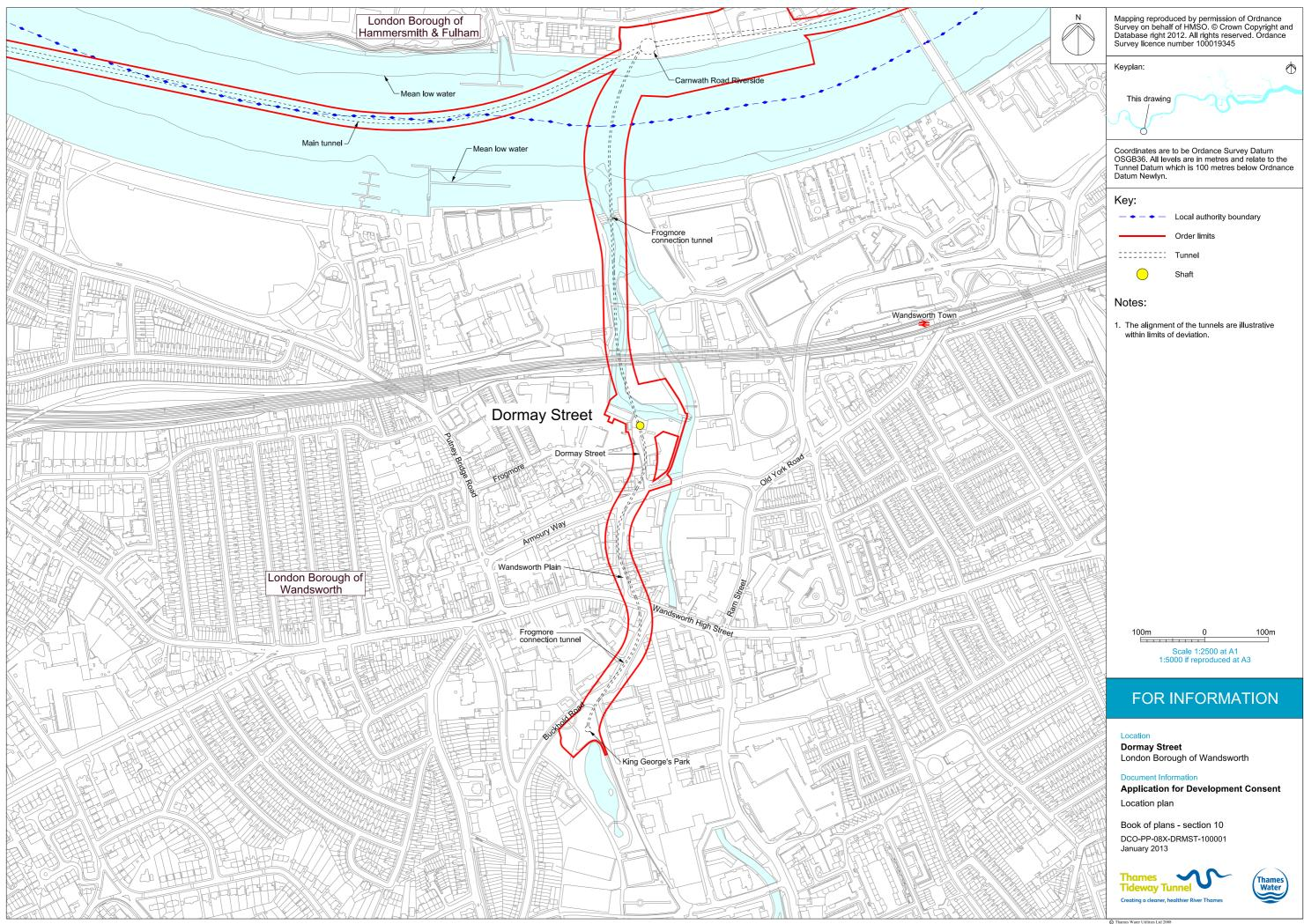


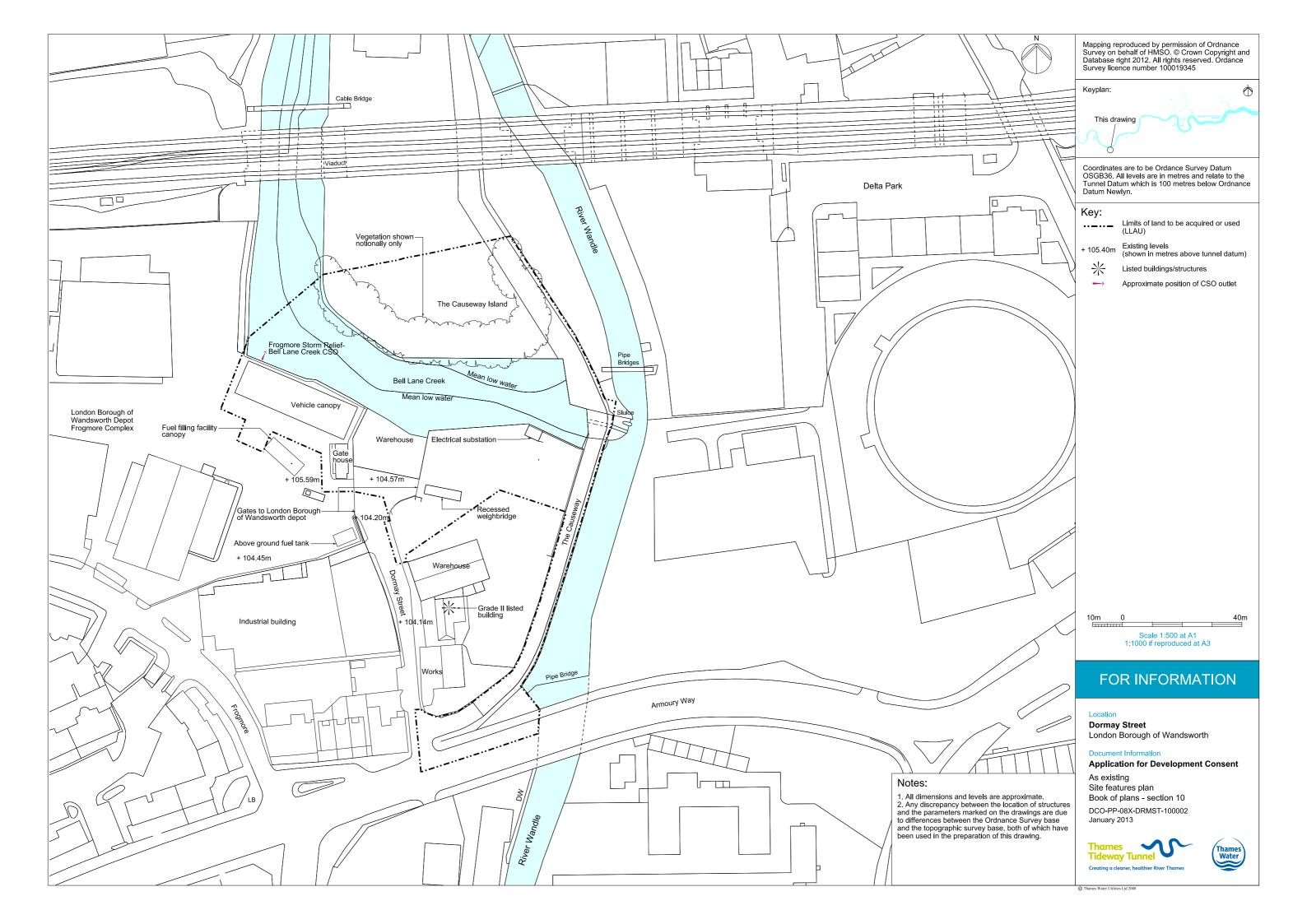
Volume 3

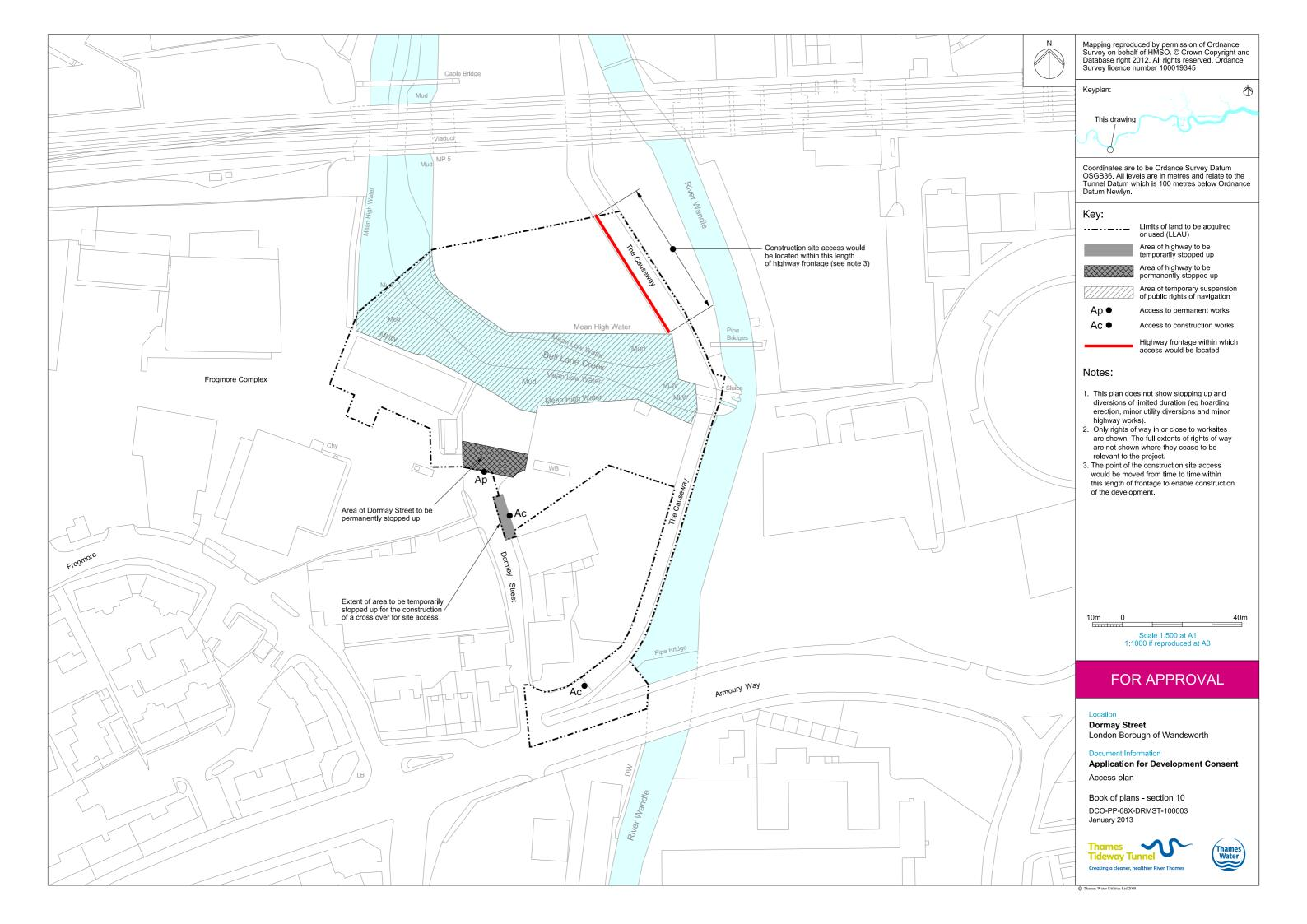
List of contents

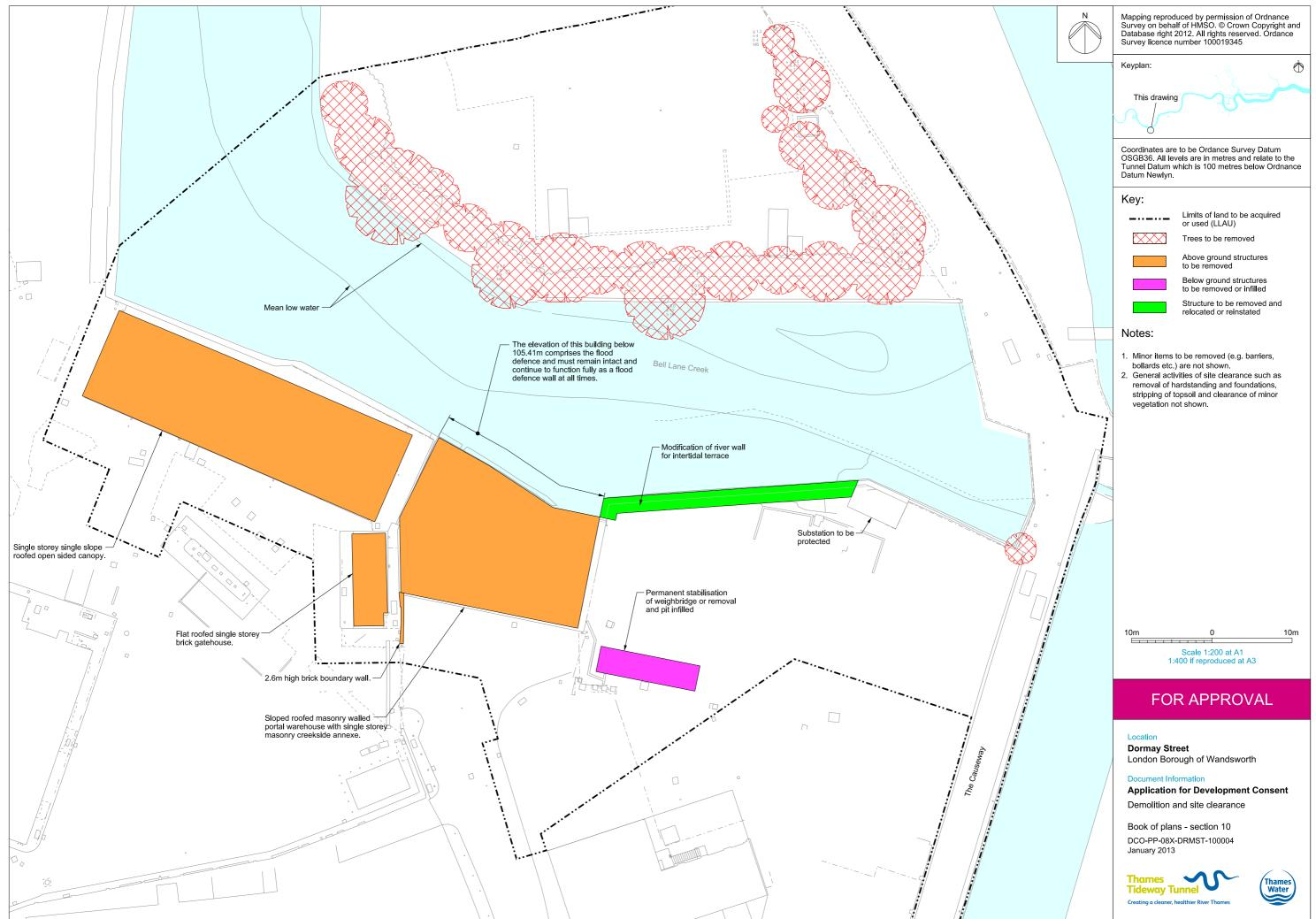
Drawing Title	Sheet No.	Drawing number
Section 10: Dormay Street		
Location plan		DCO-PP-08X-DRMST-100001
As existing site features plan		DCO-PP-08X-DRMST-100002
Access plan		DCO-PP-08X-DRMST-100003
Demolition and site clearance		DCO-PP-08X-DRMST-100004
Site works parameter plan		DCO-PP-08X-DRMST-100005
Site works parameter key plan		DCO-PP-08X-DRMST-100006
Permanent works layout		DCO-PP-08X-DRMST-100007
Proposed site features plan		DCO-PP-08X-DRMST-100008
Section AA		DCO-PP-08X-DRMST-100009
As existing and proposed south elevation		DCO-PP-08X-DRMST-100010
As existing and proposed east elevation		DCO-PP-08X-DRMST-100011
Kiosk and ventilation structure design intent		DCO-PP-08X-DRMST-100012
Construction phases - phase 1 Site setup, shaft construction & tunnelling		DCO-PP-08X-DRMST-100013
Construction phases - phase 2 Construction of other structures		DCO-PP-08X-DRMST-100014
Highway layout during construction*		DCO-PP-08X-DRMST-100018
Permanent highway layout*		DCO-PP-08X-DRMST-100019

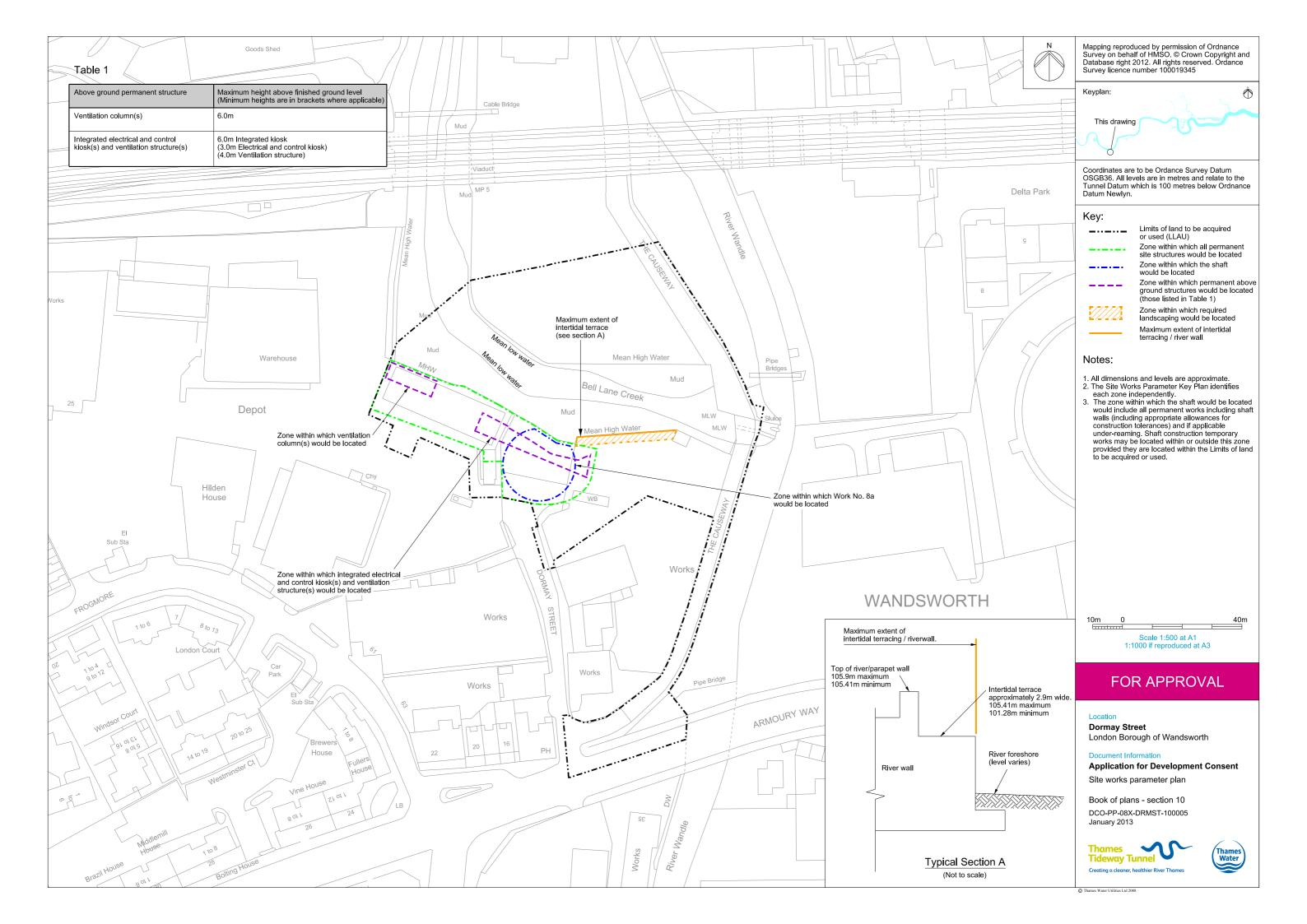
* Schedules of associated highway works are located in the Transport Assessment



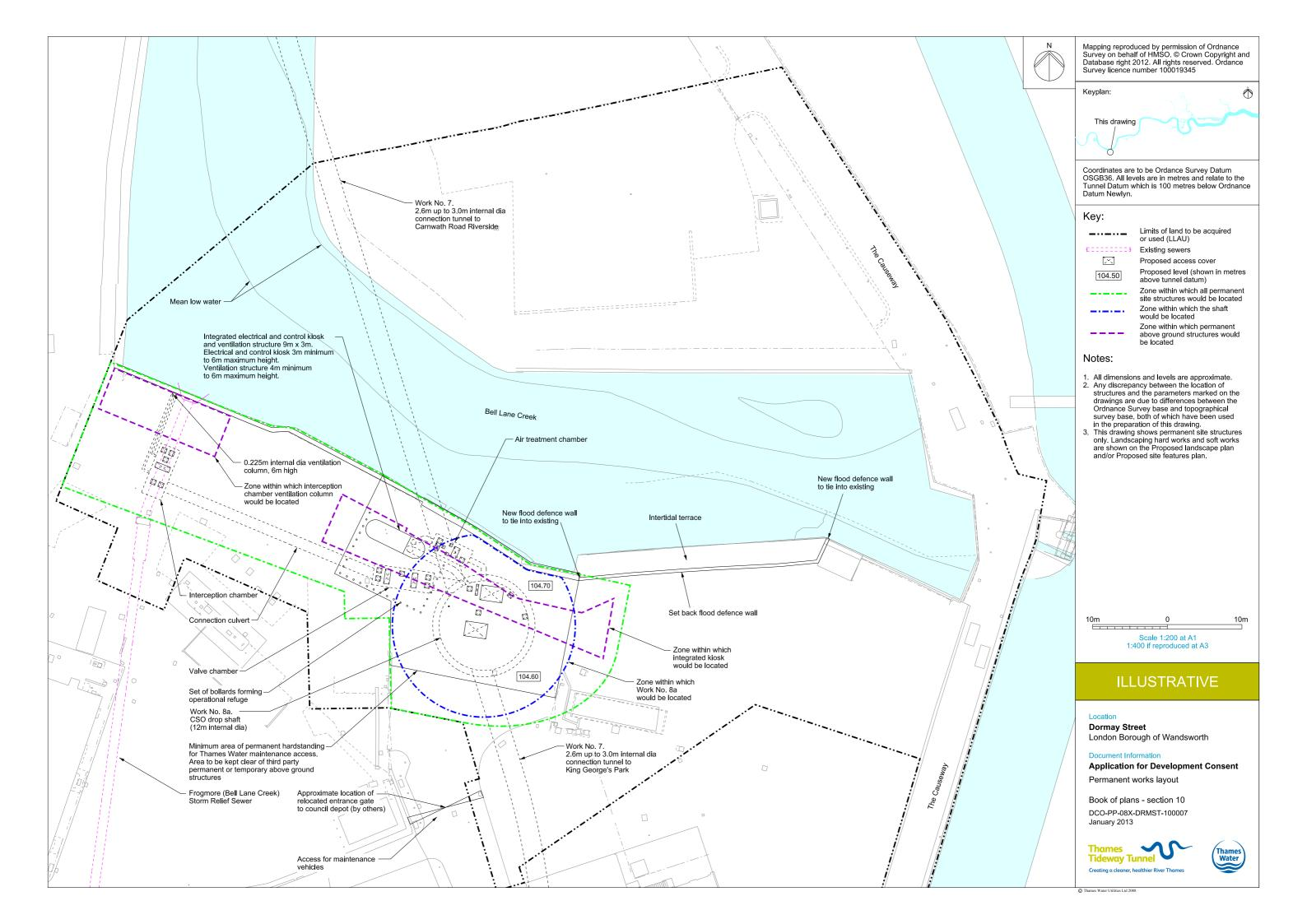


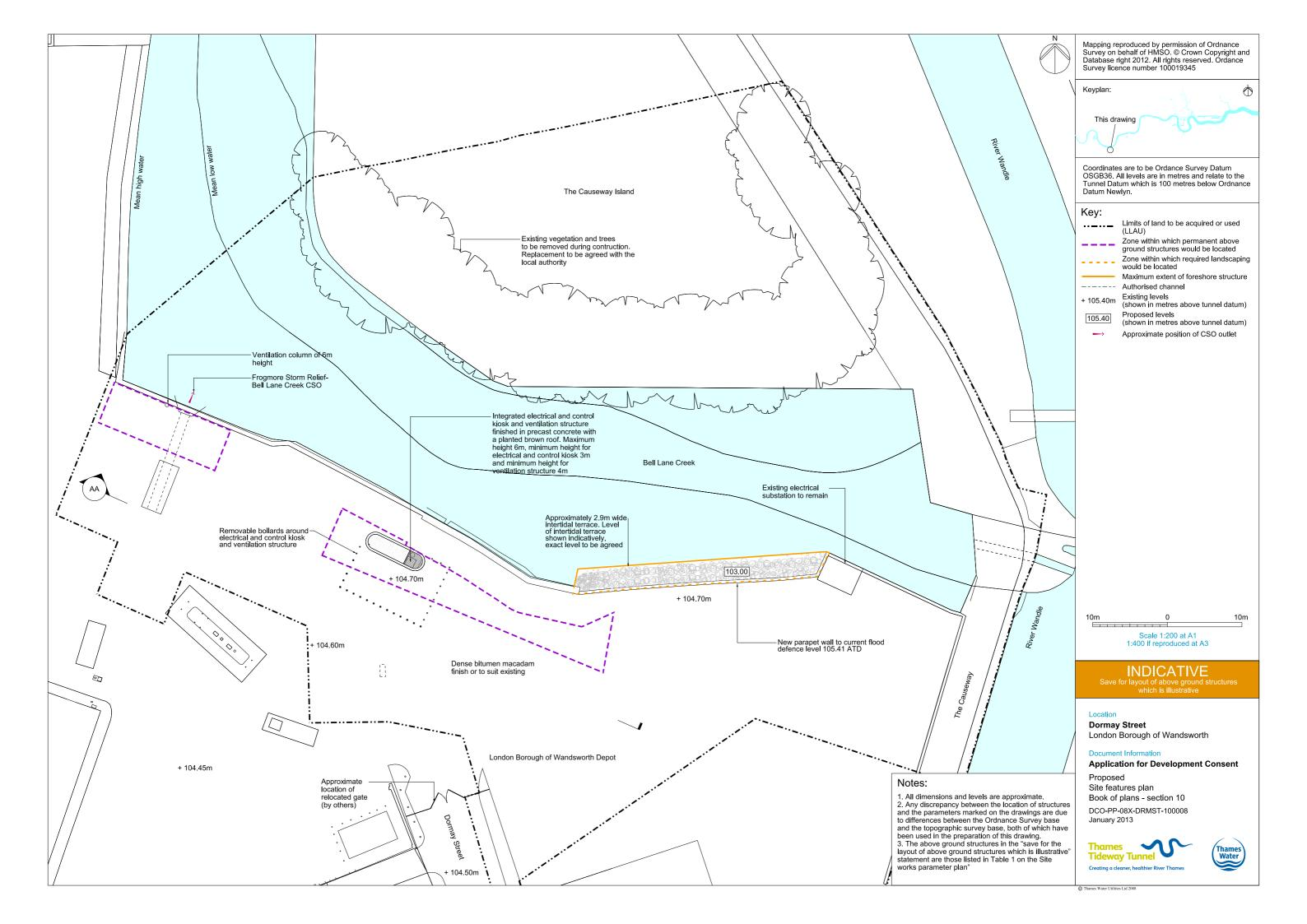


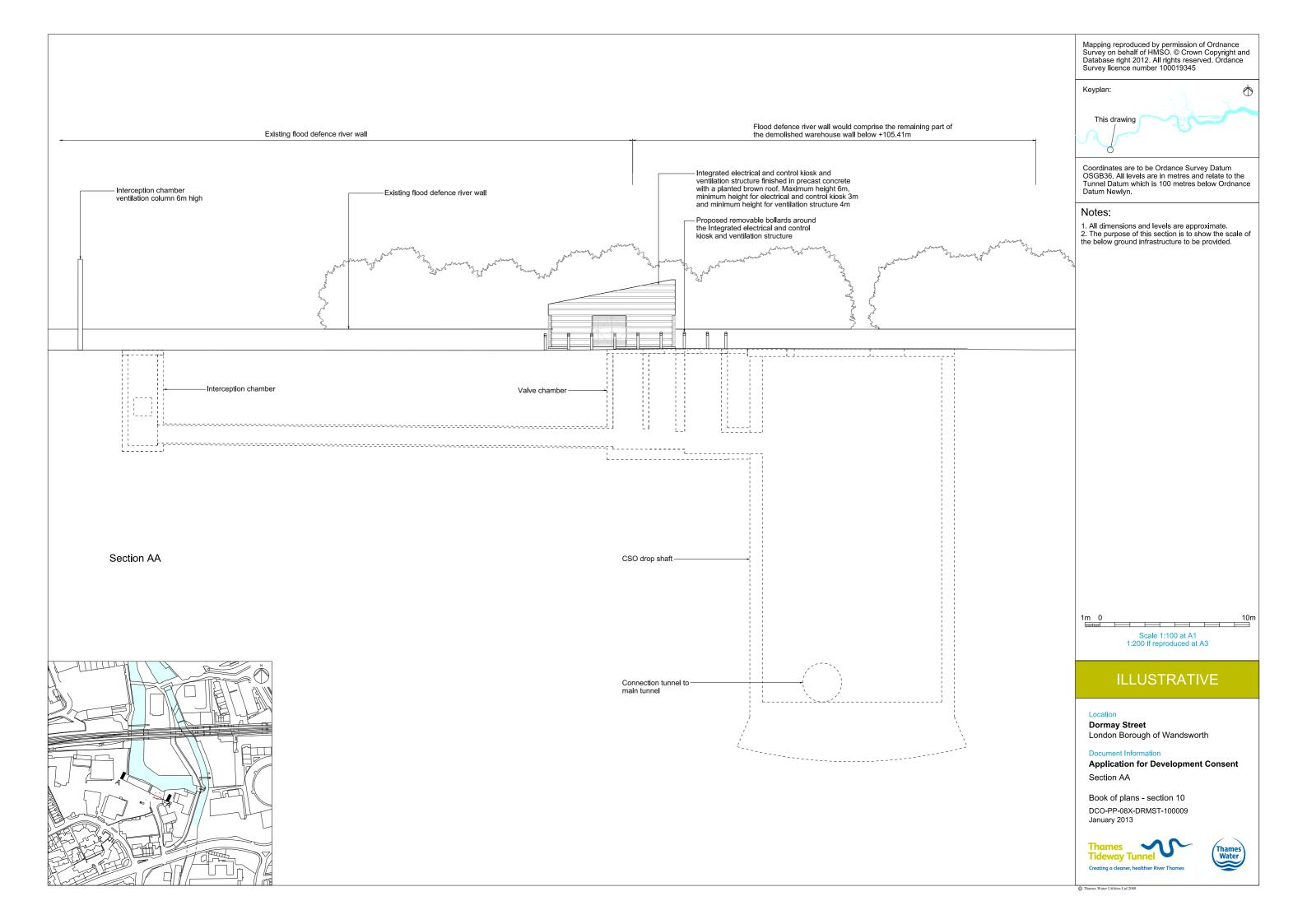


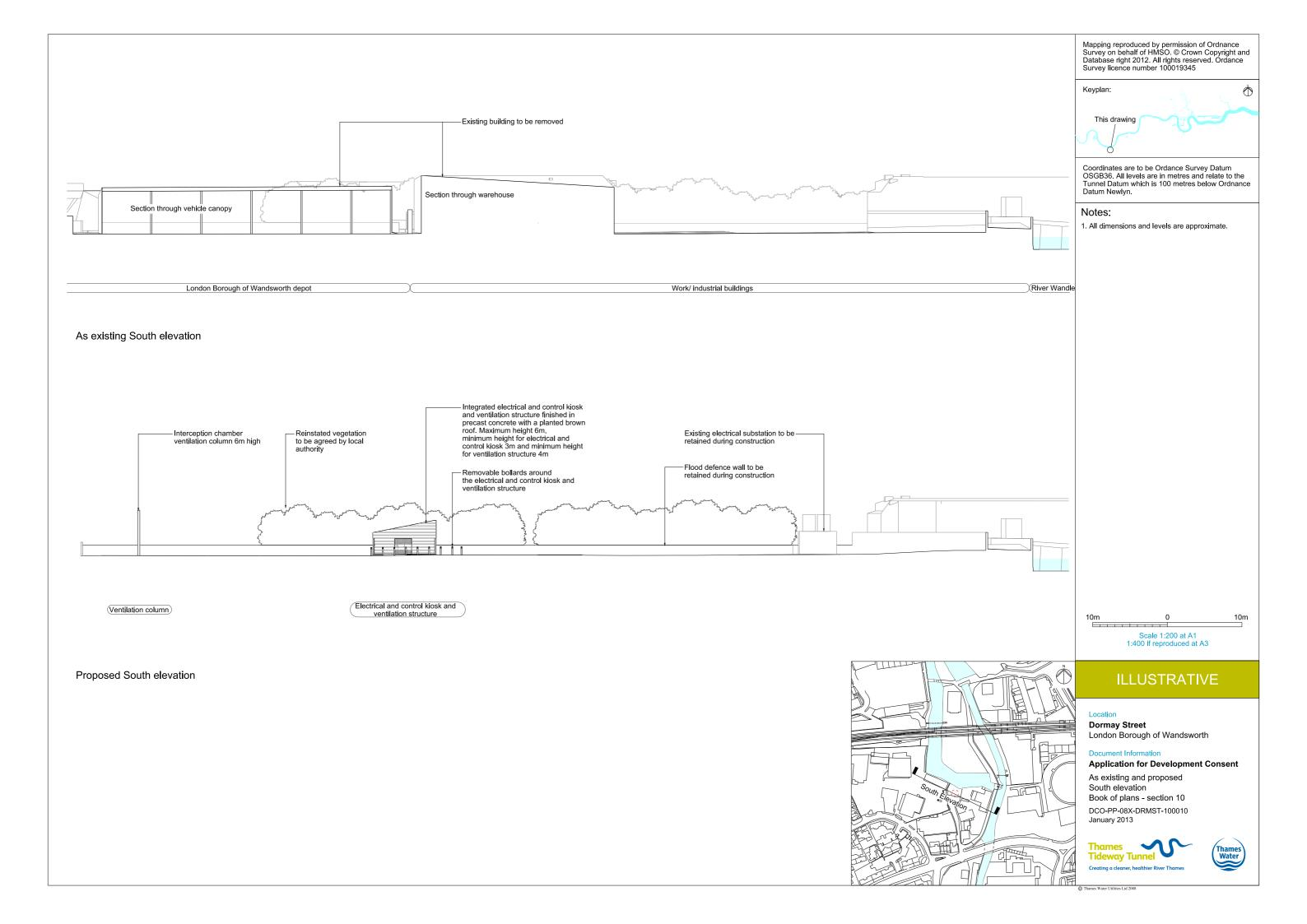


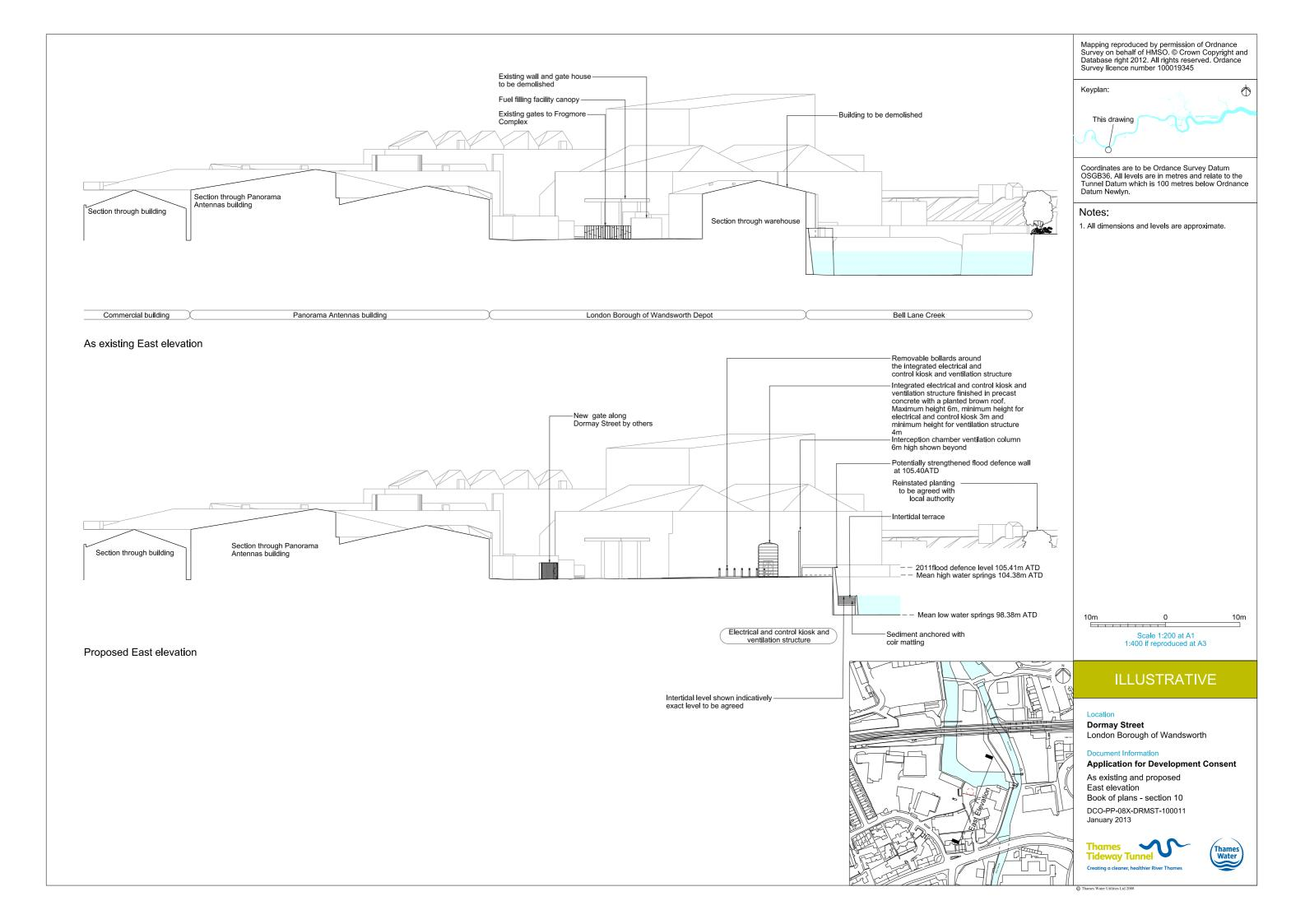


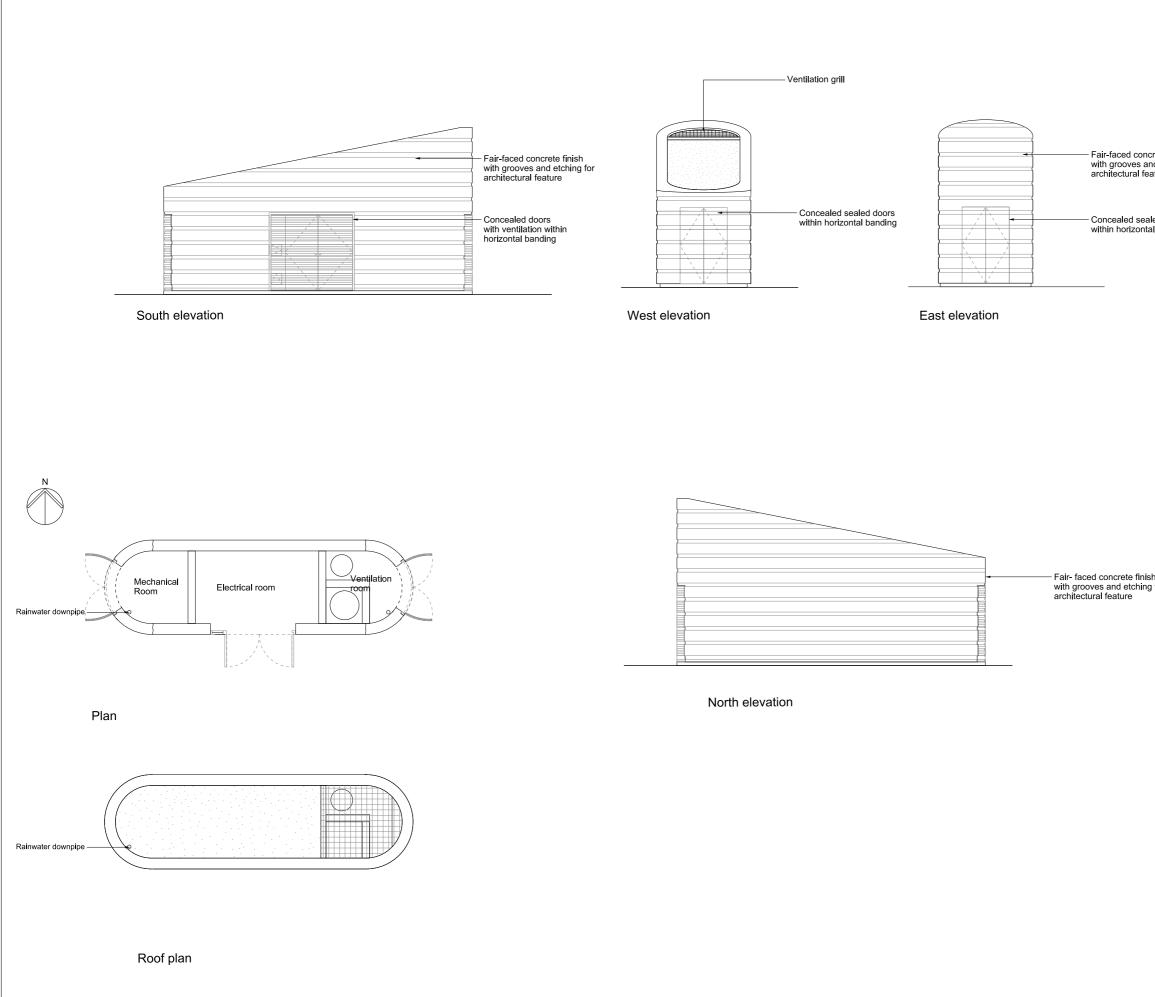




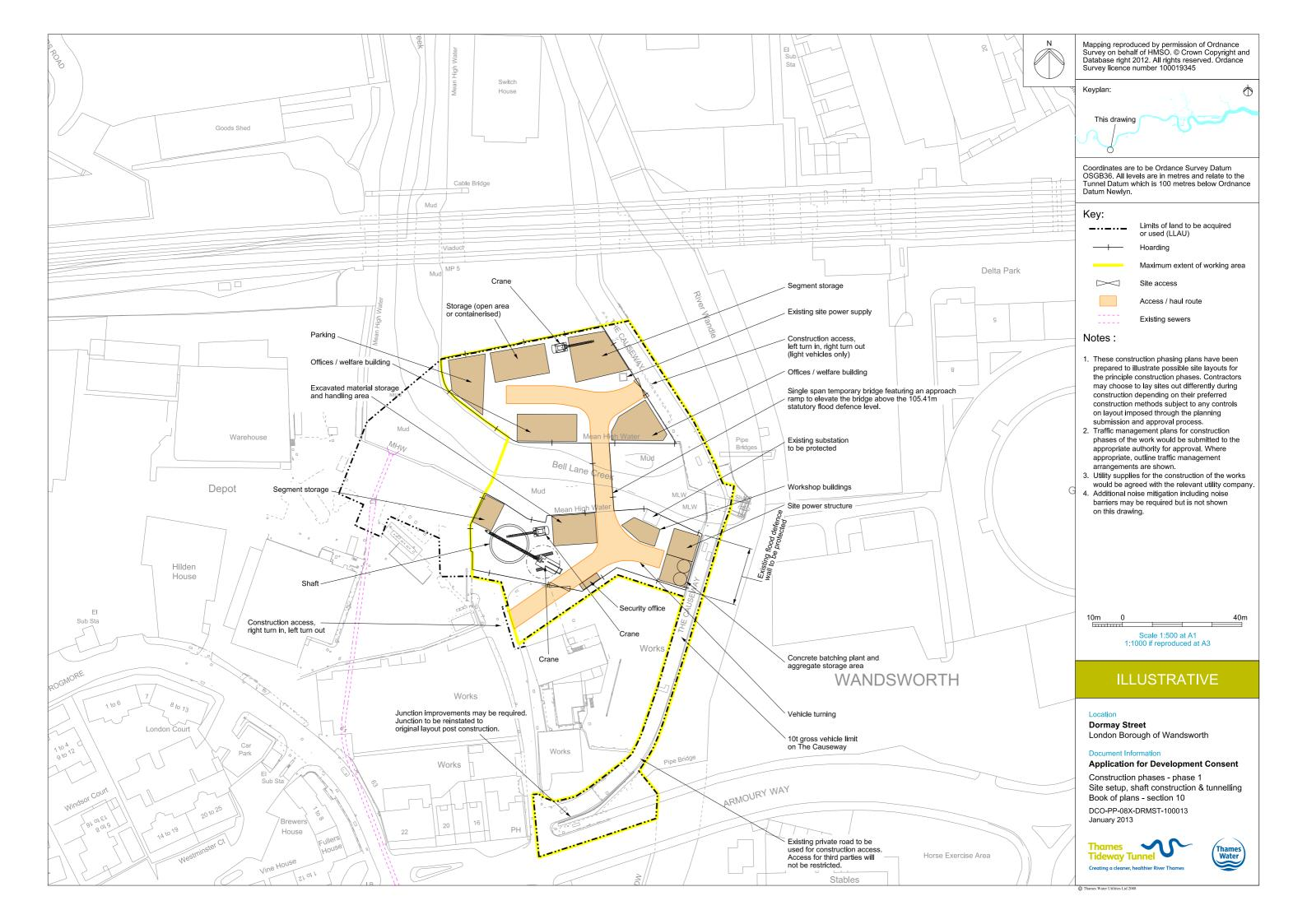


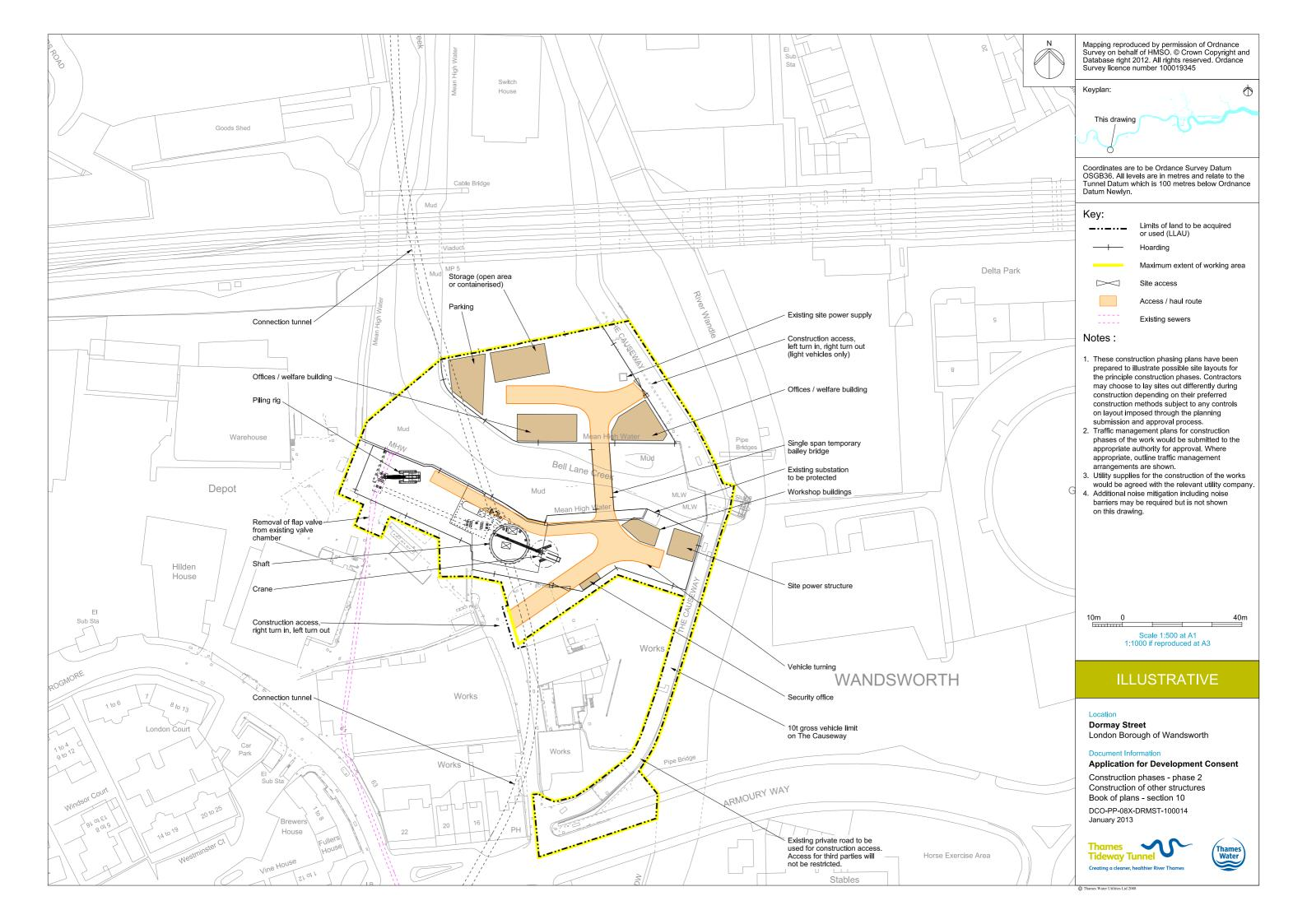


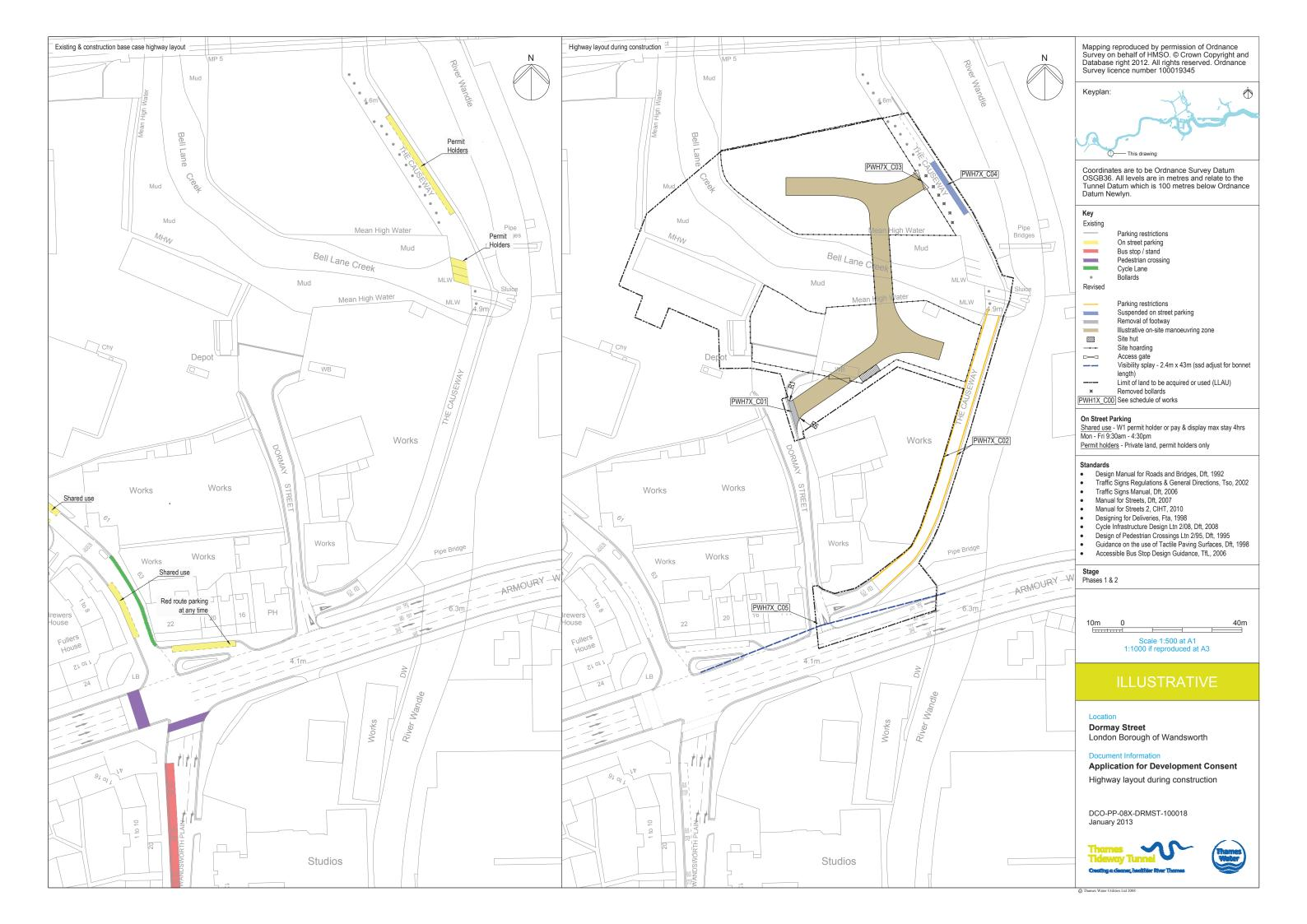


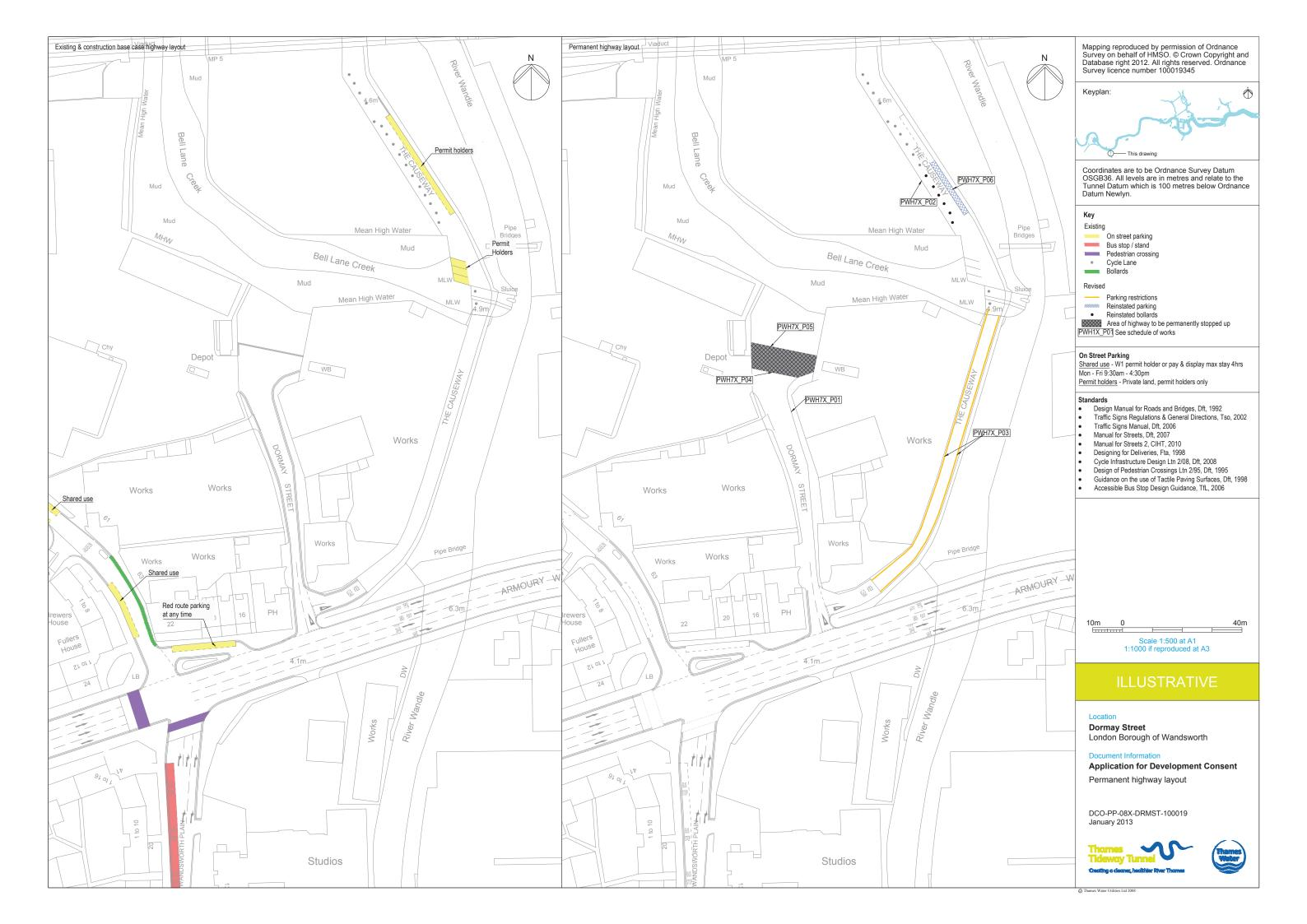


	Mapping reproduced by permission of Ordnance Survey on behalf of HMSO. © Crown Copyright and Database right 2012. All rights reserved. Ordance Survey licence number 100019345
	Keyplan:
	This drawing
ncrete finish and etching for eature	Coordinates are to be Ordance Survey Datum OSCB36. All levels are in metres and relate to the Tunnel Datum which is 100 metres below Ordnance Datum Newlyn.
aled doors tal banding	
ish ng for	
	10m 0 10m Scale 1:200 at A1 1:400 if reproduced at A3
	INDICATIVE
	Location Dormay Street London Borough of Wandsworth
	Document Information Application for Development Consent Kiosk and ventilation structure design intent
	Book of plans - section 10 DCO-PP-08X-DRMST-100012 January 2013
	Thames the second secon









This page is intentionally left blank

Copyright notice

Copyright © Thames Water Utilities Limited January 2013. All rights reserved.

Any plans, drawings, designs and materials (materials) submitted by Thames Water Utilities Limited (Thames Water) as part of this application for Development Consent to the Planning Inspectorate are protected by copyright. You may only use this material (including making copies of it) in order to (a) inspect those plans, drawings, designs and materials at a more convenient time or place; or (b) to facilitate the exercise of a right to participate in the pre-examination or examination stages of the application which is available under the Planning Act 2008 and related regulations. Use for any other purpose is prohibited and further copies must not be made without the prior written consent of Thames Water.

Thames Water Utilities Limited

Clearwater Court, Vastern Road, Reading RG1 8DB

The Thames Water logo and Thames Tideway Tunnel logo are © Thames Water Utilities Limited. All rights reserved.

DCO-DT-000-ZZZZZ-021000

