Thames Tideway Tunnel Thames Water Utilities Limited

Application for Development Consent

Application Reference Number: WWO10001


Book of Plans

Doc Ref: **2.07 Barn Elms**

APFP Regulations 2009: Regulation **5(2)(k), (o)**







Application for Development Consent: Book of Plans

List of Volumes

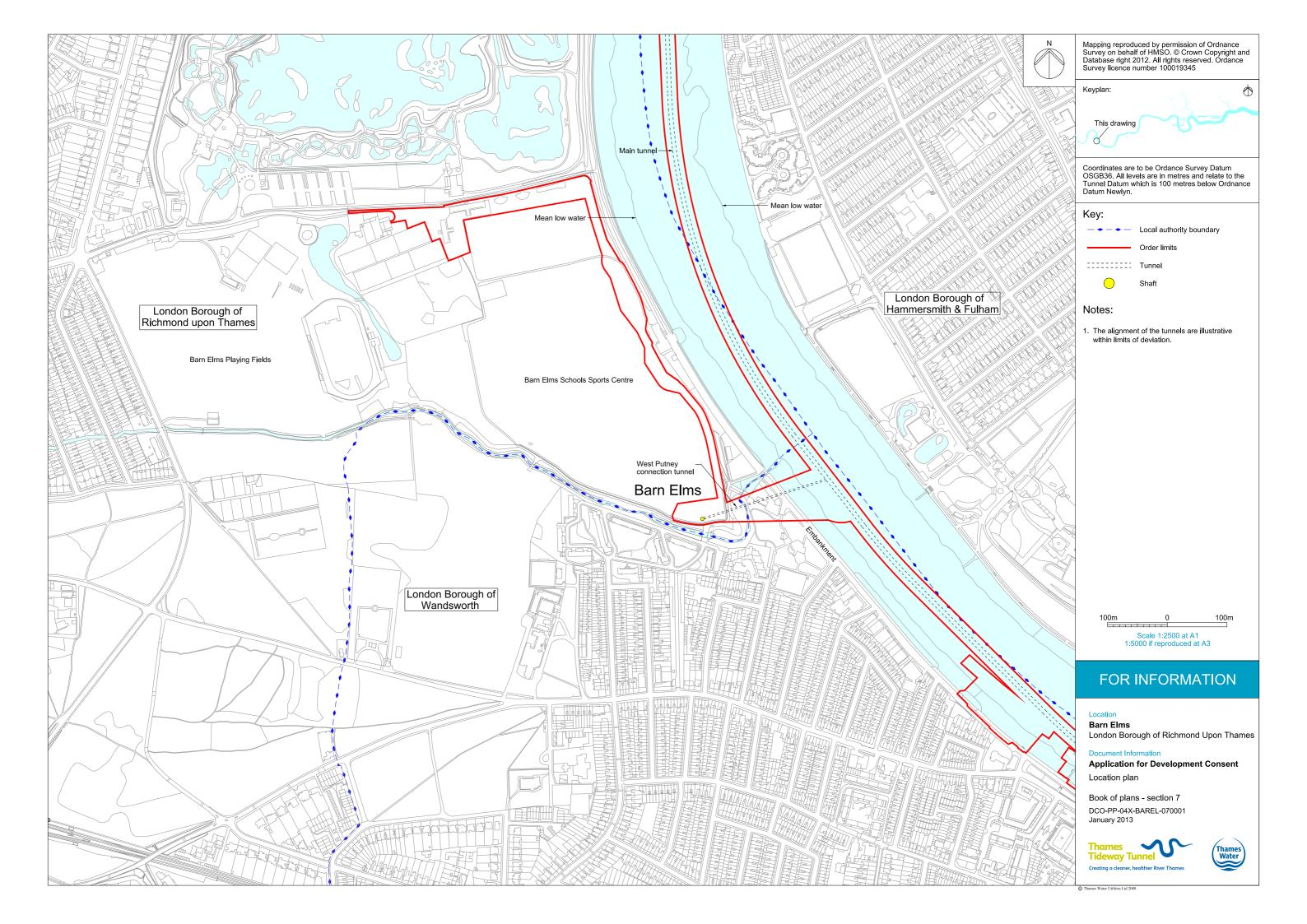
Box	Volume	Section	Location	Drawing type or site location
	1	1	Project-wide drawings	Works plan and sections
		2	Project-wide drawings	Land acquisition plans
		3	Project-wide drawings	Land plans
		4	Project-wide drawings	Crown and special category land plans
		5	Site drawings	Acton Storm Tanks
		6	Site drawings	Hammersmith Pumping Station
	2	7	Site drawings	Barn Elms
61		8	Site drawings	Putney Embankment Foreshore
		9	Site drawings	Carnwath Road Riverside
		10	Site drawings	Dormay Street
		11	Site drawings	King George's Park
	3	12	Site drawings	Falconbrook Pumping Station
		13	Site drawings	Cremorne Wharf Depot
		14	Site drawings	Chelsea Embankment Foreshore
		15	Site drawings	Kirtling Street
		16	Site drawings	Heathwall Pumping Station
	4	17	Site drawings	Albert Embankment Foreshore
		18	Site drawings	Victoria Embankment Foreshore
		19	Site drawings	Blackfriars Bridge Foreshore
		20	Site drawings	Shad Thames Pumping Station
	5	21	Site drawings	Chambers Wharf
62		22	Site drawings	Earl Pumping Station
		23	Site drawings	Deptford Church Street
		24	Site drawings	Greenwich Pumping Station
		25	Site drawings	King Edward Memorial Park Foreshore
	6	26	Site drawings	Bekesbourne Street
		27	Site drawings	Abbey Mils Pumping Station
		28	Site drawings	Beckton Sewage Treatment Works.
		29	Project-wide drawings	Ventilation columns

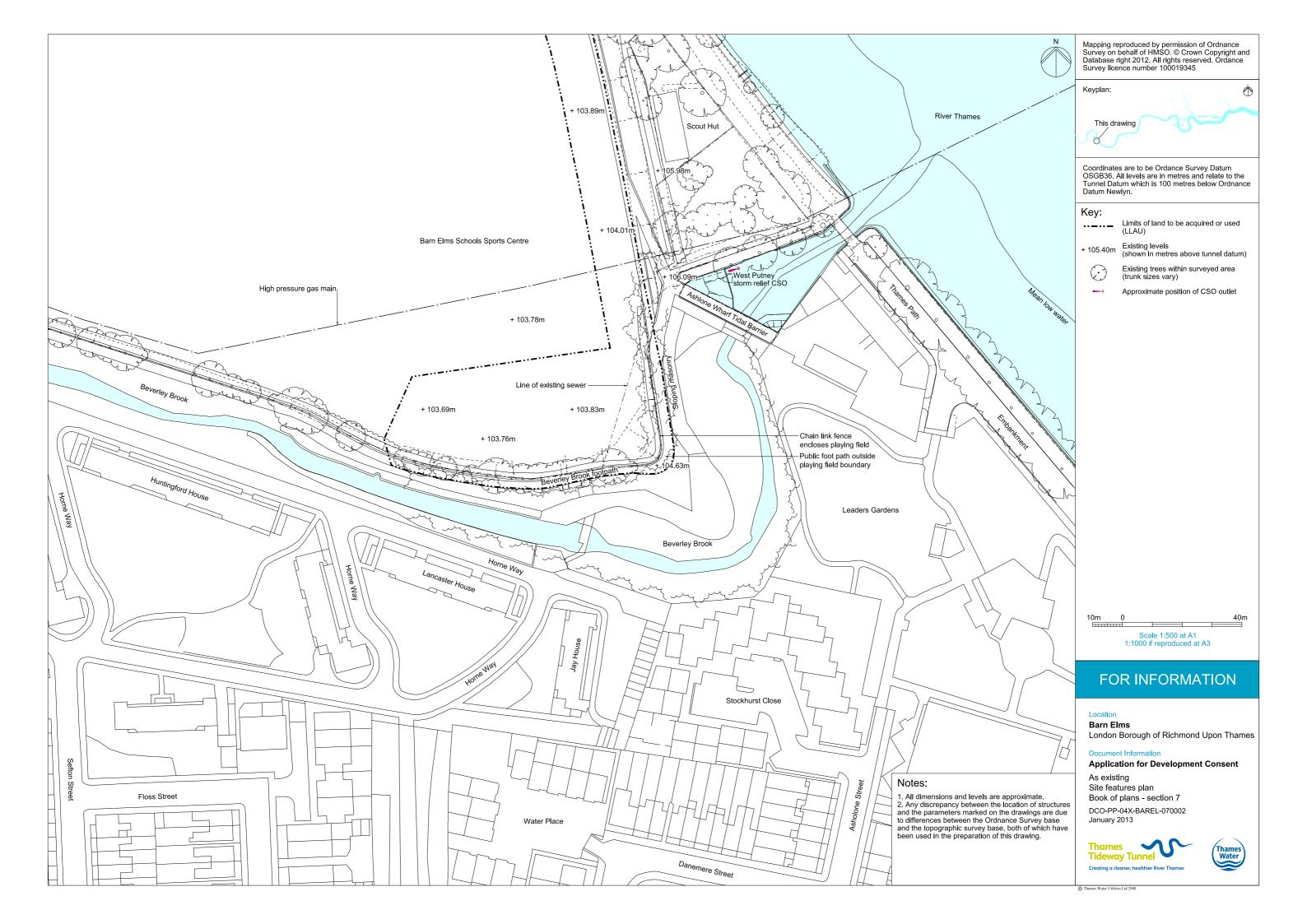
This volume is Volume 2

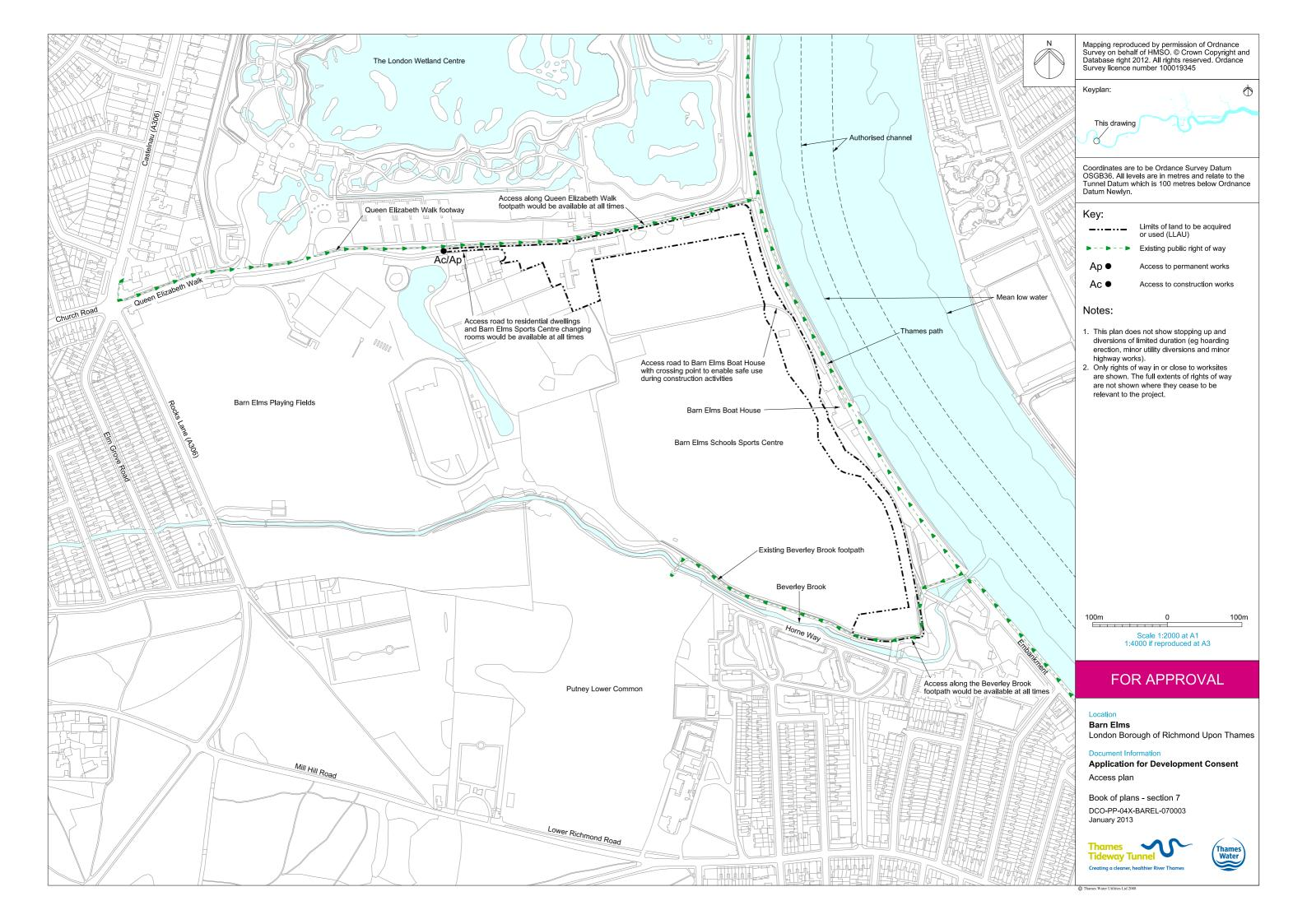
Volume 2

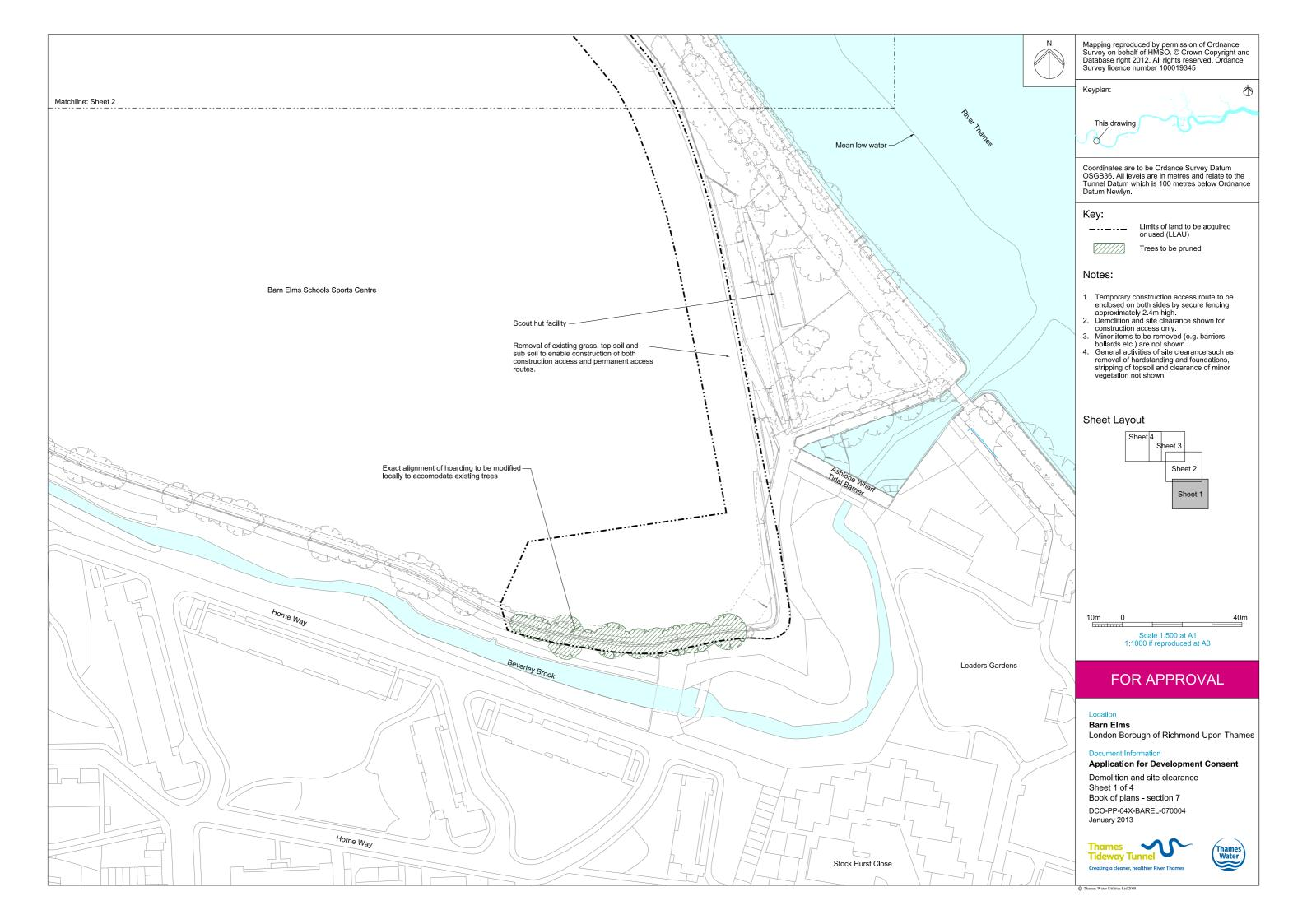
Drawing Title	Sheet No.	Drawing number
Section 7: Barn Elms	1	
Location plan		DCO-PP-04X-BAREL-070001
As existing site features plan		DCO-PP-04X-BAREL-070002
Access plan		DCO-PP-04X-BAREL-070003
Demolition and site clearance	1 of 4	DCO-PP-04X-BAREL-070004
Demolition and site clearance	2 of 4	DCO-PP-04X-BAREL-070005
Demolition and site clearance	3 of 4	DCO-PP-04X-BAREL-070006
Demolition and site clearance	4 of 4	DCO-PP-04X-BAREL-070007
Site works parameter plan		DCO-PP-04X-BAREL-070008
Site works parameter key plan		DCO-PP-04X-BAREL-070009
Permanent works layout	1 of 3	DCO-PP-04X-BAREL-070010
Permanent works layout	2 of 3	DCO-PP-04X-BAREL-070011
Permanent works layout	3 of 3	DCO-PP-04X-BAREL-070012
Proposed landscape plan		DCO-PP-04X-BAREL-070013
Section AA		DCO-PP-04X-BAREL-070014
As existing and proposed north elevation		DCO-PP-04X-BAREL-070015
As existing and proposed south elevation		DCO-PP-04X-BAREL-070016
Kiosk and ventilation column design intent		DCO-PP-04X-BAREL-070017
Construction phases - phase 1 Site setup, shaft construction & tunnelling		DCO-PP-04X-BAREL-070018
Construction phases - phase 2 Construction of other structures		DCO-PP-04X-BAREL-070019
Highway layout during construction (Area 1)*		DCO-PP-04X-BAREL-070025
Permanent highway layout - Area 1 work*		DCO-PP-04X-BAREL-070026

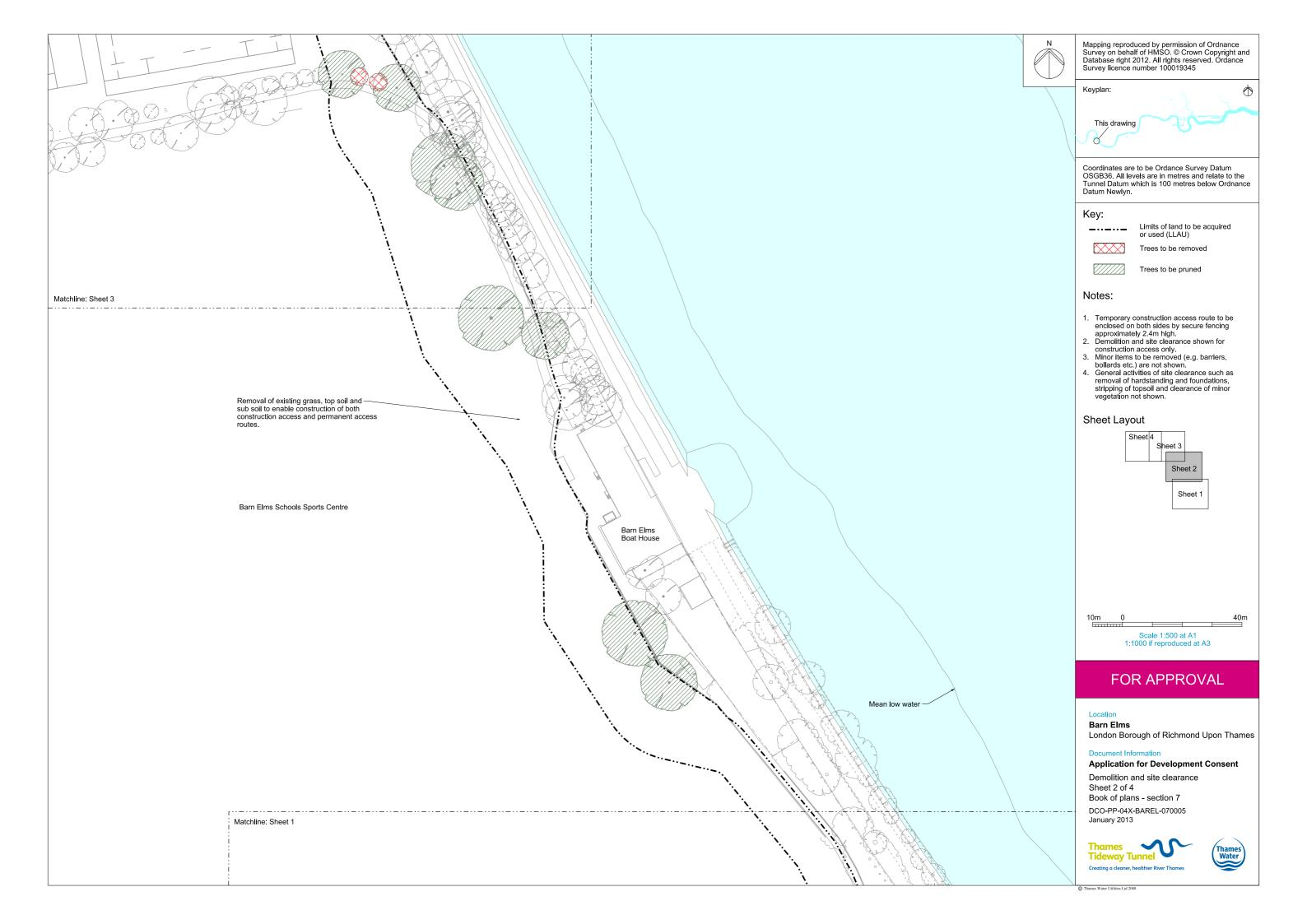
^{*} Schedules of associated highway works are located in the *Transport Assessment*

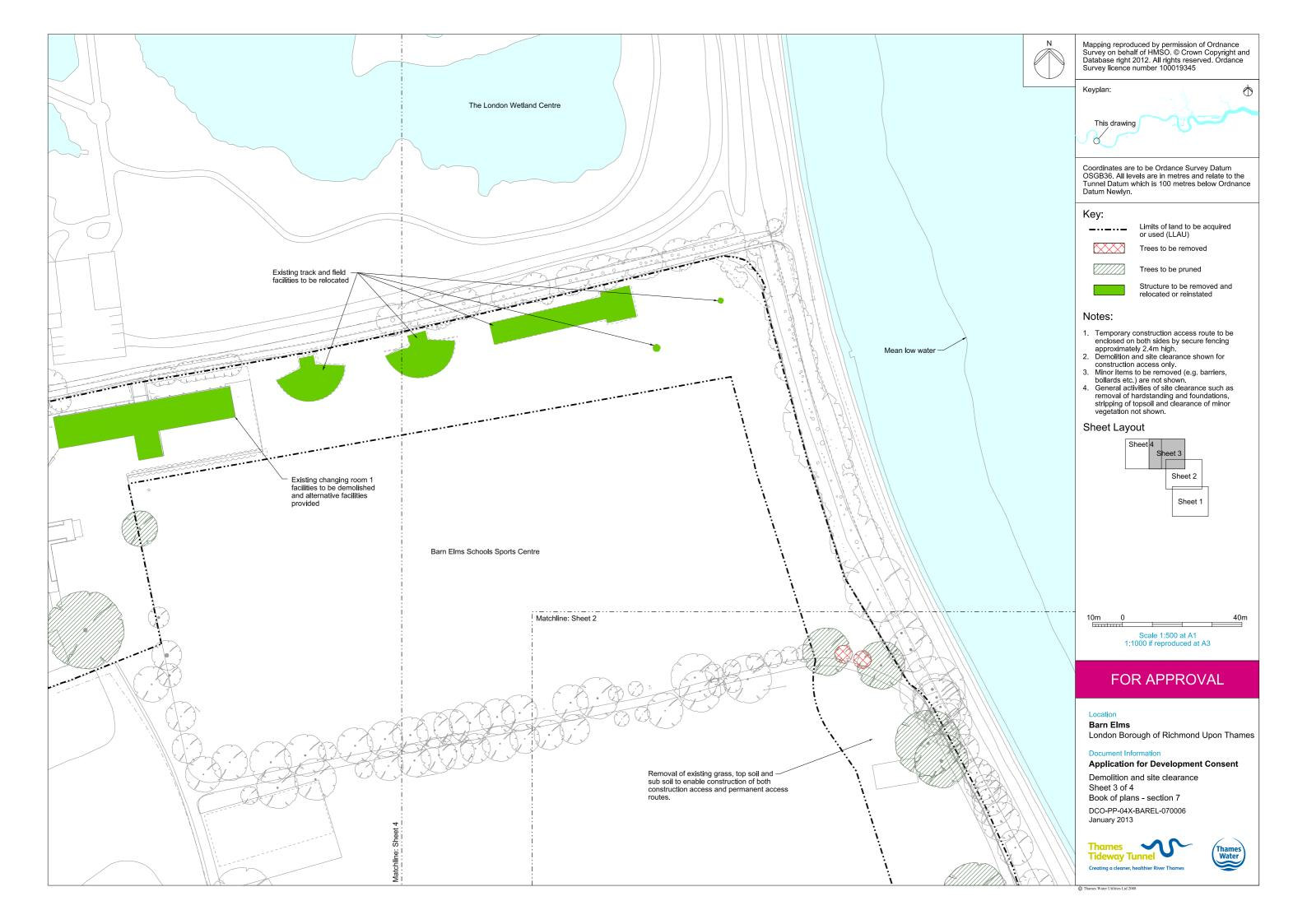


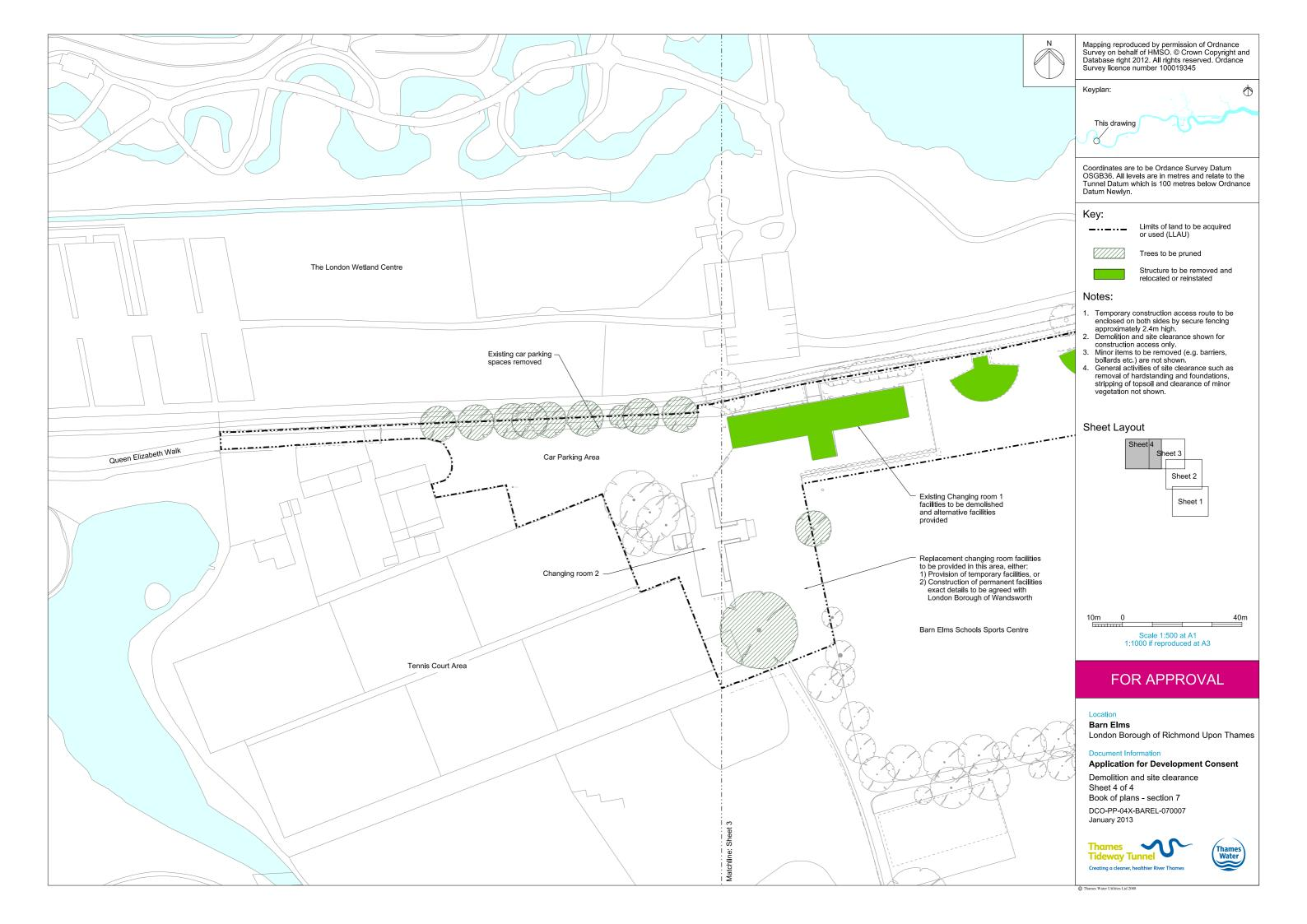


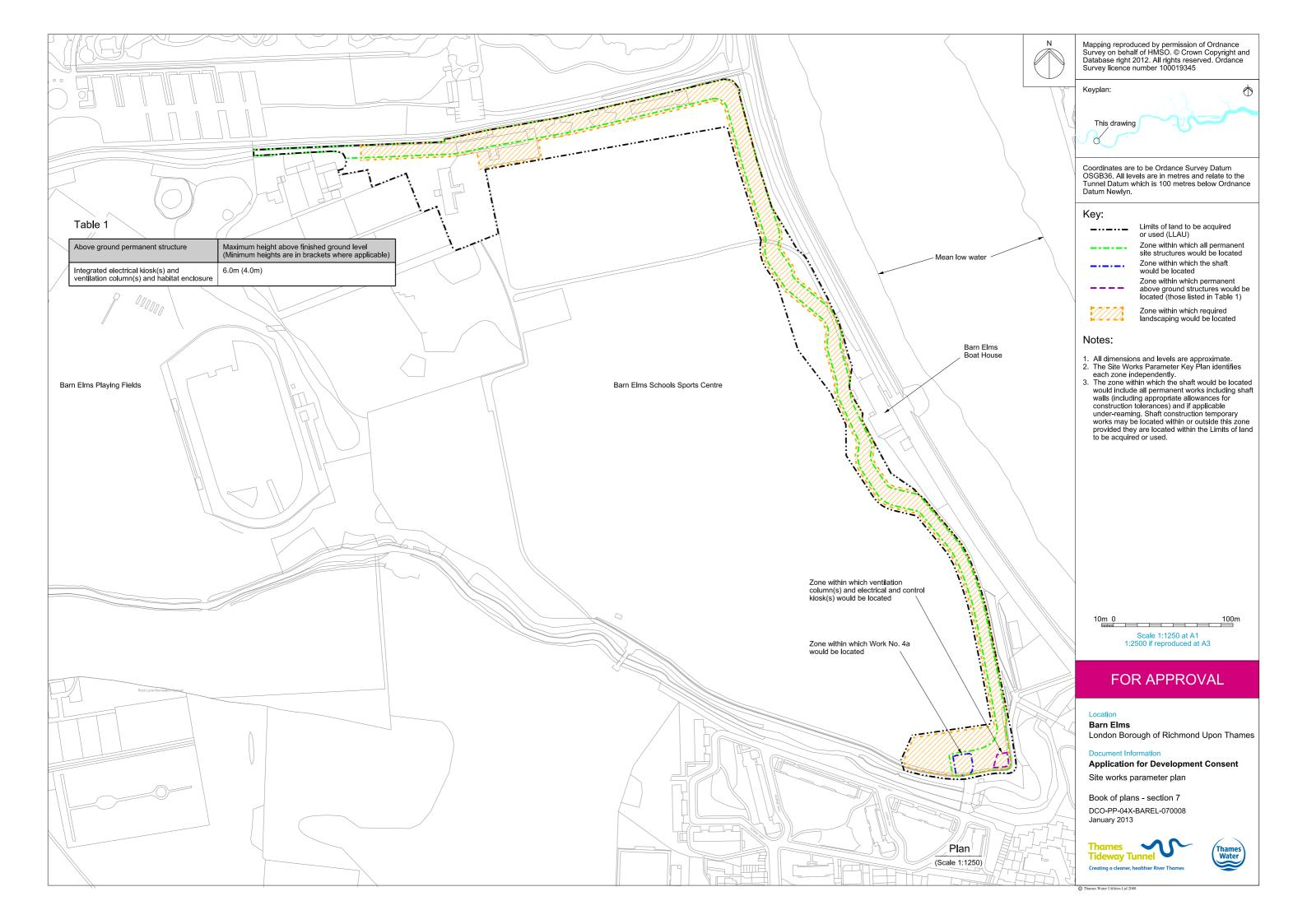


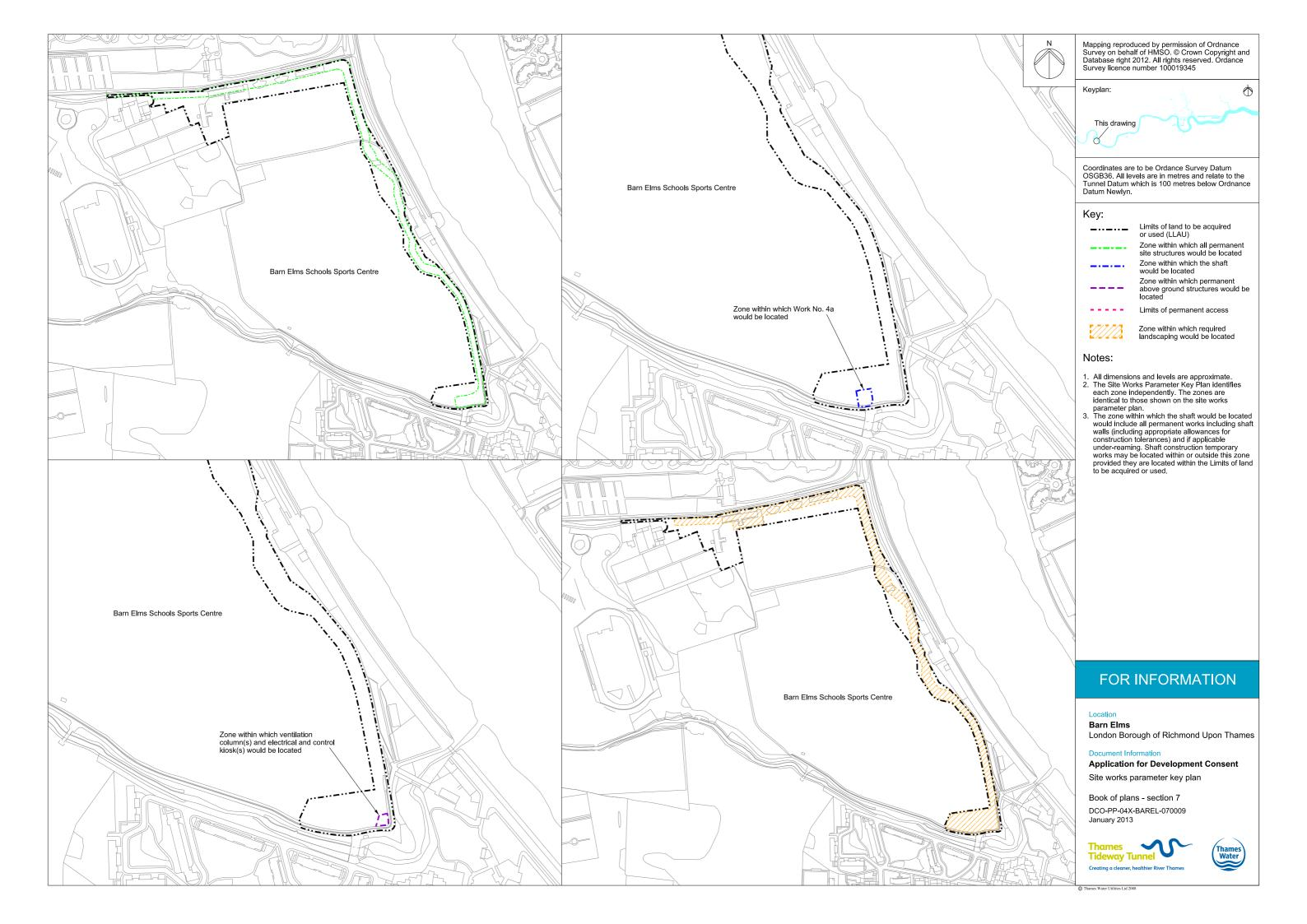


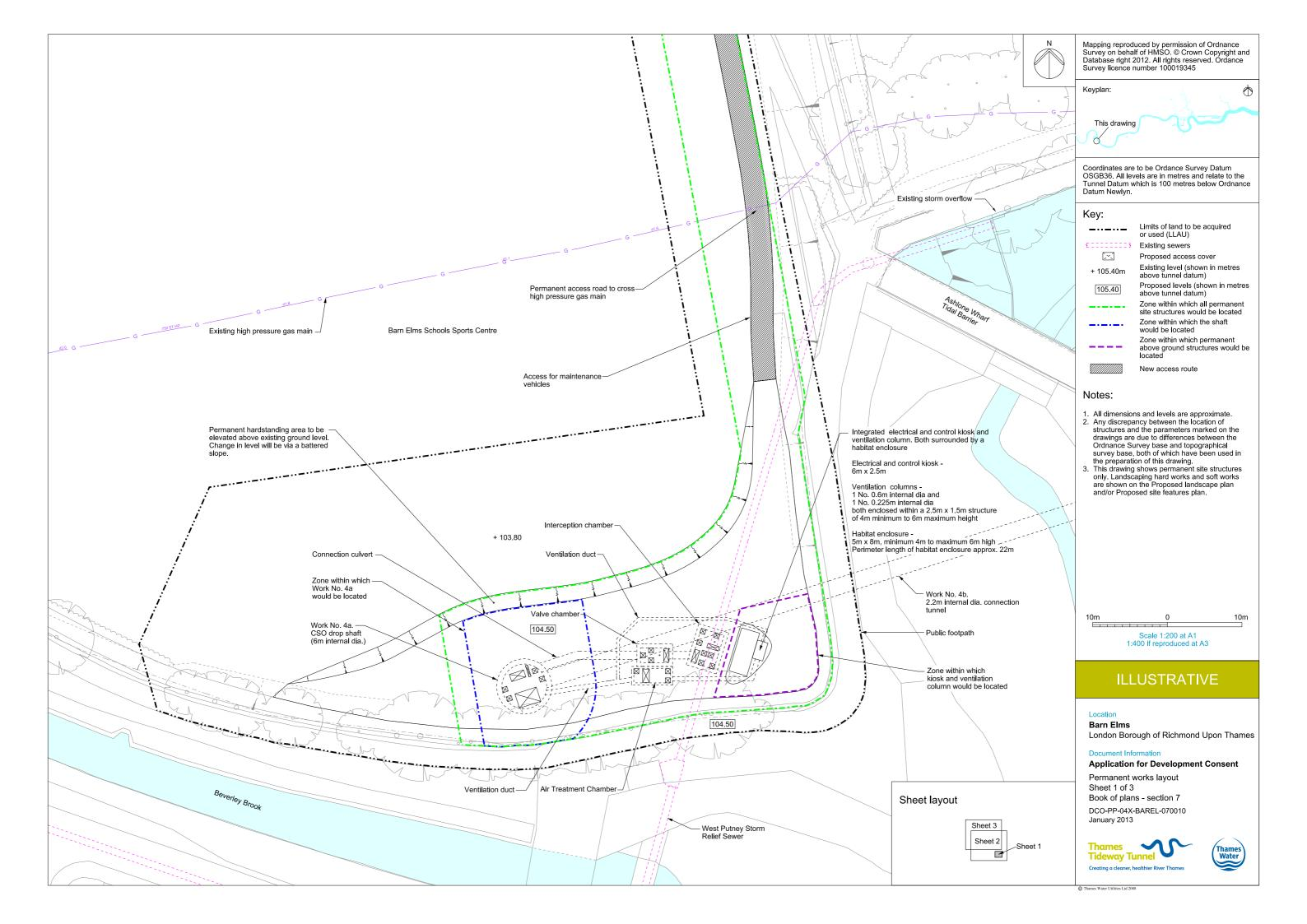


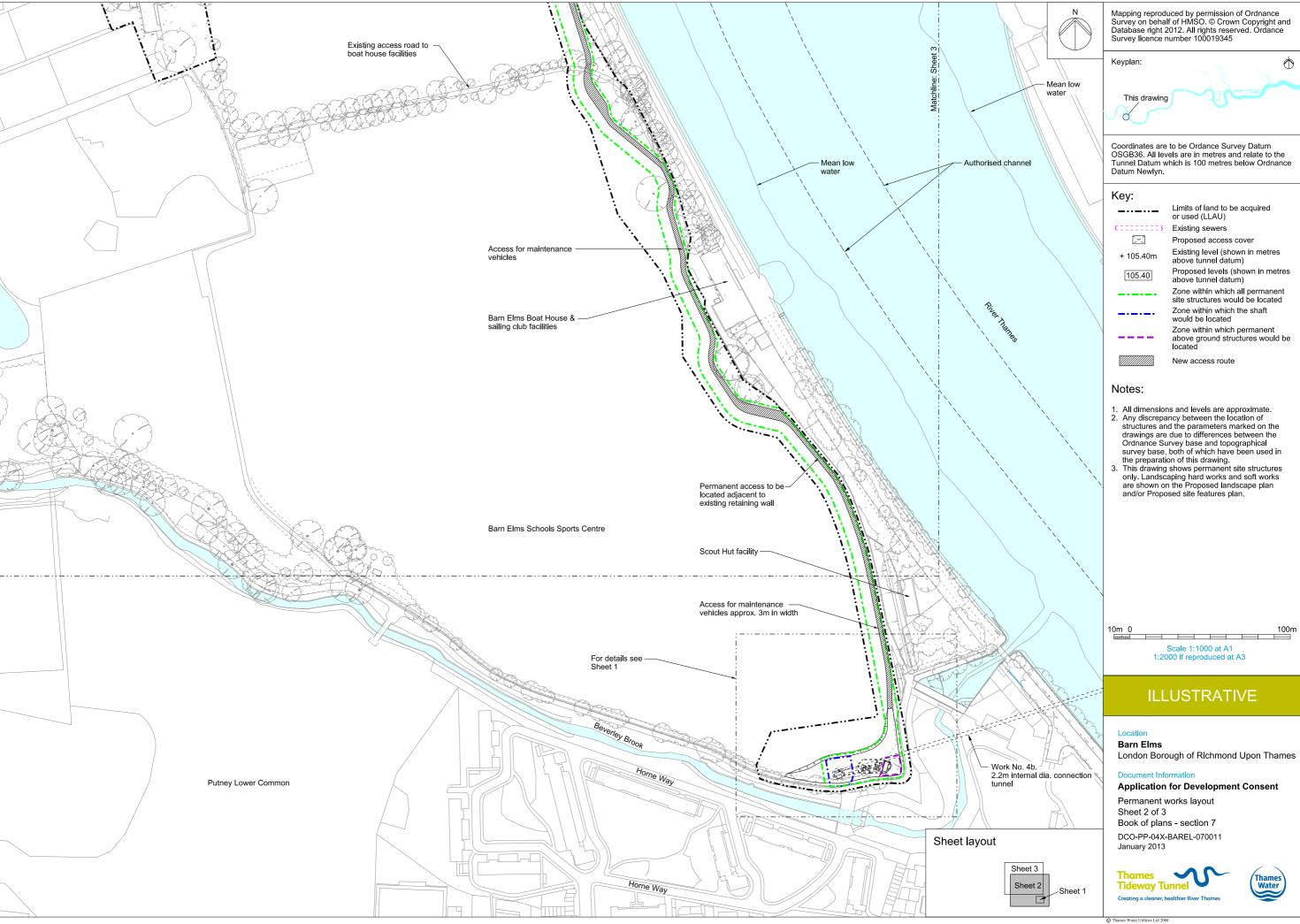


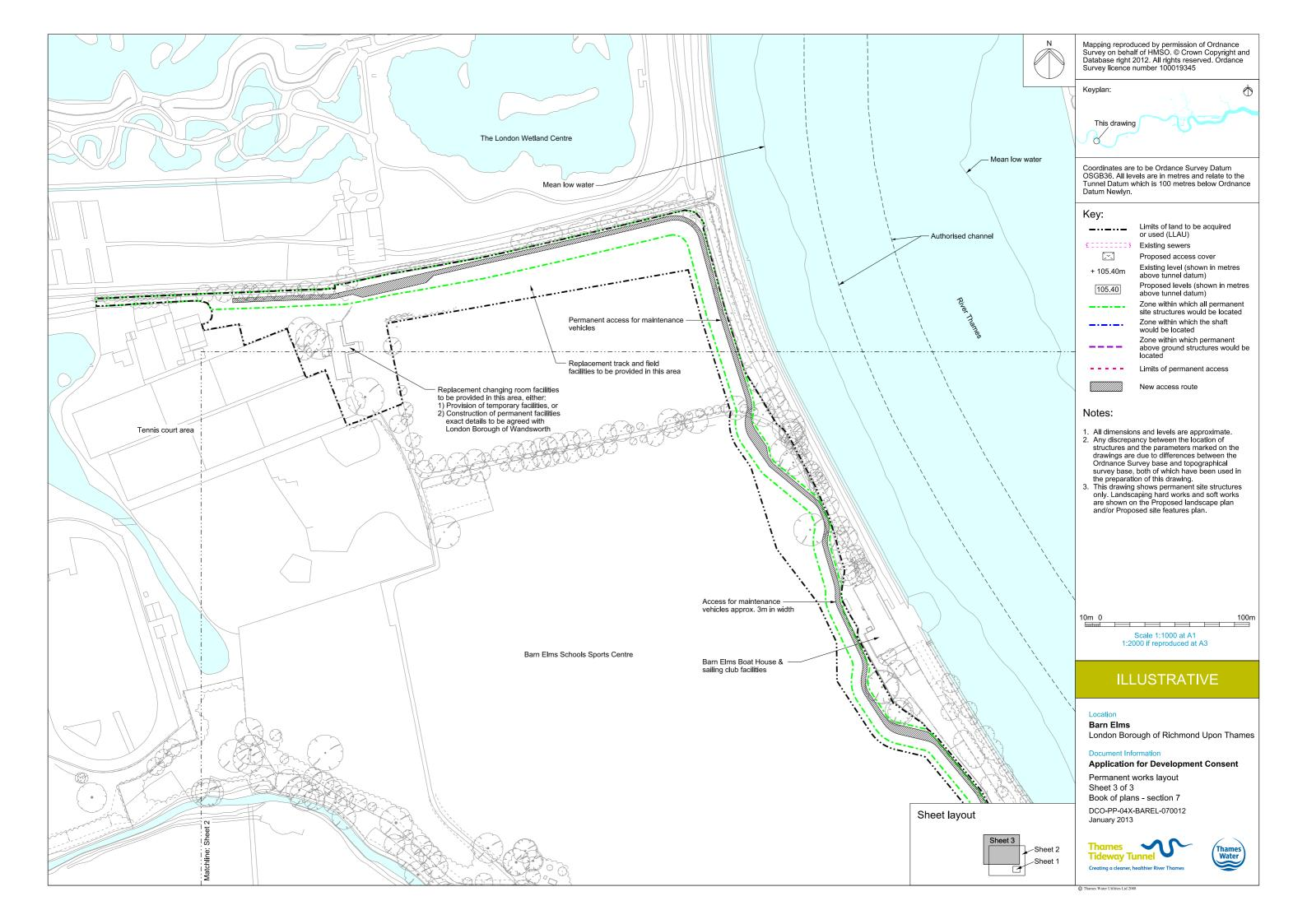


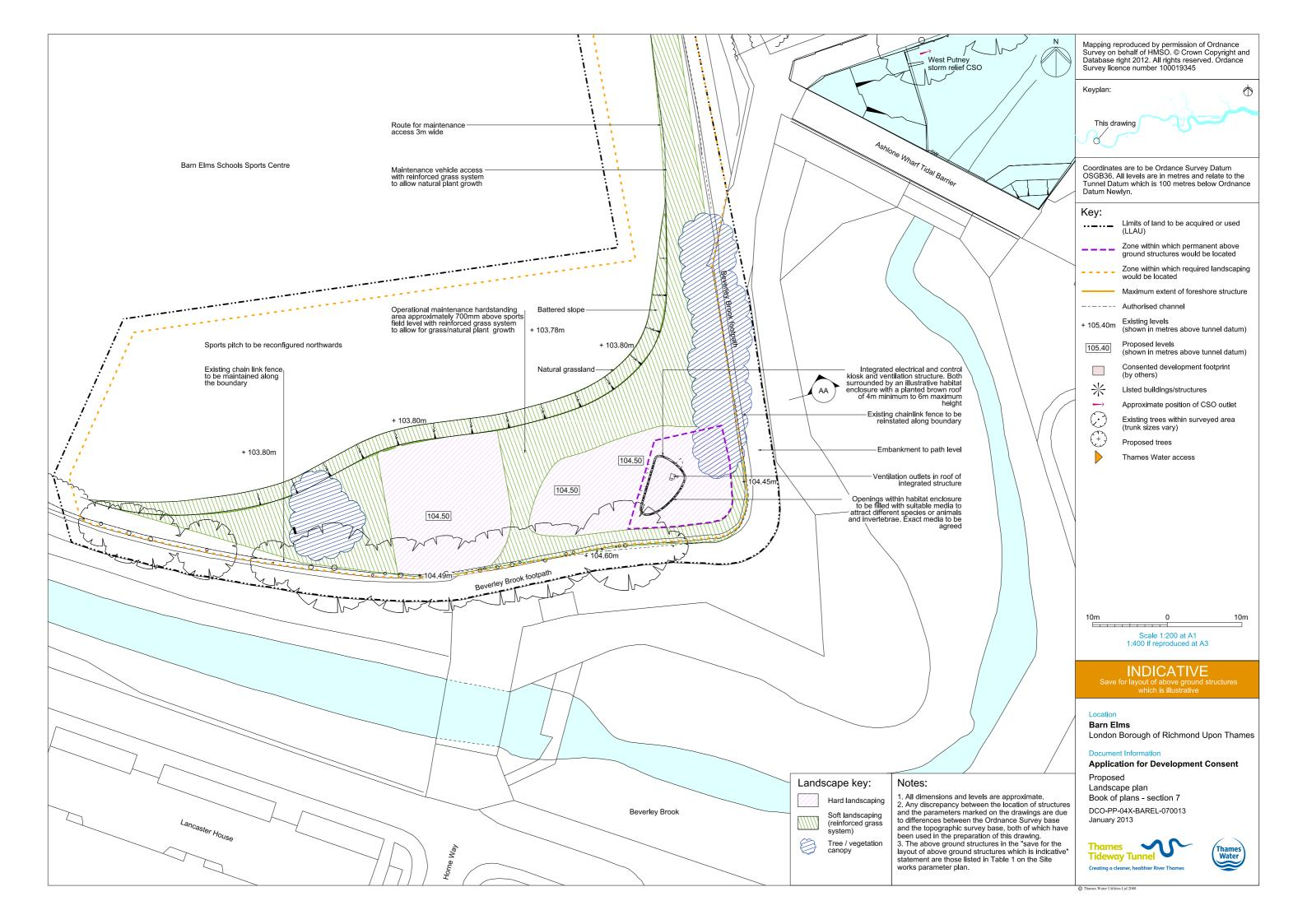


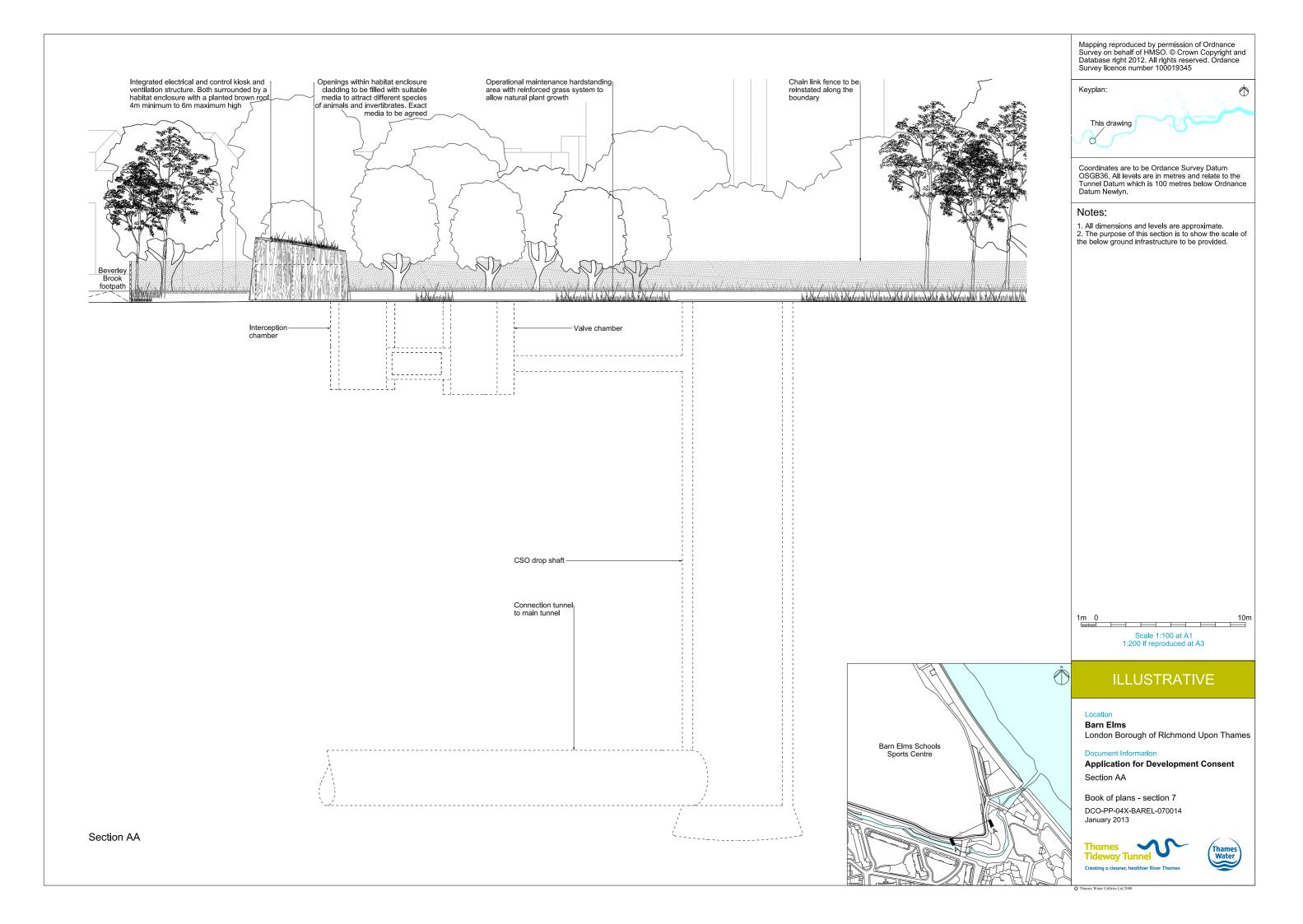


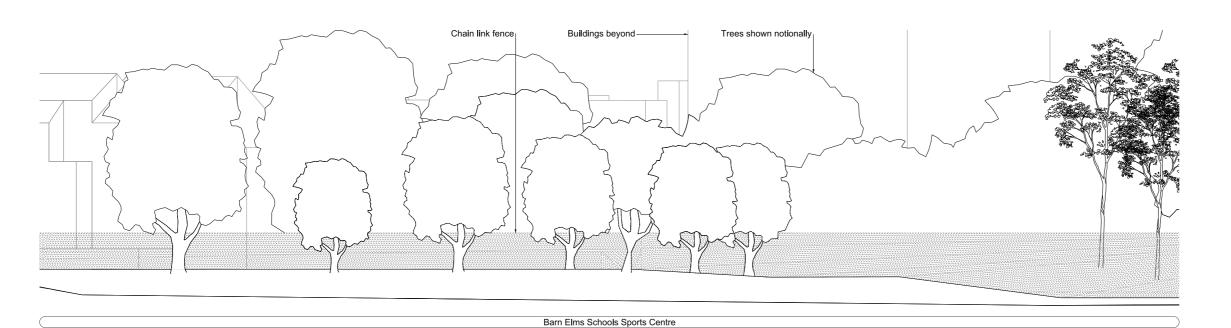




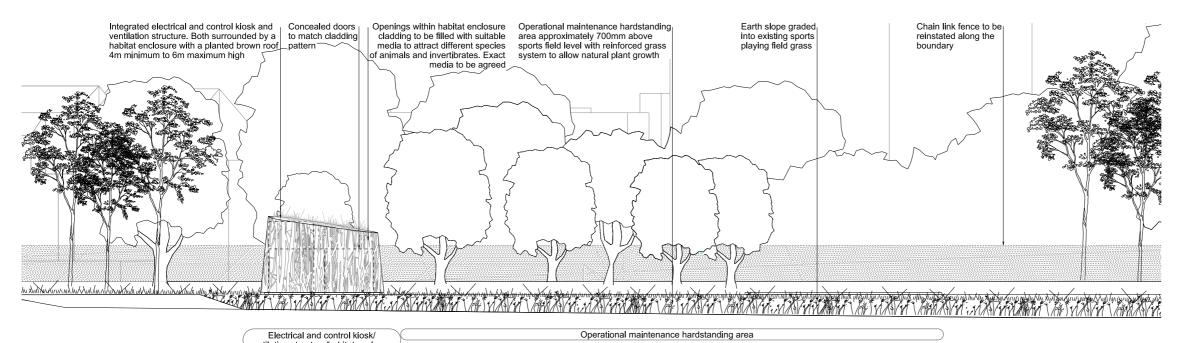




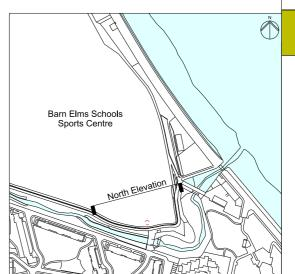




As existing North elevation



Proposed North elevation



Mapping reproduced by permission of Ordnance Survey on behalf of HMSO. © Crown Copyright and Database right 2012. All rights reserved. Ordance Survey licence number 100019345

Keyplan:

This drawin

Coordinates are to be Ordance Survey Datum OSGB36. All levels are in metres and relate to the Tunnel Datum which is 100 metres below Ordnance Datum Newlyn.

Notes:

1. All dimensions and levels are approximate.

Scale 1:100 at A1
1:200 if reproduced at A3

ILLUSTRATIVE

Location

Barn Elms

London Borough of Richmond Upon Thames

Document Information

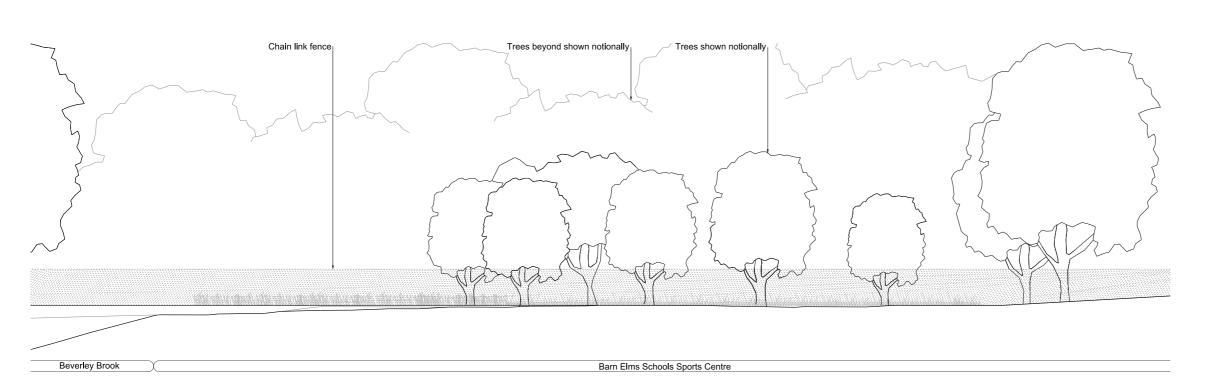
Application for Development Consent

As existing and proposed North elevation Book of plans - section 7 DCO-PP-04X-BAREL-070015 January 2013

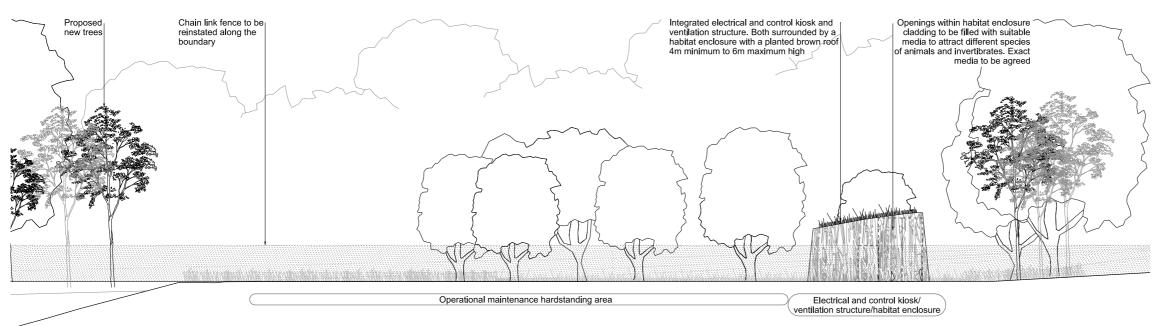
Thames Tideway Tunnel



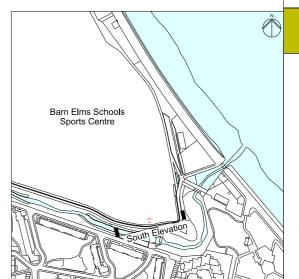
Thames Water Utilities Ltd 2008



As existing South elevation



Proposed South elevation



Mapping reproduced by permission of Ordnance Survey on behalf of HMSO. © Crown Copyright and Database right 2012. All rights reserved. Ordance Survey licence number 100019345

Keyplan:

This drawir

Coordinates are to be Ordance Survey Datum OSGB36. All levels are in metres and relate to the Tunnel Datum which is 100 metres below Ordnance Datum Newlyn.

Notes:

1. All dimensions and levels are approximate.

Scale 1:100 at A1
1:200 if reproduced at A3

ILLUSTRATIVE

Location

Barn Elms

London Borough of Richmond Upon Thames

Document Information

Application for Development Consent

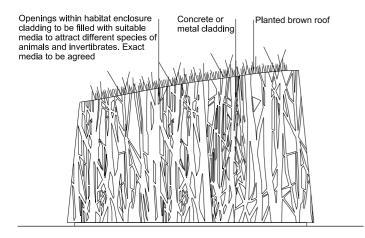
As existing and proposed South elevation Book of plans - section 7 DCO-PP-04X-BAREL-070016 January 2013

Thames 🔨 🕻

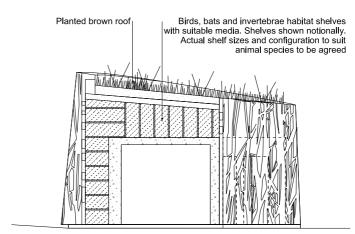


Thames Water

Chames Water Utilities Ltd 2008



Concrete or metal cladding Concealed doors to match cladding

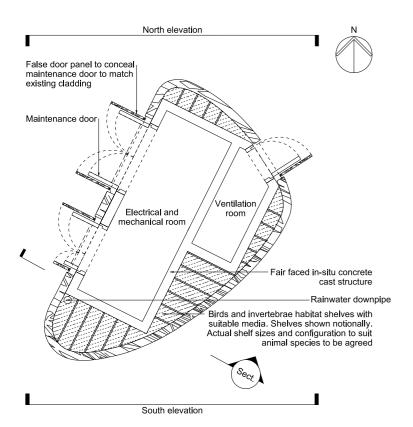


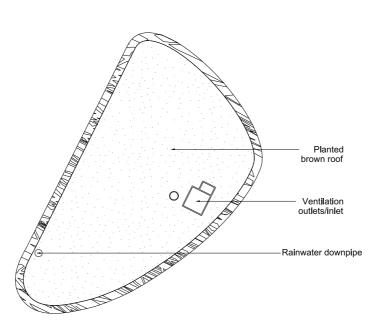
Section

Scale 1:50

South elevation

Scale 1:50





Floor plan

Scale 1:50

Roof plan Scale 1:50

North elevation

Scale 1:50

Mapping reproduced by permission of Ordnance Survey on behalf of HMSO. © Crown Copyright and Database right 2012. All rights reserved. Ordance Survey licence number 100019345

Keyplan:

Coordinates are to be Ordance Survey Datum OSGB36. All levels are in metres and relate to the Tunnel Datum which is 100 metres below Ordnance Datum Newlyn.

Notes:

1. All dimensions and levels are approximate.

Scale 1:50 at A1 1:100 if reproduced at A3

INDICATIVE

Barn Elms

London Borough of Richmond Upon Thames

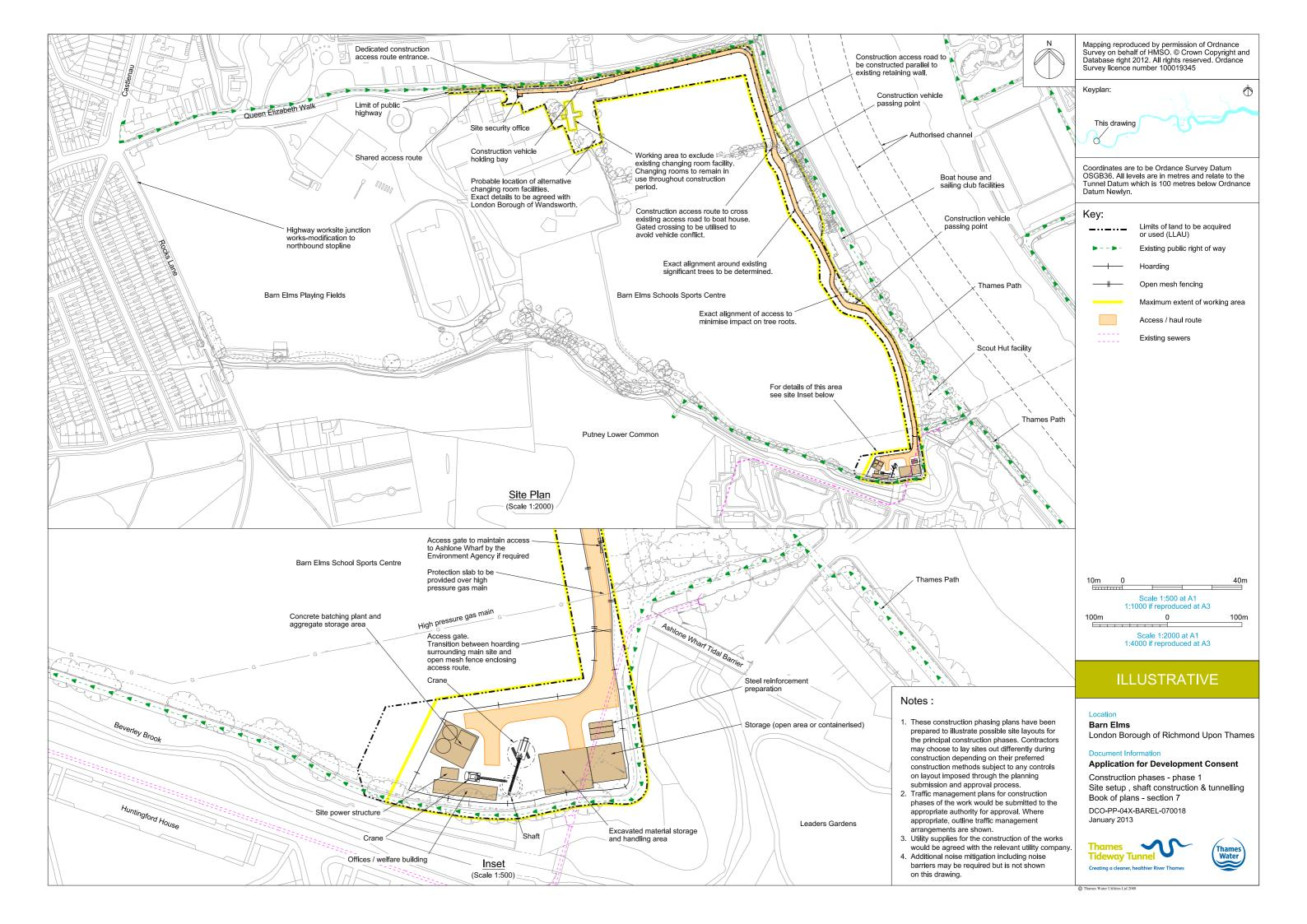
Application for Development Consent

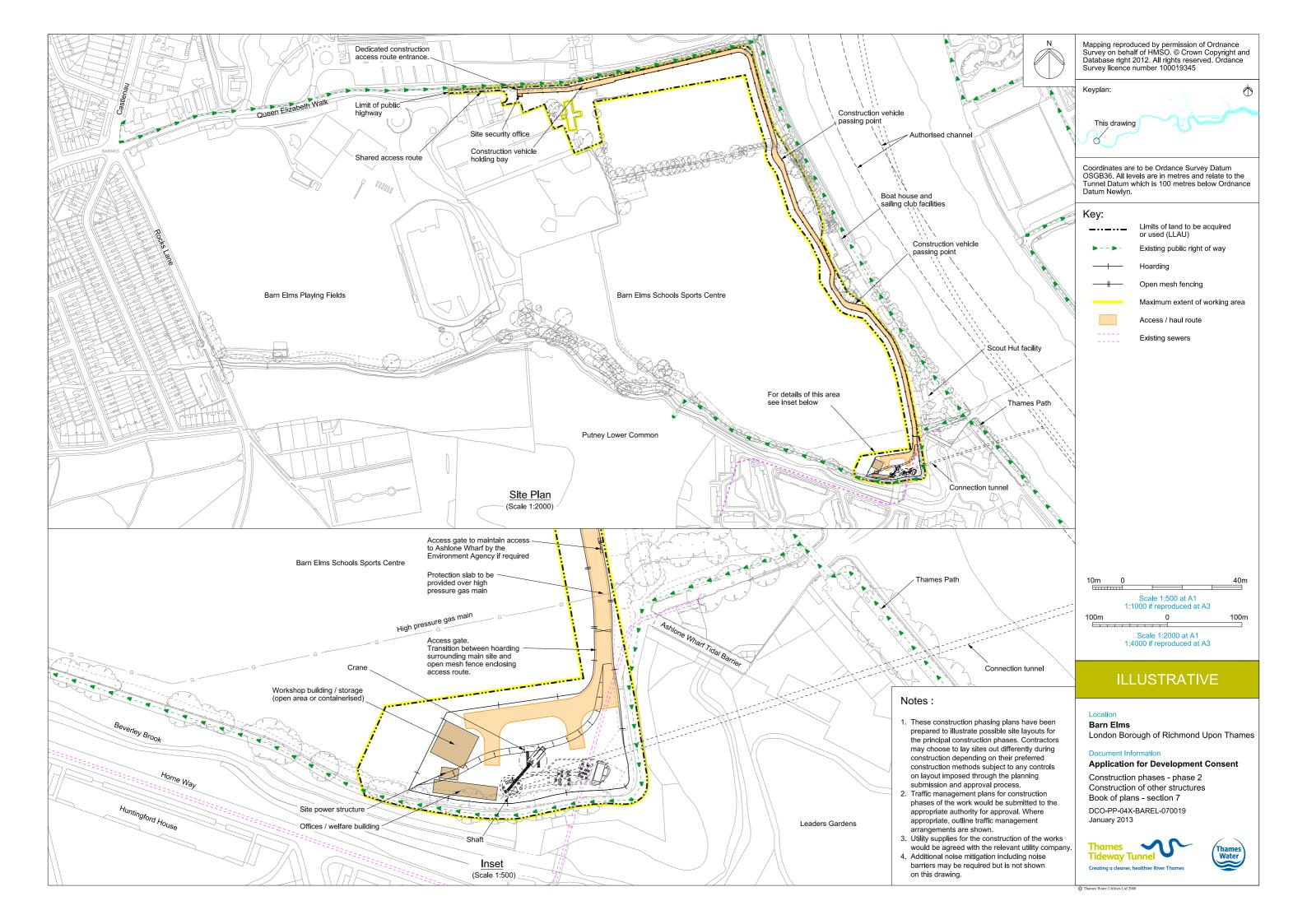
Kiosk and ventilation column design intent

Book of plans - section 7 DCO-PP-04X-BAREL-070017 January 2013

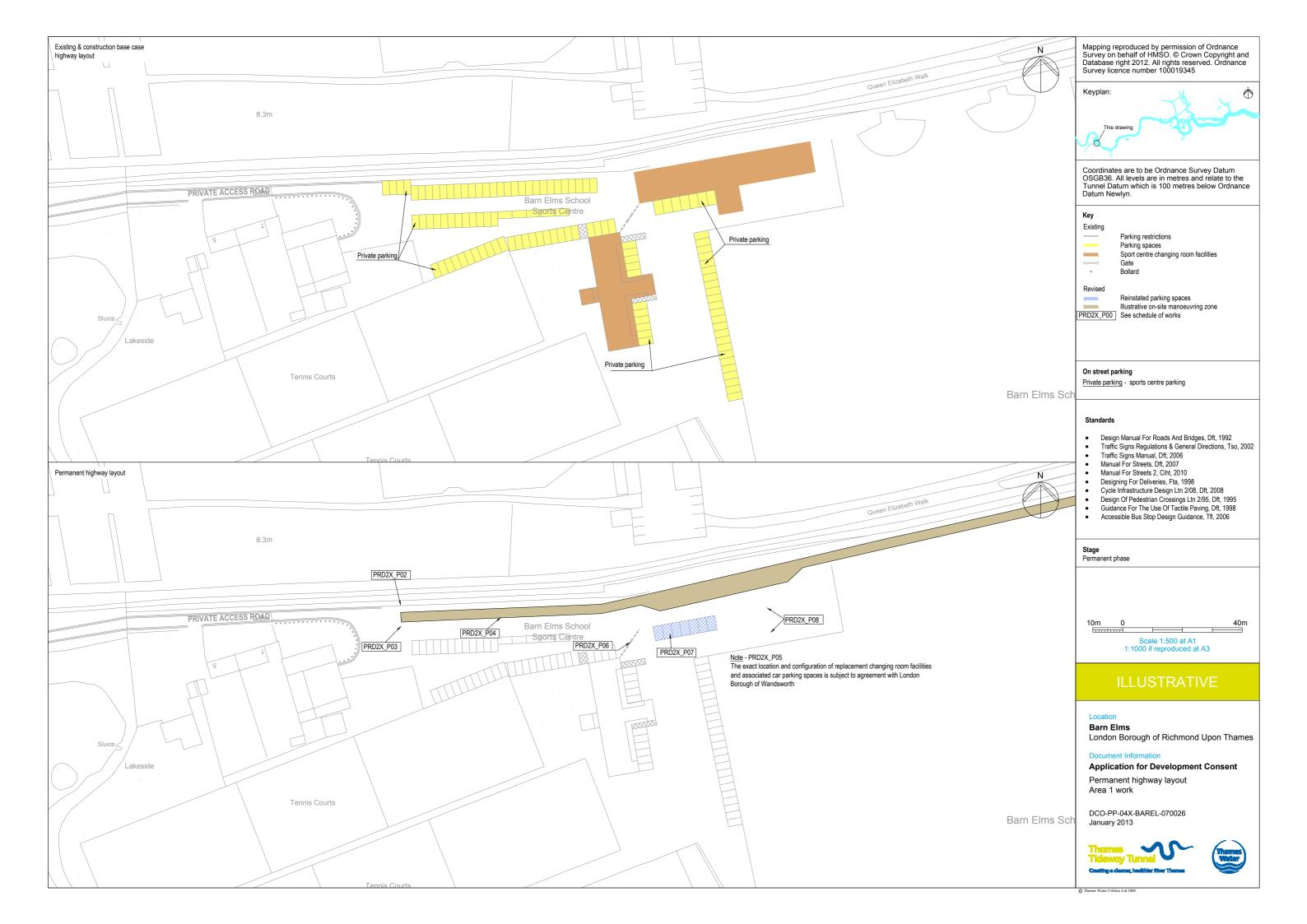












Copyright notice

Copyright © Thames Water Utilities Limited January 2013. All rights reserved.

Any plans, drawings, designs and materials (materials) submitted by Thames Water Utilities Limited (Thames Water) as part of this application for Development Consent to the Planning Inspectorate are protected by copyright. You may only use this material (including making copies of it) in order to (a) inspect those plans, drawings, designs and materials at a more convenient time or place; or (b) to facilitate the exercise of a right to participate in the pre-examination or examination stages of the application which is available under the Planning Act 2008 and related regulations. Use for any other purpose is prohibited and further copies must not be made without the prior written consent of Thames Water.

Thames Water Utilities Limited

Clearwater Court, Vastern Road, Reading RG1 8DB

The Thames Water logo and Thames Tideway Tunnel logo are © Thames Water Utilities Limited. All rights reserved.

