Thames Tideway Tunnel

Thames Water Utilities Limited

Application for Development Consent

Application Reference Number: WWO10001



Section 2 – Land Plans

Doc Ref: **APP120.02 Rev 2**







Mapping reproduced by permission of Ordnance Survey on behalf of HMSO. © Crown Copyright and Database right 2012. All rights reserved. Ordnance Survey licence number 100019345

Key Plan:

Areas shown on this drawing

2

These Land plan sheet numbers follow the Works plan and section sheet numbers. Land plan sheet numbers not used: 9, 11, 12, 18, 21, 24, 27, 28, 30, 34, 50, 58 and 59

Key:

-· - · - Limits of deviation (LoD)

Limits of land to be acquired or used (LLAU)

We, Lindsay Speed and Sarah Fairbrother, are authorised by the Secretaries of State for Communities and Local Government and Environment, Food and Rural Affairs, to hereby certify that this plan is a true copy of a plan referred to in Article 61 (1) (a) and schedule 2 part 2 of the Thames Water Utilities Limited (Thames Tideway Tunnel) Order 2014.

Lidsay Speed garan Fairbroker

23 September 2014

Notes:

Rev 1:

1. LLAU revised on sheet 33

Rev 2:

1. LLAU revised on sheets 31 and 56

10,000 0 10,000 m

Scale 1 : 22,500 at A1
1: 45,000 if reproduced at A3

Location

Project wide London

Document Information

Application for Development Consent

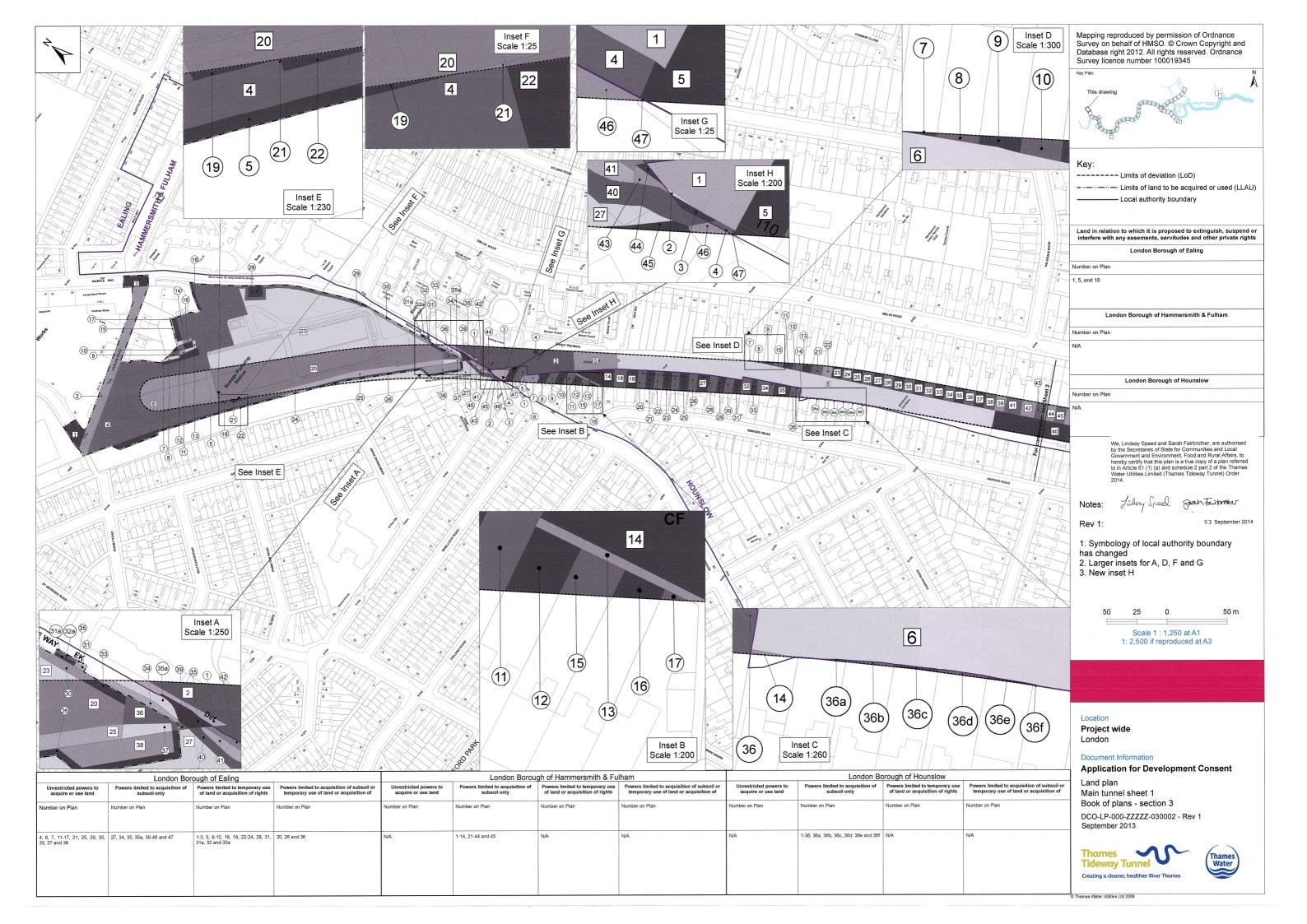
Land plan sheet location Book of plans - section 3 DCO-LP-000-ZZZZZ-030001 - Rev 2

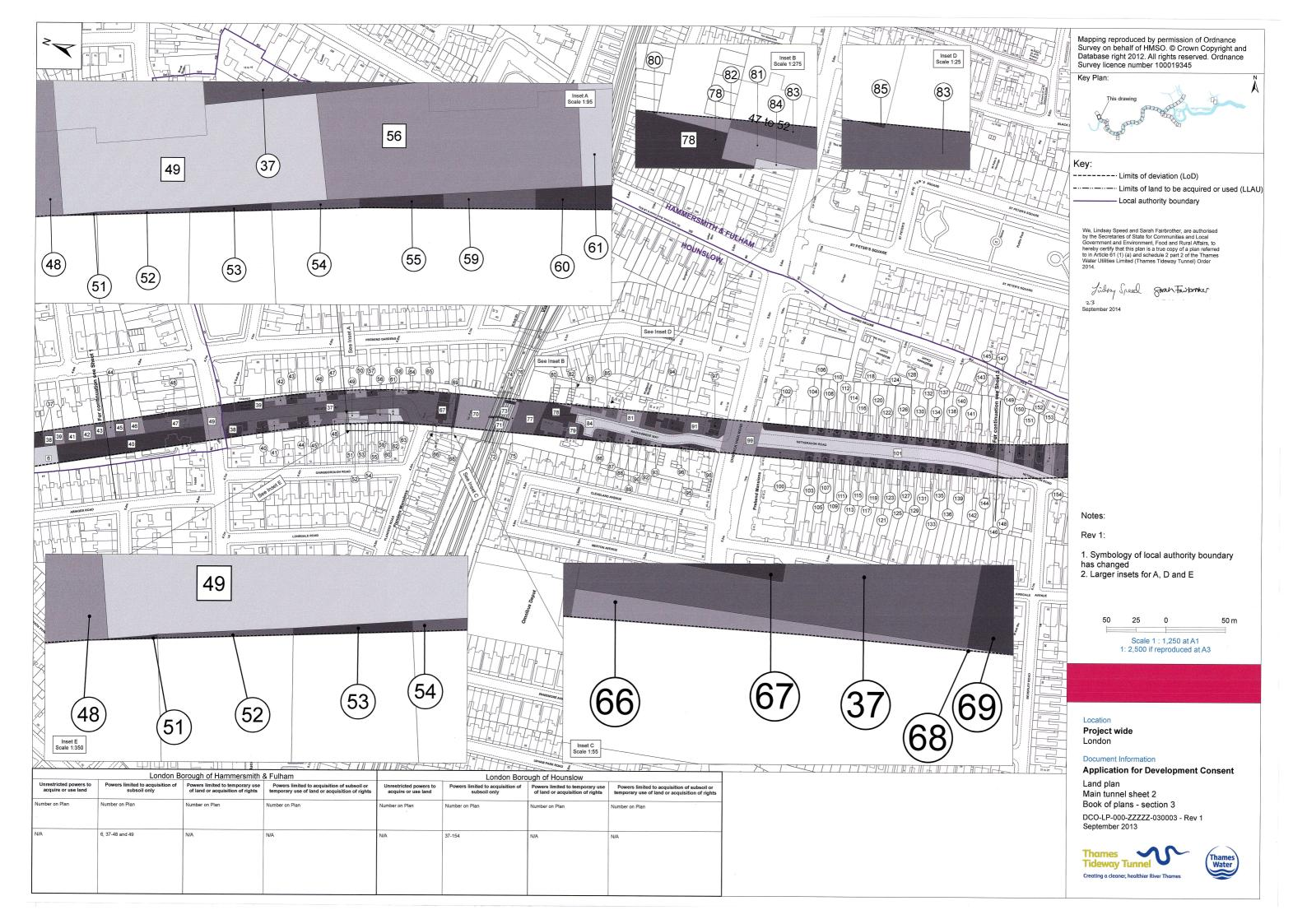
January 2014

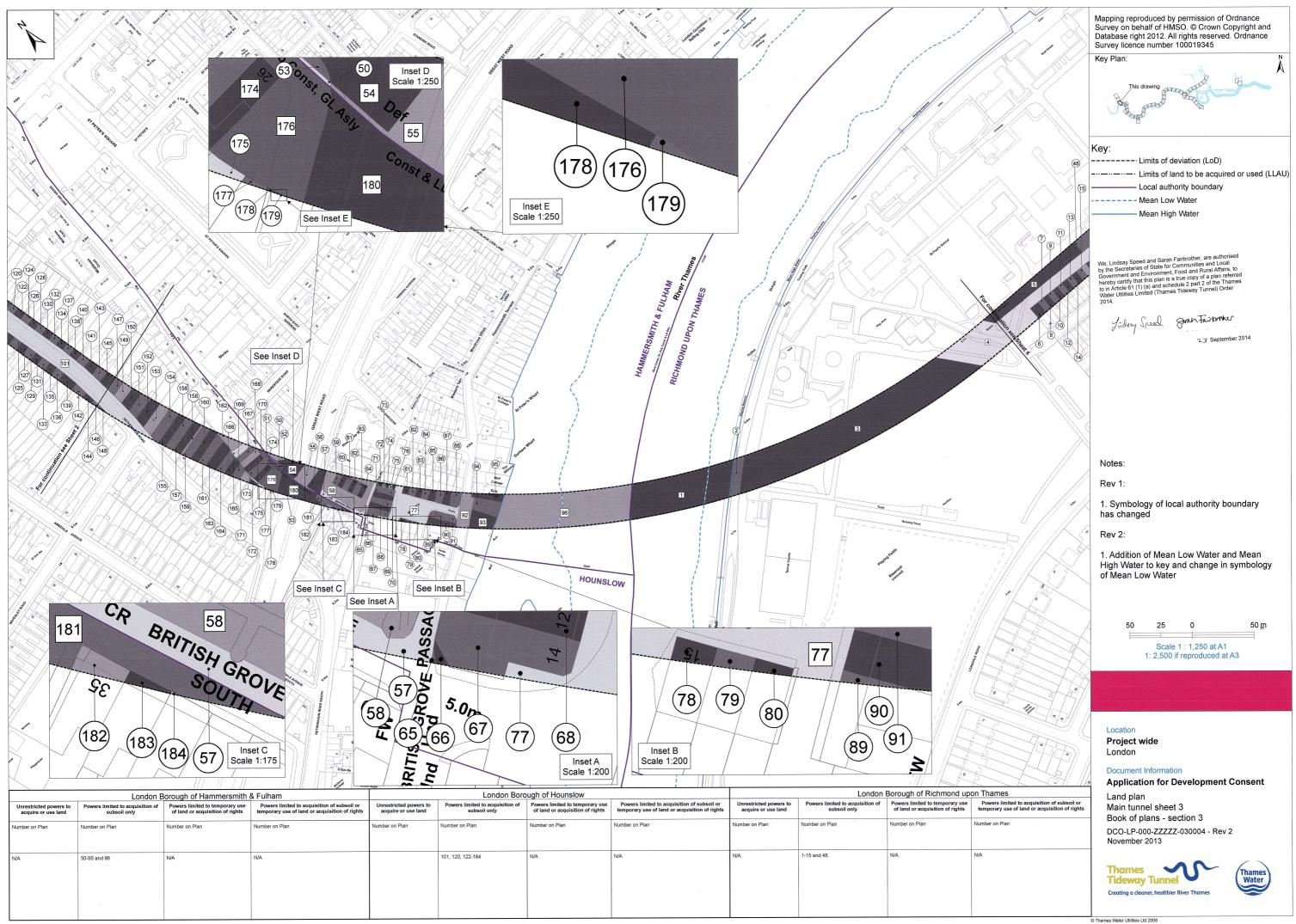


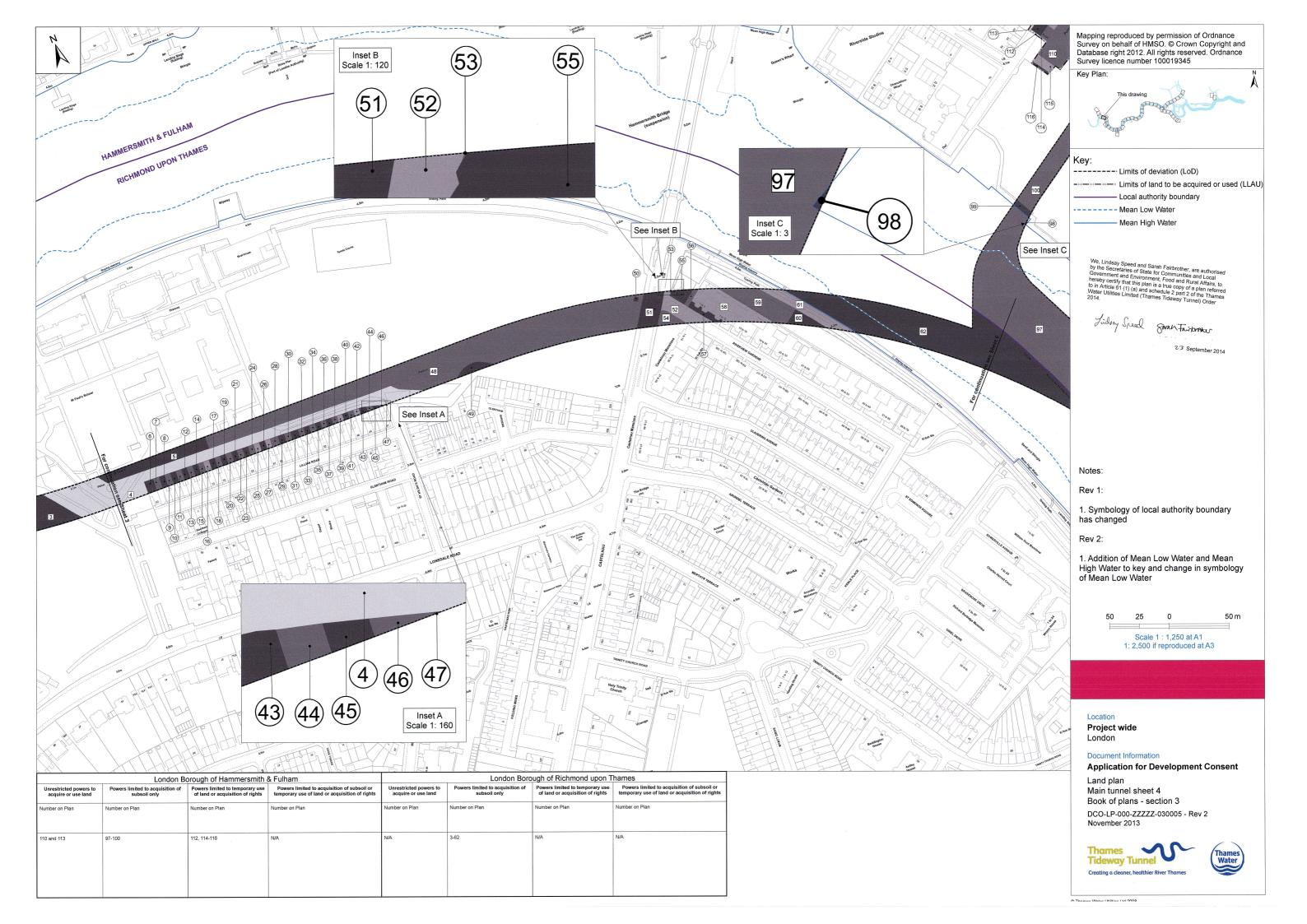


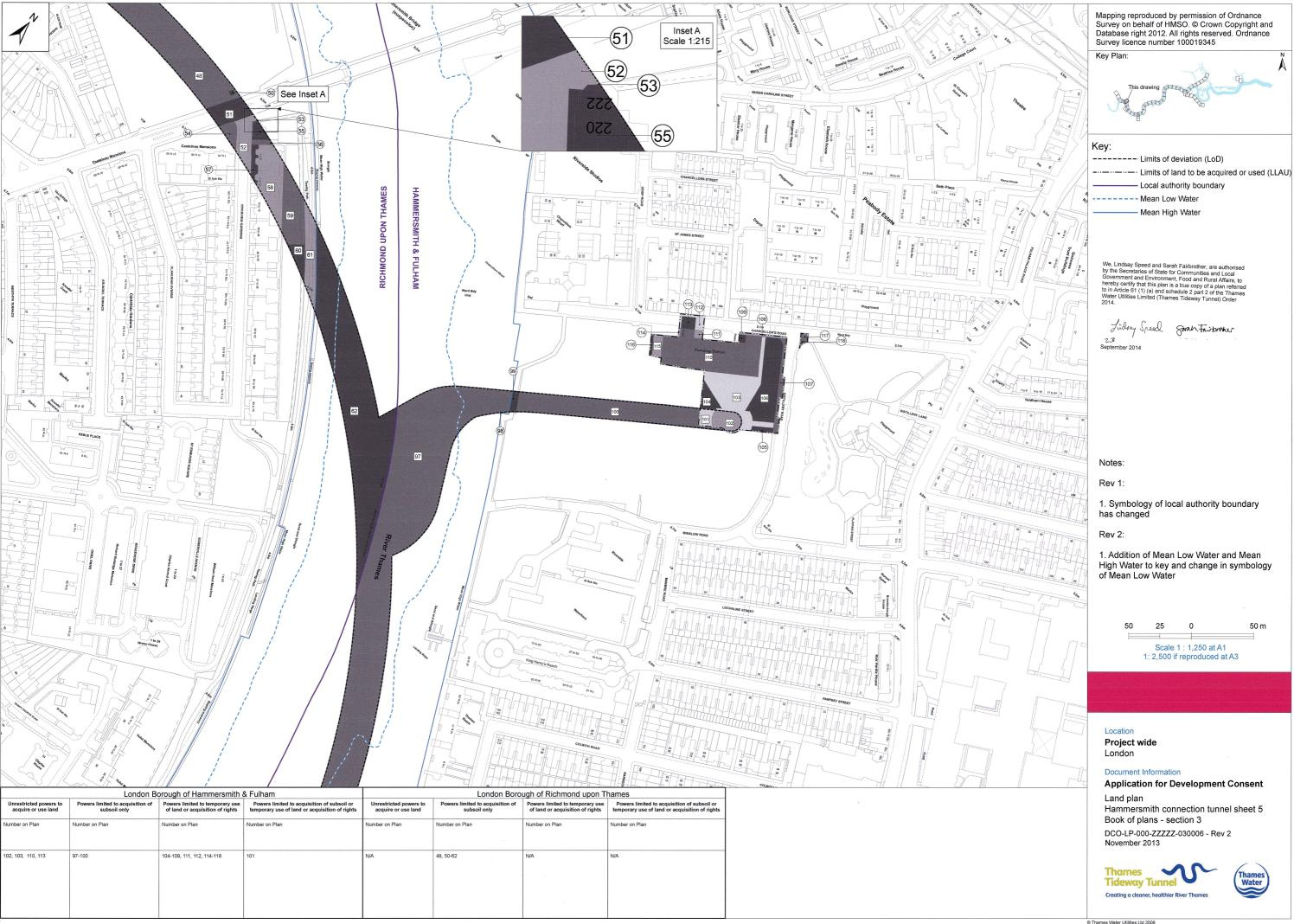
Thames Water Utilities Ltd 2008

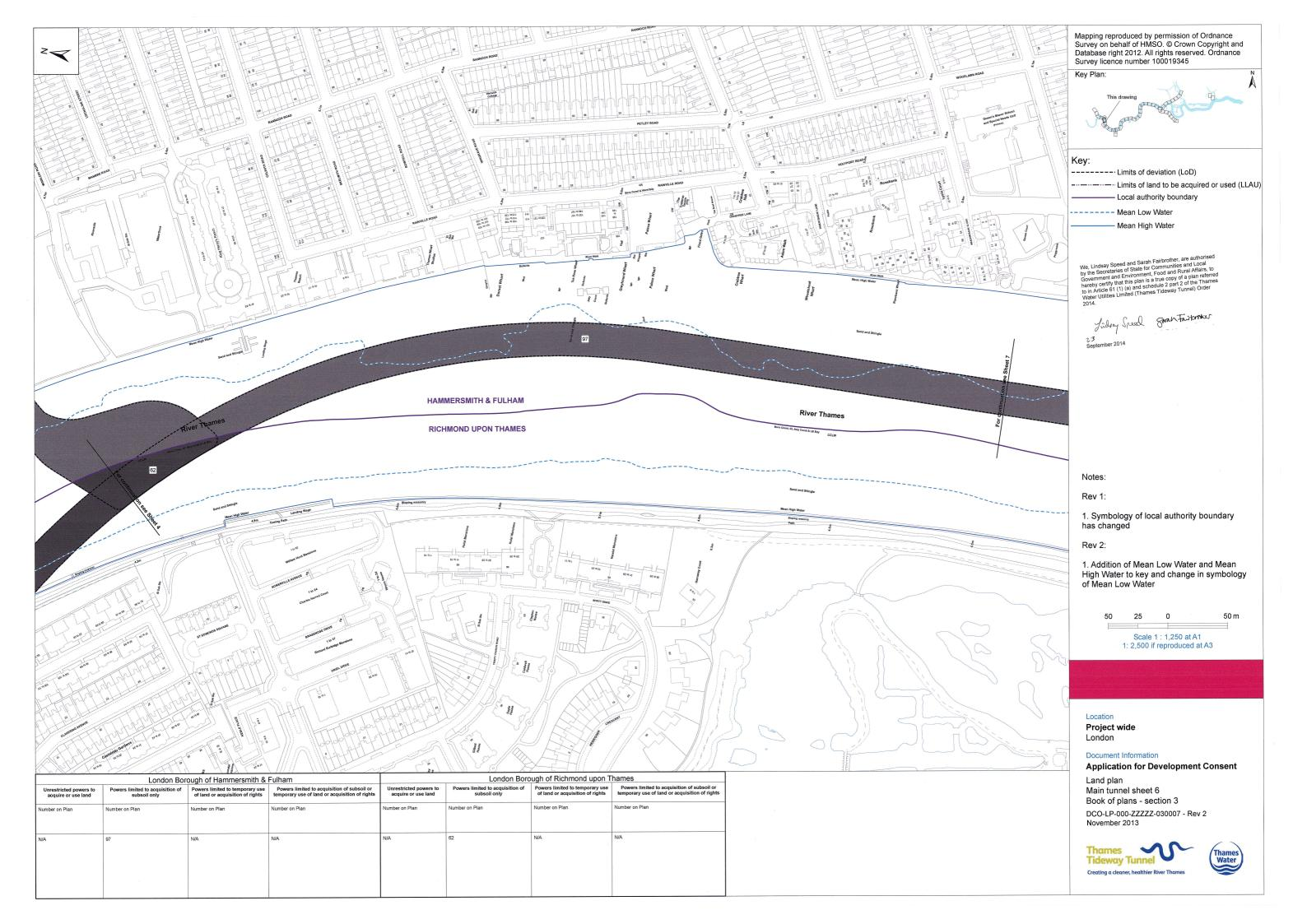


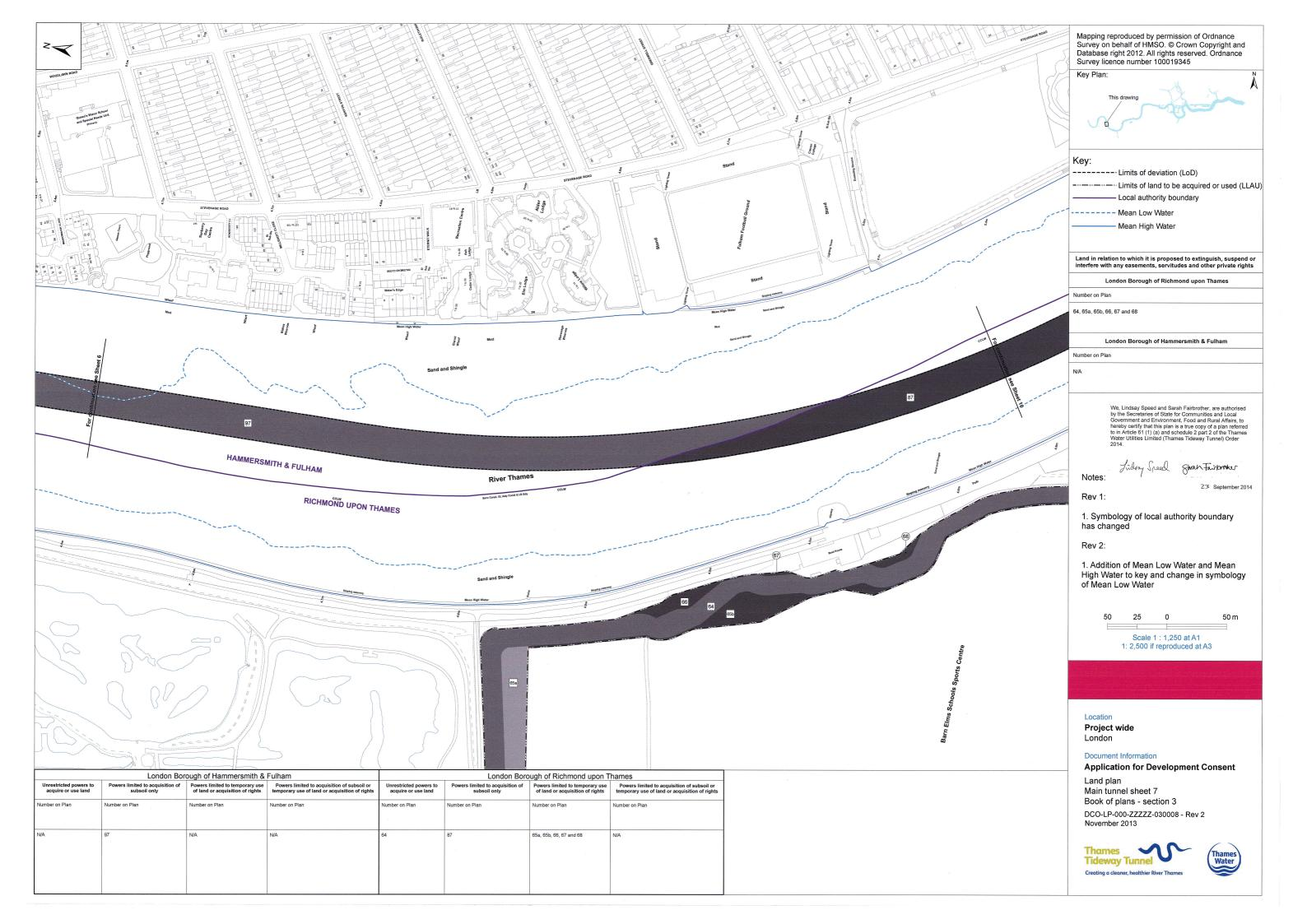


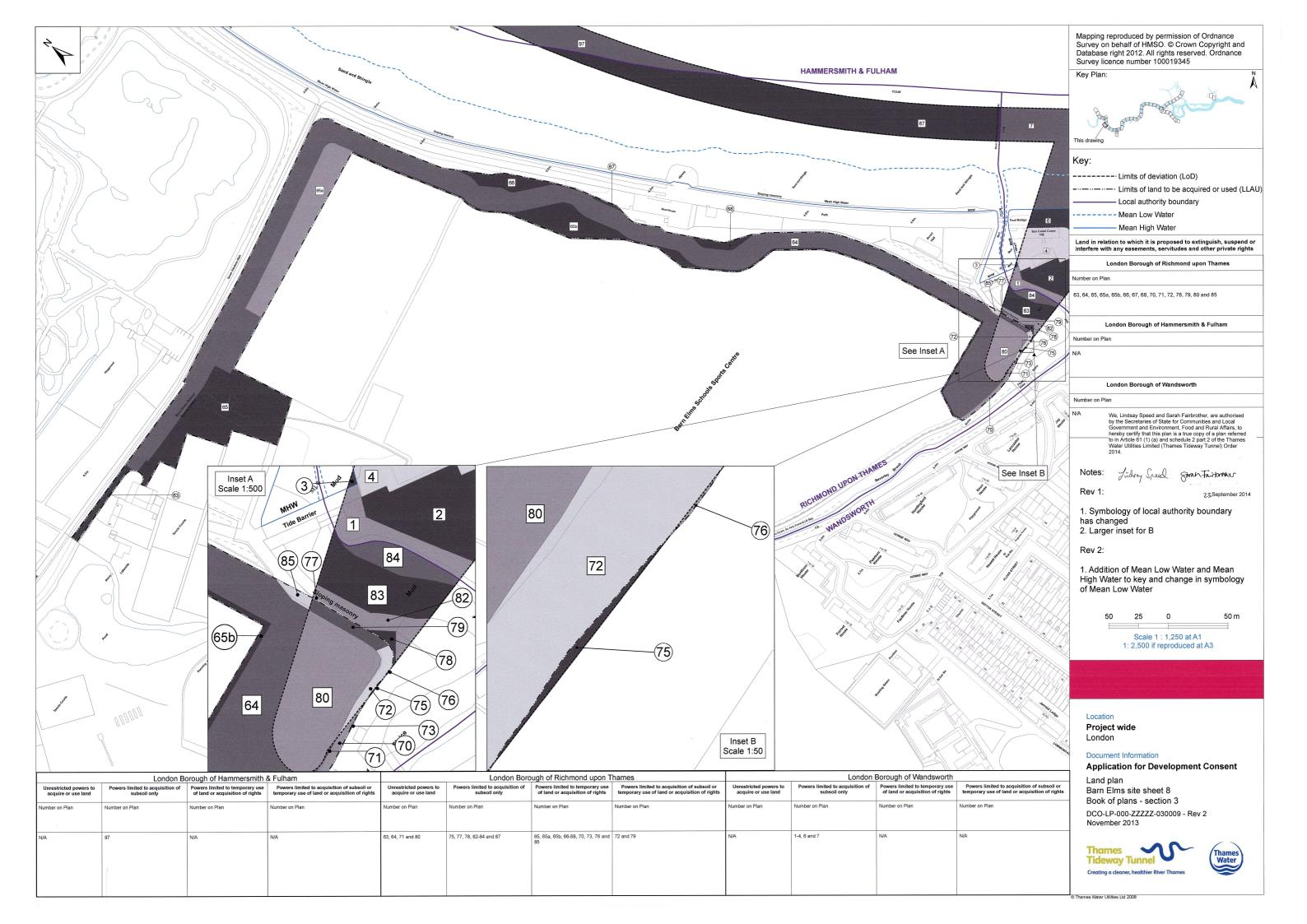


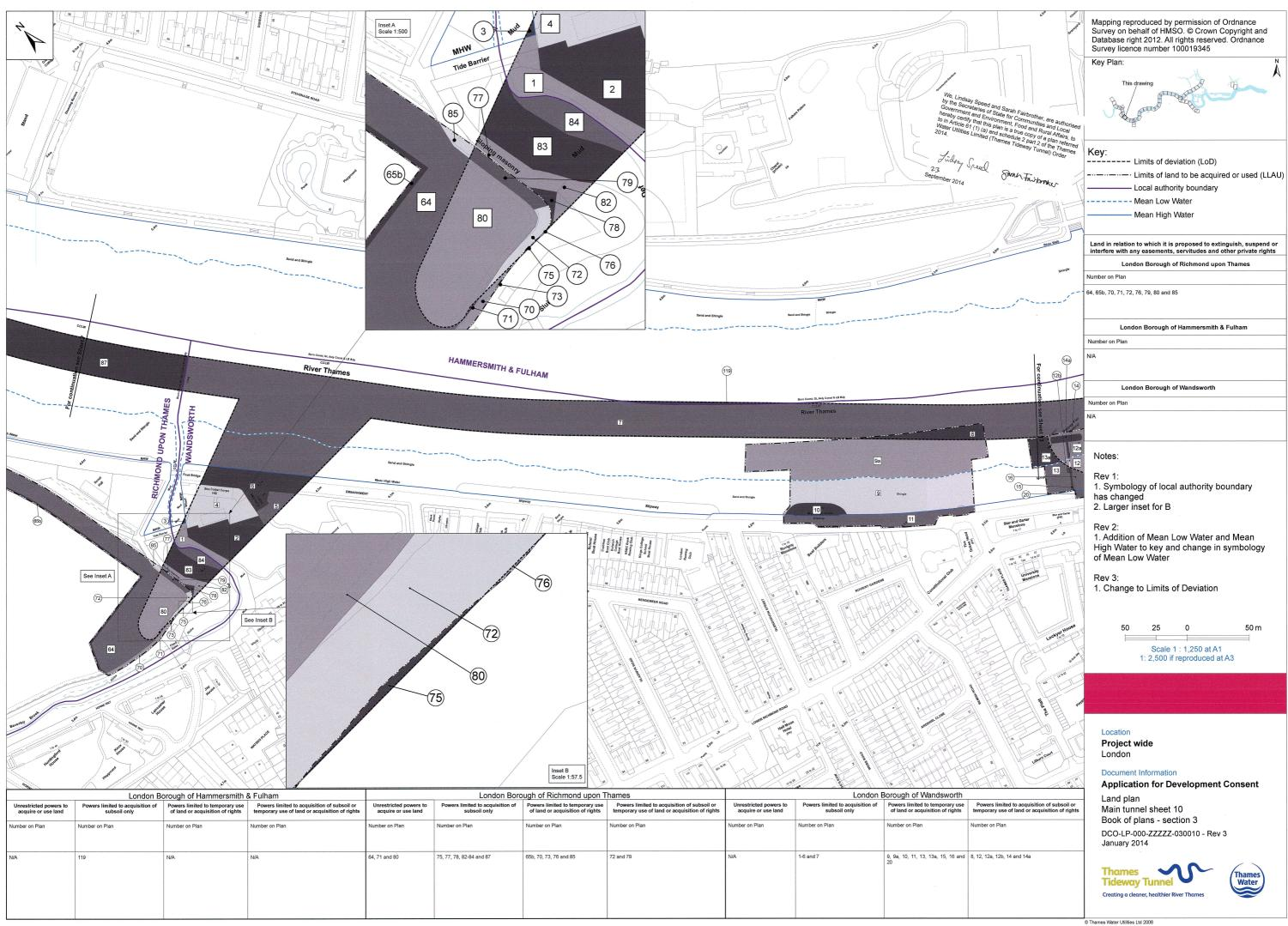


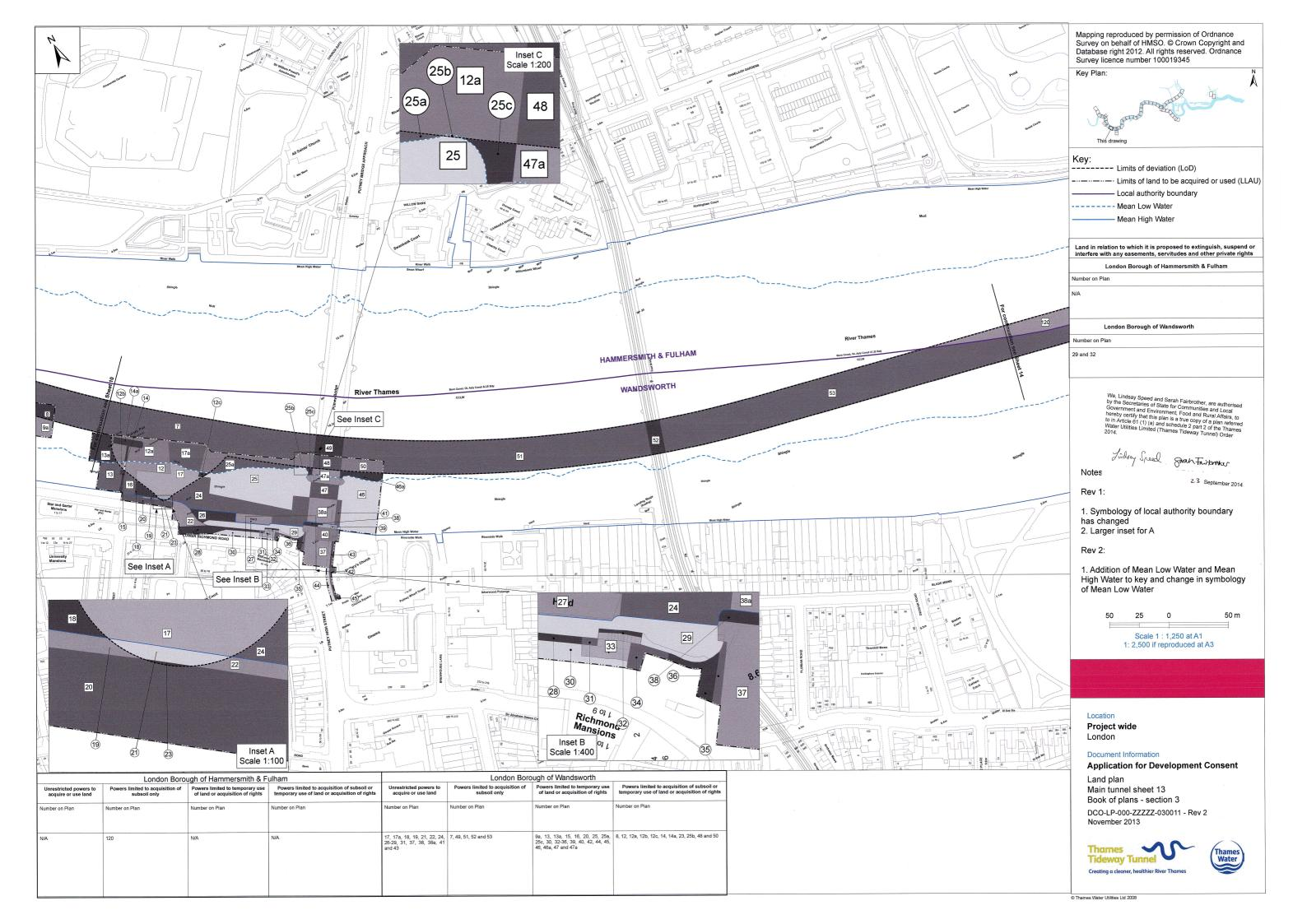


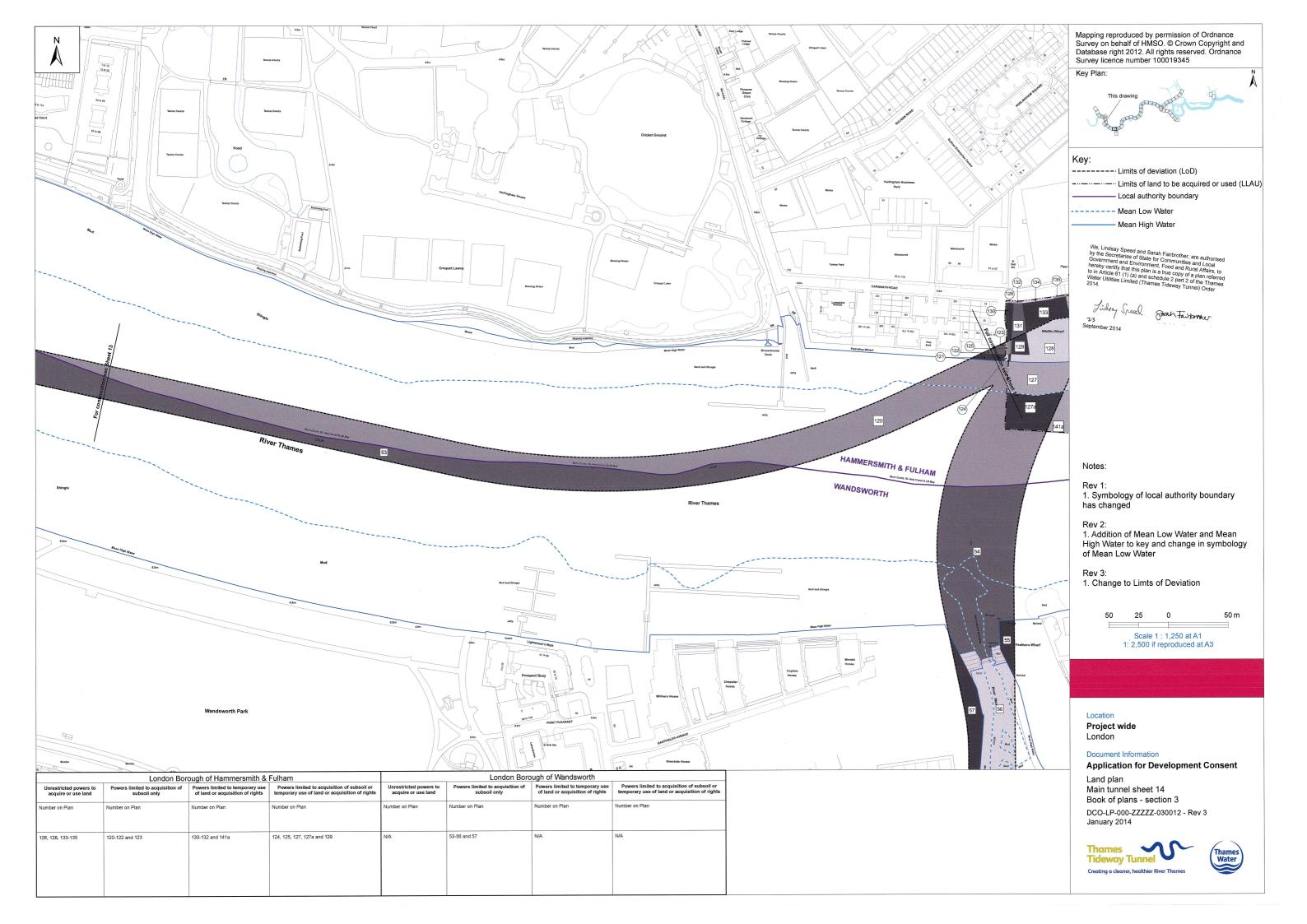


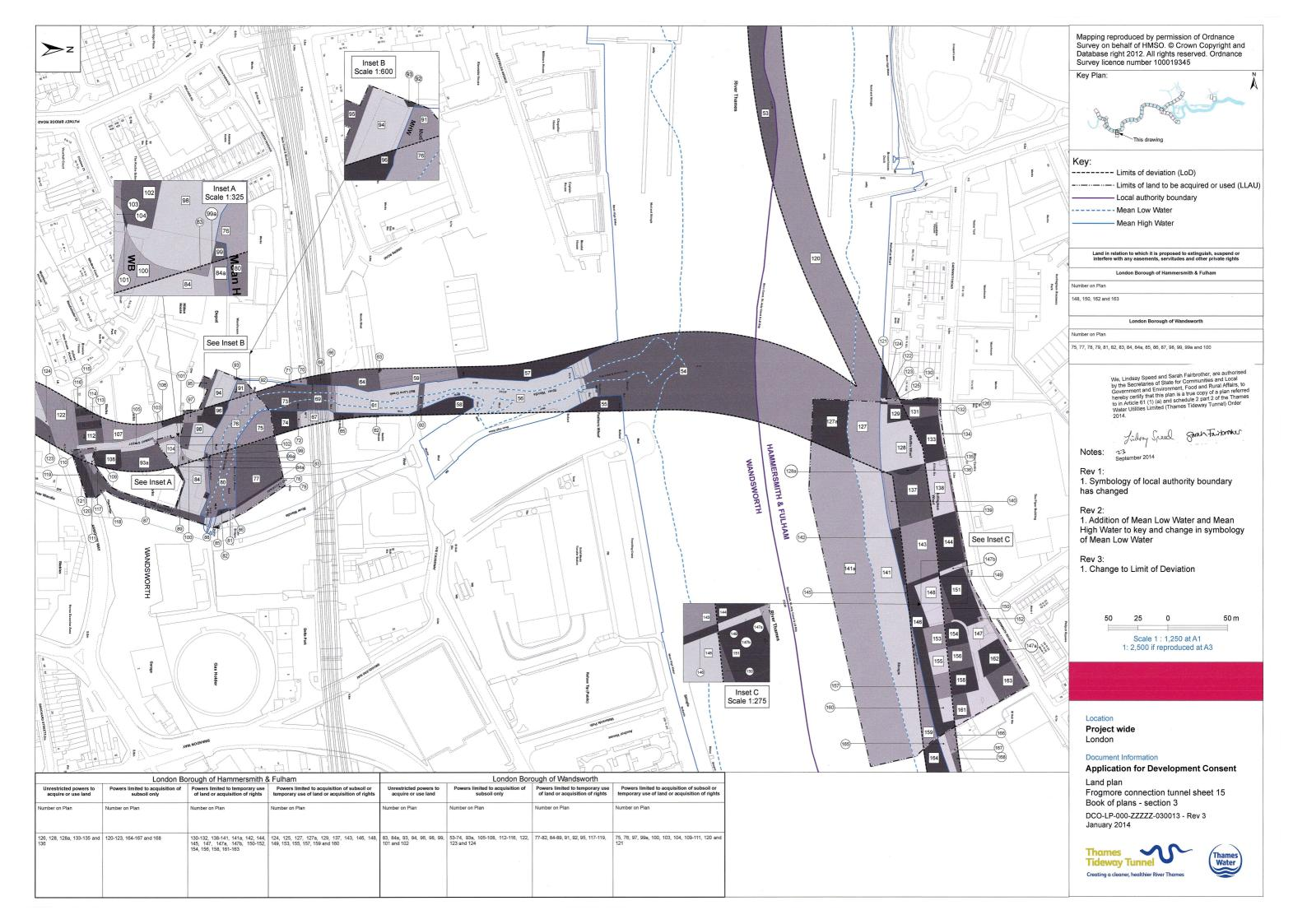


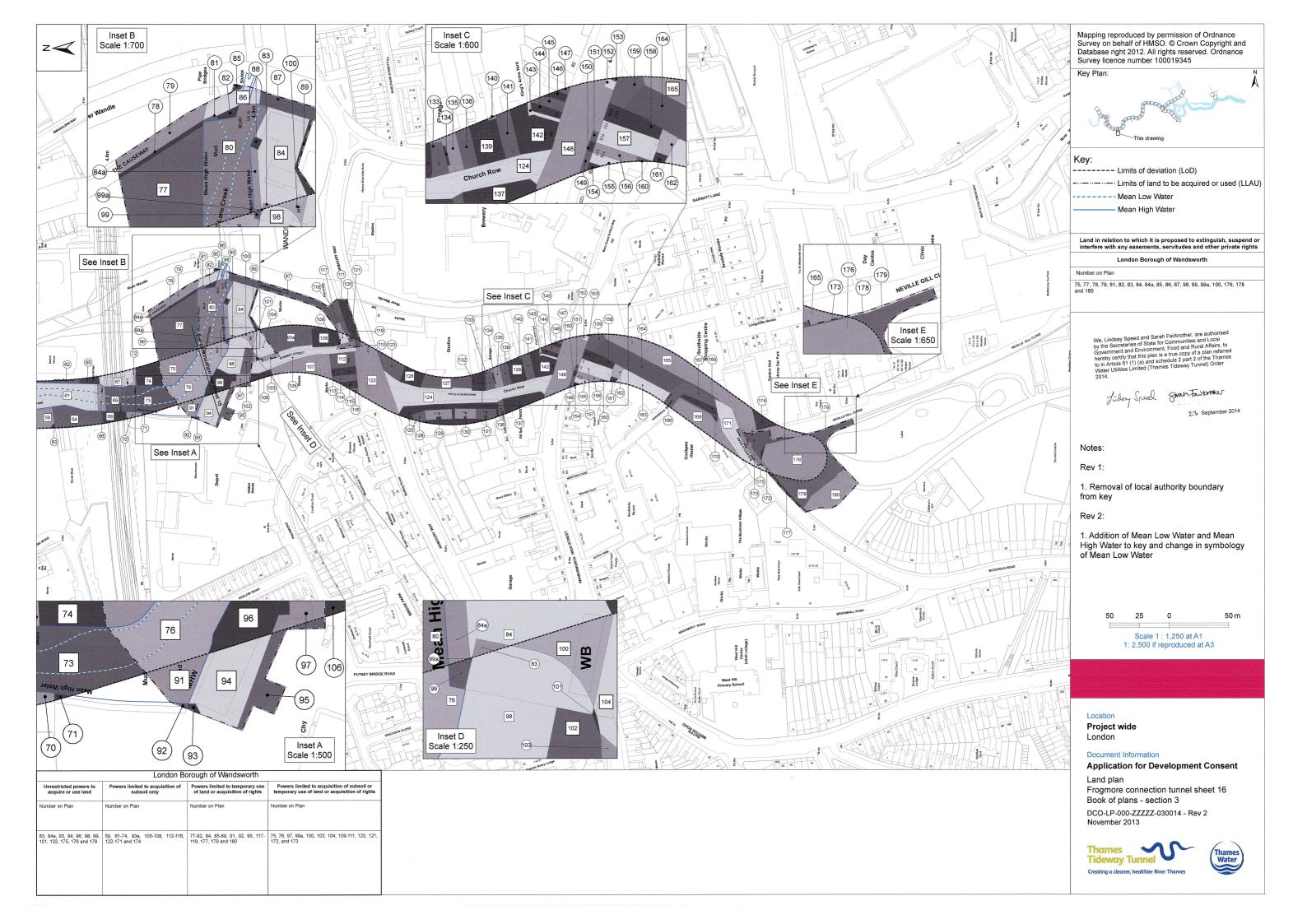


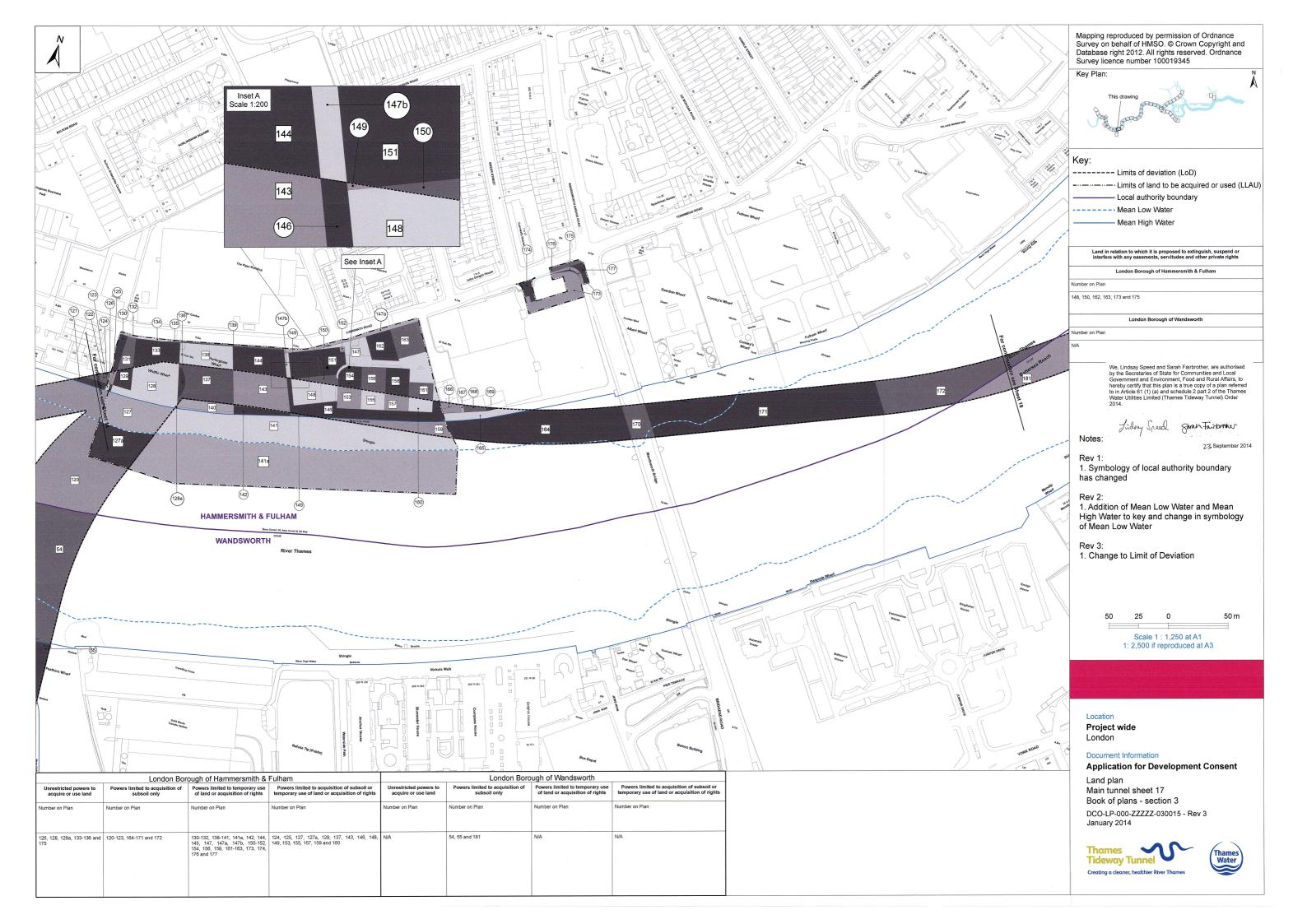


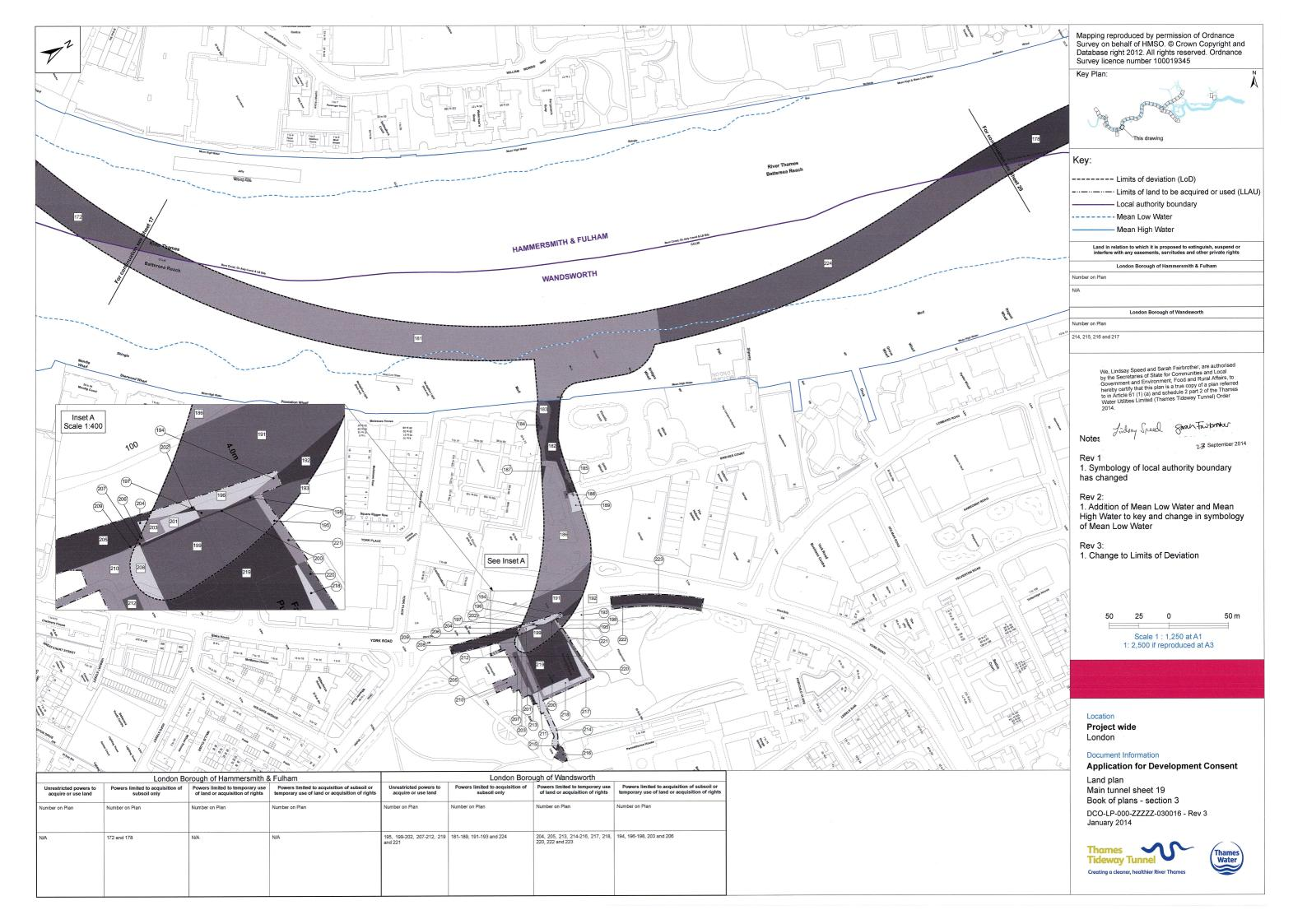


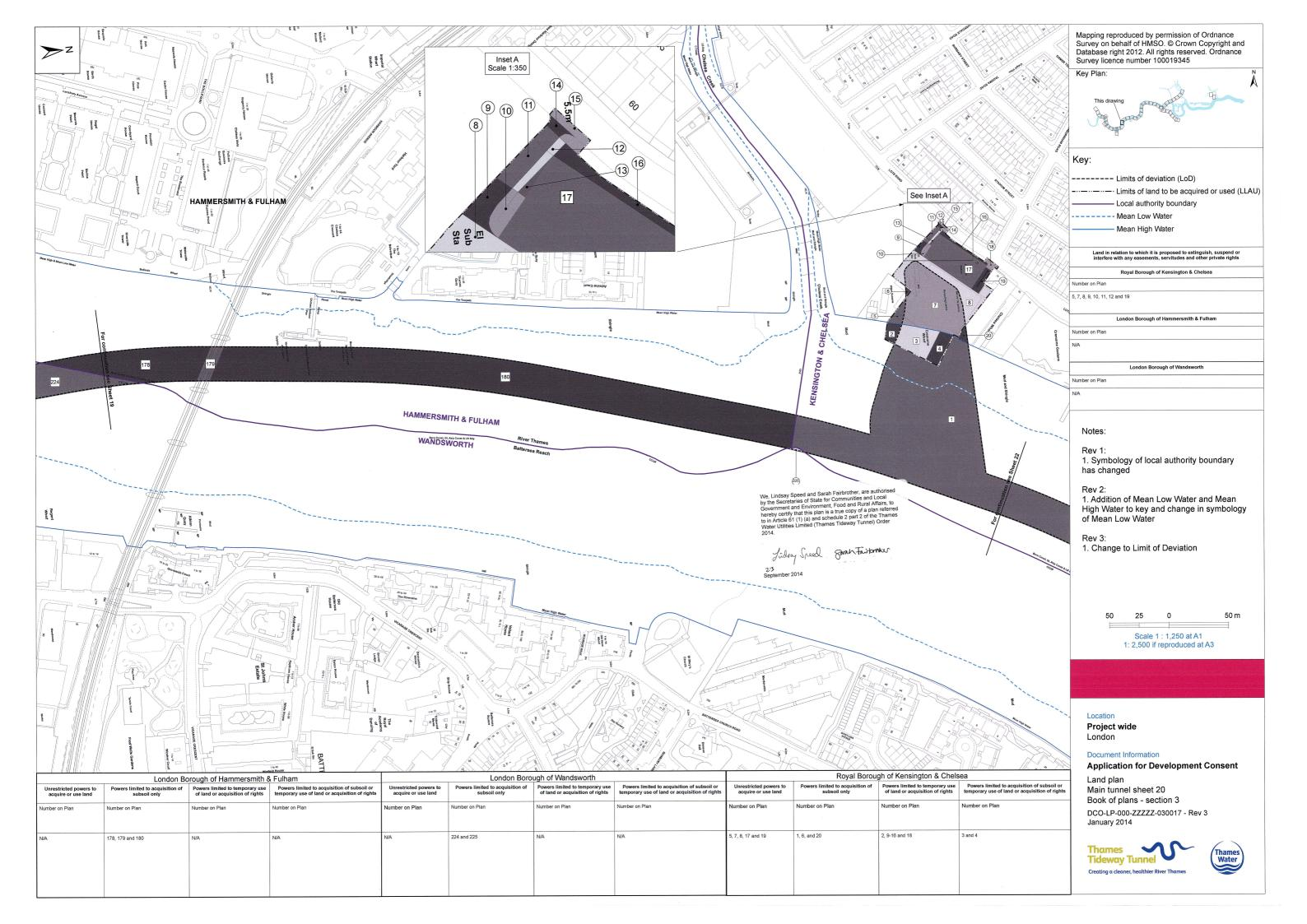


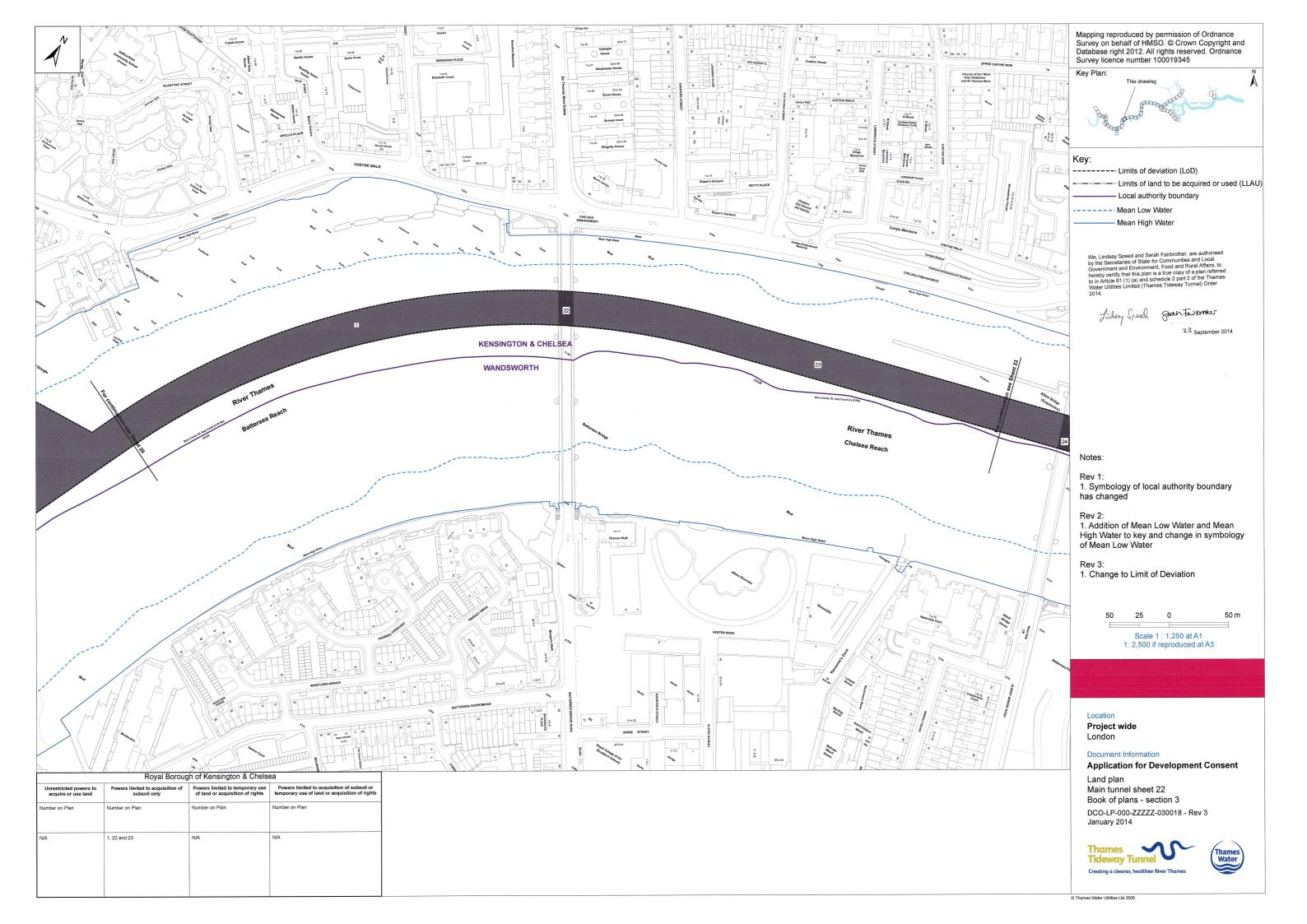


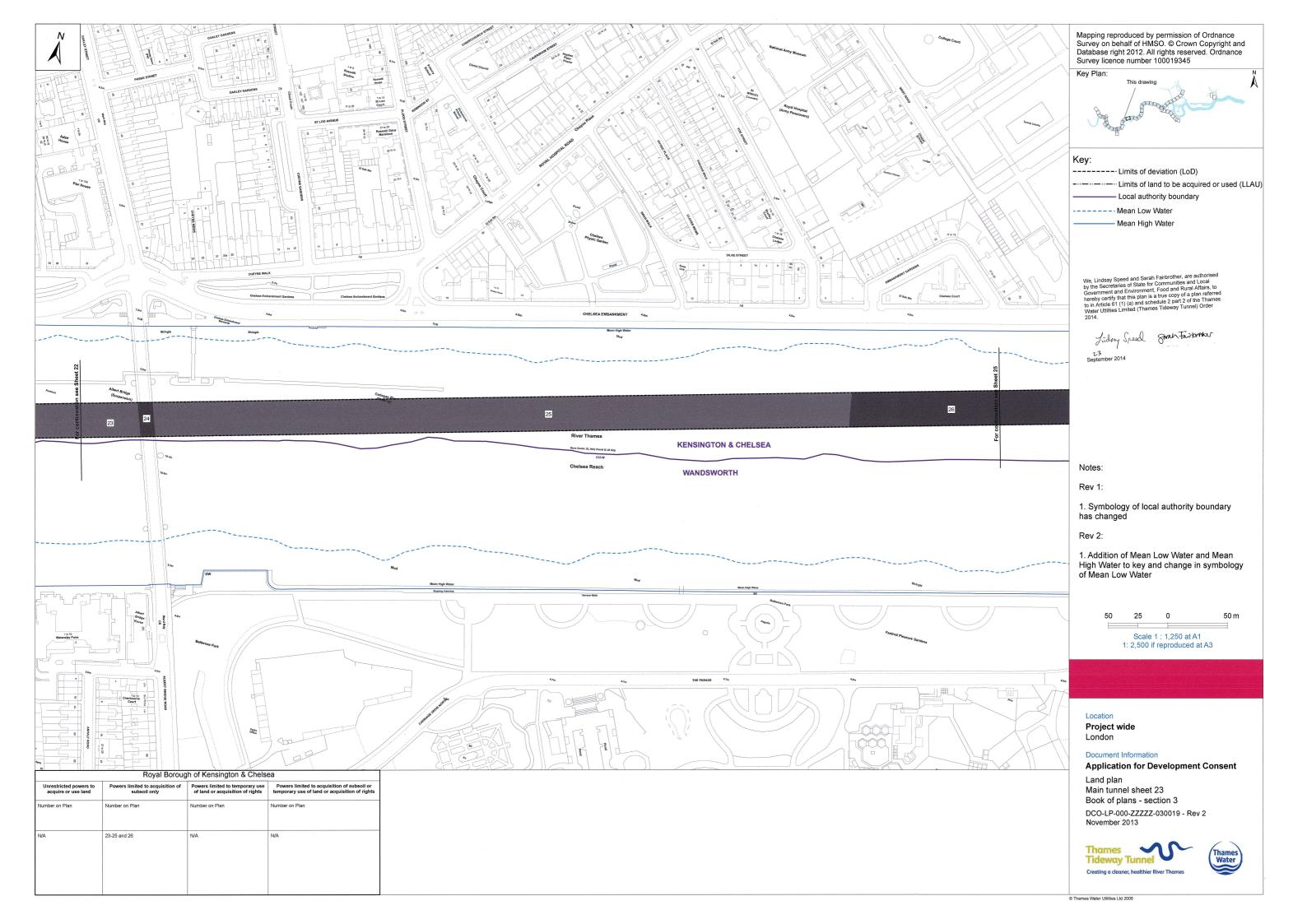


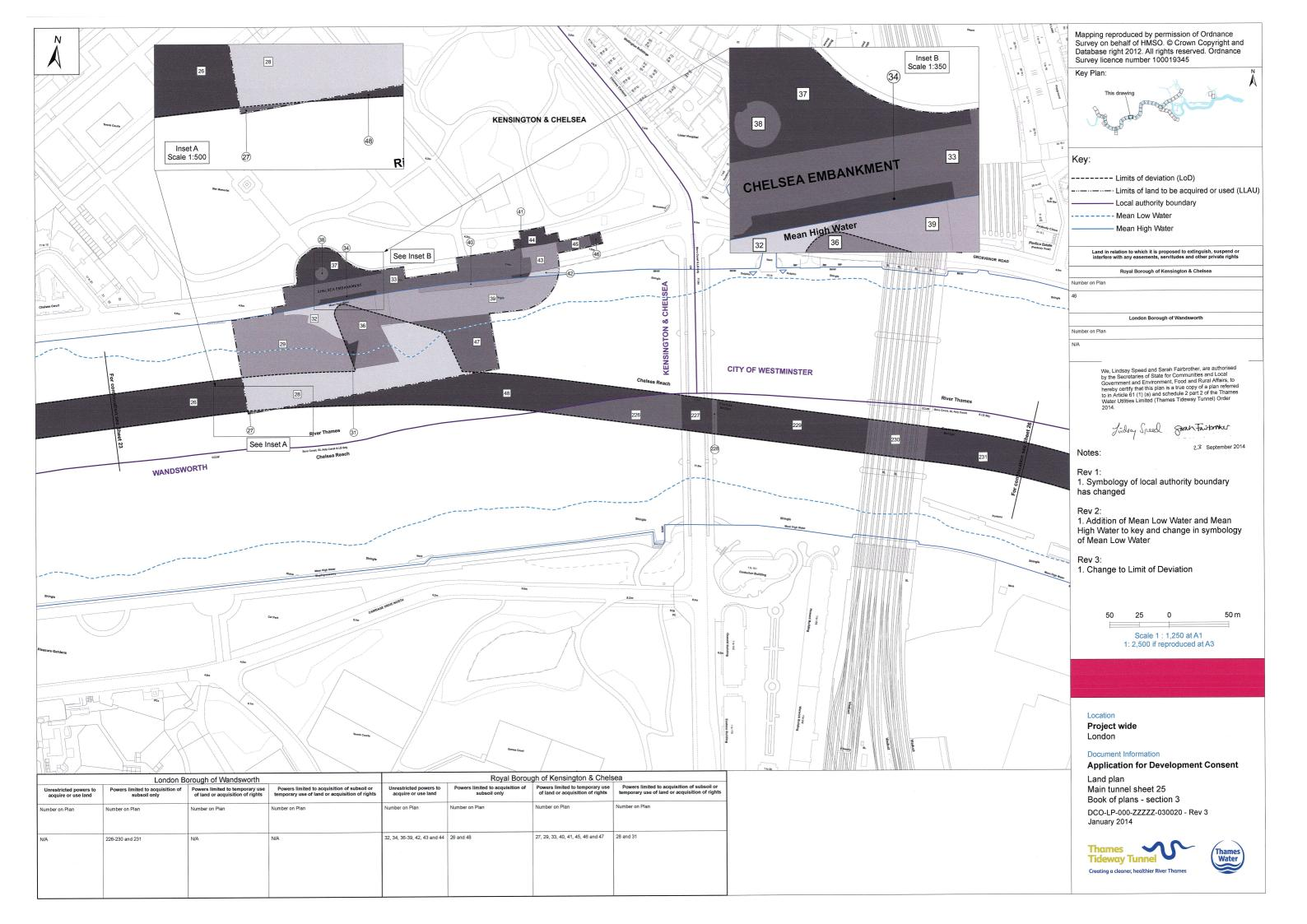


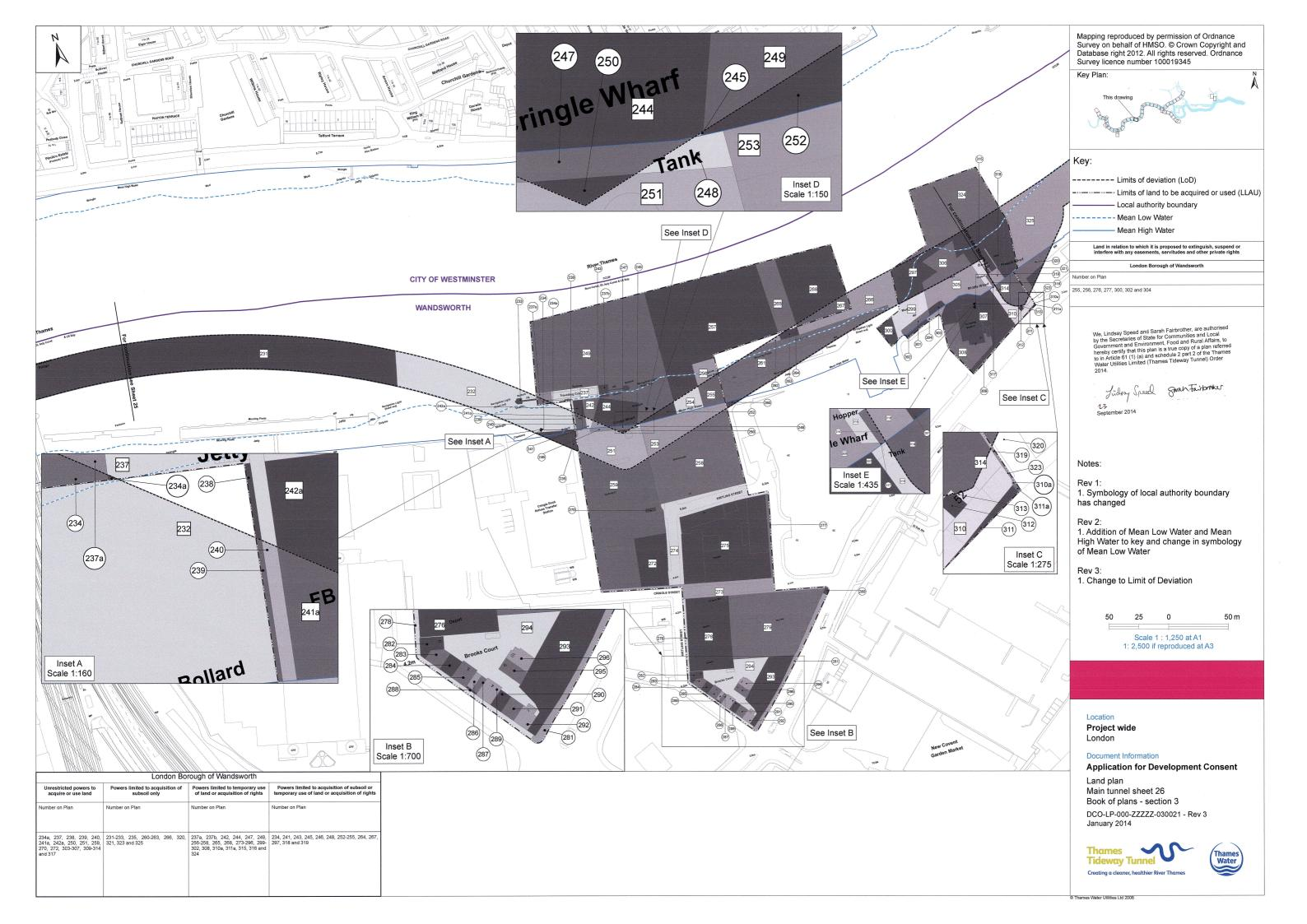


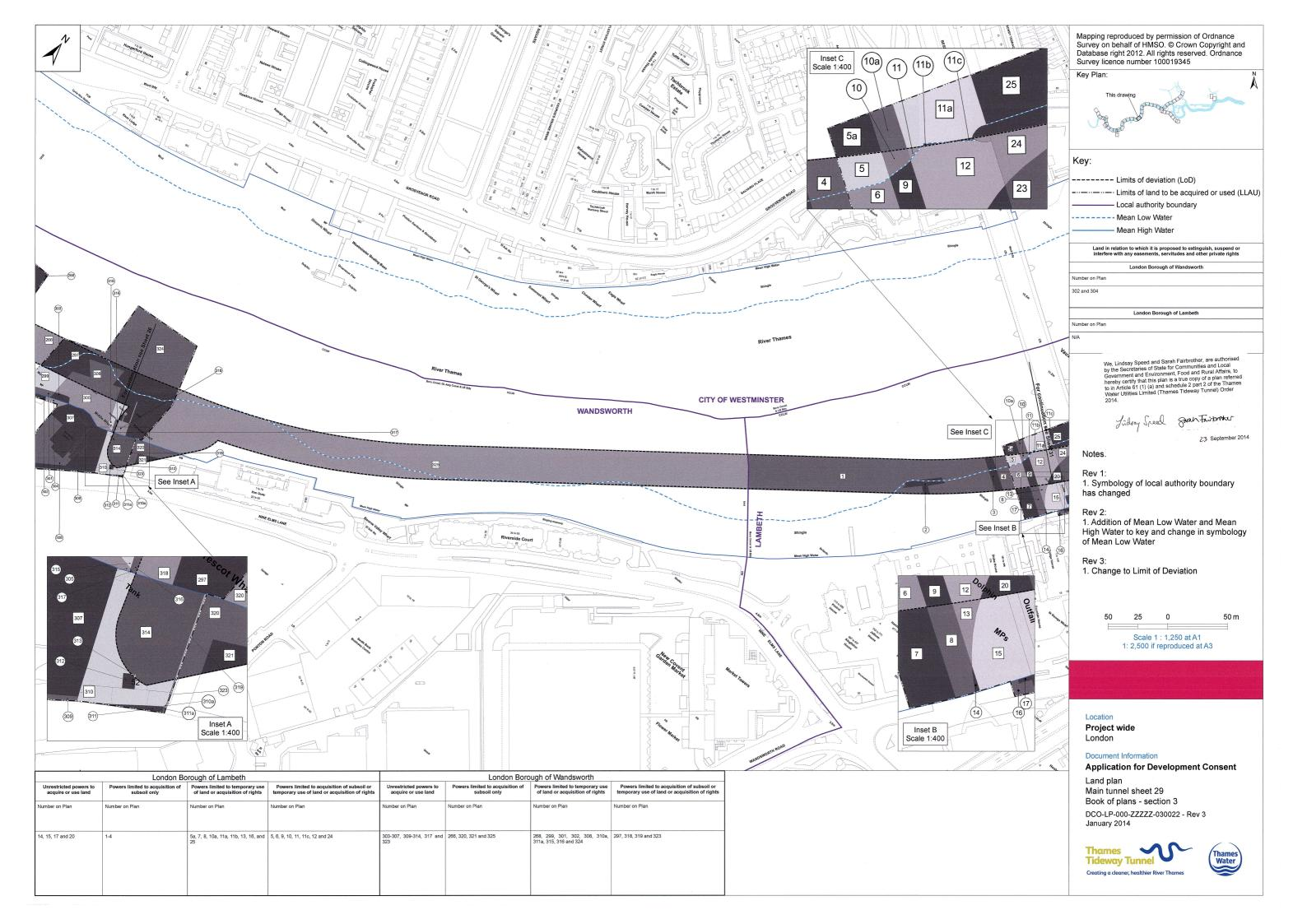


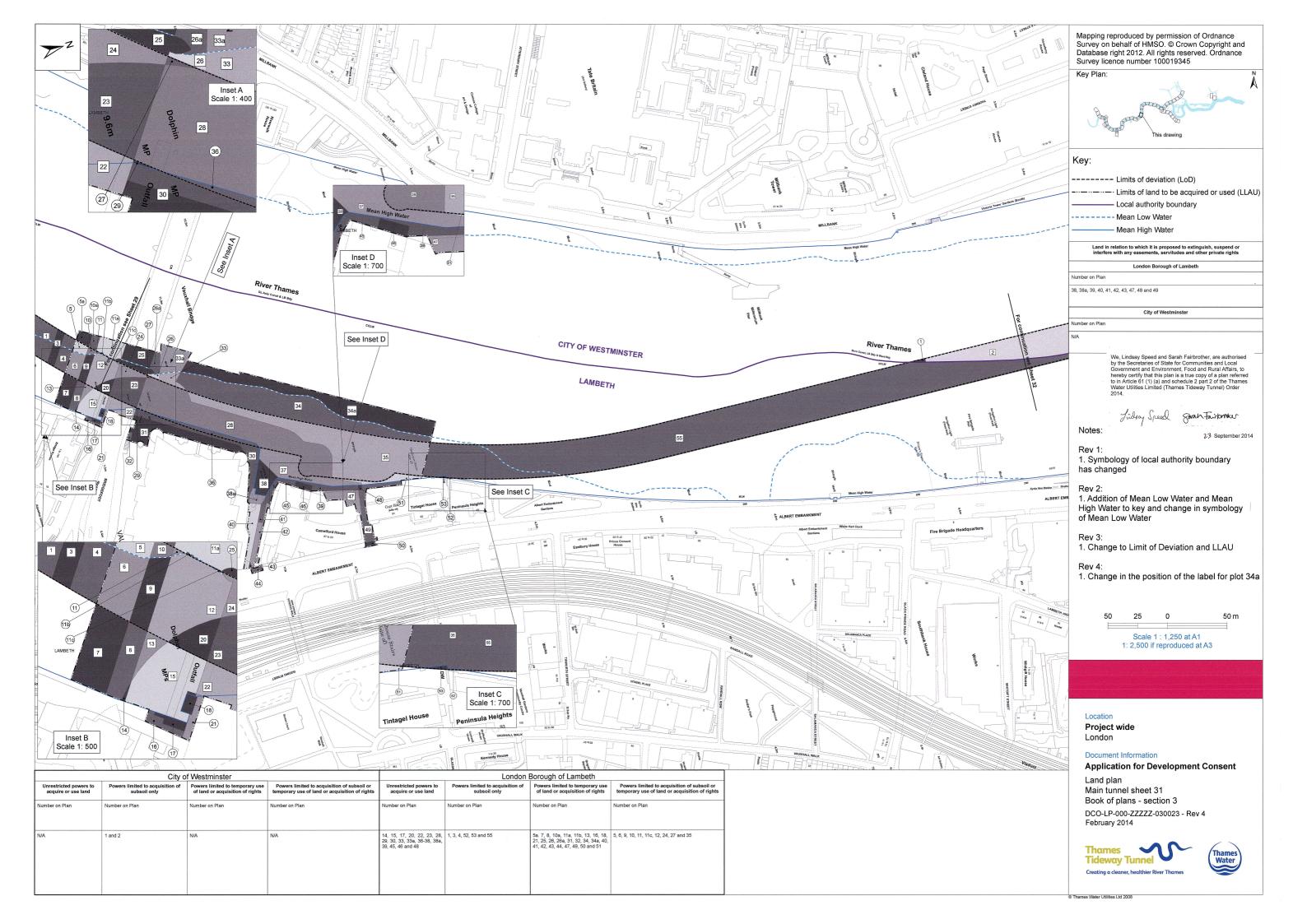




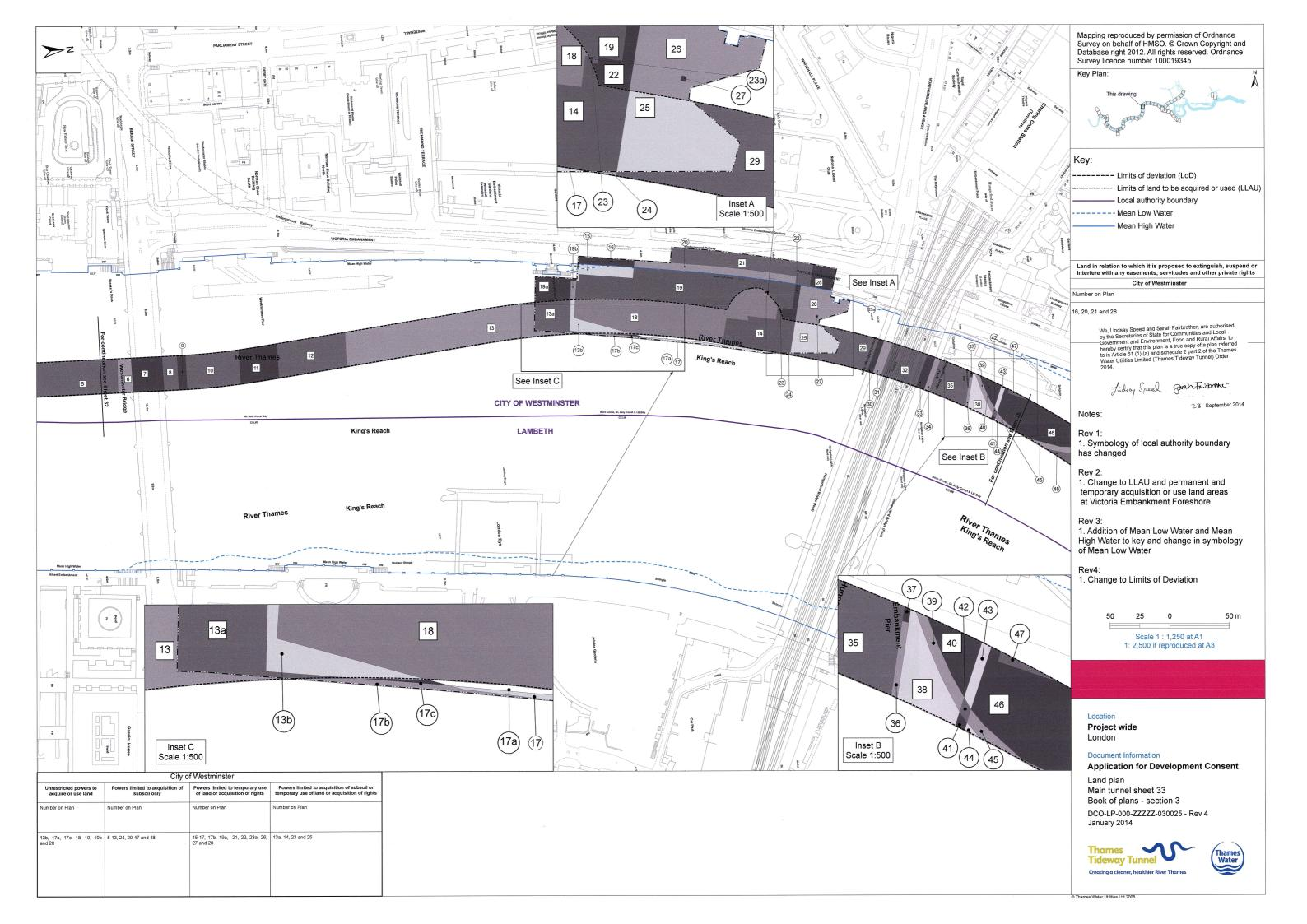


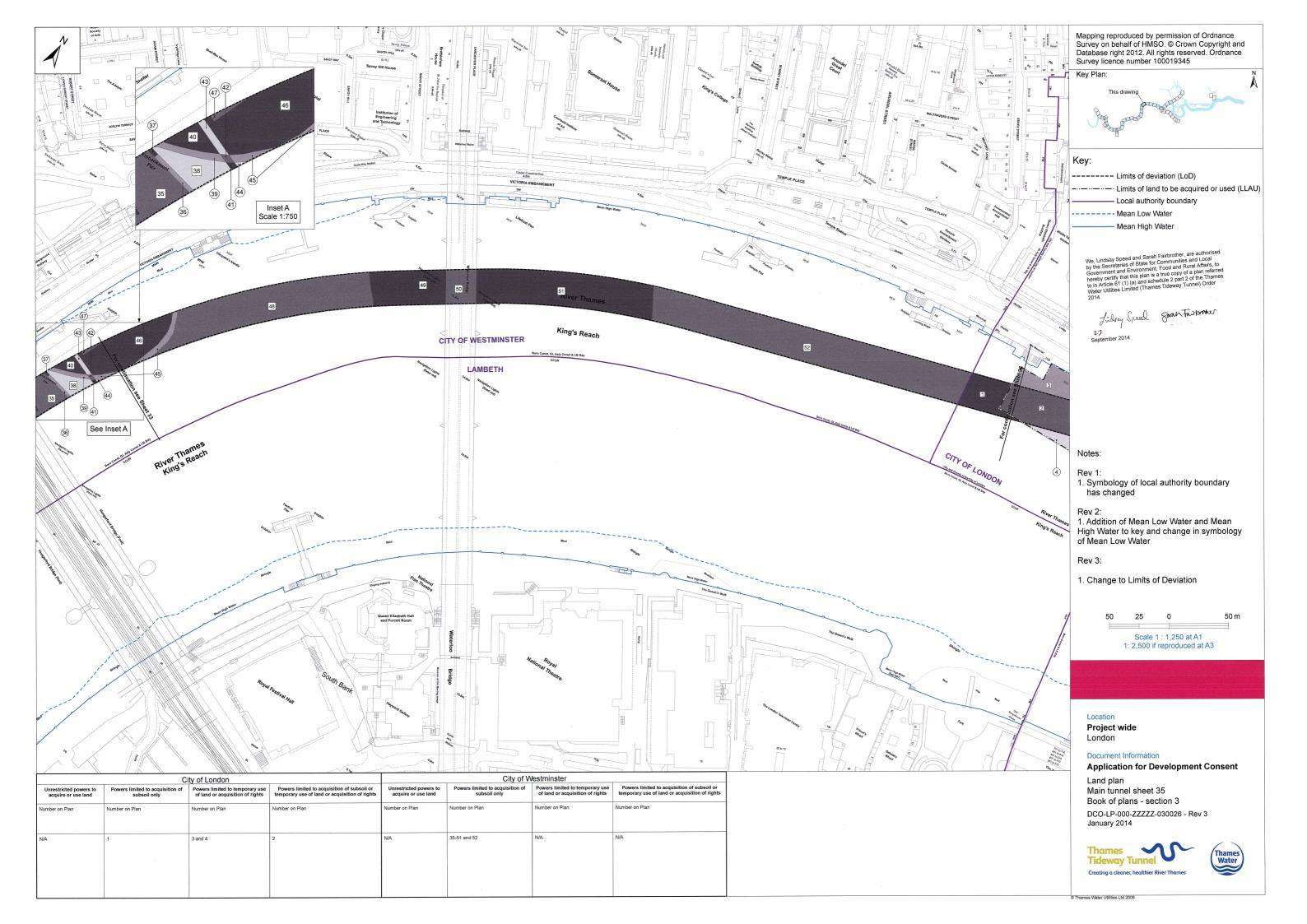


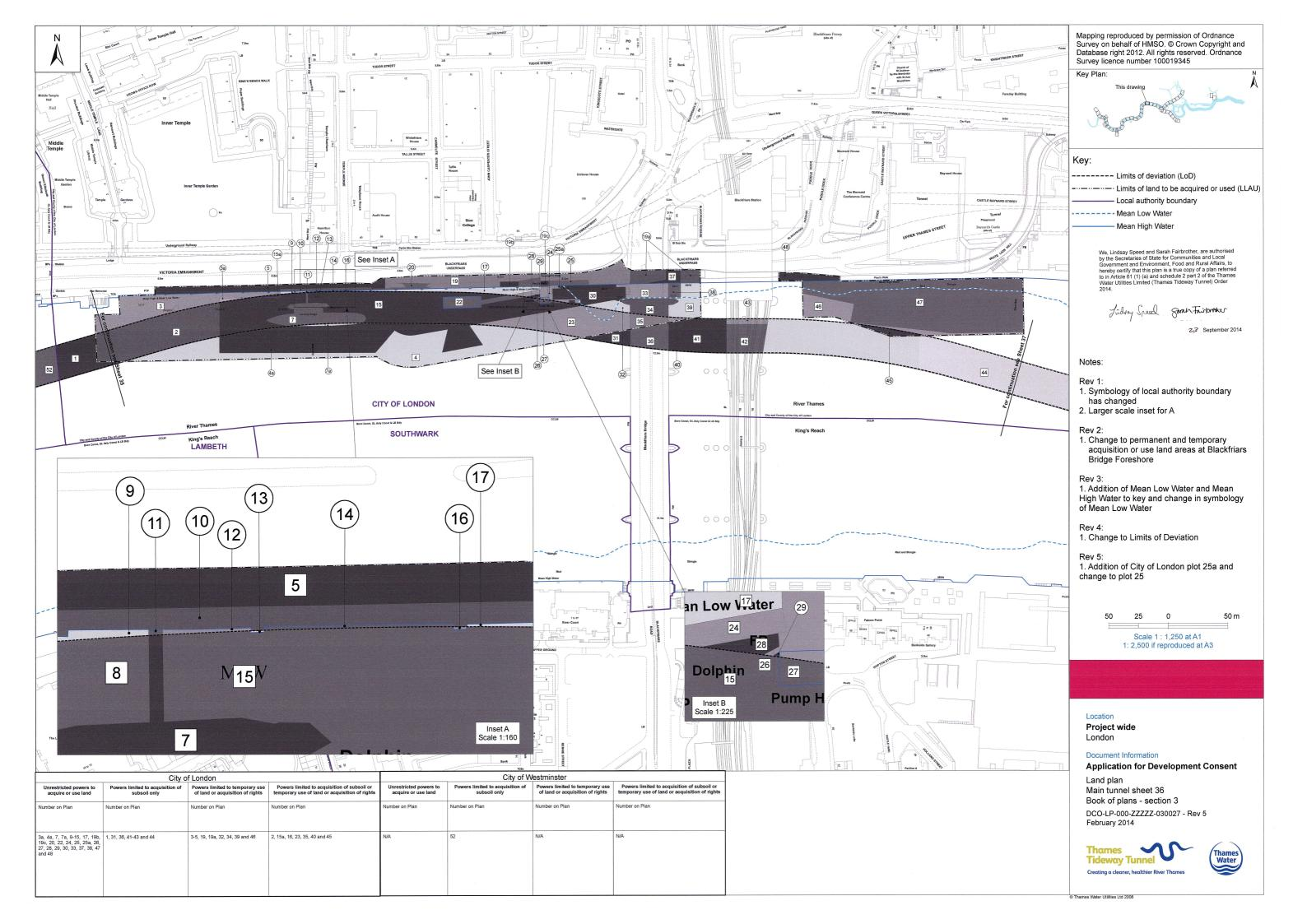


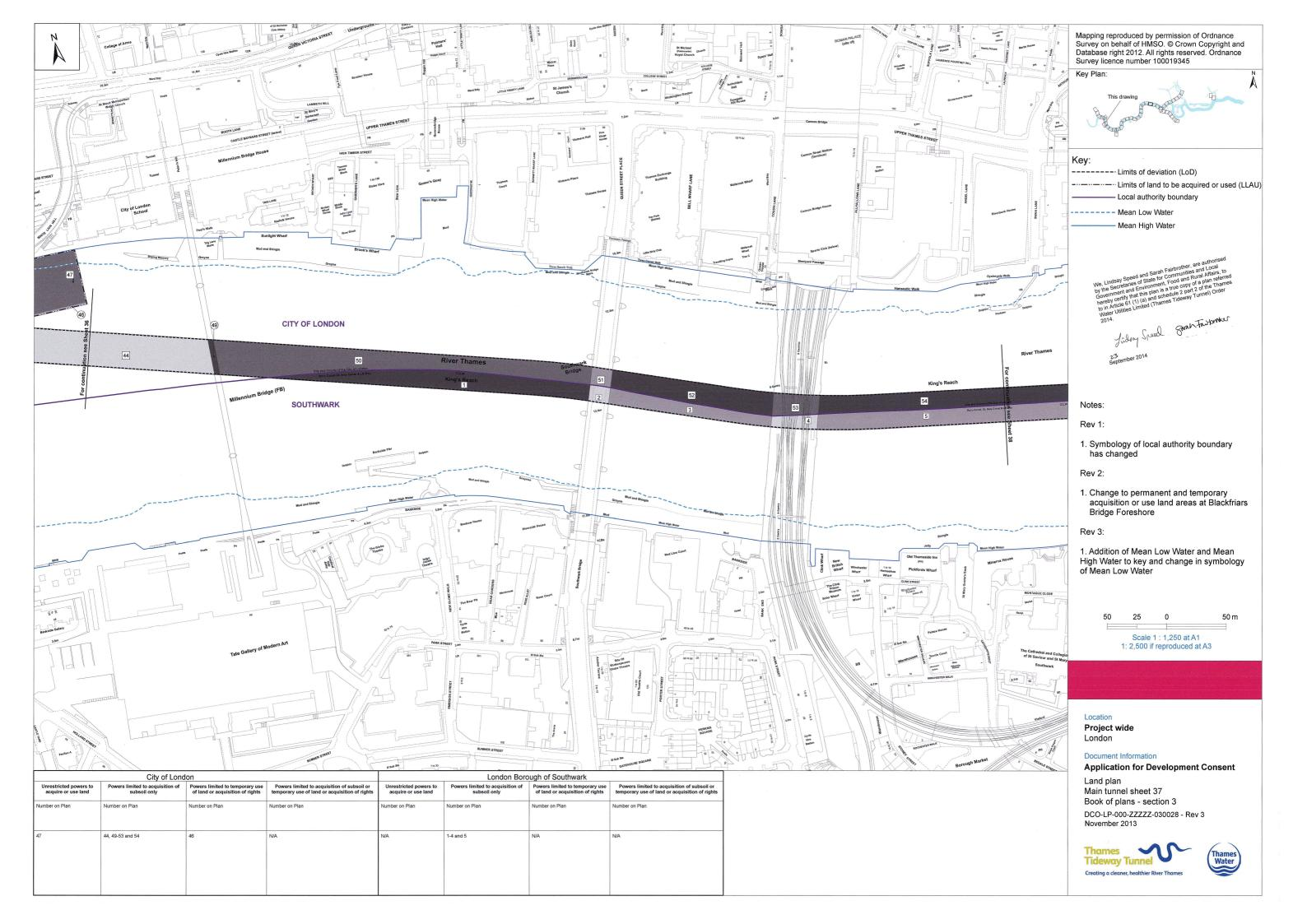


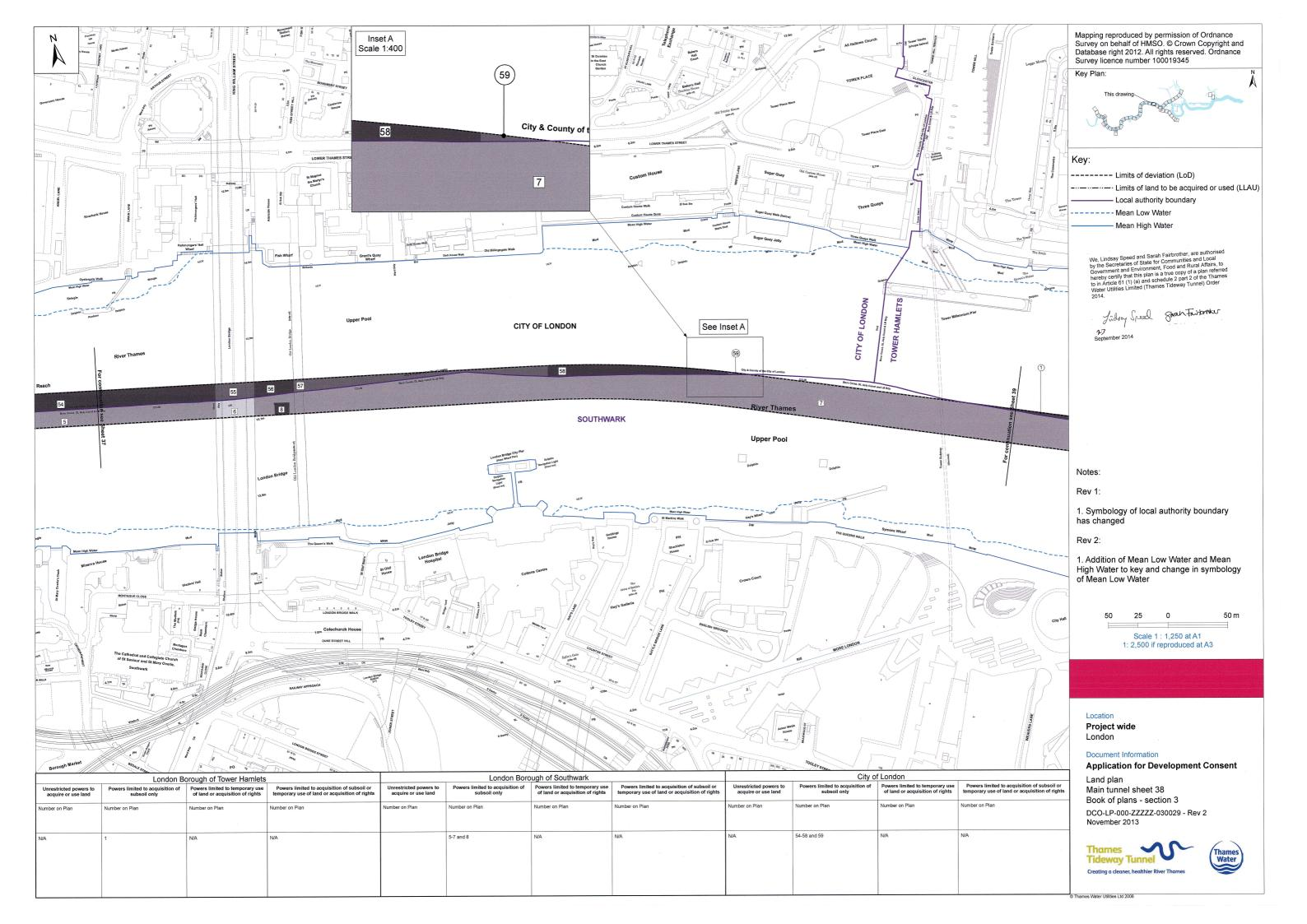


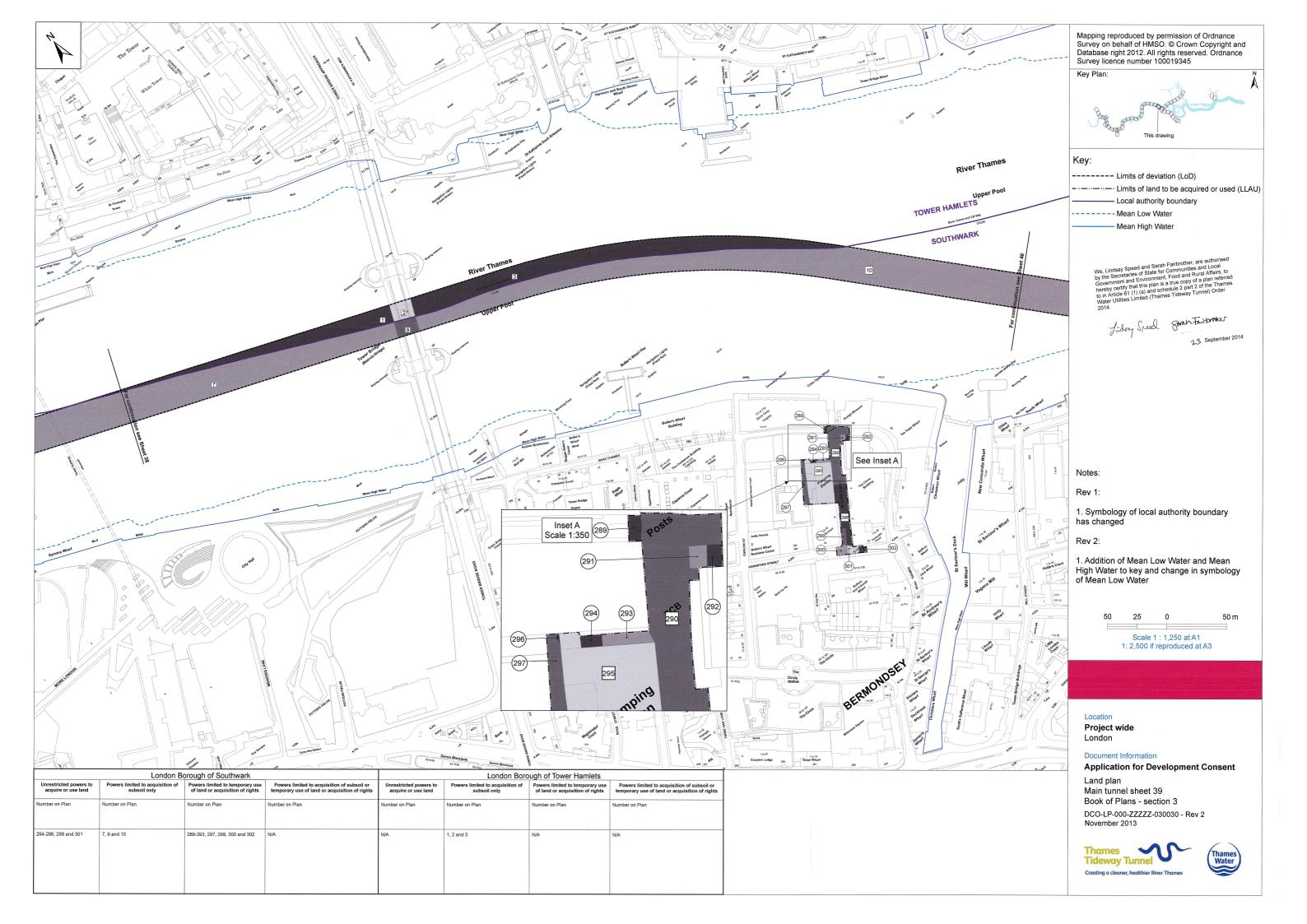


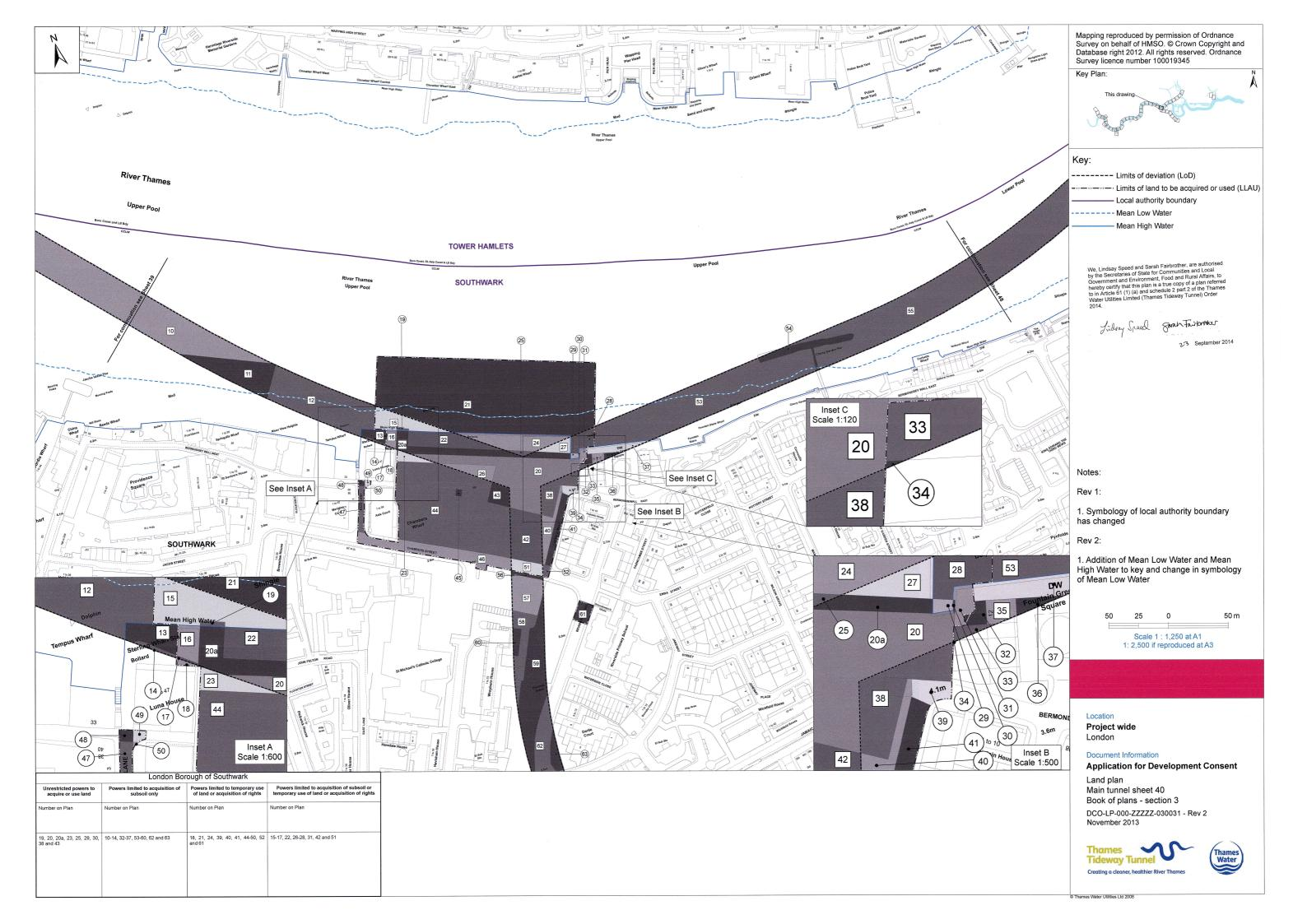


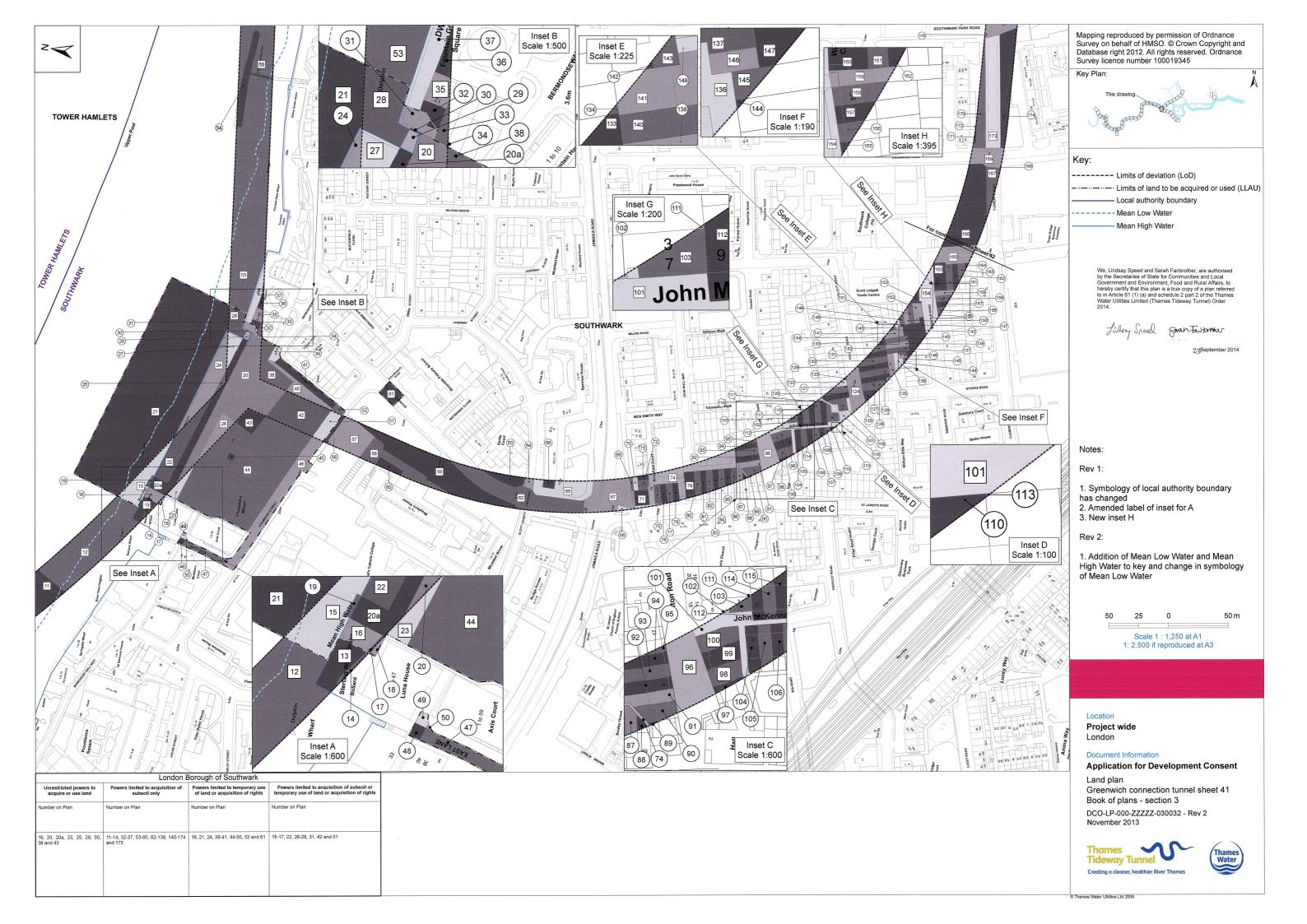


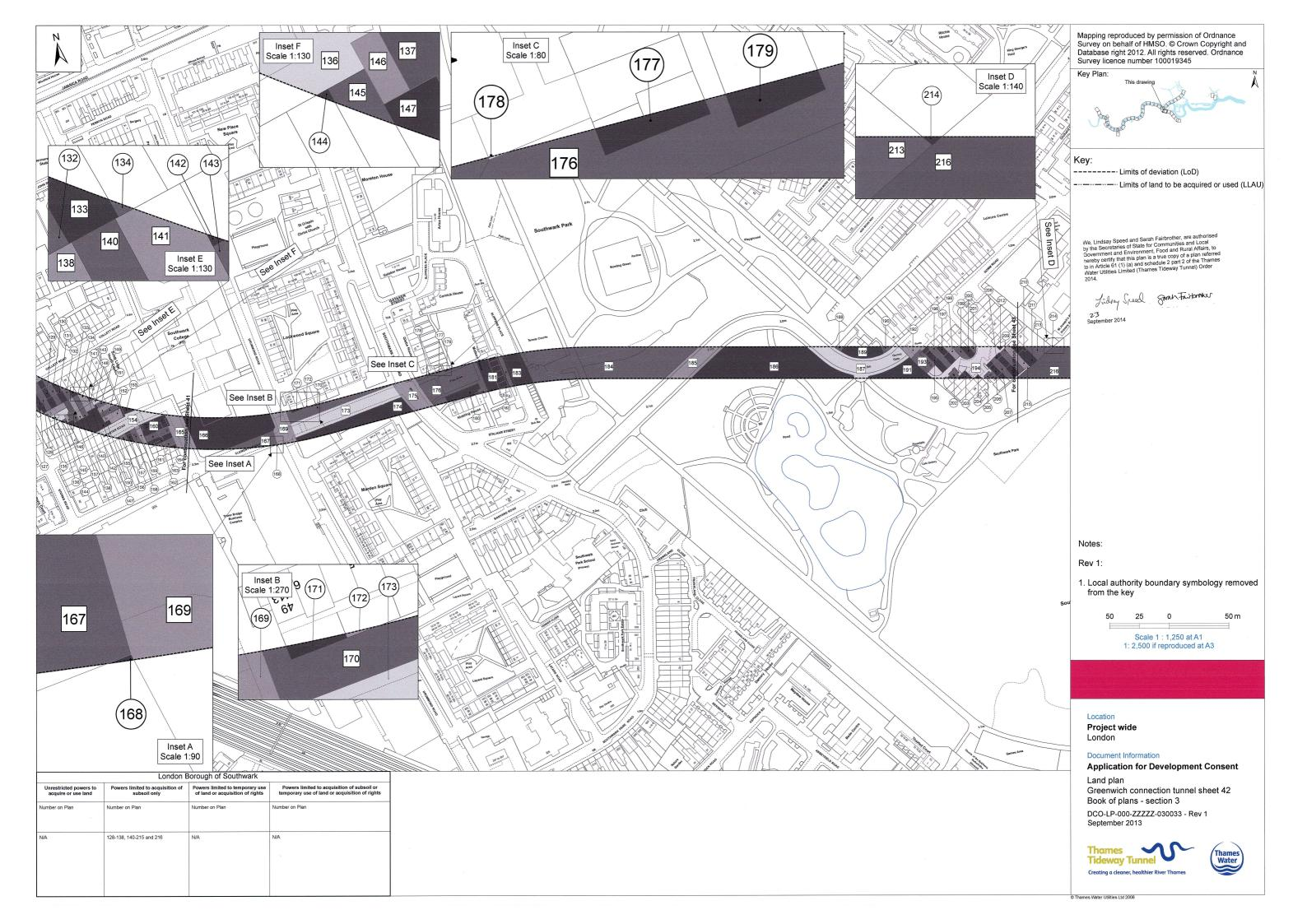


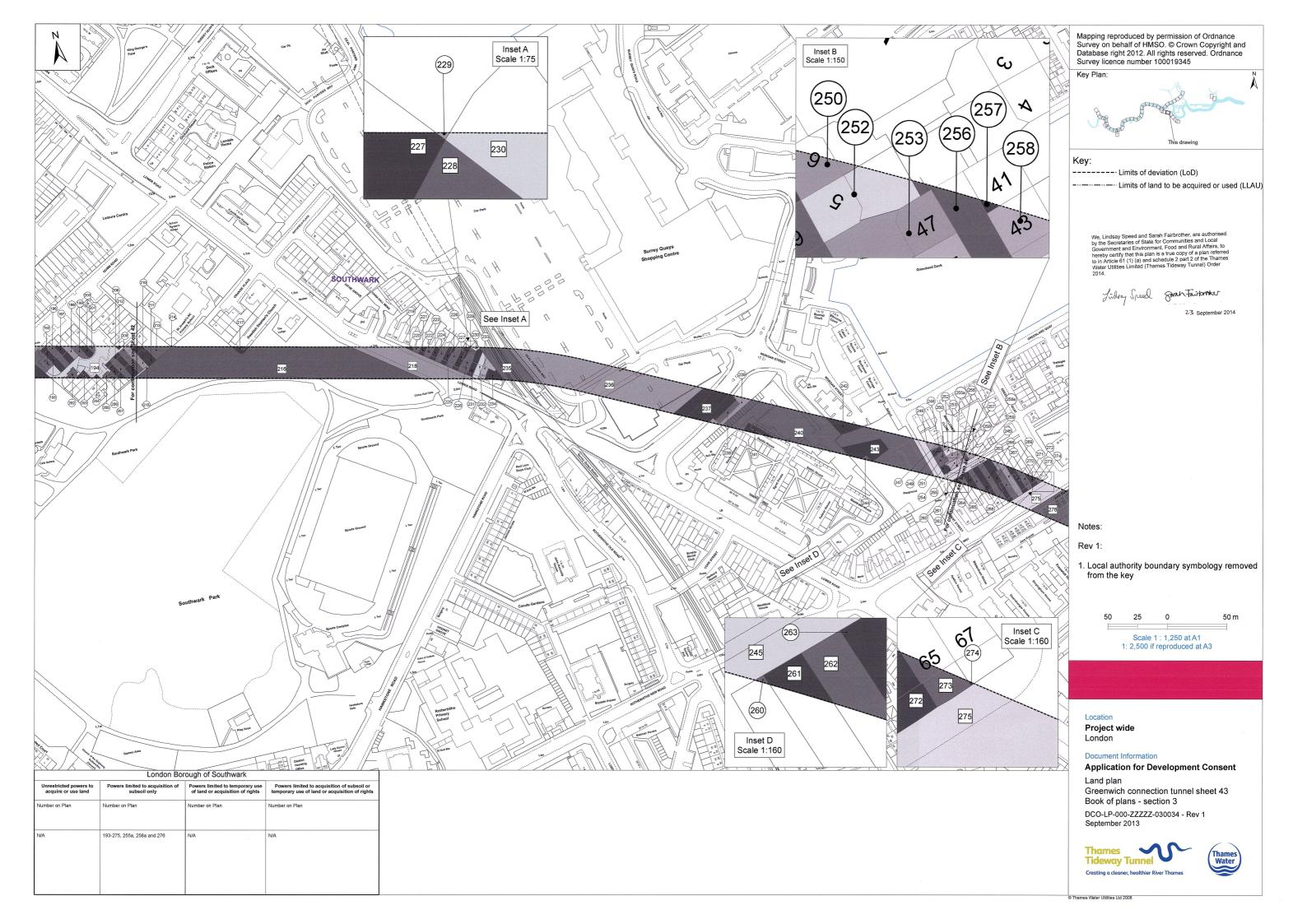


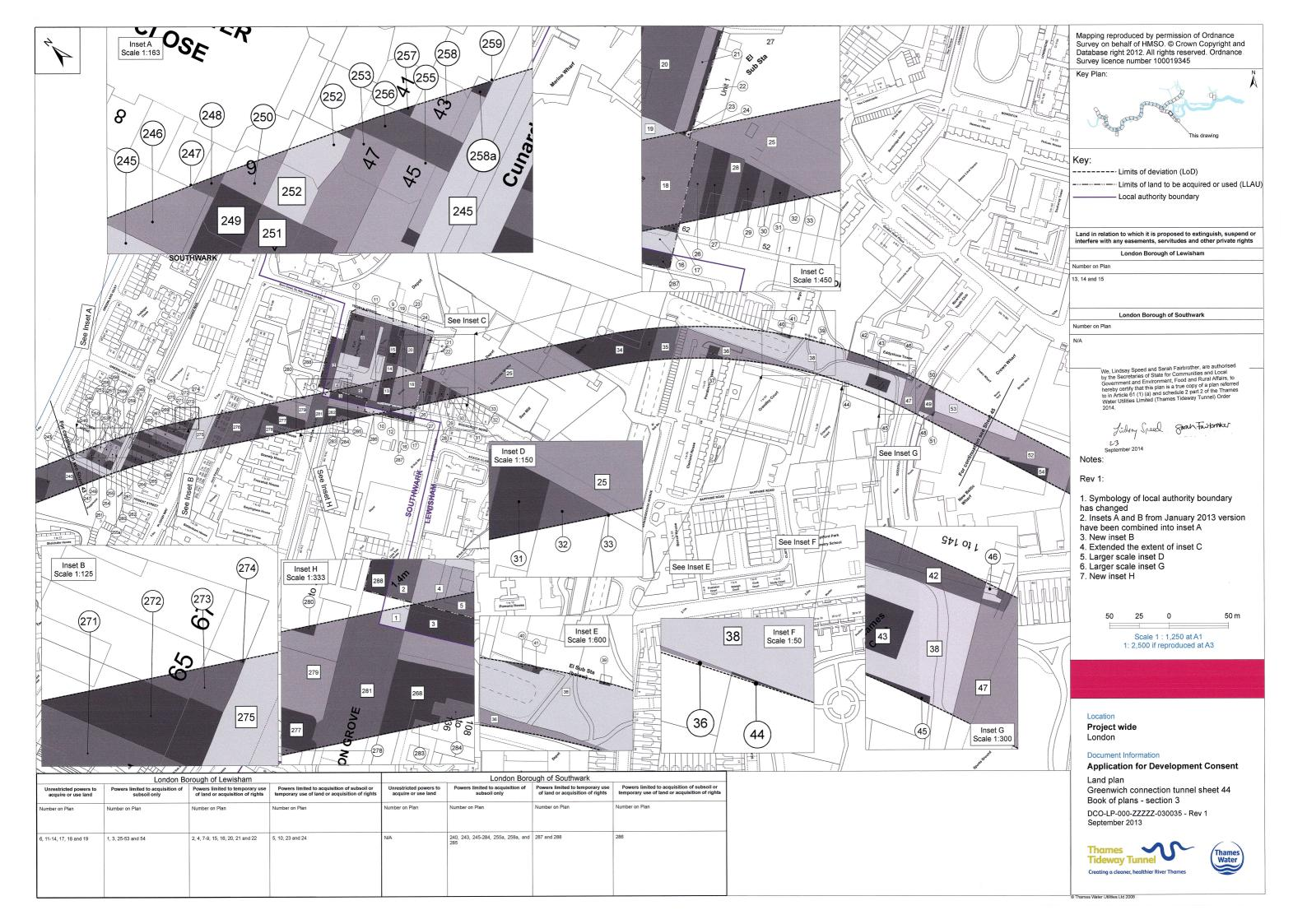


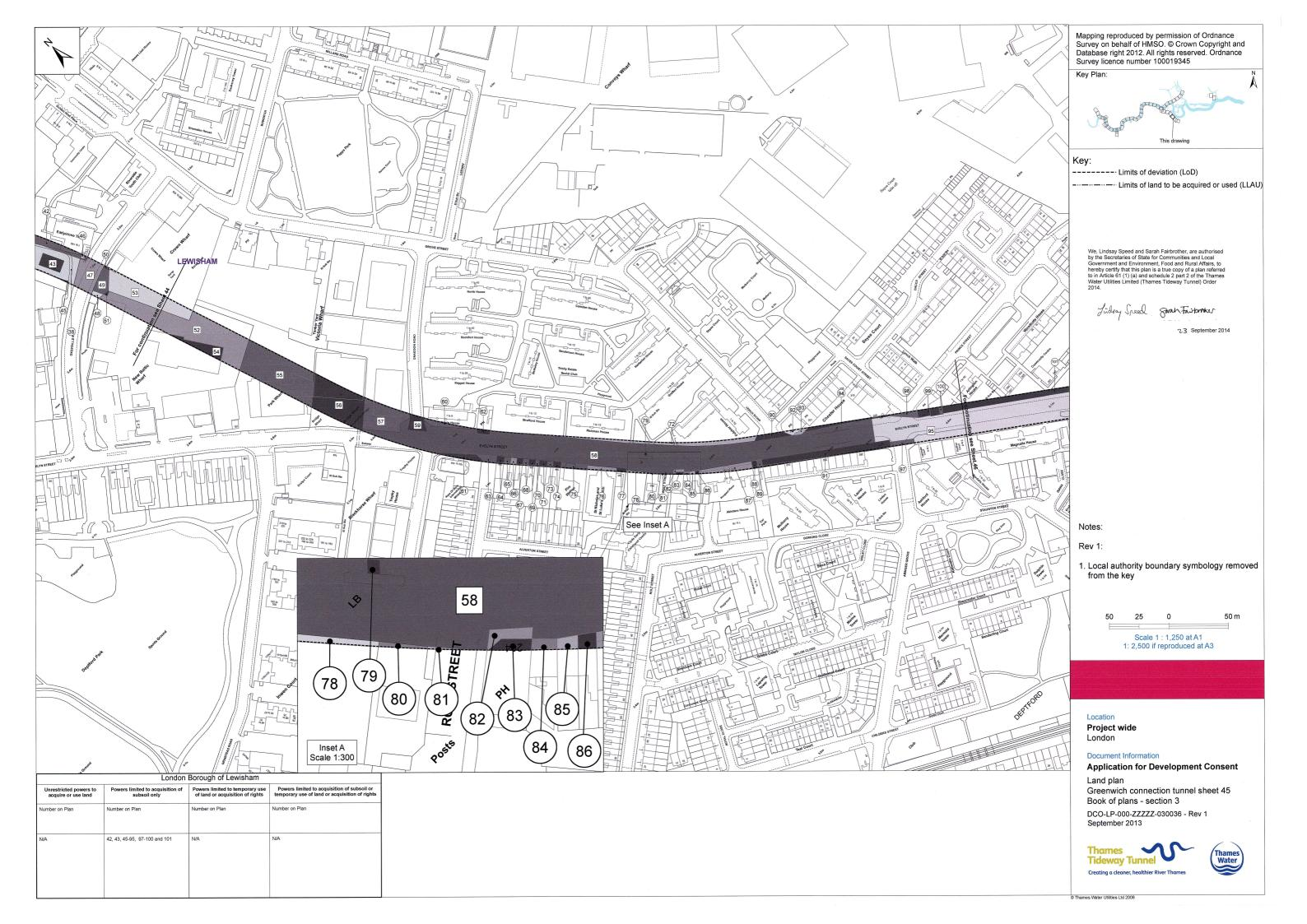












Copyright notice

Copyright © Thames Water Utilities Limited September 2014. All rights reserved.

Any plans, drawings, designs and materials (materials) submitted by Thames Water Utilities Limited (Thames Water) as part of this application for Development Consent to the Planning Inspectorate are protected by copyright. You may only use this material (including making copies of it) in order to (a) inspect those plans, drawings, designs and materials at a more convenient time or place; or (b) to facilitate the exercise of a right to participate in the pre-examination or examination stages of the application which is available under the Planning Act 2008 and related regulations. Use for any other purpose is prohibited and further copies must not be made without the prior written consent of Thames Water.

Thames Water Utilities Limited

Clearwater Court, Vastern Road, Reading RG1 8DB

The Thames Water logo and Thames Tideway Tunnel logo are © Thames Water Utilities Limited. All rights reserved.

