Thames Tideway Tunnel Thames Water Utilities Limited

Application for Development Consent

Application Reference Number: WWO10001

Book of Plans


Doc Ref: **2.08**

Putney Embankment Foreshore

APFP Regulations 2009: Regulation **5(2)(k), (o)**







Application for Development Consent: Book of Plans

List of Volumes

Вох	Volume	Section	Location	Drawing type or site location	
61	1	1	Project-wide drawings	Works plan and sections	
		2	Project-wide drawings	Land acquisition plans	
		3	Project-wide drawings	Land plans	
		4	Project-wide drawings	Crown and special category land plans	
		5	Site drawings	Acton Storm Tanks	
		6	Site drawings	Hammersmith Pumping Station	
	2	7	Site drawings	Barn Elms	
		8	Site drawings	Putney Embankment Foreshore	
		9	Site drawings	Carnwath Road Riverside	
		10	Site drawings	Dormay Street	
	3	11	Site drawings	King George's Park	
		12	Site drawings	Falconbrook Pumping Station	
		13	Site drawings	Cremorne Wharf Depot	
		14	Site drawings	Chelsea Embankment Foreshore	
		15	Site drawings	Kirtling Street	
62	4	16	Site drawings	Heathwall Pumping Station	
		17	Site drawings	Albert Embankment Foreshore	
		18	Site drawings	Victoria Embankment Foreshore	
		19	Site drawings	Blackfriars Bridge Foreshore	
		20	Site drawings	Shad Thames Pumping Station	
	5	21	Site drawings	Chambers Wharf	
		22	Site drawings	Earl Pumping Station	
		23	Site drawings	Deptford Church Street	
		24	Site drawings	Greenwich Pumping Station	
	6	25	Site drawings	King Edward Memorial Park Foreshore	
		26	Site drawings	Bekesbourne Street	
		27	Site drawings	Abbey Mils Pumping Station	
		28	Site drawings	Beckton Sewage Treatment Works.	
		29	Project-wide drawings	Ventilation columns	

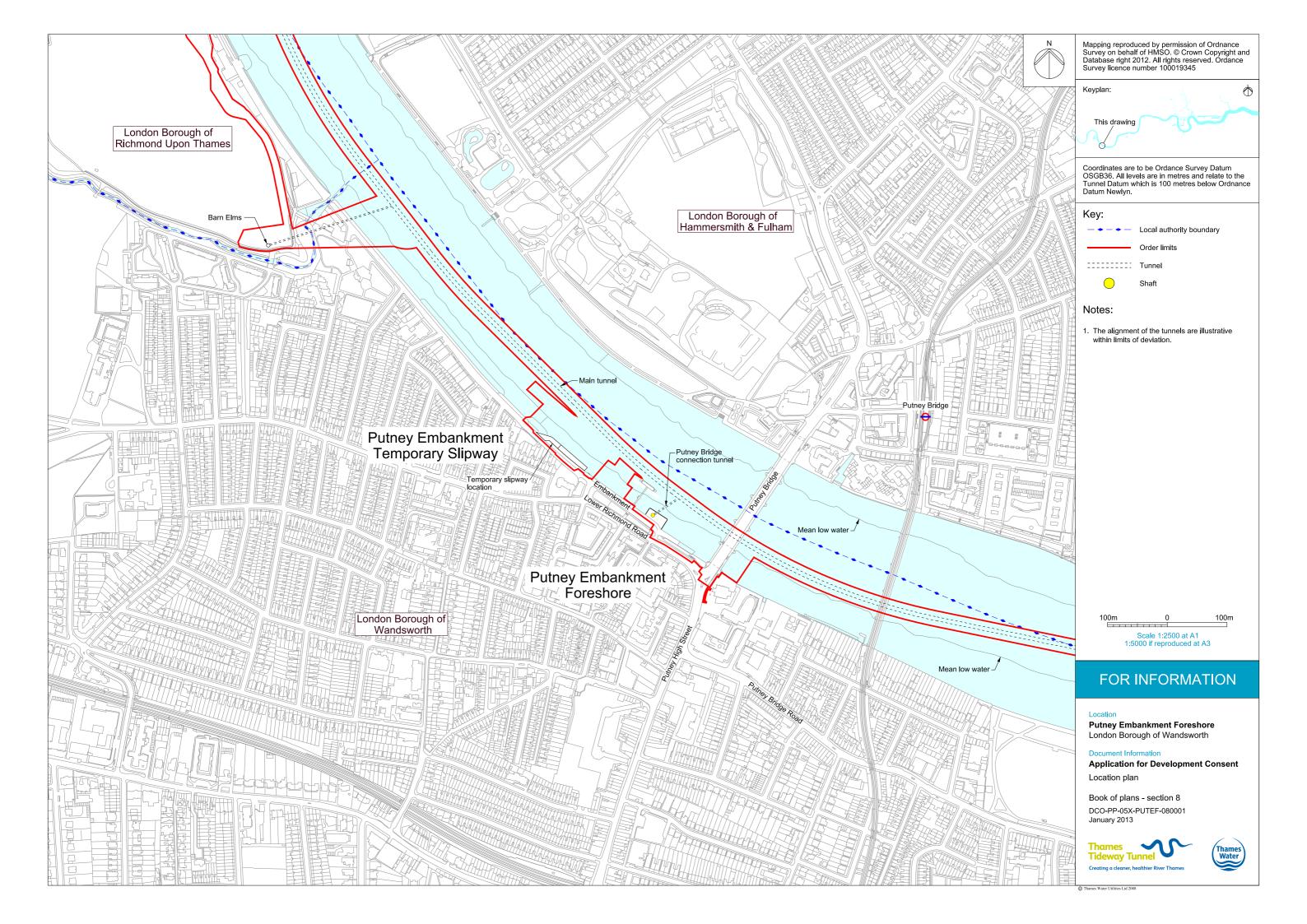
This volume is Volume 2

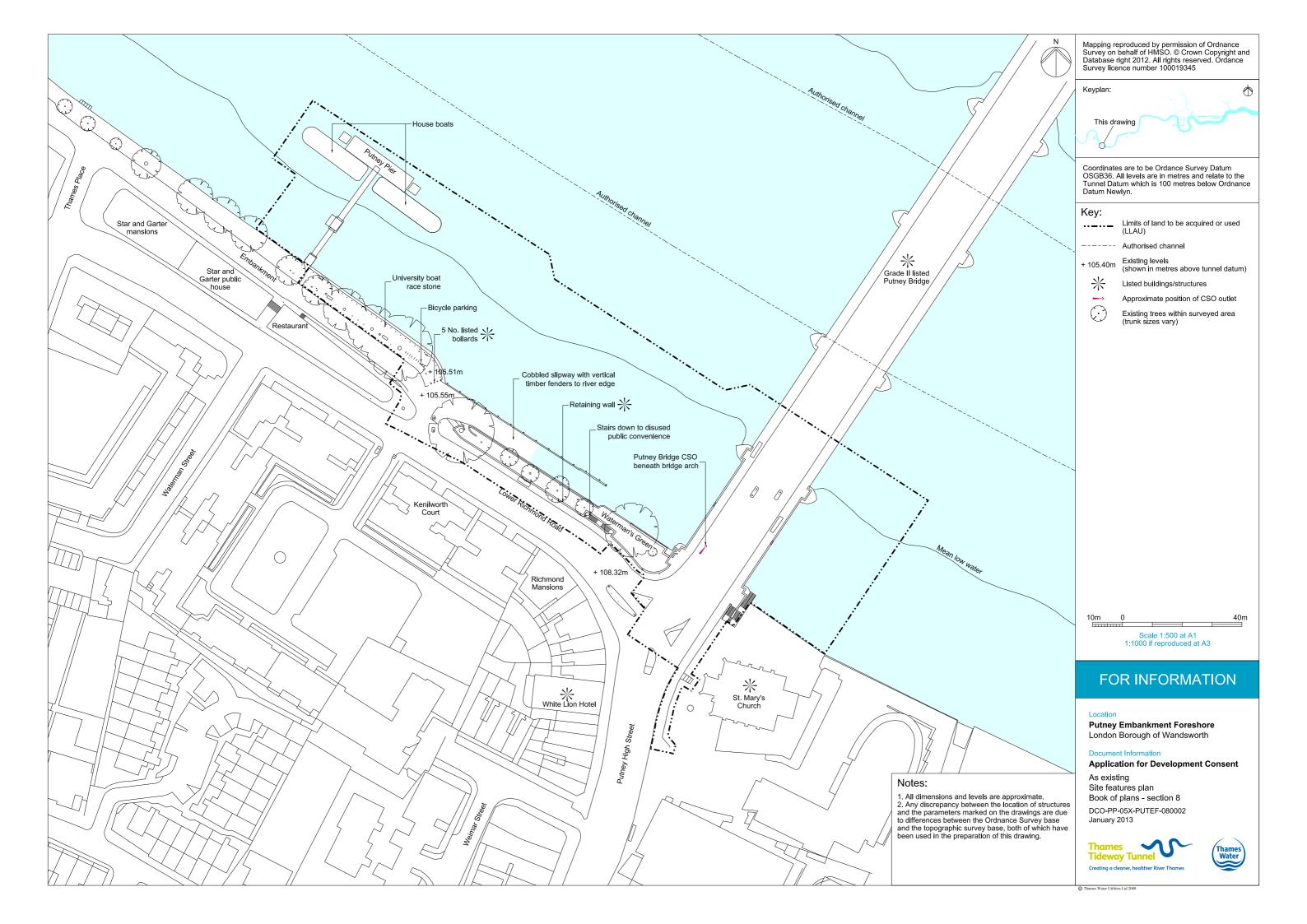
Volume 2

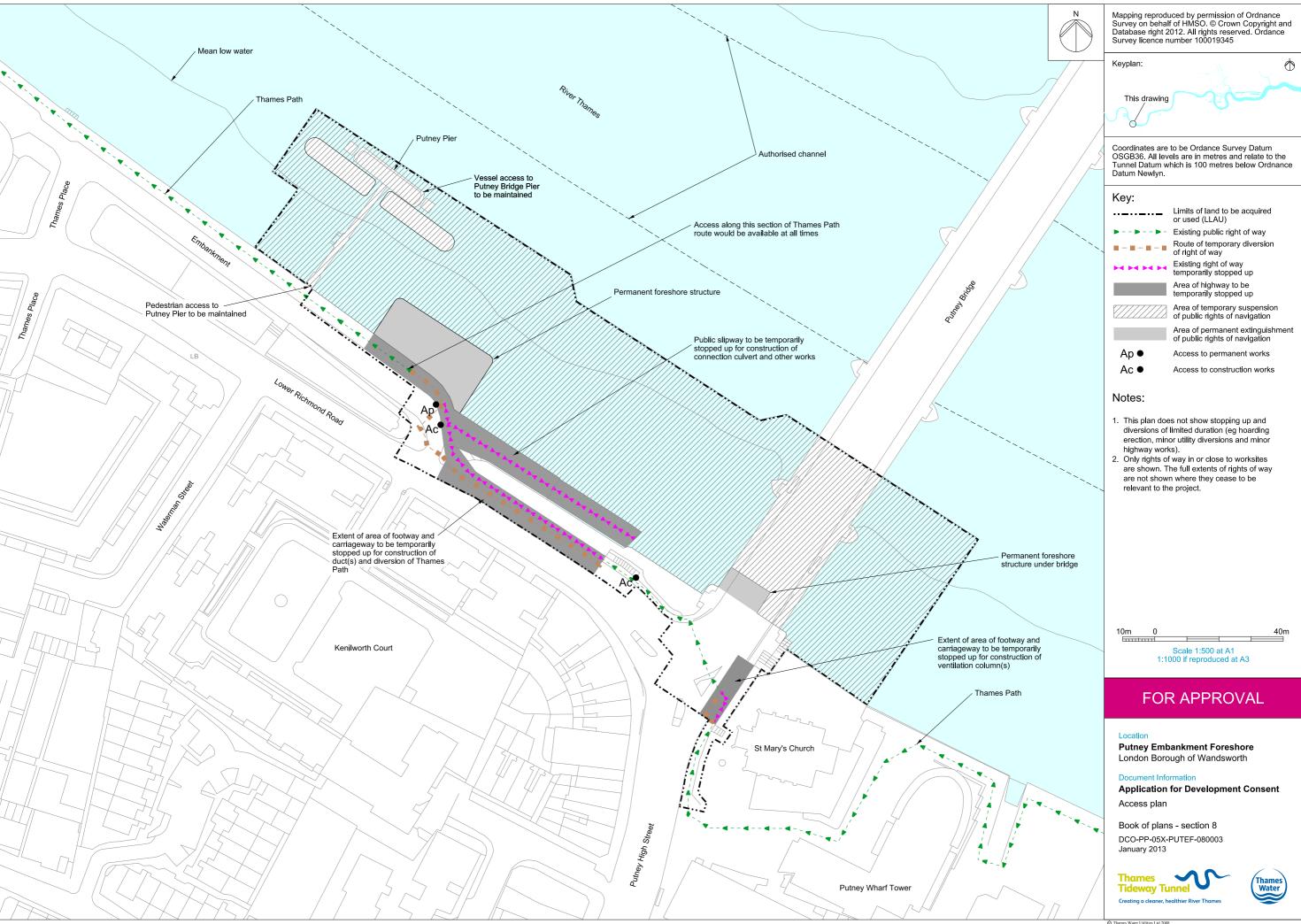
Drawing Title	Sheet No.	Drawing number				
Section 8: Putney Embankment Foreshore						
Location plan		DCO-PP-05X-PUTEF-080001				
As existing site features plan		DCO-PP-05X-PUTEF-080002				
Access plan	1 of 2	DCO-PP-05X-PUTEF-080003				
Access plan	2 of 2	DCO-PP-05X-PUTEF-080004				
Demolition and site clearance	1 of 3	DCO-PP-05X-PUTEF-080005				
Demolition and site clearance	2 of 3	DCO-PP-05X-PUTEF-080006				
Demolition and site clearance	3 of 3	DCO-PP-05X-PUTEF-080007				
Site works parameter plan		DCO-PP-05X-PUTEF-080008				
Site works parameter key plan		DCO-PP-05X-PUTEF-080009				
Permanent works layout	1 of 2	DCO-PP-05X-PUTEF-080010				
Permanent works layout	2 of 2	DCO-PP-05X-PUTEF-080011				
Temporary slipway layout		DCO-PP-05X-PUTEF-080012				
Proposed landscape plan	1 of 2	DCO-PP-05X-PUTEF-080013				
Proposed landscape plan	2 of 2	DCO-PP-05X-PUTEF-080014				
Section AA	1 of 2	DCO-PP-05X-PUTEF-080015				
Section AA	2 of 2	DCO-PP-05X-PUTEF-080016				
Section BB		DCO-PP-05X-PUTEF-080017				
As existing and proposed river elevation	1 of 2	DCO-PP-05X-PUTEF-080018				
As existing and proposed river elevation	2 of 2	DCO-PP-05X-PUTEF-080019				
As existing and proposed west elevation	Sheet 1	DCO-PP-05X-PUTEF-080020				
As existing and proposed east elevation		DCO-PP-05X-PUTEF-080021				
As existing and proposed south elevation		DCO-PP-05X-PUTEF-080022				
As existing and proposed foreshore structure west elevation		DCO-PP-05X-PUTEF-080023				
As existing listed structure interface - kiosk		DCO-PP-05X-PUTEF-080024				
Proposed listed structure interface - kiosk		DCO-PP-05X-PUTEF-080025				
Foreshore kiosk design intent		DCO-PP-05X-PUTEF-080026				
Listed structure interface - interception chamber		DCO-PP-05X-PUTEF-080027				
Typical river wall design intent * Schedules of associated highway works are lo		DCO-PP-05X-PUTEF-080028				

^{*} Schedules of associated highway works are located in the *Transport Assessment*

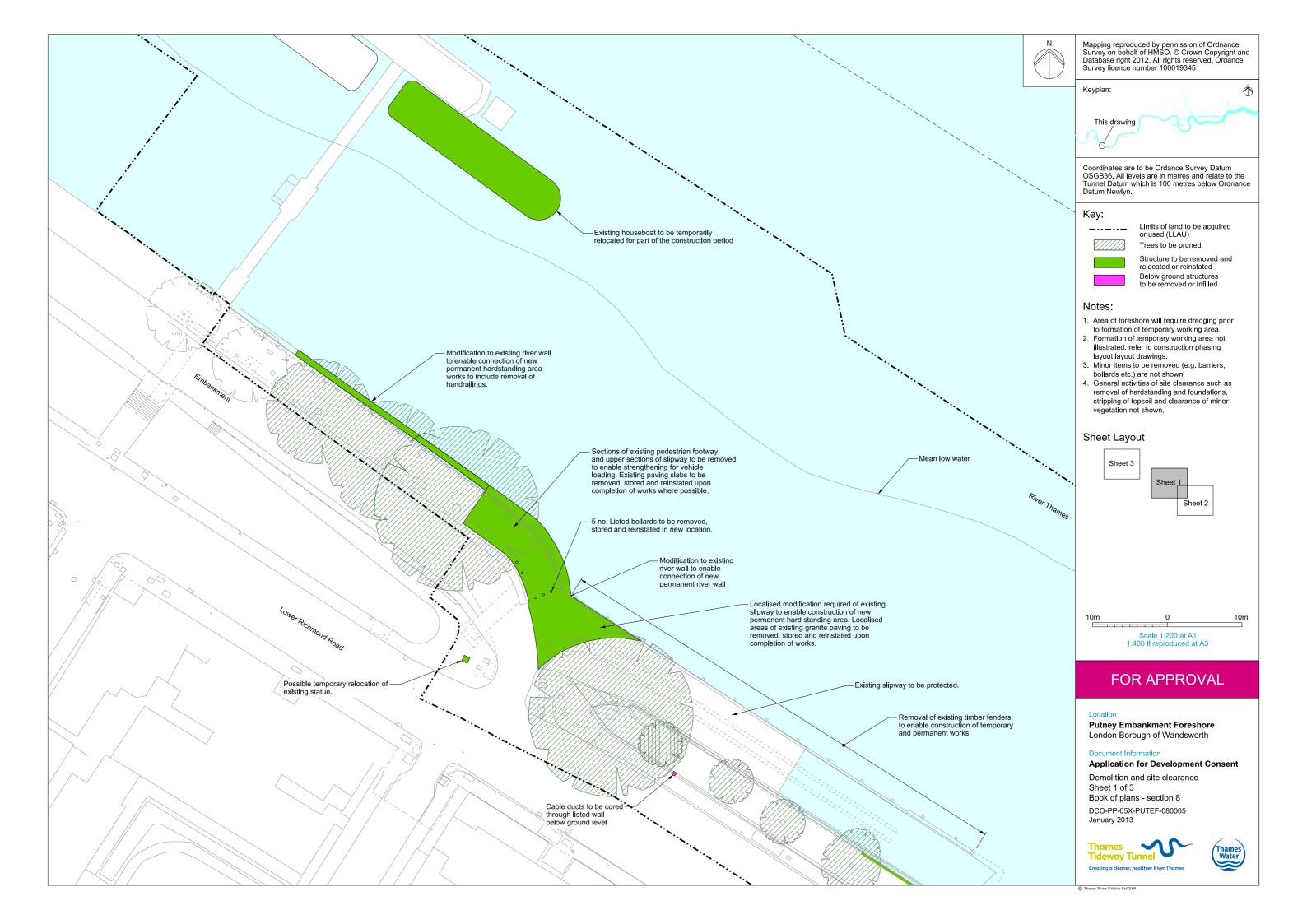
Drawing Title	Sheet No.	Drawing number					
Section 8 (continued): Putney Embankment Foreshore							
Existing and proposed listed bollard location plan		DCO-PP-05X-PUTEF-080029					
Construction phases - phase 1 Site setup		DCO-PP-05X-PUTEF-080030					
Construction phases - phase 2 Shaft construction and tunnelling		DCO-PP-05X-PUTEF-080031					
Construction phases - phase 3 Construction of other structures		DCO-PP-05X-PUTEF-080032					
Construction phases - phase 4 Site demobilisation		DCO-PP-05X-PUTEF-080033					
Construction phases - Temporary slipway		DCO-PP-05X-PUTEF-080034					
Highway layout during construction (Area 1)*		DCO-PP-05X-PUTEF-080040					
Highway layout during construction (Area 2)*		DCO-PP-05X-PUTEF-080041					
Highway layout during construction (Area 3)*		DCO-PP-05X-PUTEF-080042					
Permanent highway layout - Area 1 work*		DCO-PP-05X-PUTEF-080043					
Permanent highway layout - Area 2 work*		DCO-PP-05X-PUTEF-080044					
Permanent highway layout - Area 3 work*		DCO-PP-05X-PUTEF-080045					

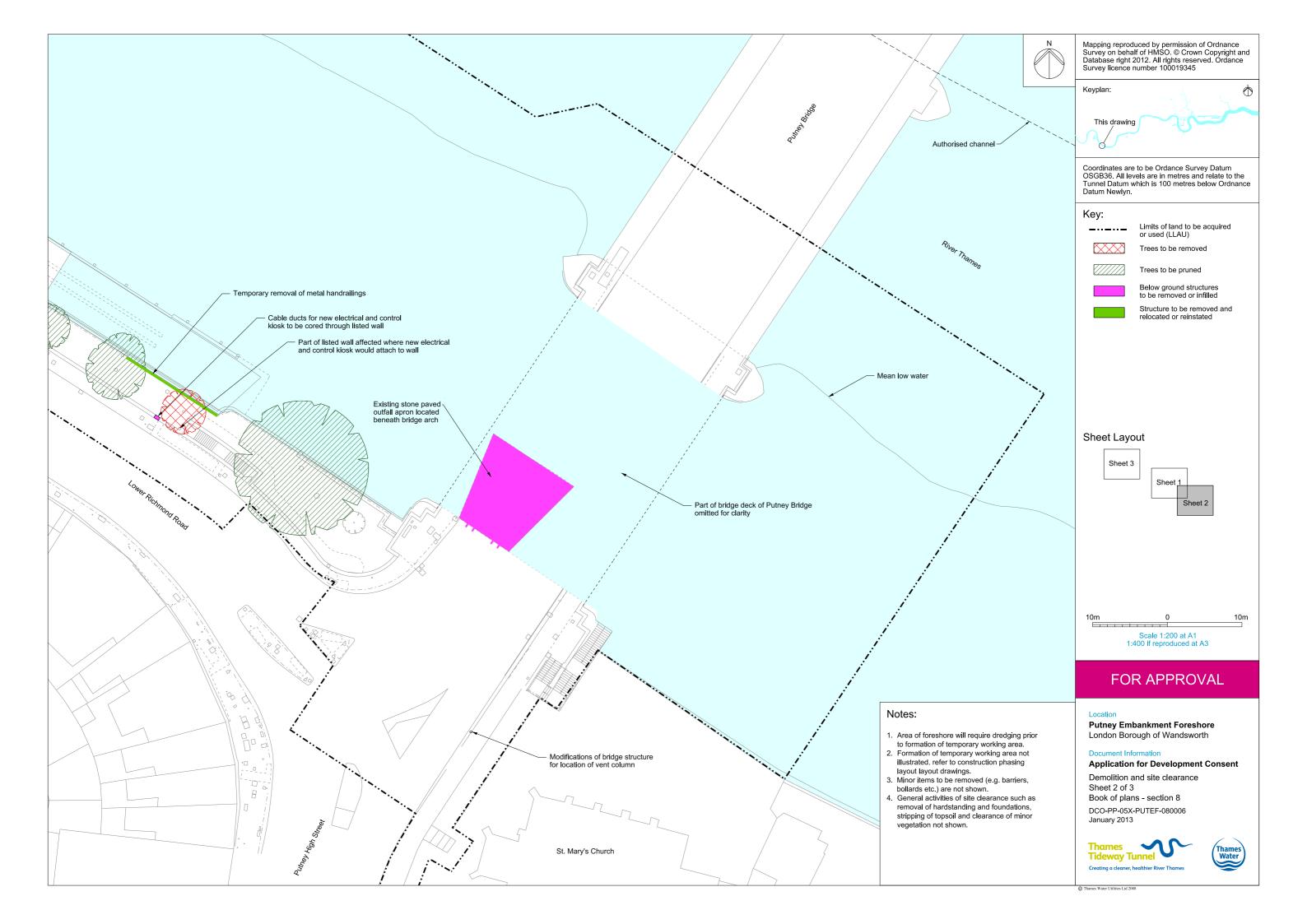


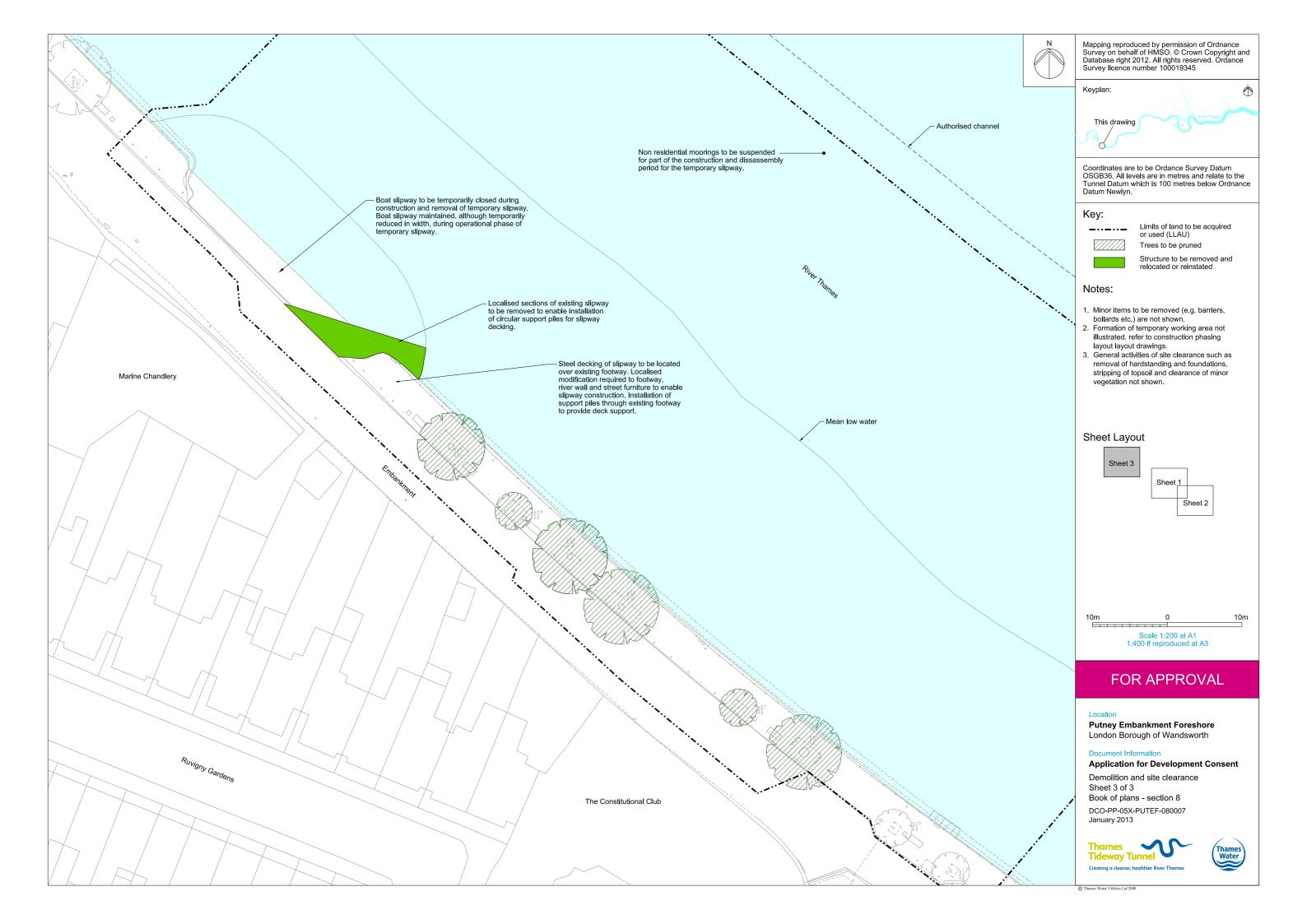


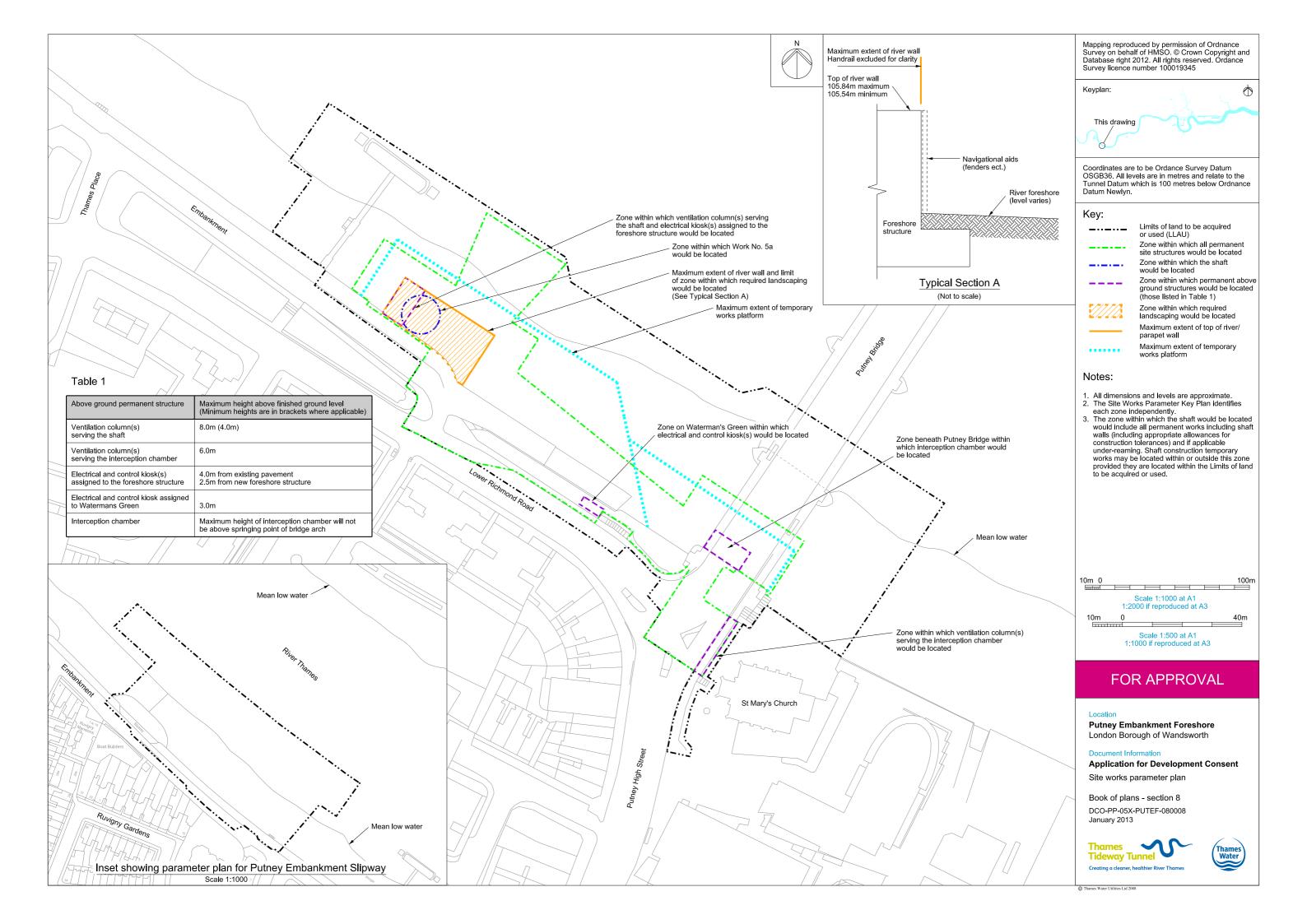




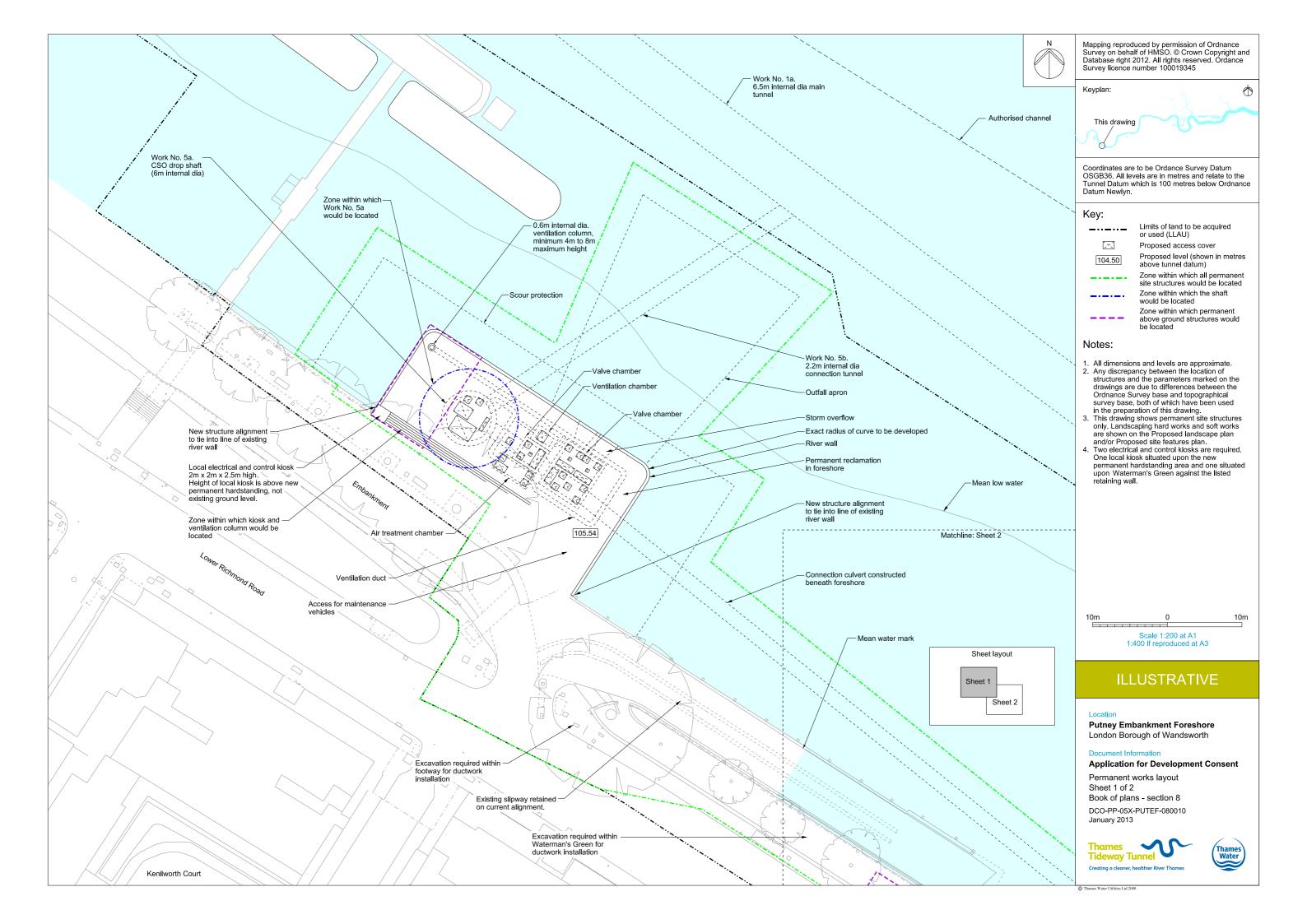


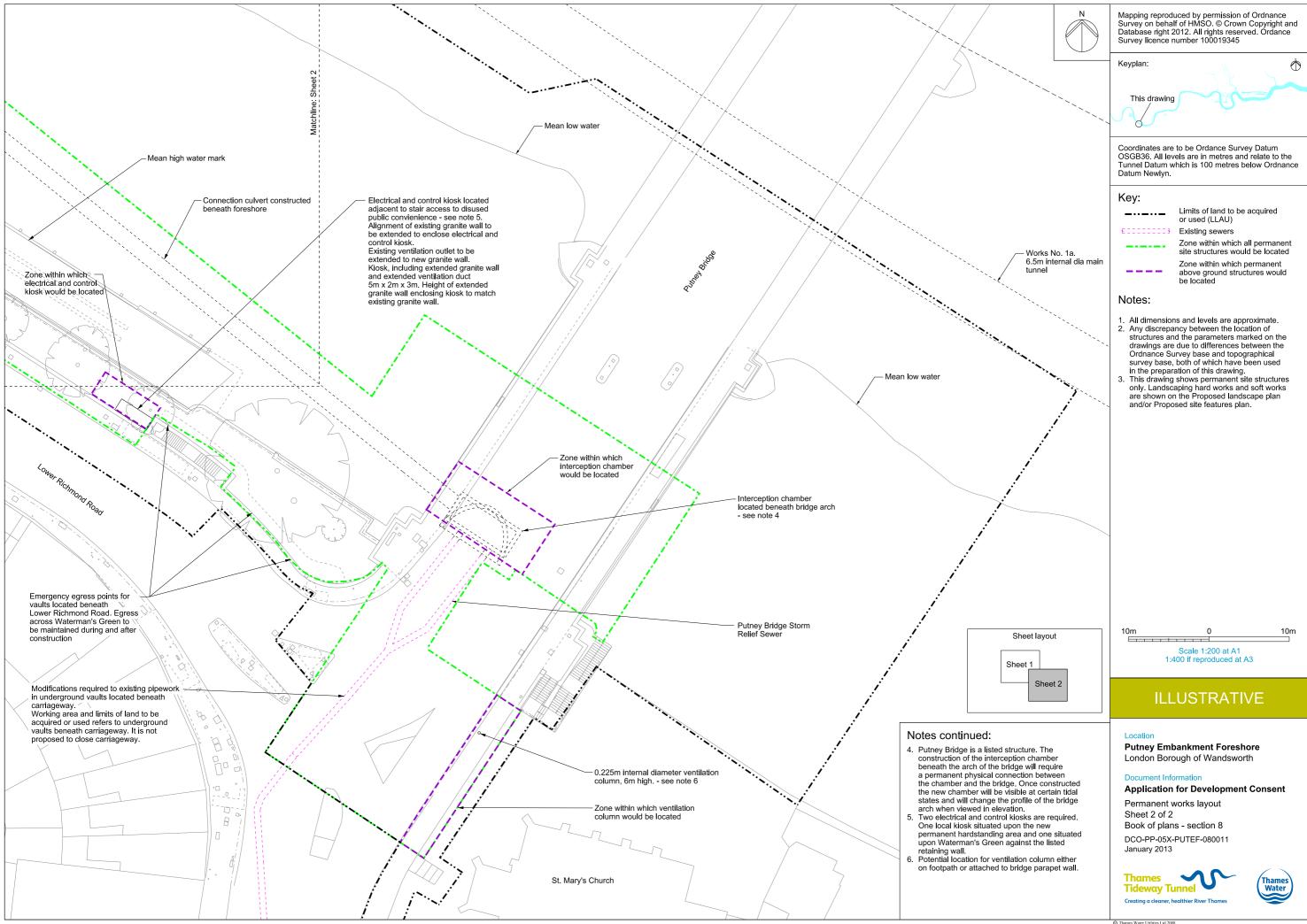


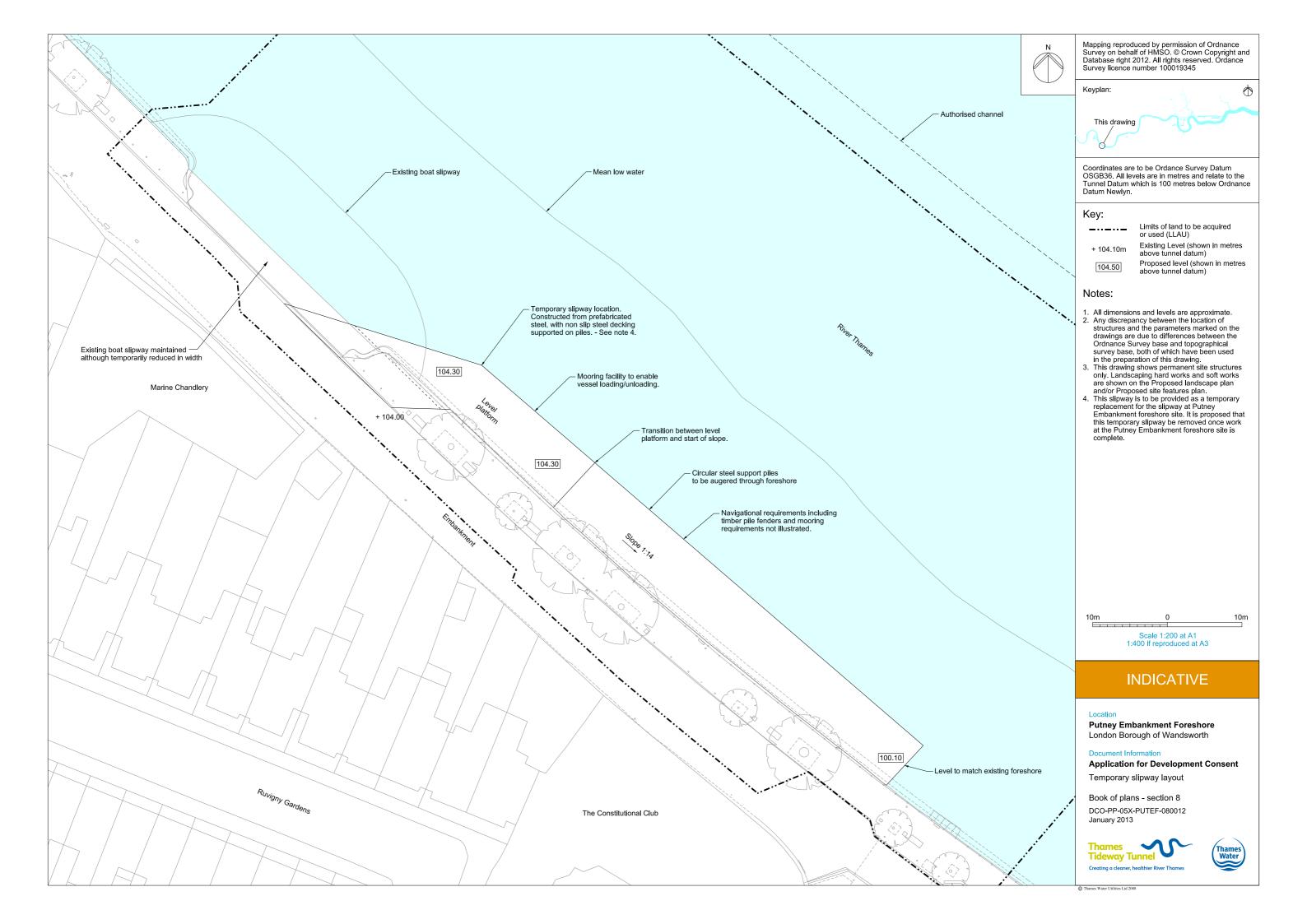


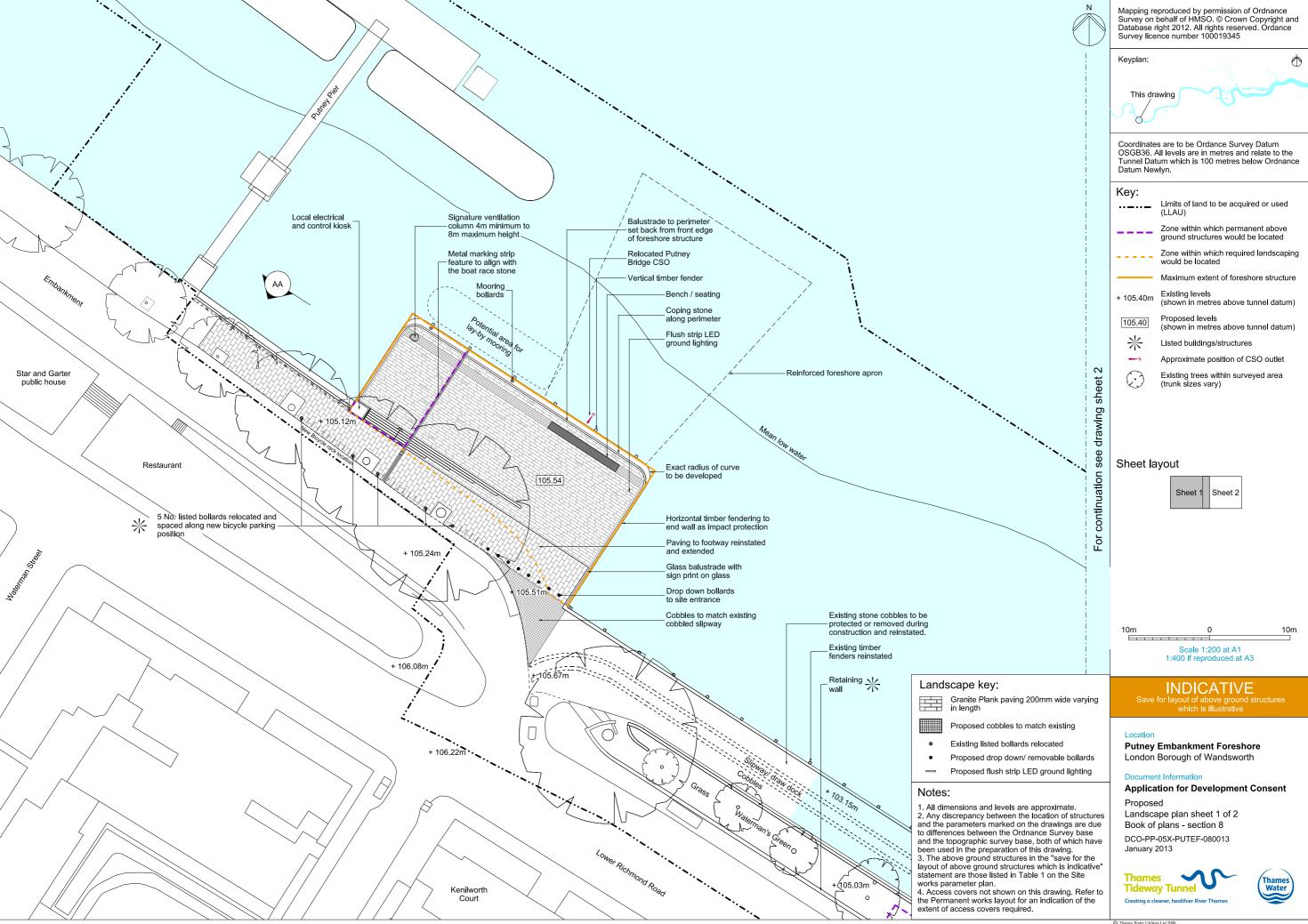


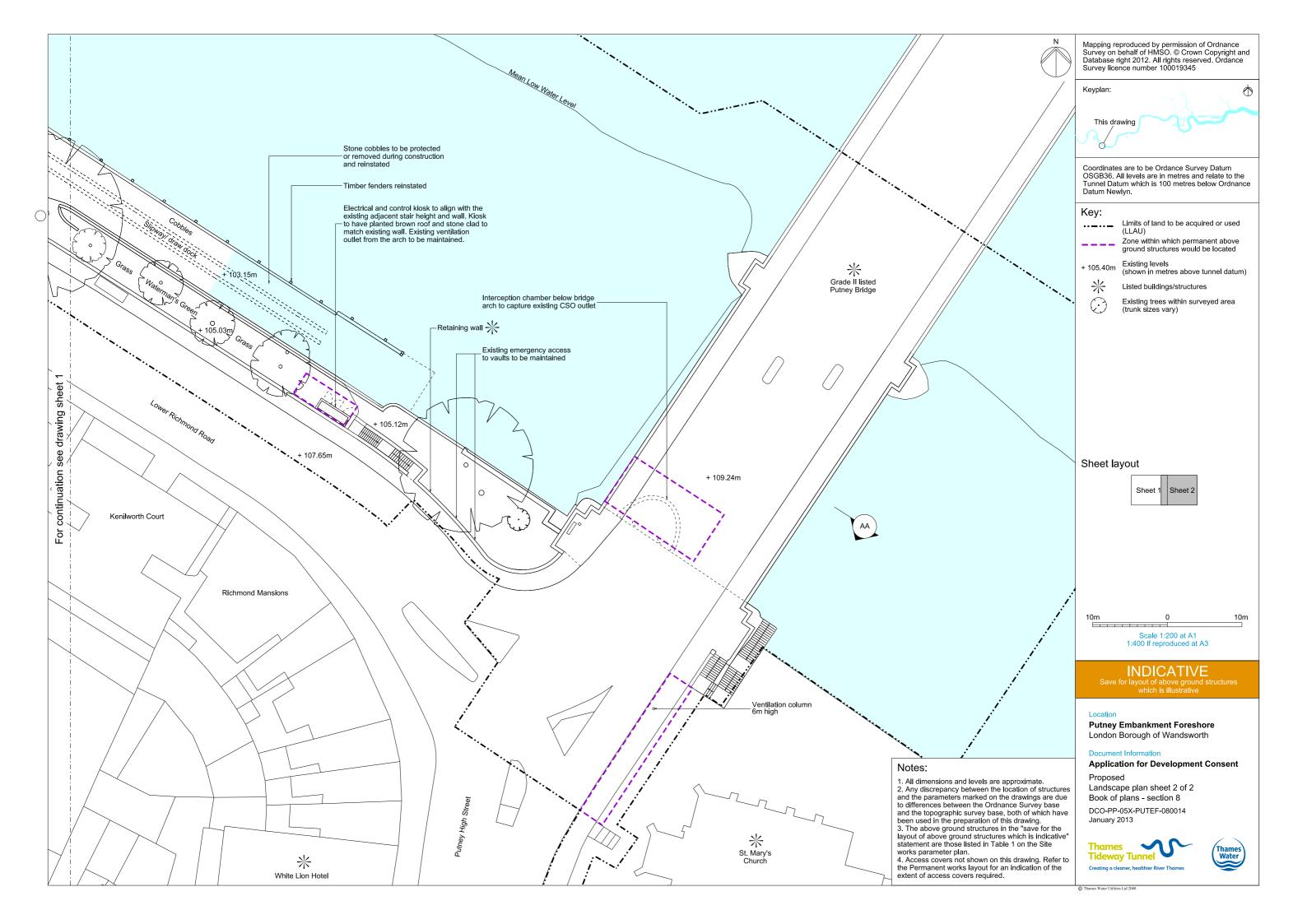


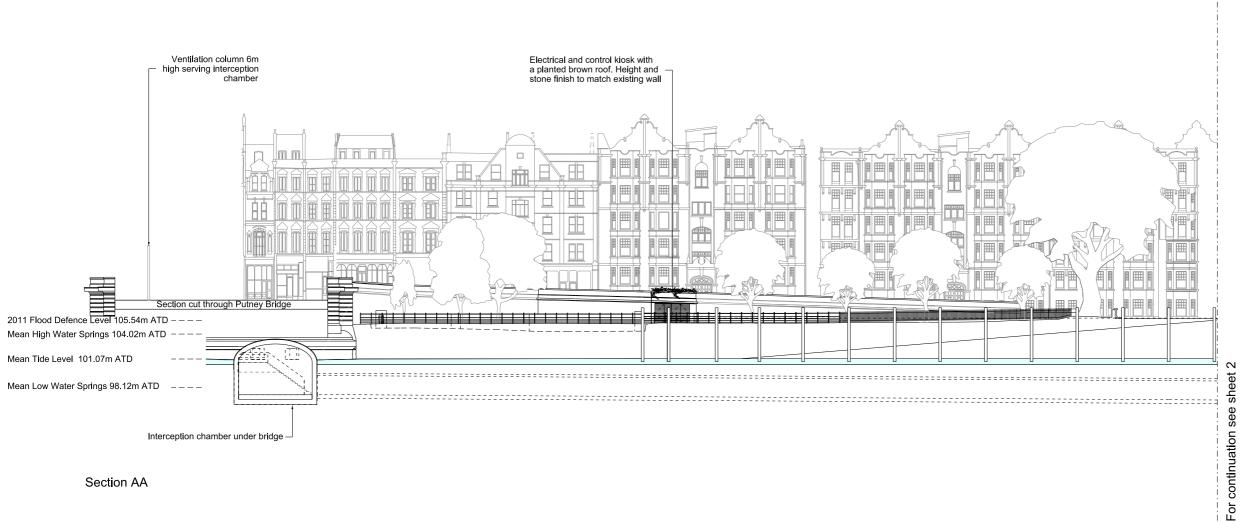












Section AA

Mapping reproduced by permission of Ordnance Survey on behalf of HMSO. © Crown Copyright and Database right 2012. All rights reserved. Ordance Survey licence number 100019345

Keyplan: This drawing

Coordinates are to be Ordance Survey Datum OSGB36. All levels are in metres and relate to the Tunnel Datum which is 100 metres below Ordnance Datum Newlyn.

Notes:

All dimensions and levels are approximate.
 The purpose of this section is to show the scale of the below ground infrastructure to be provided.

Sheet layout



Scale 1:200 at A1 1:400 if reproduced at A3

ILLUSTRATIVE

Putney Embankment Foreshore London Borough of Wandsworth

Document Information

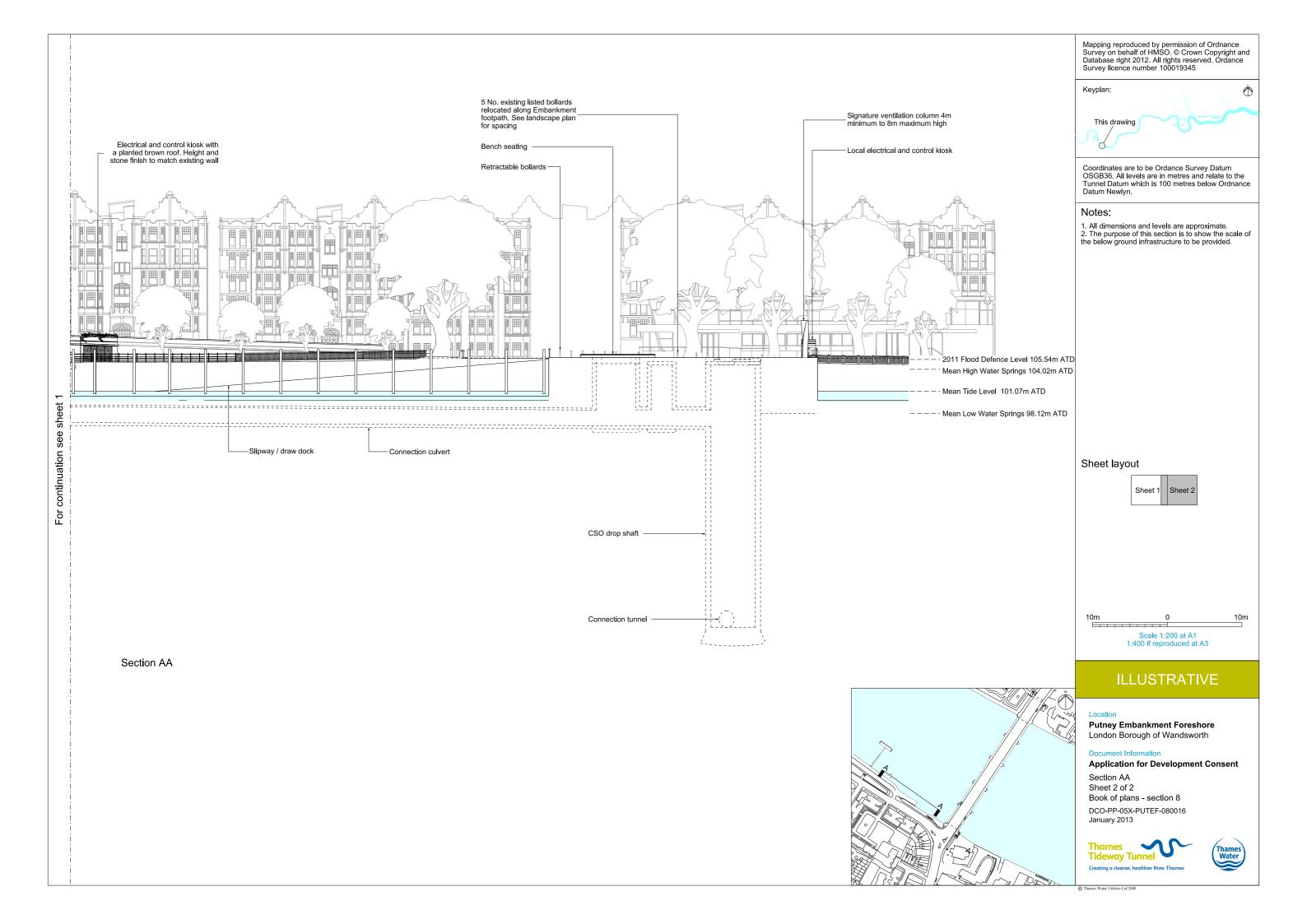
Application for Development Consent

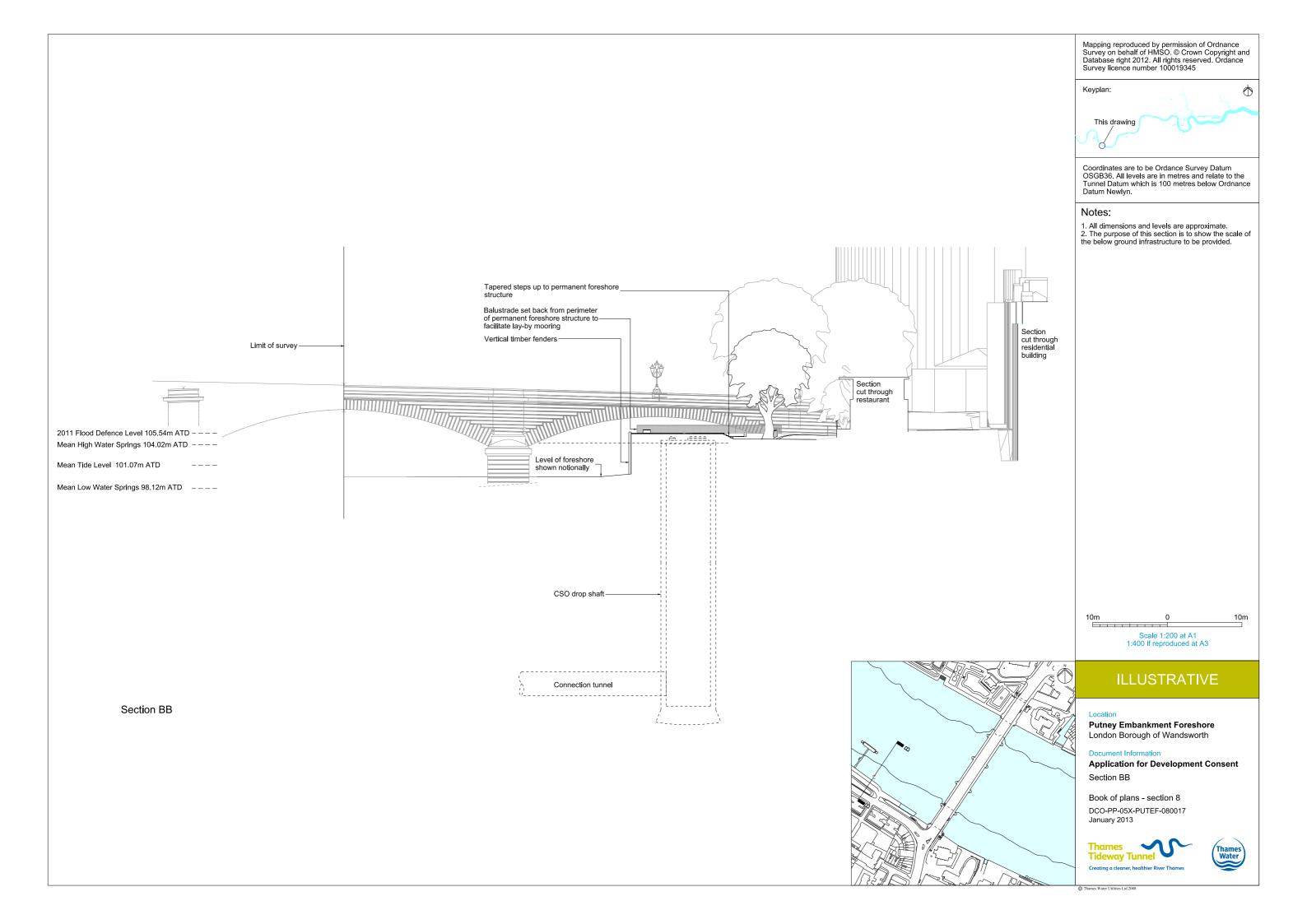
Section AA Sheet 1 of 2 Book of plans - section 8 DCO-PP-05X-PUTEF-080015 January 2013



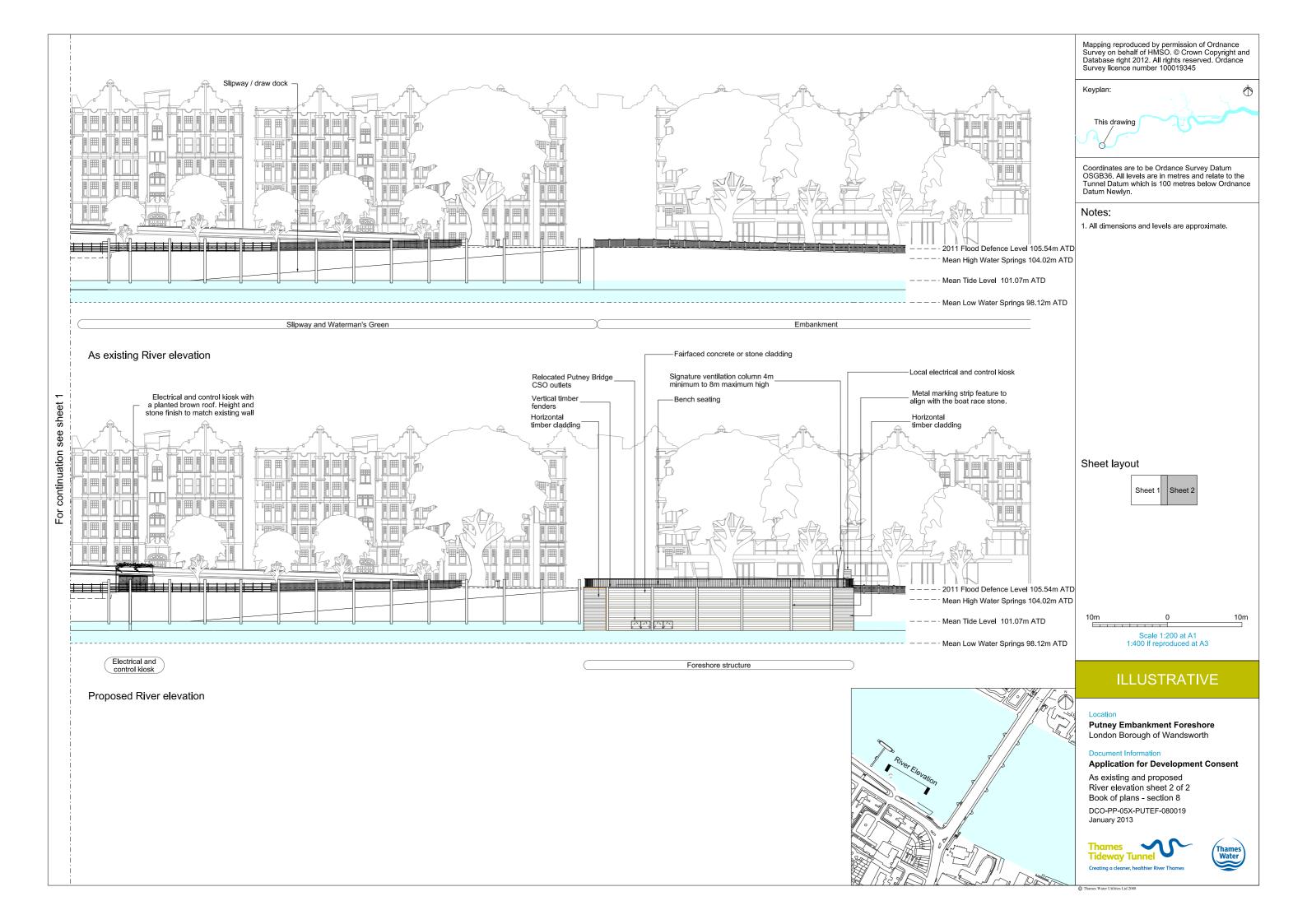


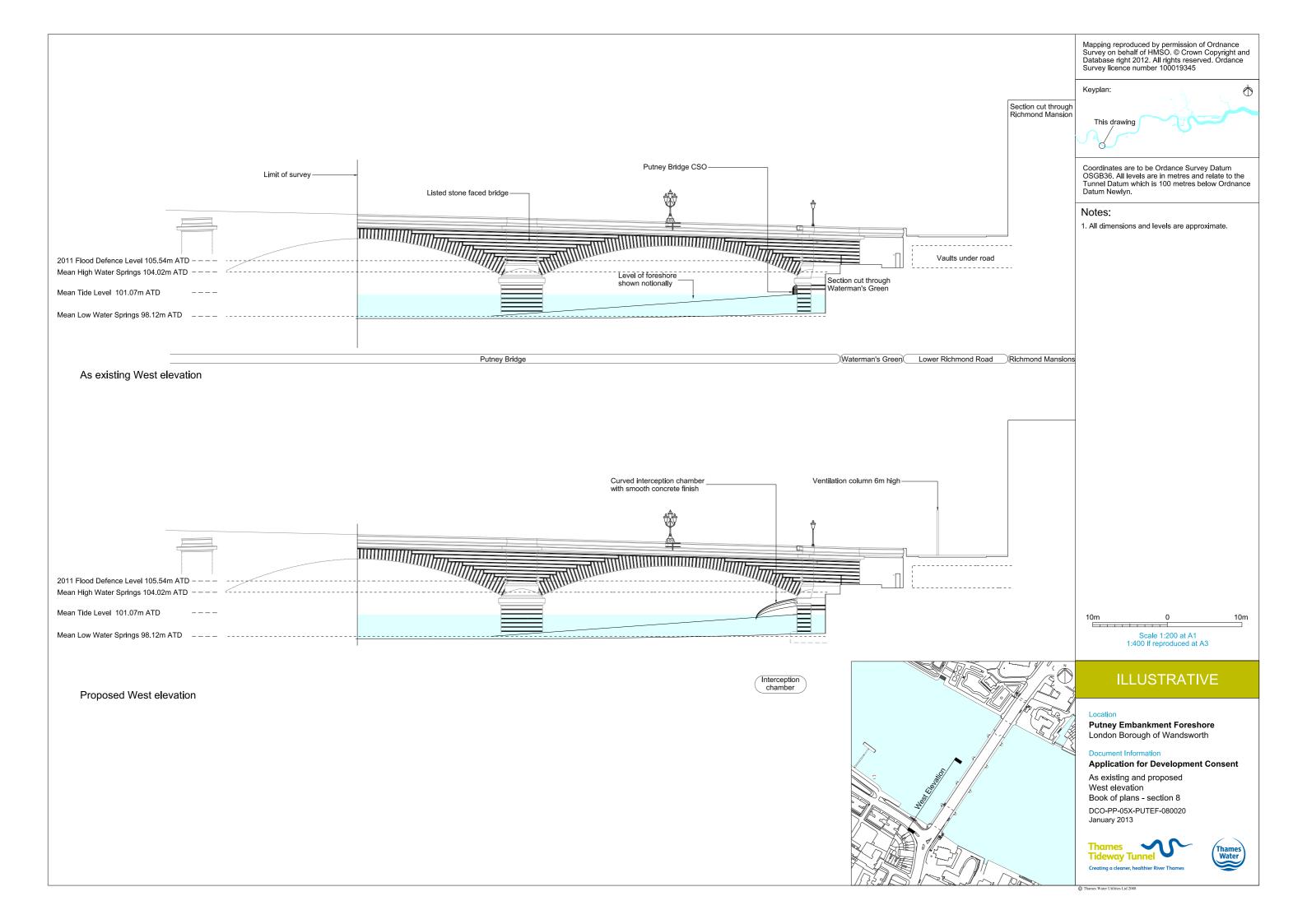
10m

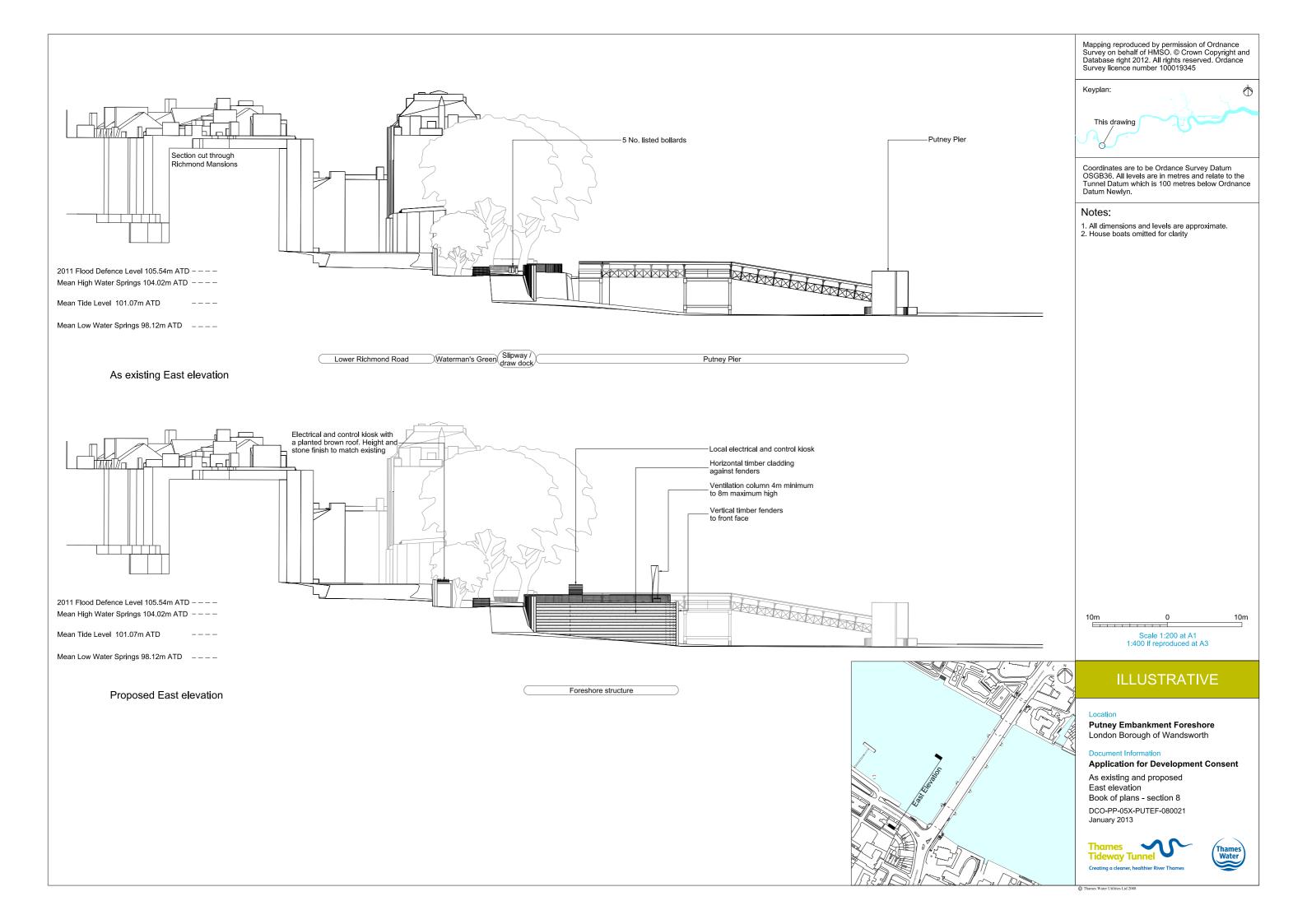


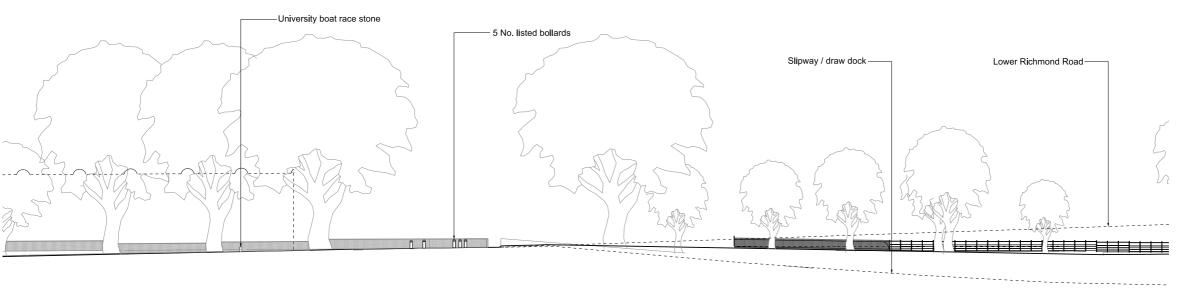










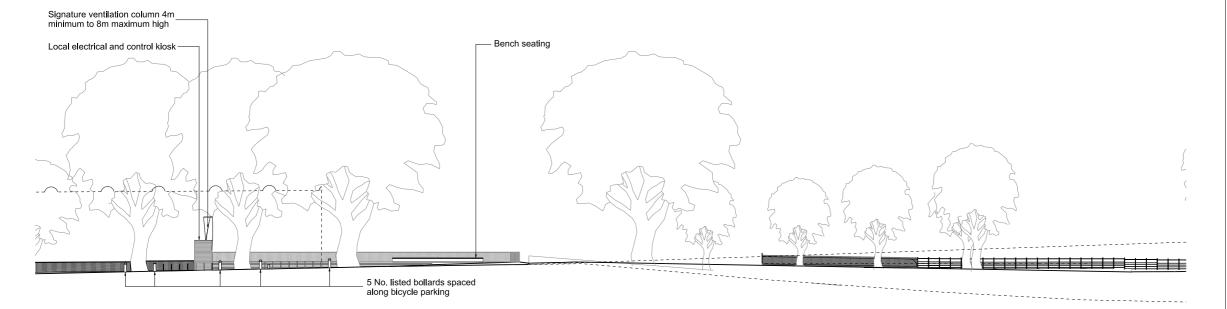


Waterman's Green

As existing South elevation

Putney Bridge Embankment

Foreshore structure



Proposed South elevation

Mapping reproduced by permission of Ordnance Survey on behalf of HMSO. © Crown Copyright and Database right 2012. All rights reserved. Ordance Survey licence number 100019345

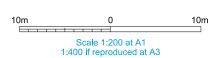
Keyplan:

This drawing

Coordinates are to be Ordance Survey Datum OSGB36. All levels are in metres and relate to the Tunnel Datum which is 100 metres below Ordnance Datum Newlyn.

Notes:

All dimensions and levels are approximate.



ILLUSTRATIVE

Locatio

Putney Embankment Foreshore London Borough of Wandsworth

Document Information

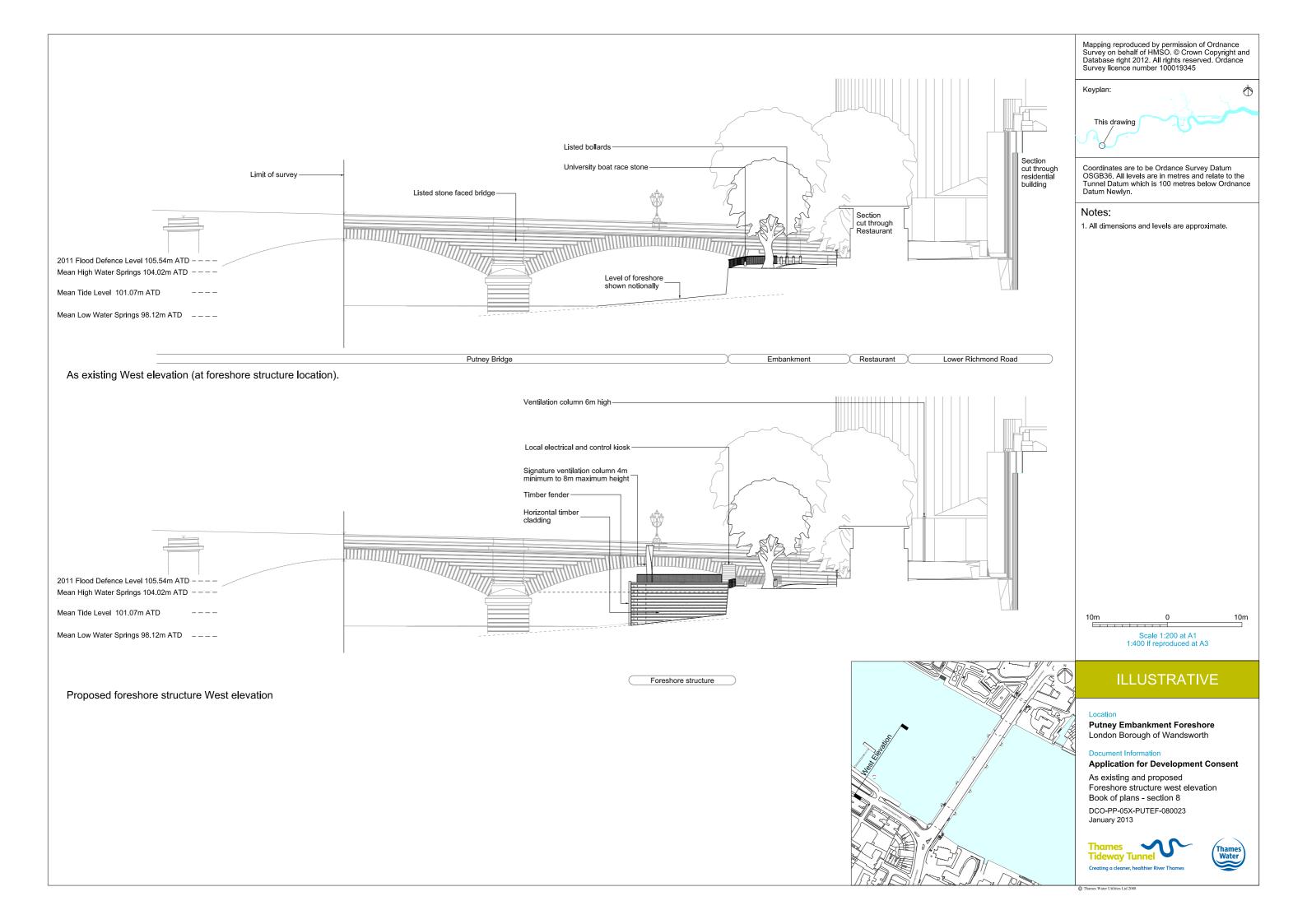
Application for Development Consent

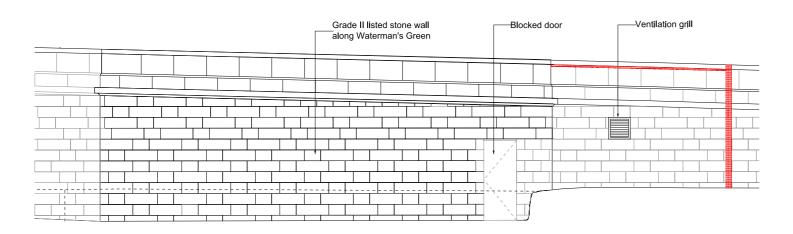
As existing and proposed South elevation Book of plans - section 8 DCO-PP-05X-PUTEF-080022 January 2013



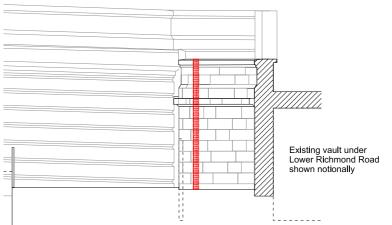


↑ Thames Water Utilities Ltd 2008






As Existing: Waterman's Green wall elevation showing extent of loss



As Existing: Waterman's Green side elevation

Mapping reproduced by permission of Ordnance Survey on behalf of HMSO. © Crown Copyright and Database right 2012. All rights reserved. Ordance Survey licence number 100019345



Coordinates are to be Ordance Survey Datum OSGB36. All levels are in metres and relate to the Tunnel Datum which is 100 metres below Ordnance Datum Newlyn.

Key:



Maximum permanent extent of loss of listed buildings / structures

Notes:

All dimensions and levels are approximate.
 Drawing is based on as-constructed drawings and topographical survey and not on heritage survey.

1m 0 4m
Scale 1:50 at A1
1:100 if reproduced at A3

FOR INFORMATION

which is for approval

Locatio

Putney Embankment Foreshore London Borough of Wandsworth

Document Information

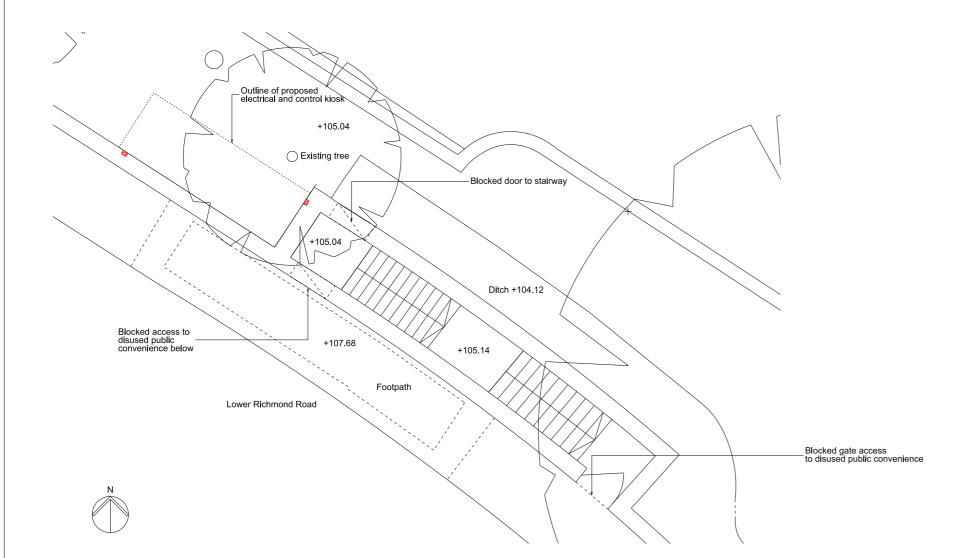
Application for Development Consent

As existing listed structure interface -Kiosk Book of plans - section 8 DCO-PP-05X-PUTEF-080024

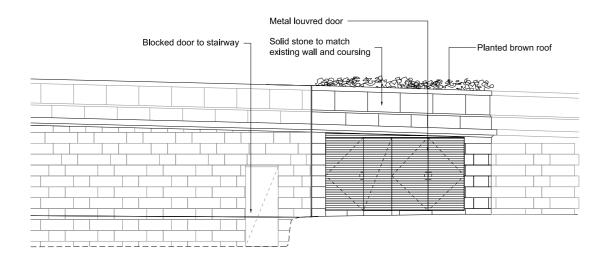
January 2013



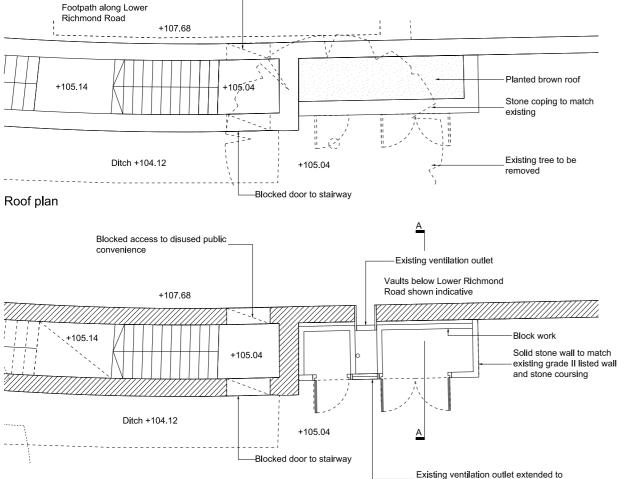




As Existing: Waterman's Green plan showing extent of loss



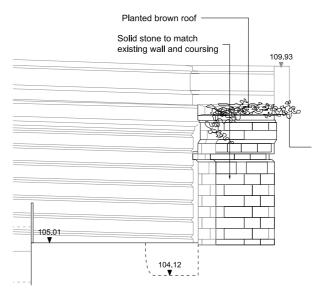
Front wall elevation



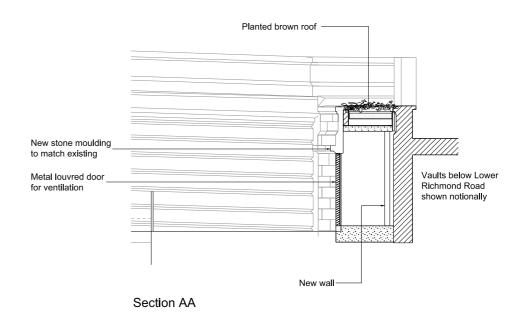
Blocked access to disused public convenience

external face of new kiosk





Side elevation



Mapping reproduced by permission of Ordnance Survey on behalf of HMSO. © Crown Copyright and Database right 2012. All rights reserved. Ordance Survey licence number 100019345

Keyplan:

Coordinates are to be Ordance Survey Datum OSGB36. All levels are in metres and relate to the Tunnel Datum which is 100 metres below Ordnance Datum Newlyn.

Notes:

All dimensions and levels are approximate.
 Drawing is based on as-constructed drawings and topographical survey and not on heritage survey.



INDICATIVE

Locat

Putney Embankment Foreshore London Borough of Wandsworth

Document Information

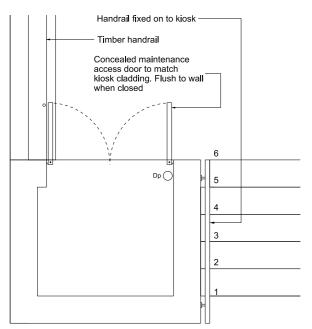
Application for Development Consent

Proposed listed structure interface -Kiosk Book of plans - section 8

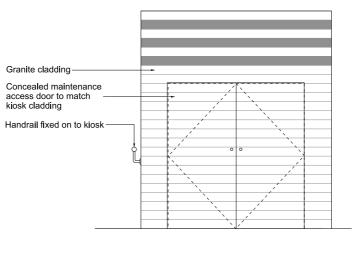
DCO-PP-05X-PUTEF-080025 January 2013



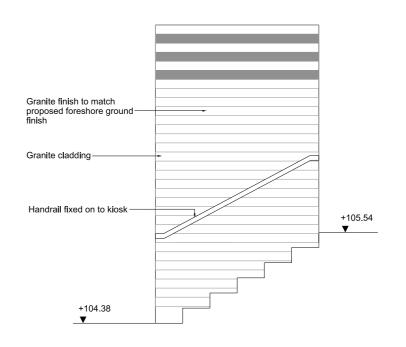




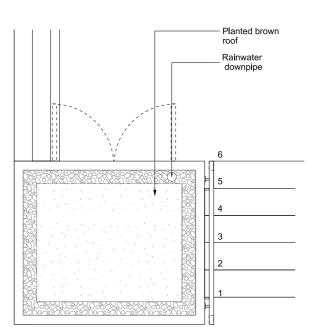
Plan

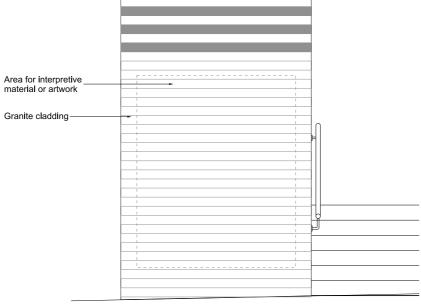


North elevation



East elevation





Roof plan South elevation West elevation

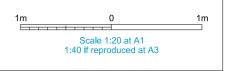
Mapping reproduced by permission of Ordnance Survey on behalf of HMSO. © Crown Copyright and Database right 2012. All rights reserved. Ordance Survey licence number 100019345

Keyplan:

Coordinates are to be Ordance Survey Datum OSGB36. All levels are in metres and relate to the Tunnel Datum which is 100 metres below Ordnance Datum Newlyn.

Notes:

All dimensions and levels are approximate.



INDICATIVE

Locat

Putney Embankment Foreshore London Borough of Wandsworth

Document Information

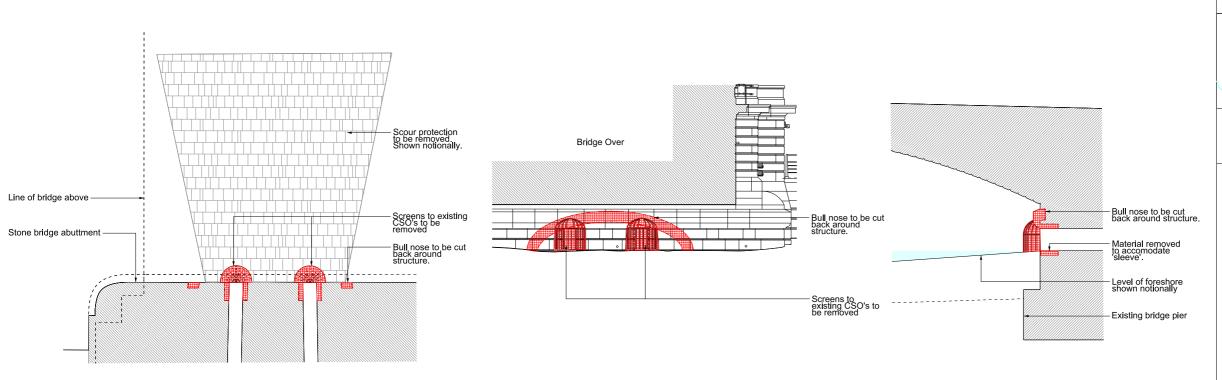
Application for Development Consent

Foreshore kiosk design intent

Book of plans - section 8 DCO-PP-05X-PUTEF-080026 January 2013



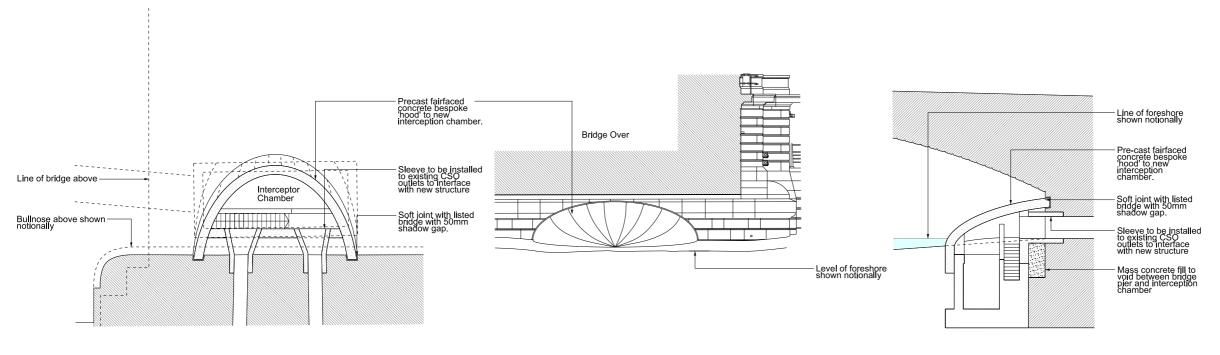




As Existing Front Elevation

As Existing Plan

Proposed Plan



Proposed Front Elevation

Mapping reproduced by permission of Ordnance Survey on behalf of HMSO. © Crown Copyright and Database right 2012. All rights reserved. Ordance Survey licence number 100019345

Keyplan:

Coordinates are to be Ordance Survey Datum OSGB36. All levels are in metres and relate to the Tunnel Datum which is 100 metres below Ordnance Datum Newlyn.

Key:

As Existing Section AA

Proposed Section AA



Maximum permanent extent of loss of listed buildings / structures

Notes:

All dimensions and levels are approximate.
 Drawing is based on as-constructed drawings and topographical survey and not on heritage survey.

Scale 1:100 at A1
1:200 if reproduced at A3

INDICATIVE

Locatio

Putney Embankment Foreshore London Borough of Wandsworth

Document Information

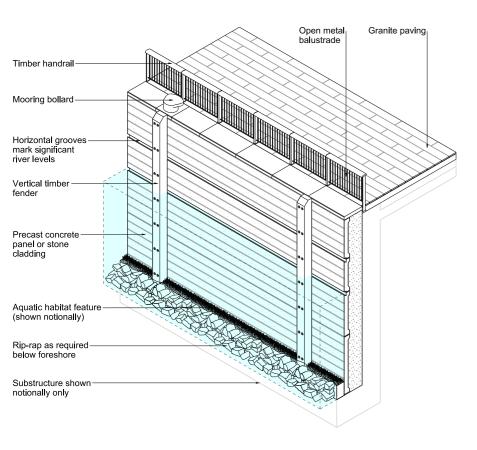
Application for Development Consent

Proposed listed structure interface -Interception chamber Book of plans - section 8 DCO-PP-05X-PUTEF-080027

hames 🔨 🕻



January 2013



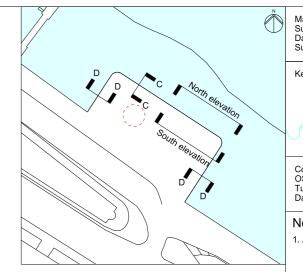
Granite paving Timber handrail Substructure shown notionally only --- 106.64m ATD Open metal balustrade - 105.54m ATD - Horzontal timber

Vertical timber

South elevation

Horizontal timber

Scale 1:50



Timber

Mapping reproduced by permission of Ordnance Survey on behalf of HMSO. © Crown Copyright and Database right 2012. All rights reserved. Ordance Survey licence number 100019345

 \bigcirc

Keyplan:

This drawing

Coordinates are to be Ordance Survey Datum OSGB36. All levels are in metres and relate to the Tunnel Datum which is 100 metres below Ordnance Datum Newlyn

Notes:

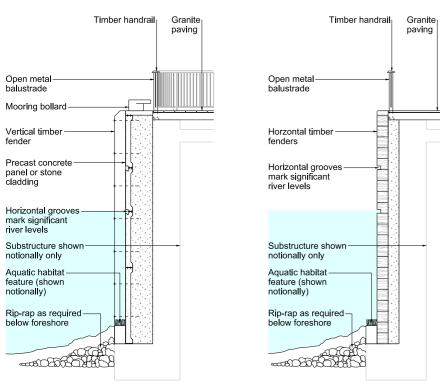
1. All dimensions and levels are approximate.

Isometric

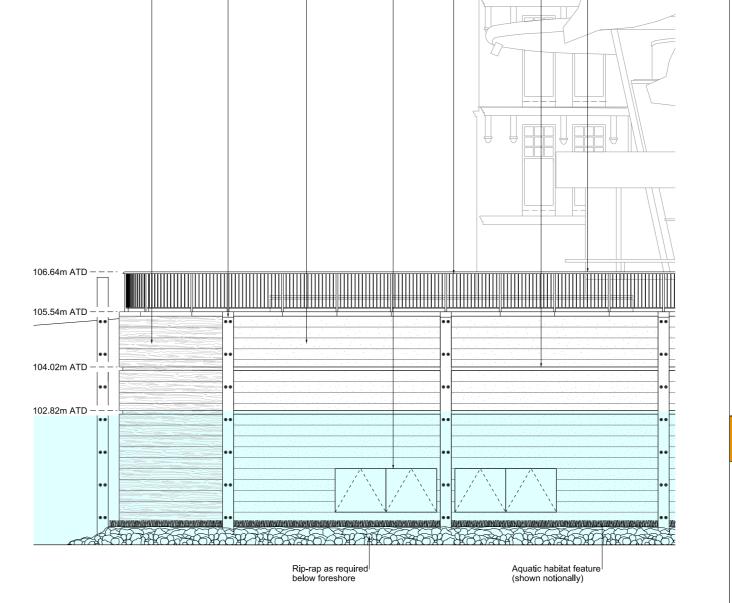
Section CC

Scale 1:50

NTS



Section DD Scale 1:50



Relocated Putney

Bridge CSO

Precast concrete

panel or stone

cladding

Open metal

Horizontal grooves

mark significant

river levels

North elevation

Scale 1:50



INDICATIVE

Putney Embankment Foreshore London Borough of Wandsworth

Document Information

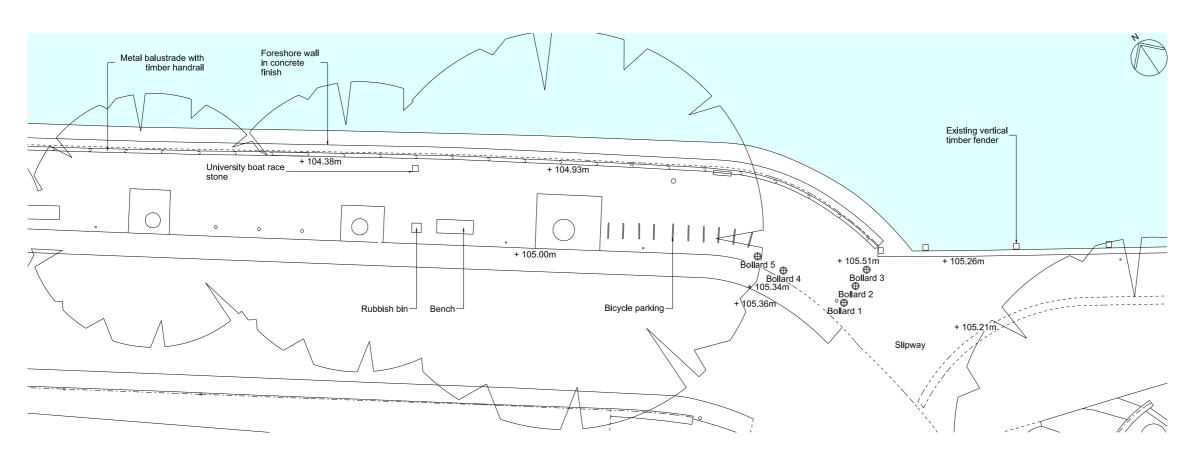
Application for Development Consent

Typical river wall design intent

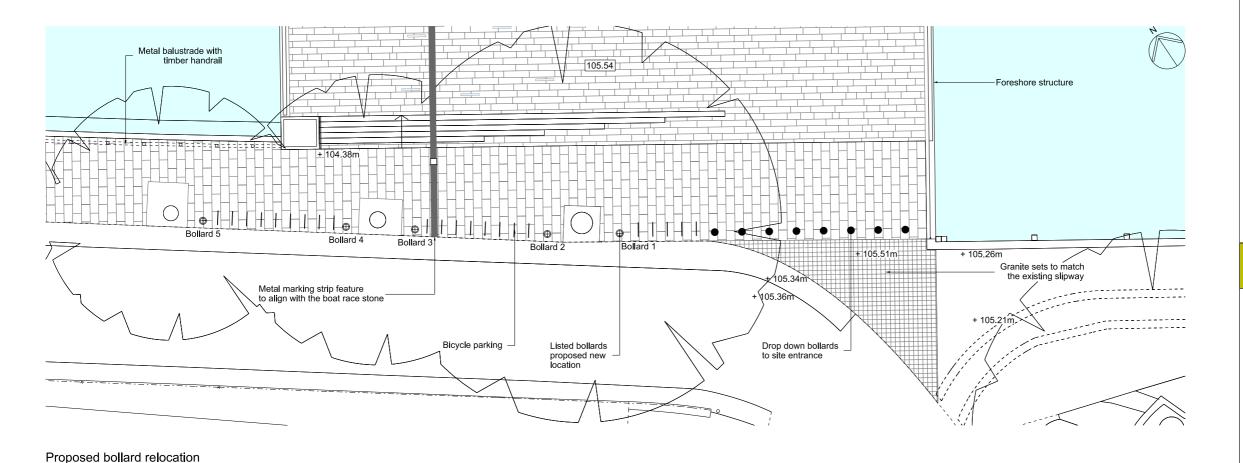
Book of plans - section 8 DCO-PP-05X-PUTEF-080028 January 2013







As existing bollard location



Mapping reproduced by permission of Ordnance Survey on behalf of HMSO. © Crown Copyright and Database right 2012. All rights reserved. Ordance Survey licence number 100019345

Keyplan: This drawing

Coordinates are to be Ordance Survey Datum OSGB36. All levels are in metres and relate to the Tunnel Datum which is 100 metres below Ordnance Datum Newlyn

Notes:

1. All dimensions and levels are approximate. 2. Any discrepancy between the location of structures and the parameters marked on the drawings are due to differences between the Ordnance Survey base and the topographic survey base, both of which have been used in the preparation of this drawing.

2. Drawing is based on as-constructed drawings and topographical survey and not on heritage survey.



ILLUSTRATIVE

Putney Embankment Foreshore London Borough of Wandsworth

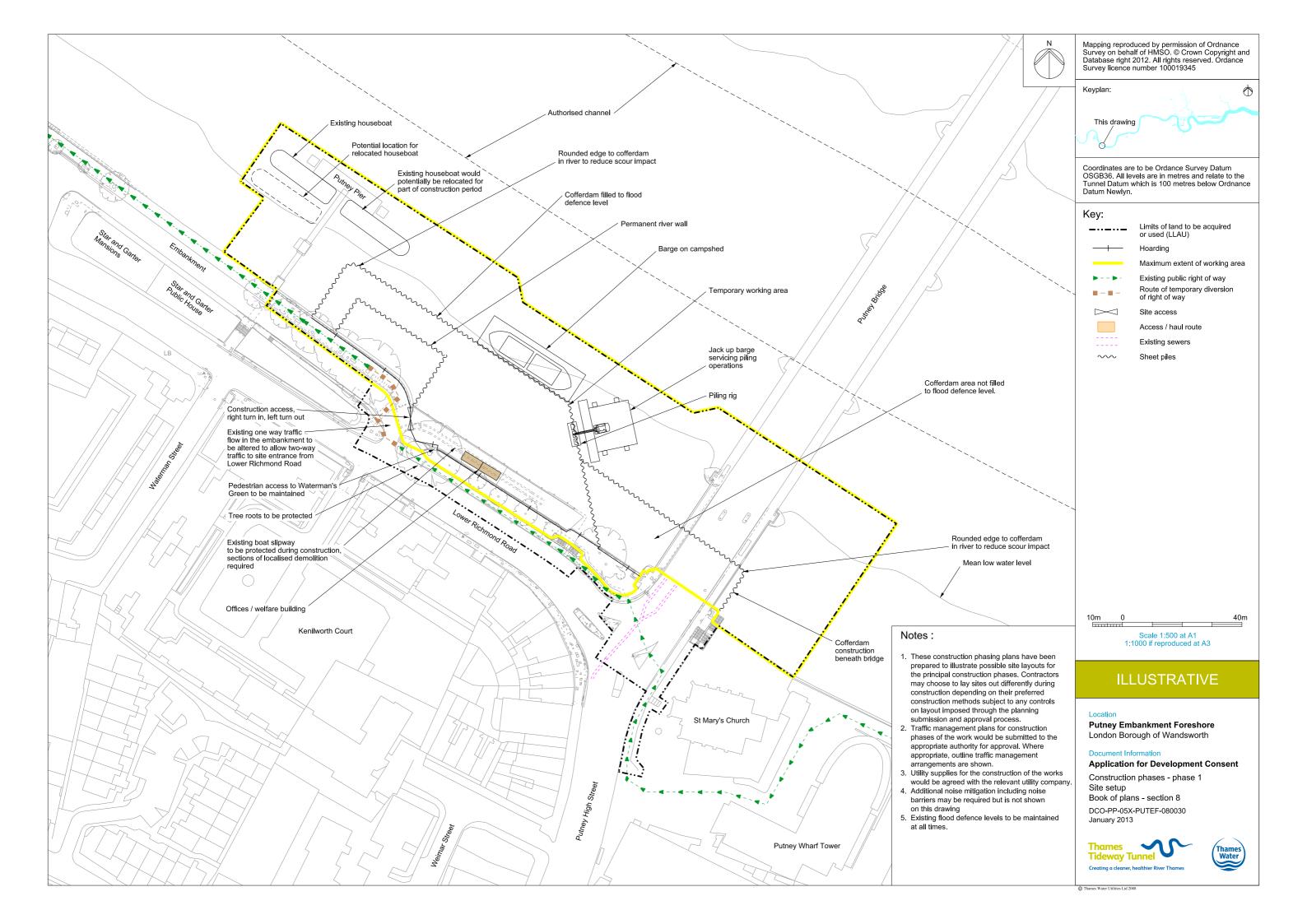
Document Information

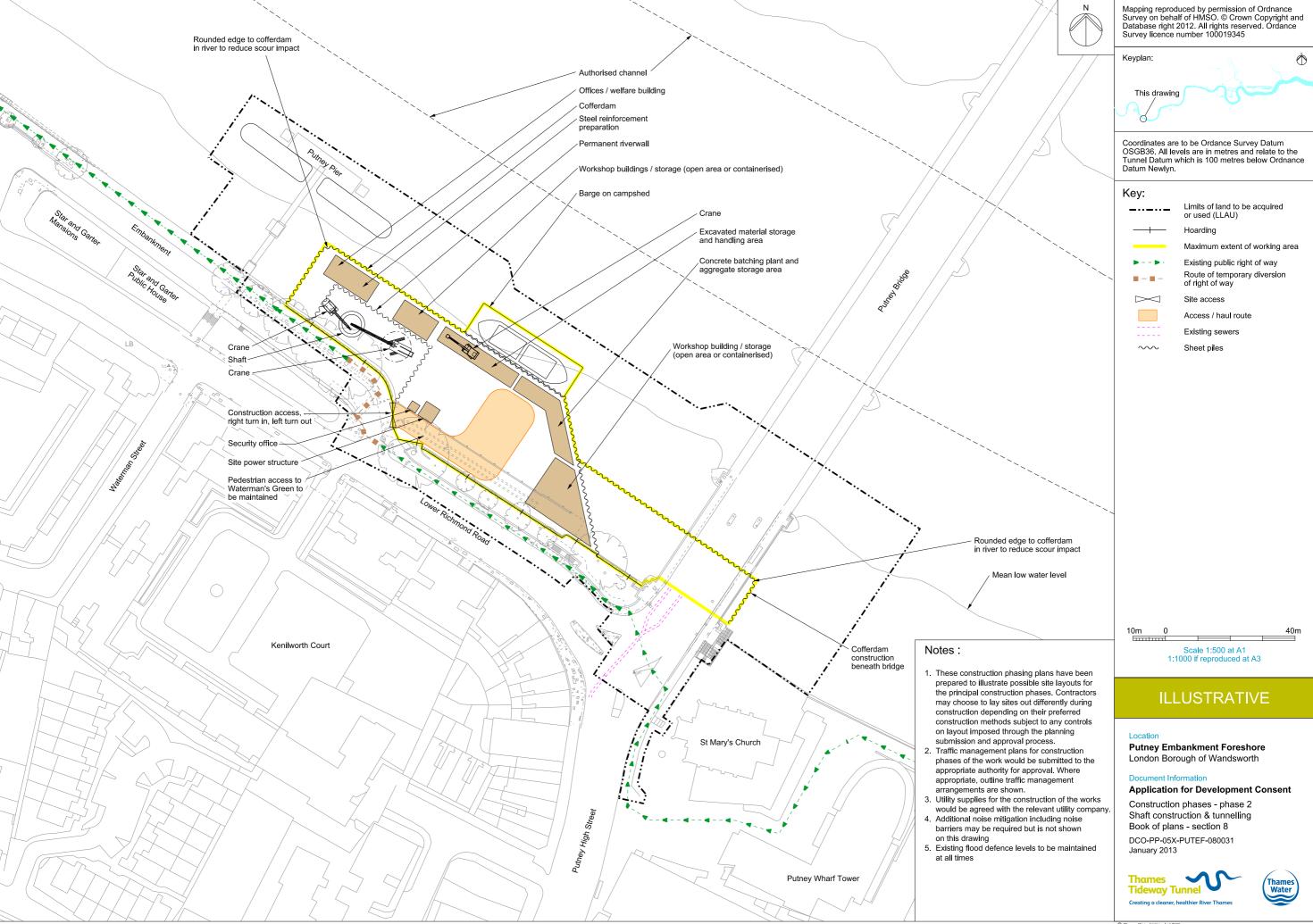
Application for Development Consent

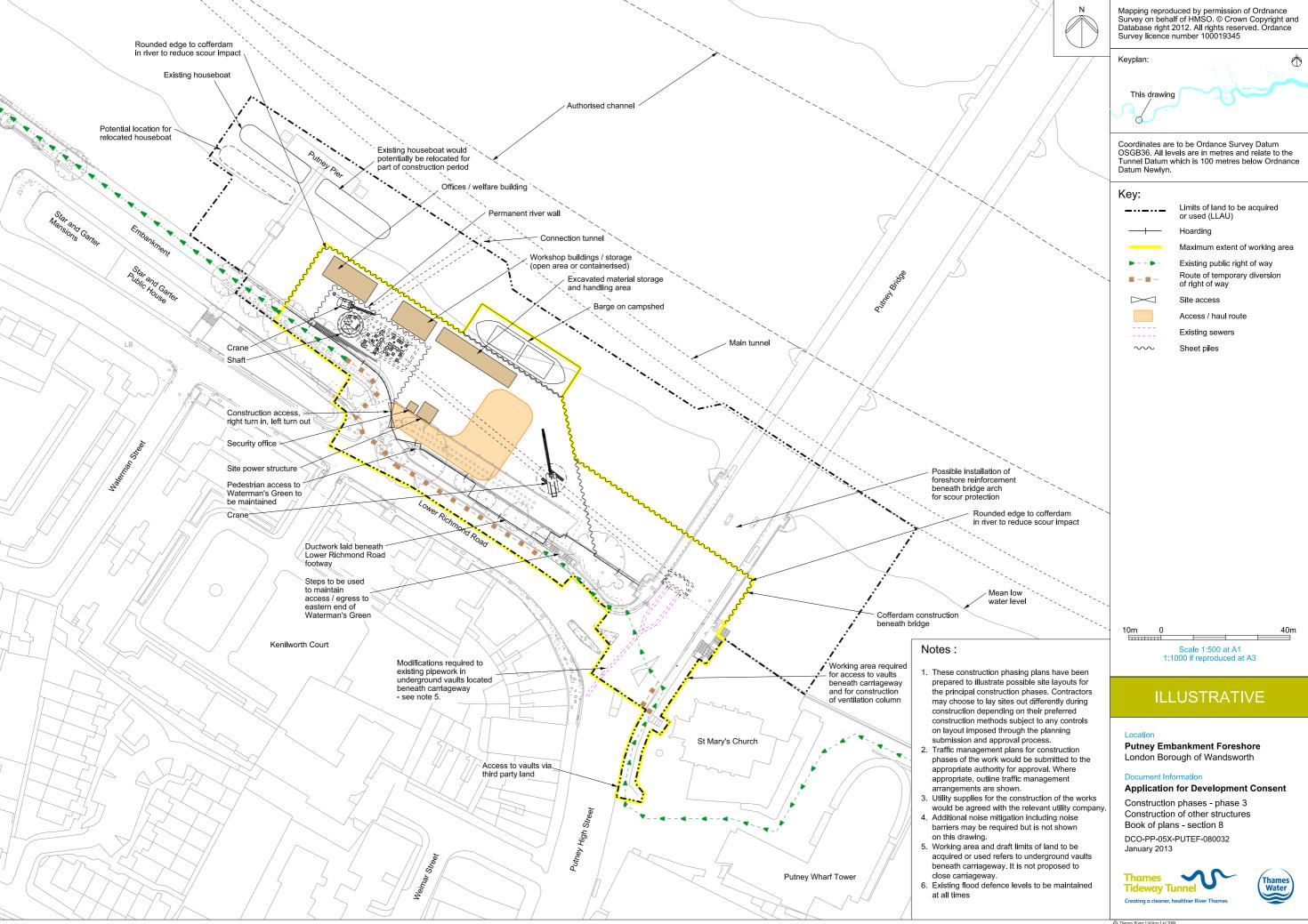
As existing and proposed Listed bollard location plan Book of plans - section 8 DCO-PP-05X-PUTEF-080029 January 2013

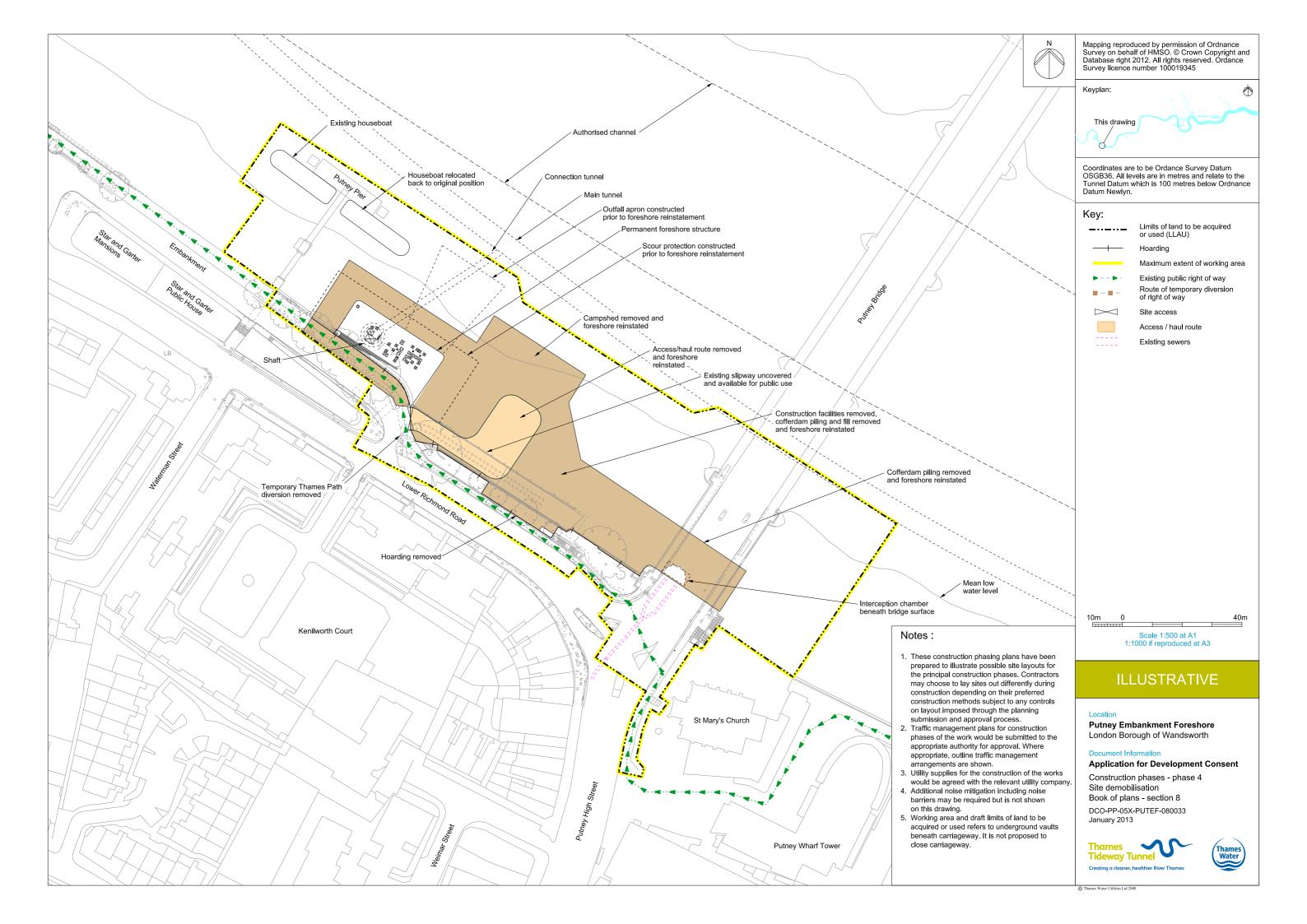


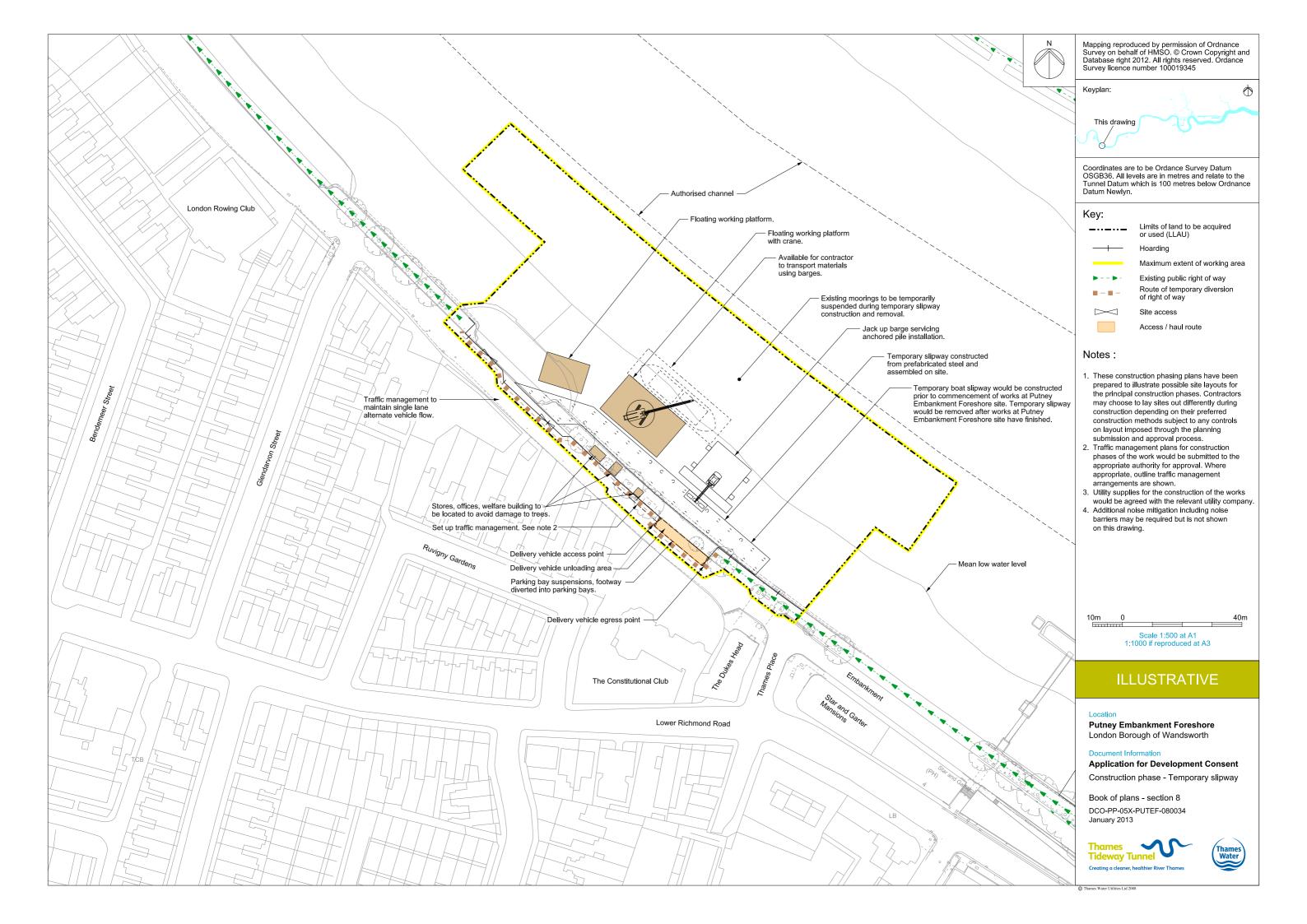


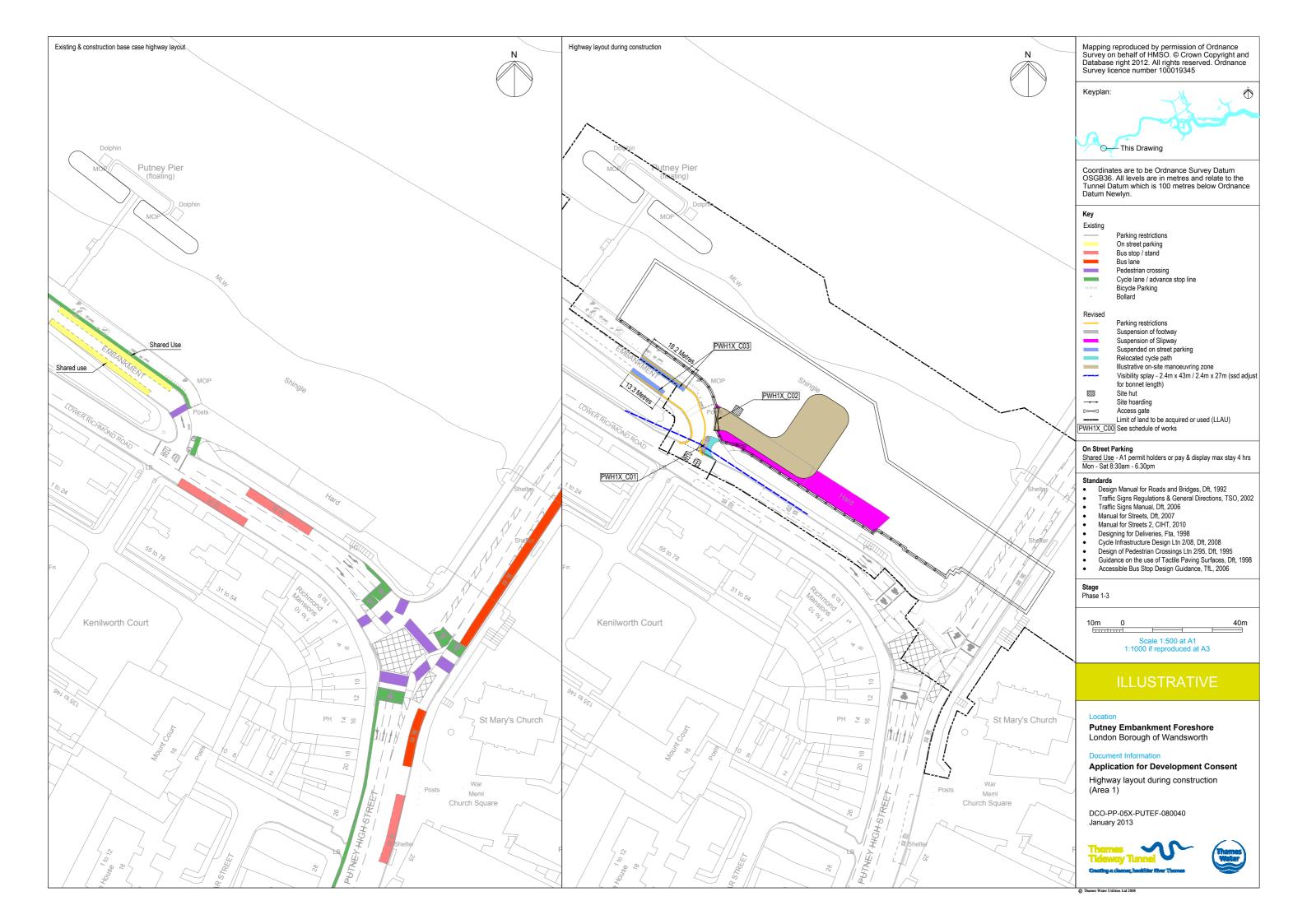




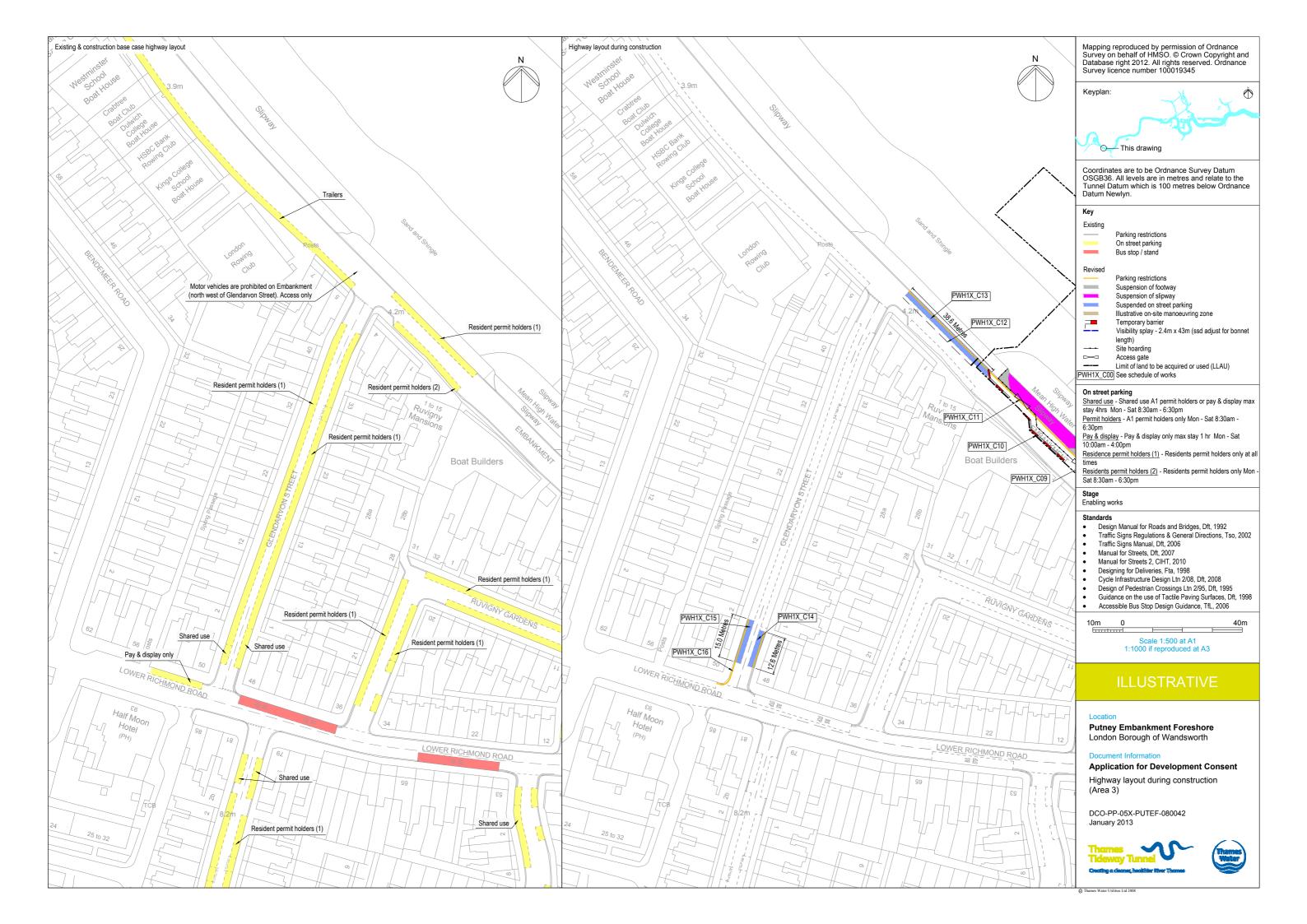


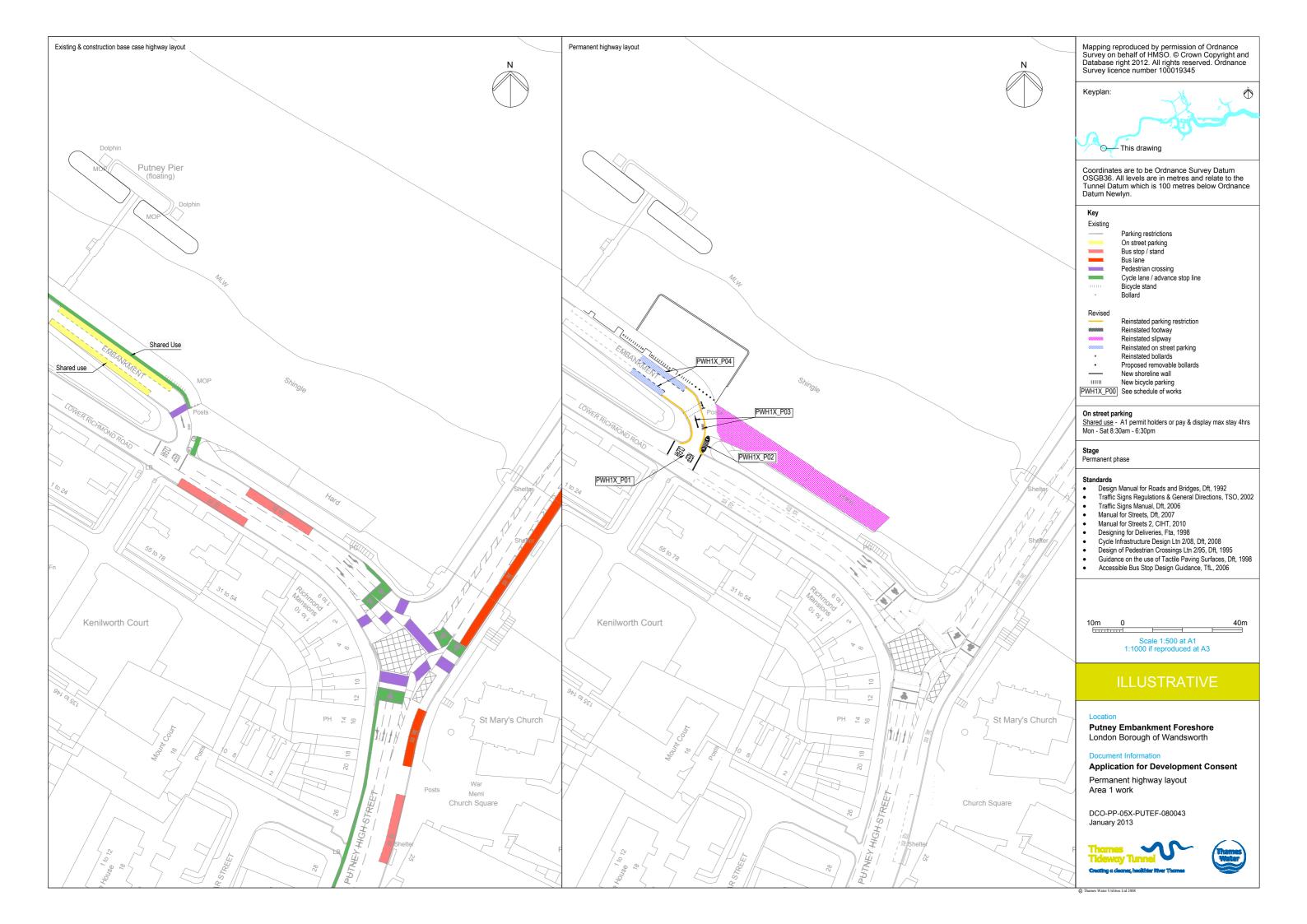


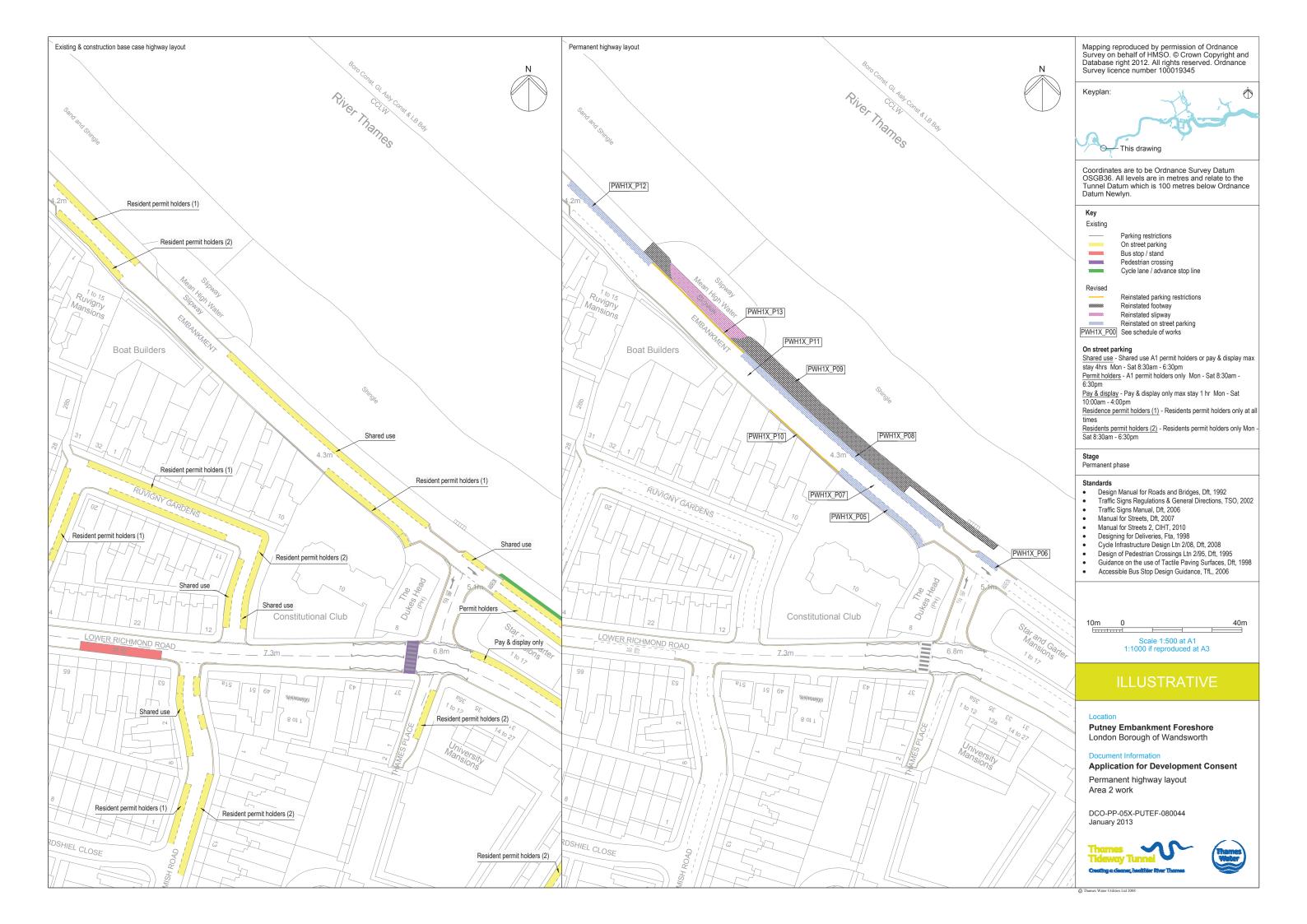


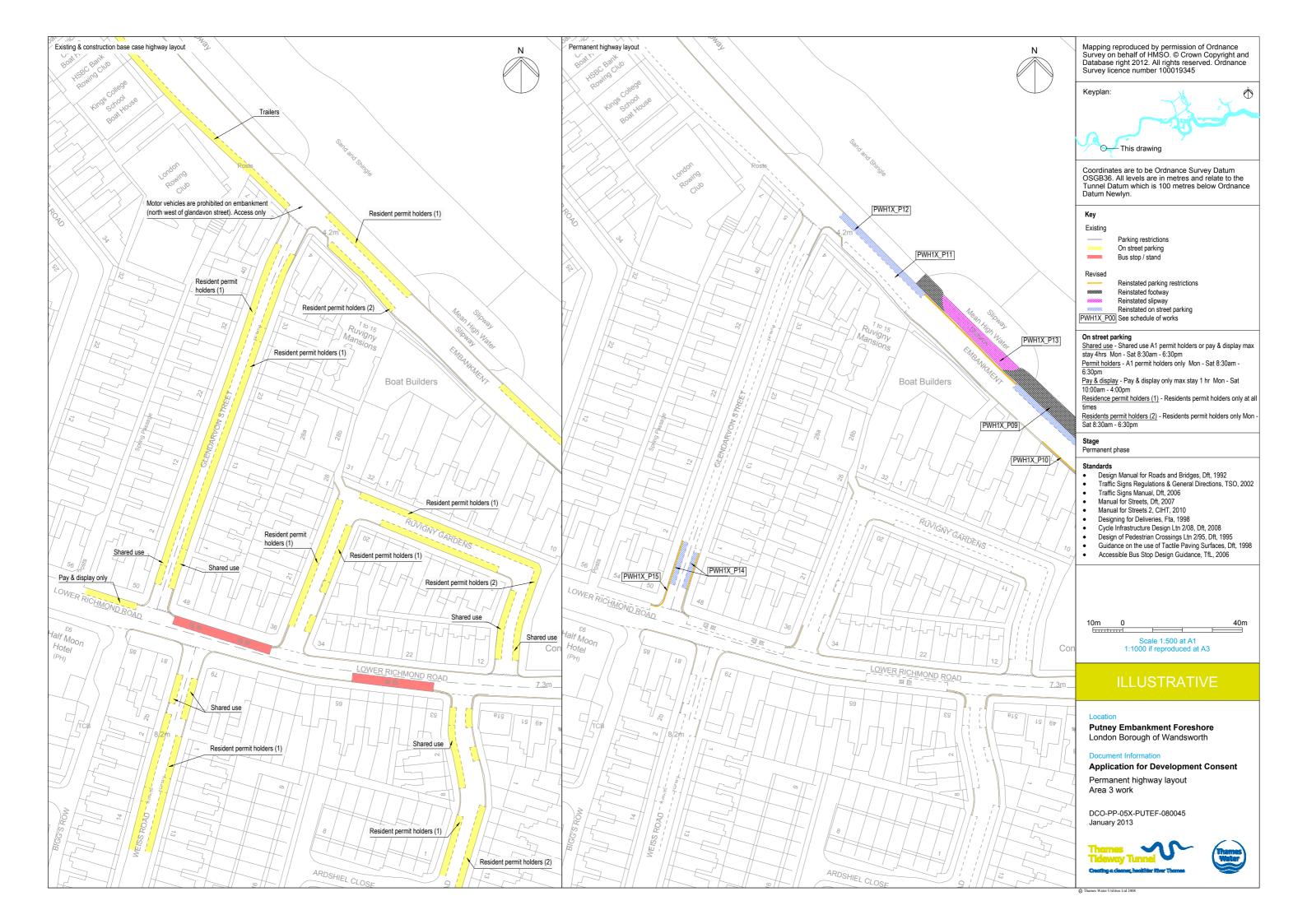















Copyright notice

Copyright © Thames Water Utilities Limited January 2013. All rights reserved.

Any plans, drawings, designs and materials (materials) submitted by Thames Water Utilities Limited (Thames Water) as part of this application for Development Consent to the Planning Inspectorate are protected by copyright. You may only use this material (including making copies of it) in order to (a) inspect those plans, drawings, designs and materials at a more convenient time or place; or (b) to facilitate the exercise of a right to participate in the pre-examination or examination stages of the application which is available under the Planning Act 2008 and related regulations. Use for any other purpose is prohibited and further copies must not be made without the prior written consent of Thames Water.

Thames Water Utilities Limited

Clearwater Court, Vastern Road, Reading RG1 8DB

The Thames Water logo and Thames Tideway Tunnel logo are © Thames Water Utilities Limited. All rights reserved.

