# **Thames Tideway Tunnel** Thames Water Utilities Limited

# **Application for Development Consent**

Application Reference Number: WWO10001

# **Book of Plans**


Doc Ref: **2.05** 

### **Acton Storm Tanks**

APFP Regulations 2009: Regulation **5(2)(k), (o)** 







# **Application for Development Consent: Book of Plans**

## **List of Volumes**

Вох	Volume	Section	Location	Drawing type or site location
61	1	1	Project-wide drawings	Works plan and sections
		2	Project-wide drawings	Land acquisition plans
		3	Project-wide drawings	Land plans
		4	Project-wide drawings	Crown and special category land plans
		5	Site drawings	Acton Storm Tanks
		6	Site drawings	Hammersmith Pumping Station
	2	7	Site drawings	Barn Elms
		8	Site drawings	Putney Embankment Foreshore
		9	Site drawings	Carnwath Road Riverside
		10	Site drawings	Dormay Street
		11	Site drawings	King George's Park
	3	12	Site drawings	Falconbrook Pumping Station
		13	Site drawings	Cremorne Wharf Depot
		14	Site drawings	Chelsea Embankment Foreshore
		15	Site drawings	Kirtling Street
62		16	Site drawings	Heathwall Pumping Station
	4	17	Site drawings	Albert Embankment Foreshore
		18	Site drawings	Victoria Embankment Foreshore
		19	Site drawings	Blackfriars Bridge Foreshore
		20	Site drawings	Shad Thames Pumping Station
	5	21	Site drawings	Chambers Wharf
		22	Site drawings	Earl Pumping Station
		23	Site drawings	Deptford Church Street
		24	Site drawings	Greenwich Pumping Station
		25	Site drawings	King Edward Memorial Park Foreshore
	6	26	Site drawings	Bekesbourne Street
		27	Site drawings	Abbey Mils Pumping Station
		28	Site drawings	Beckton Sewage Treatment Works.
		29	Project-wide drawings	Ventilation columns

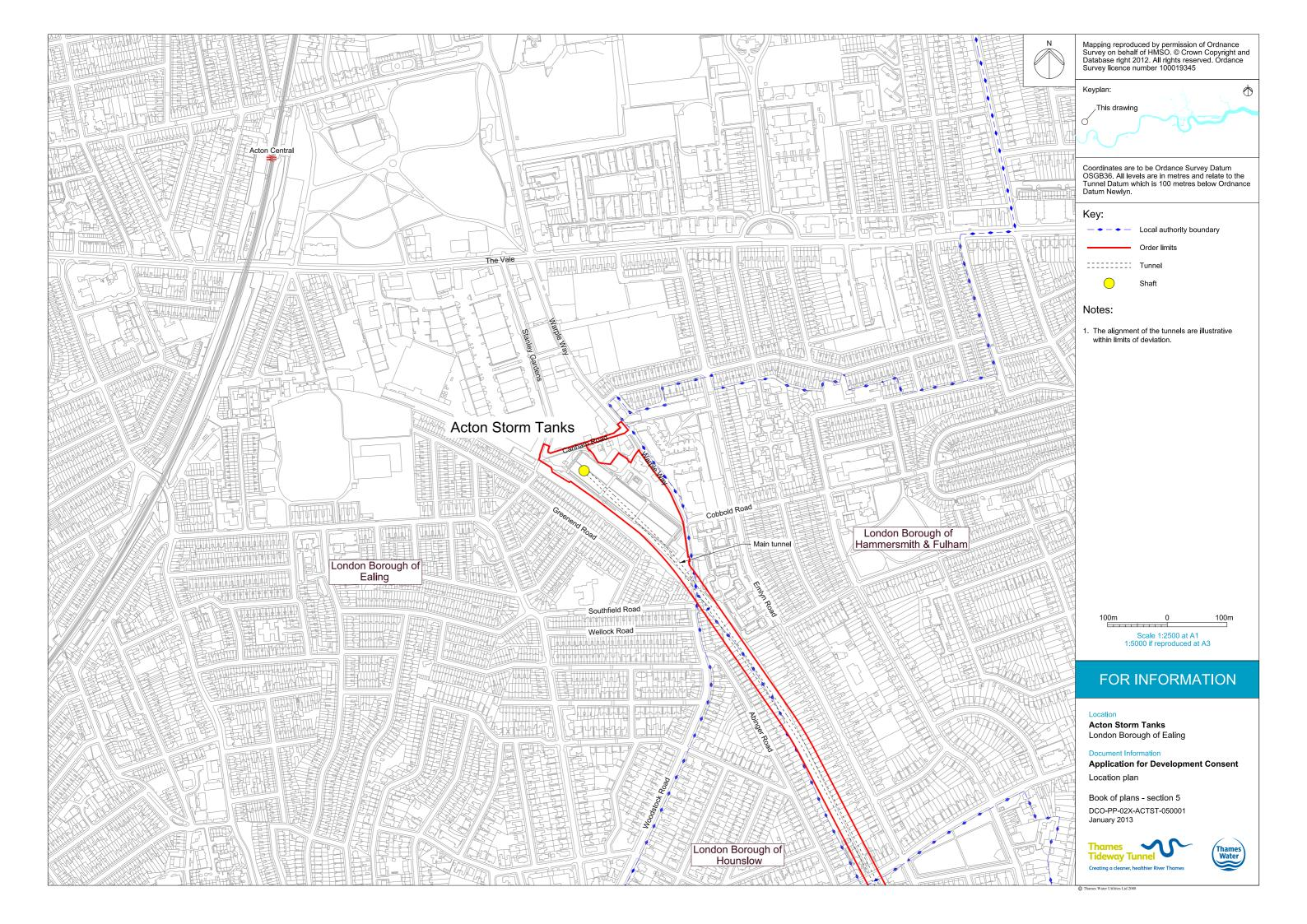
This volume is Volume 2

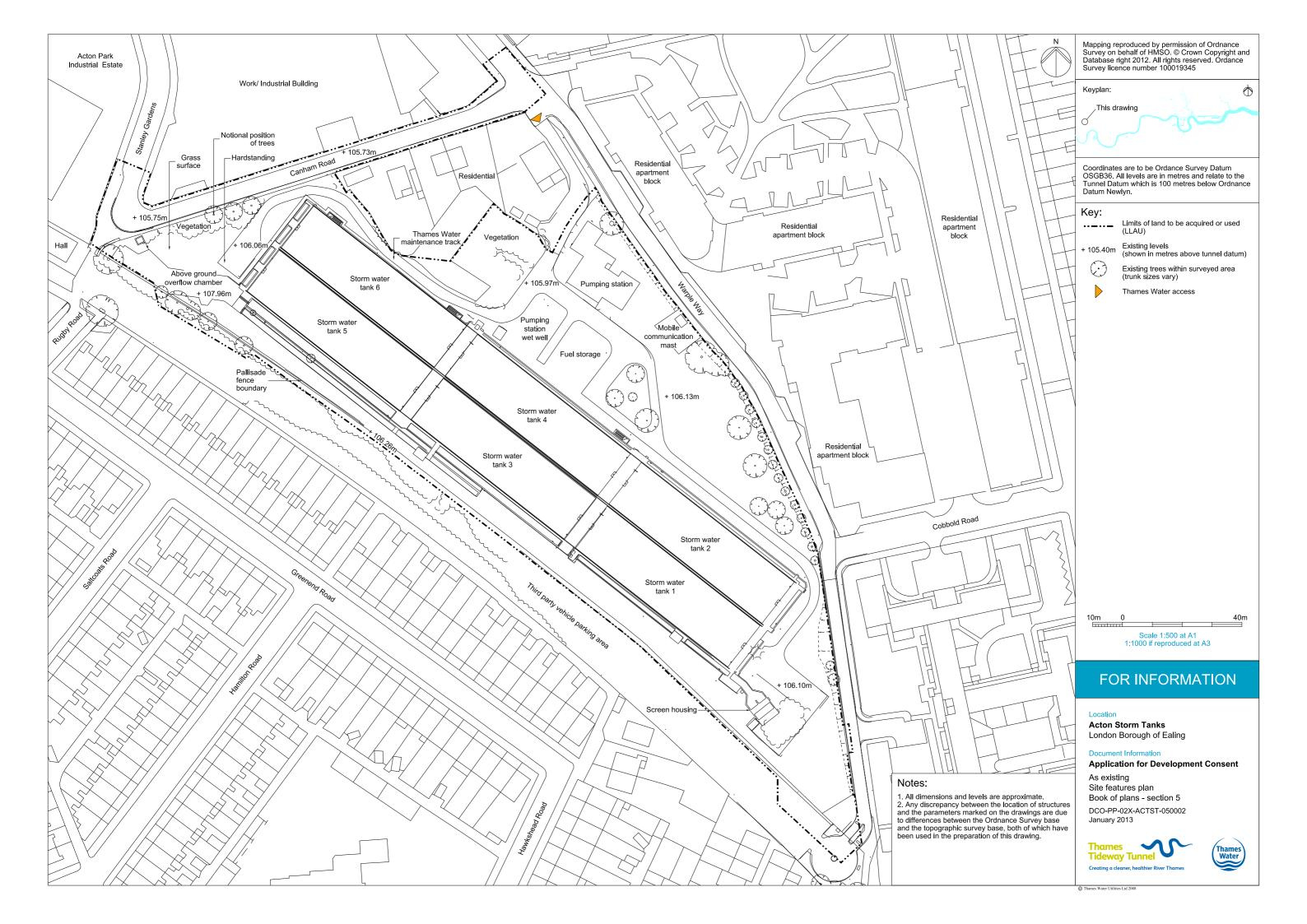
# Volume 2

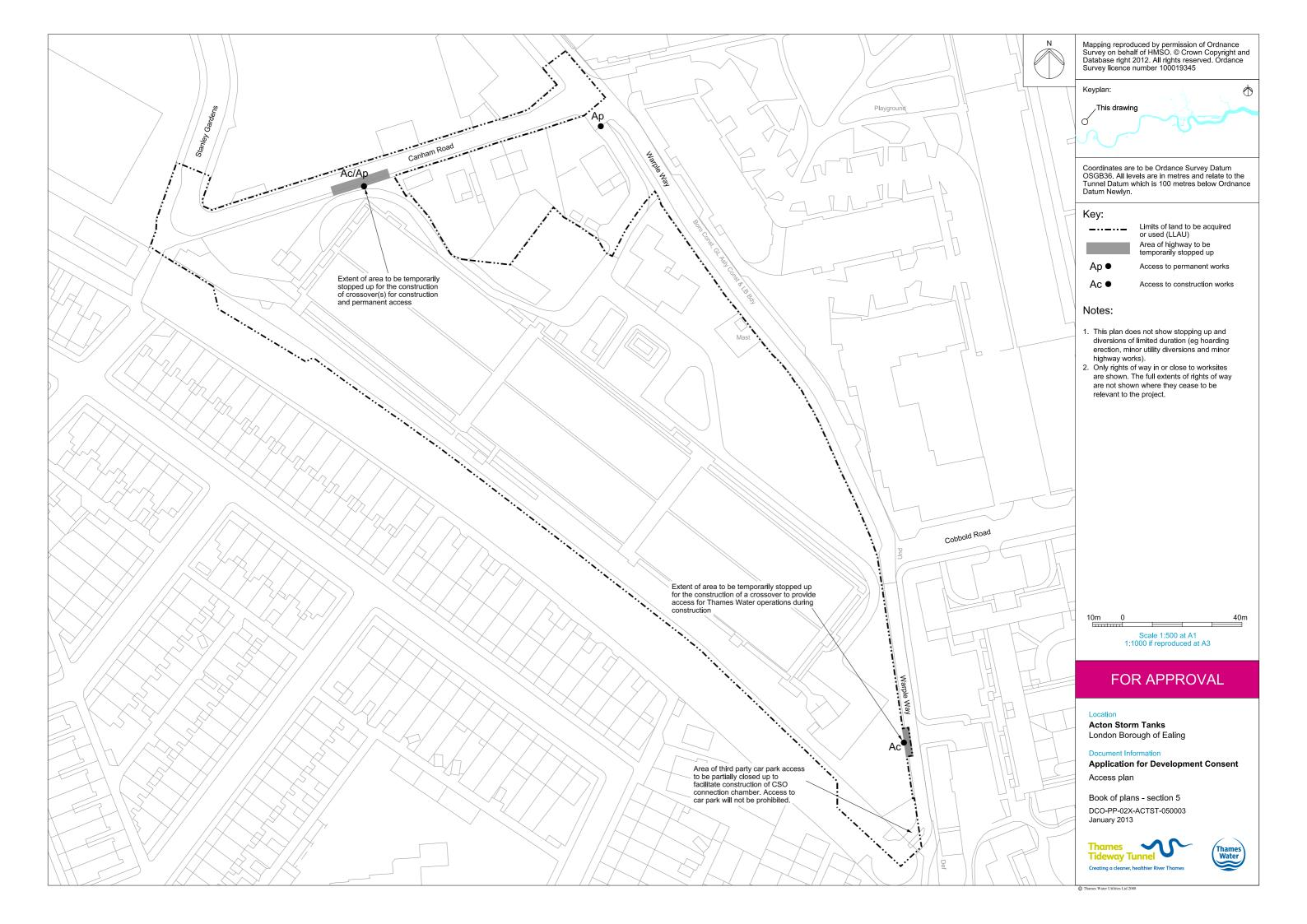
# **List of contents**

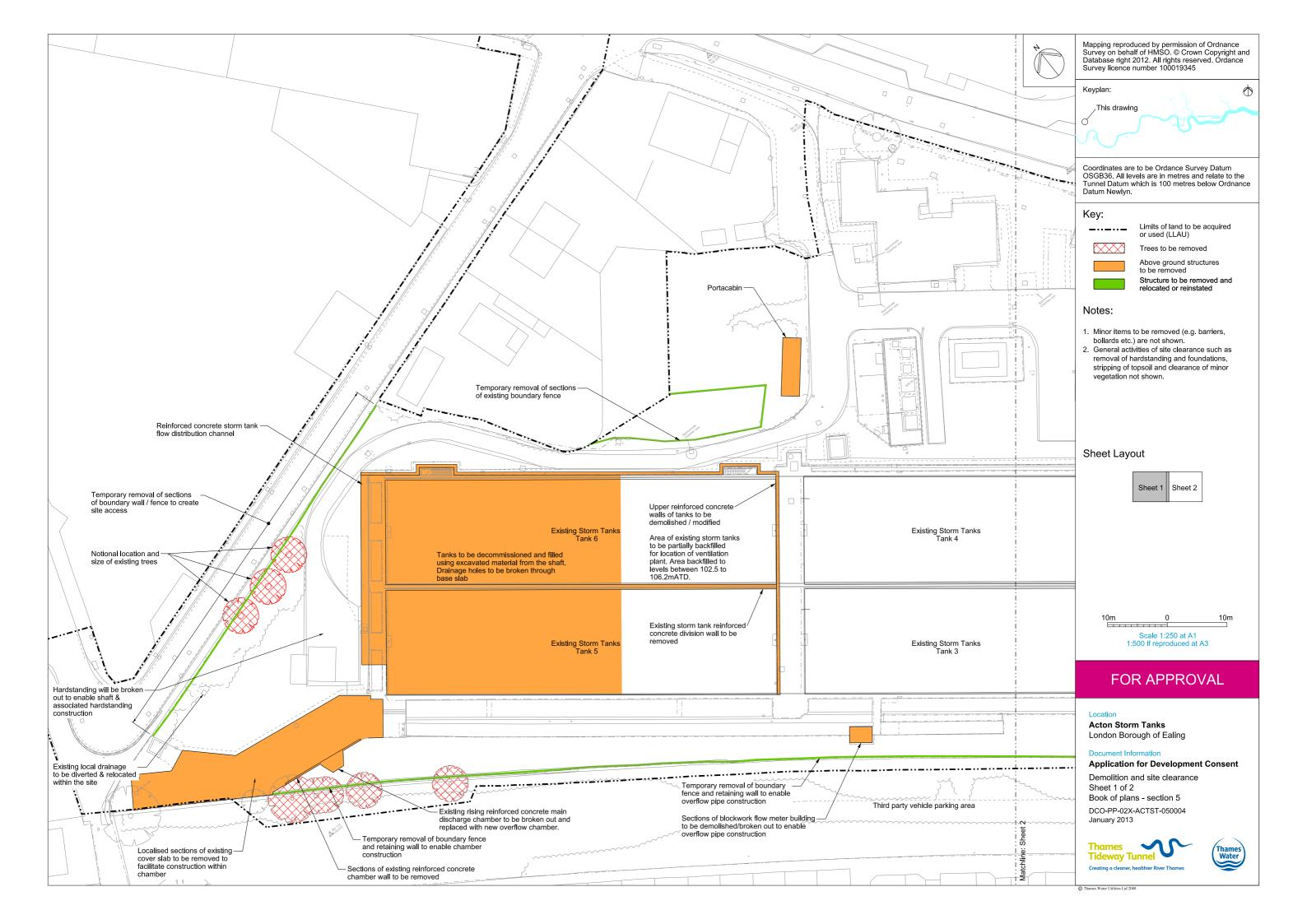
Drawing Title	Sheet No.	Drawing number
Section 5: Acton Storm Tanks		
Location plan		DCO-PP-02X-ACTST-050001
As existing site features plan		DCO-PP-02X-ACTST-050002
Access plan		DCO-PP-02X-ACTST-050003
Demolition and site clearance	1 of 2	DCO-PP-02X-ACTST-050004
Demolition and site clearance	2 of 2	DCO-PP-02X-ACTST-050005
Site works parameter plan		DCO-PP-02X-ACTST-050006
Site works parameter key plan		DCO-PP-02X-ACTST-050007
Permanent works layout	1 of 2	DCO-PP-02X-ACTST-050008
Permanent works layout	2 of 2	DCO-PP-02X-ACTST-050009
Proposed landscape plan - overall		DCO-PP-02X-ACTST-050010
Proposed landscape plan - shaft area		DCO-PP-02X-ACTST-050011
Section AA		DCO-PP-02X-ACTST-050012
As existing and proposed north elevation		DCO-PP-02X-ACTST-050013
As existing and proposed east elevation		DCO-PP-02X-ACTST-050014
Ventilation column design intent		DCO-PP-02X-ACTST-050015
Construction phases - phase 1 Site setup and shaft construction		DCO-PP-02X-ACTST-050016
Construction phases - phase 2 Other structures and secondary lining		DCO-PP-02X-ACTST-050017
Highway layout during construction (Area 1)*		DCO-PP-02X-ACTST-050022
Highway layout during construction (Area 2)*		DCO-PP-02X-ACTST-050023
Highway layout during construction (Area 3)*		DCO-PP-02X-ACTST-050024
Permanent highway layout - Area 1 work*		DCO-PP-02X-ACTST-050025
Permanent highway layout - Area 2 work*		DCO-PP-02X-ACTST-050026
Permanent highway layout - Area 3 work*		DCO-PP-02X-ACTST-050027

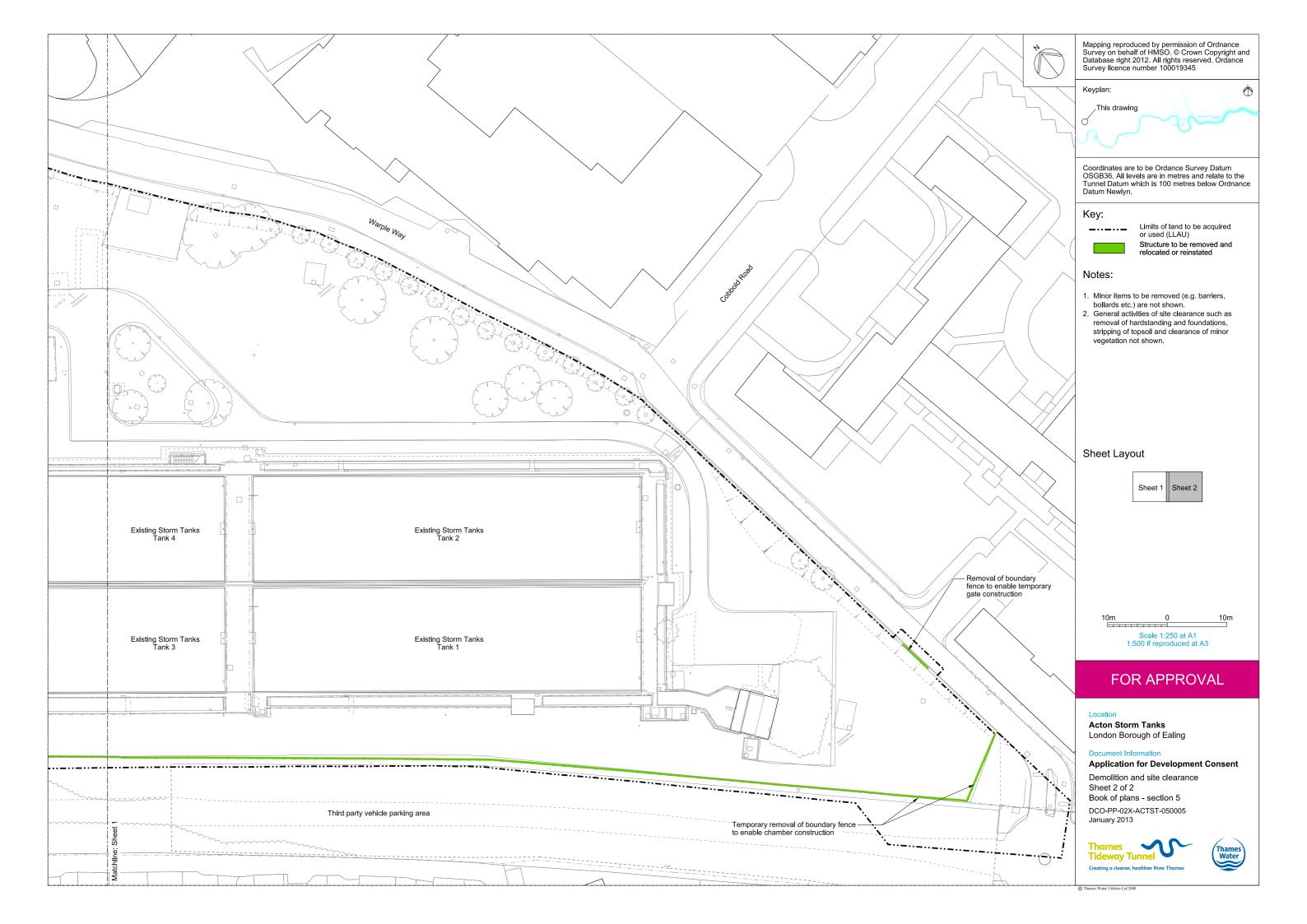
<sup>\*</sup> Schedules of associated highway works are located in the *Transport Assessment*, which accompanies the application

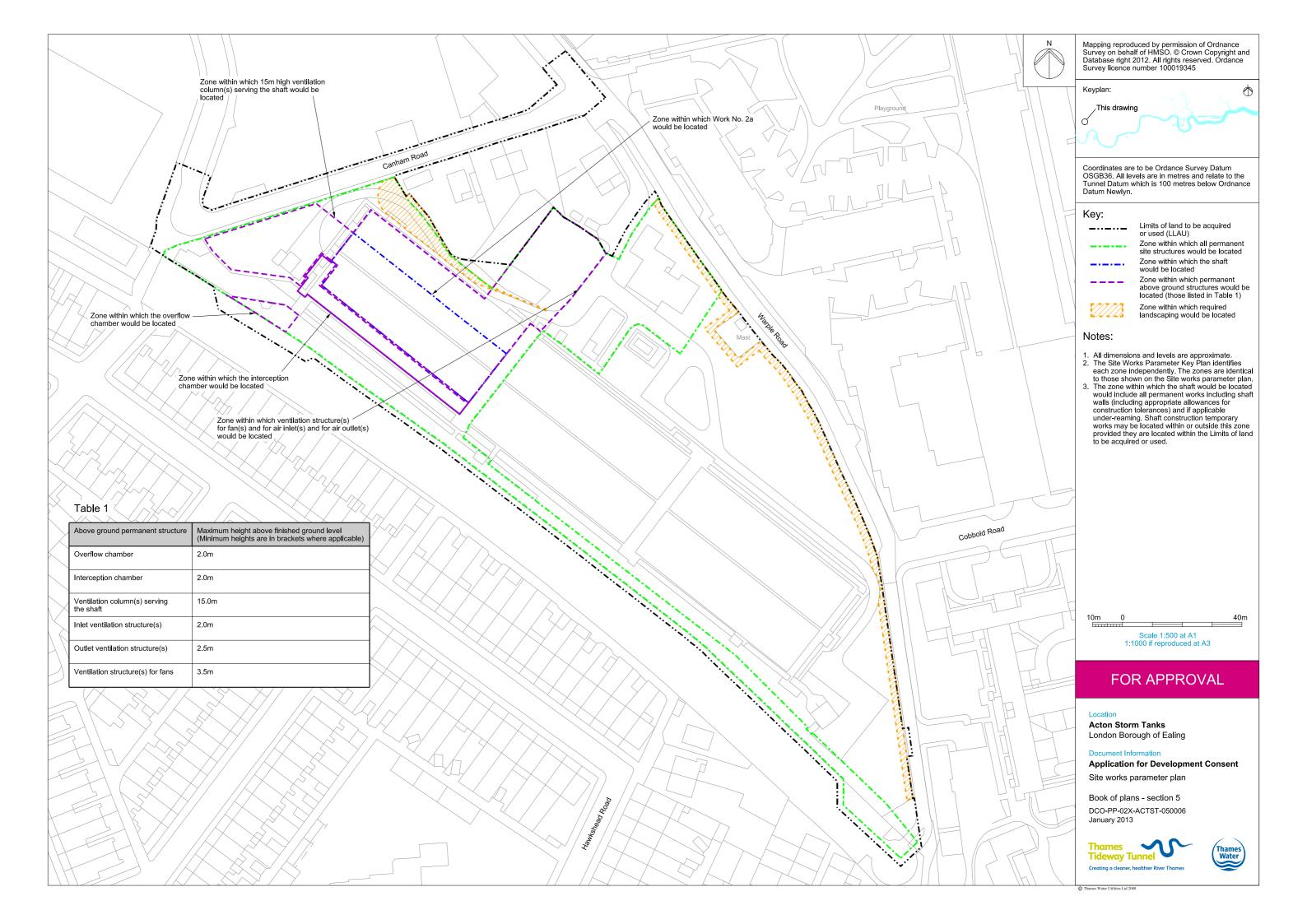




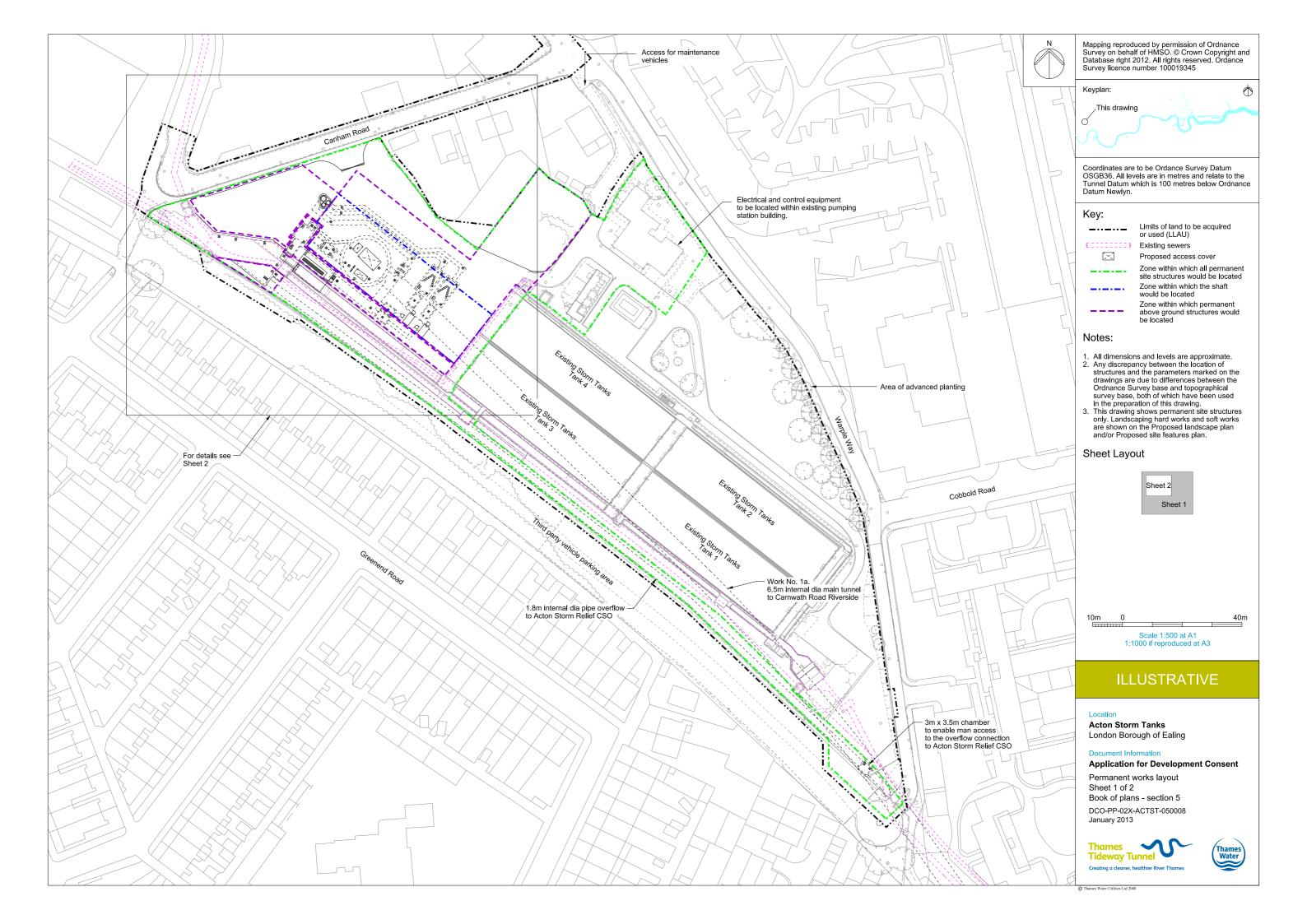


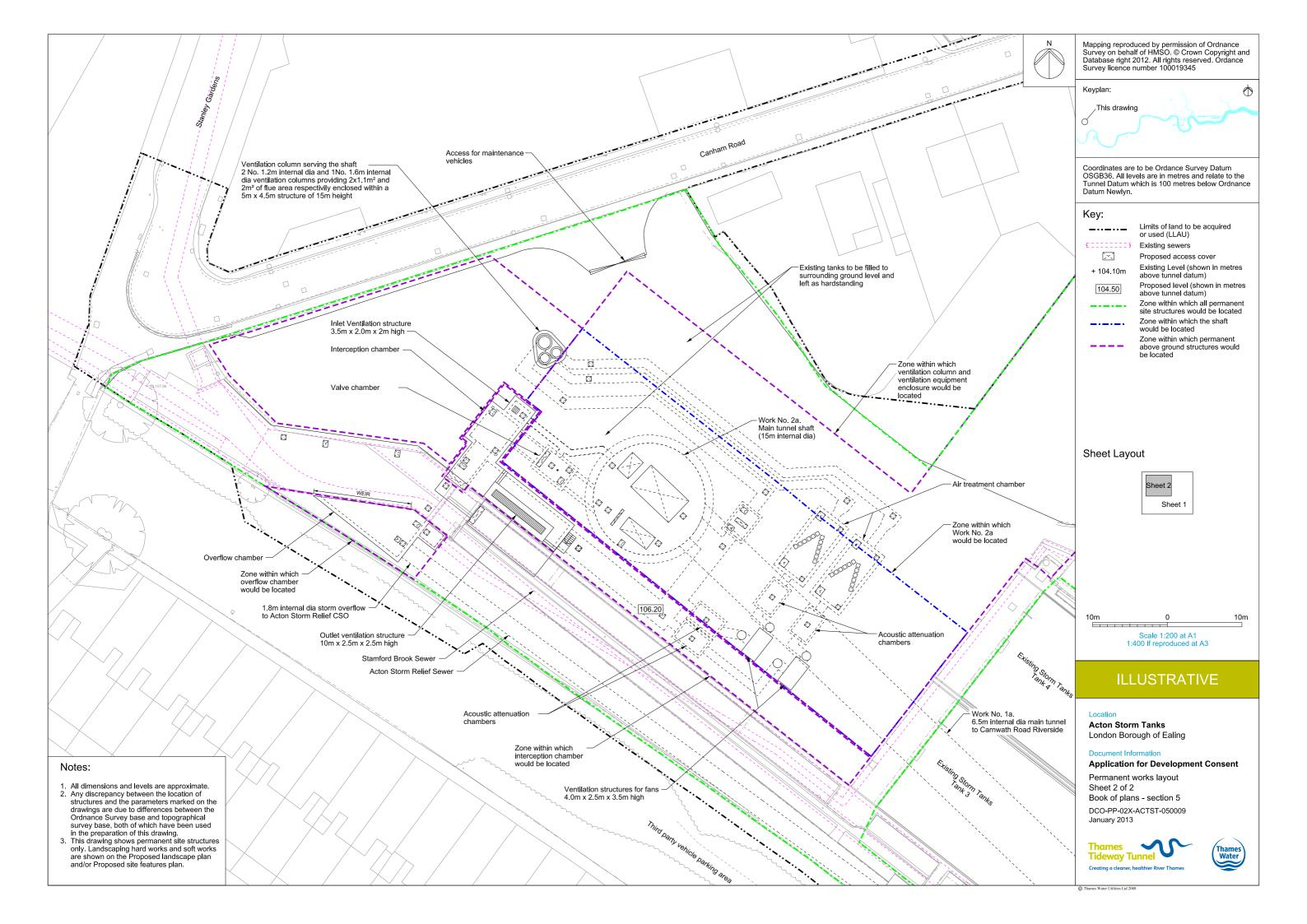


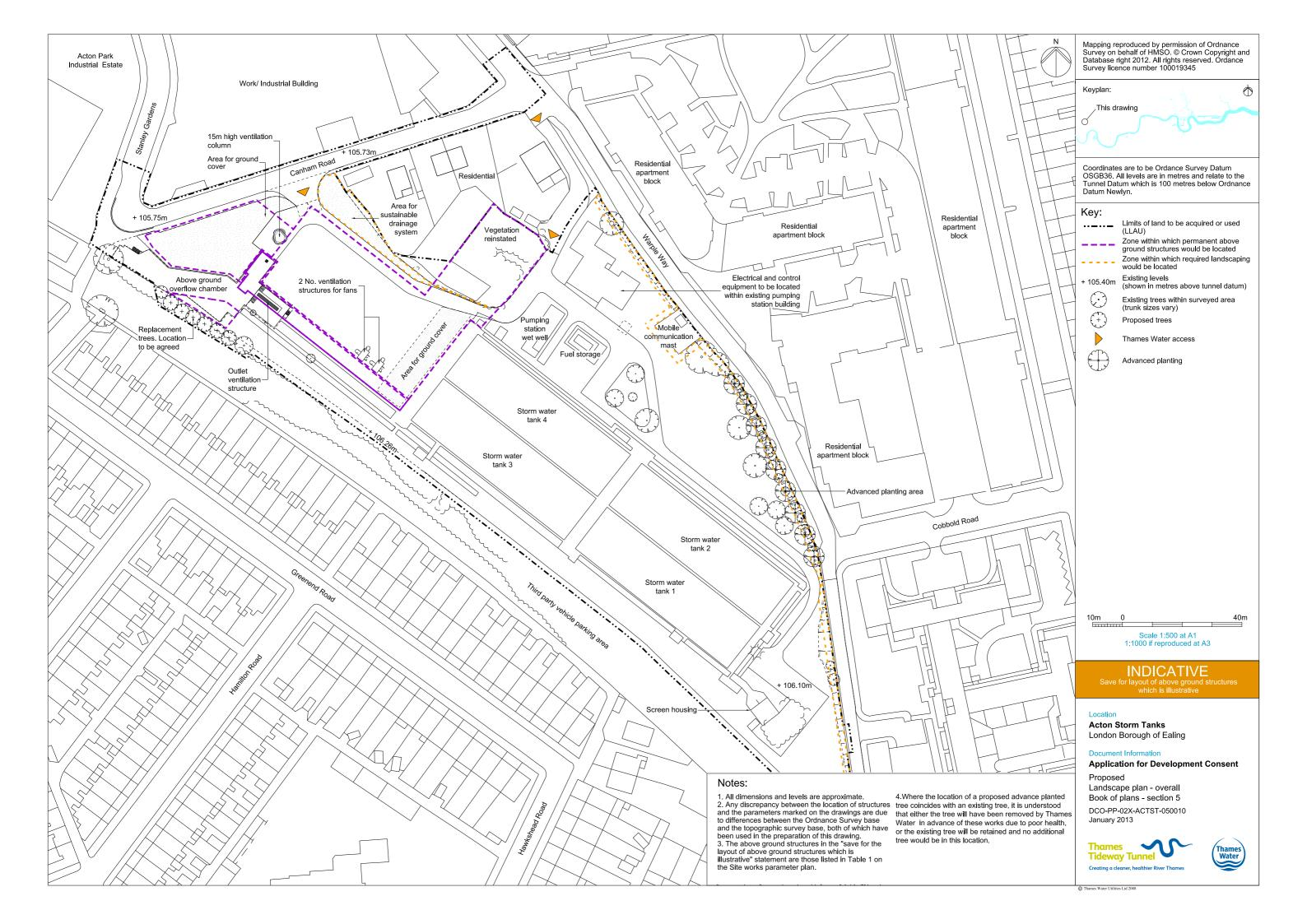


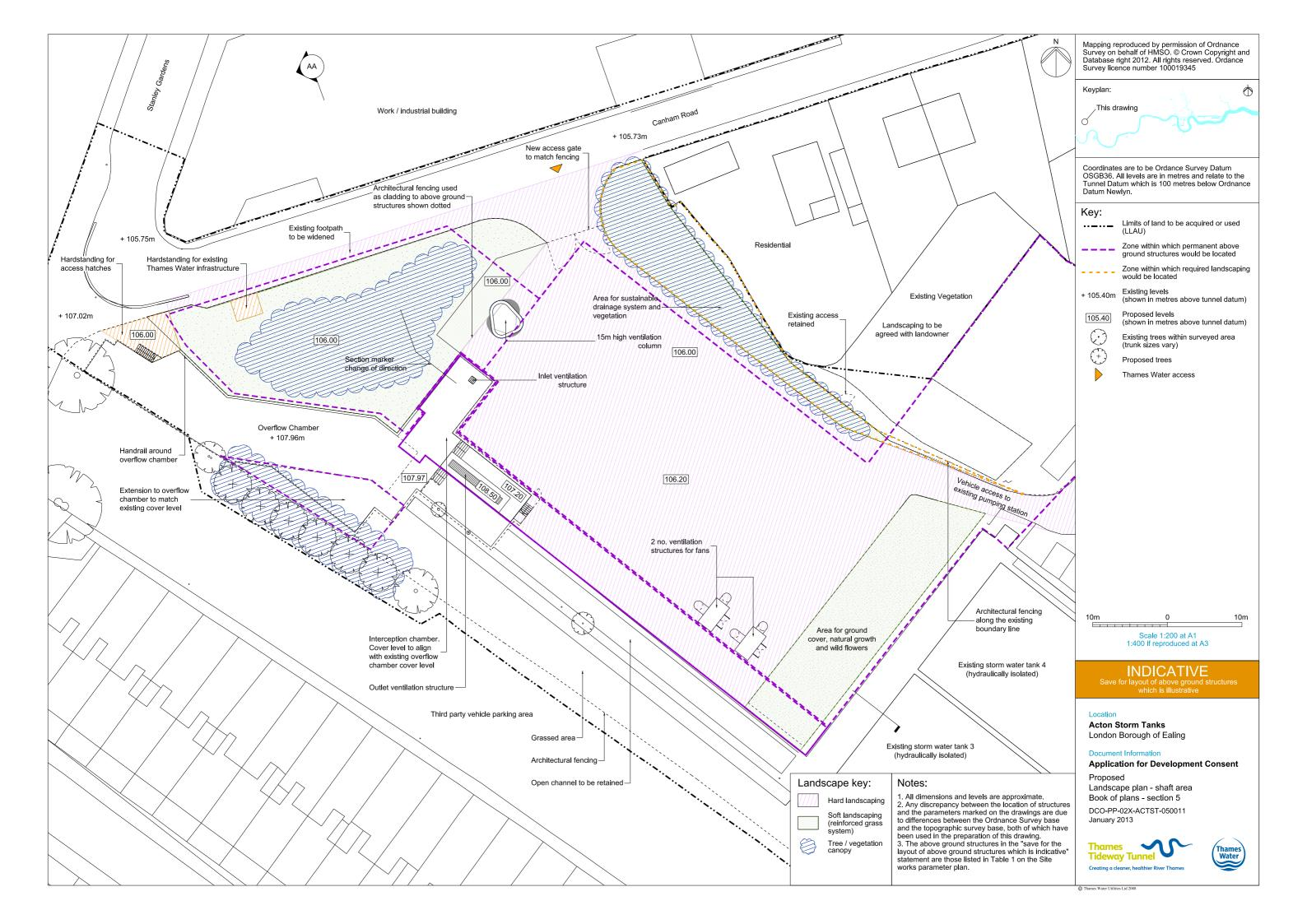


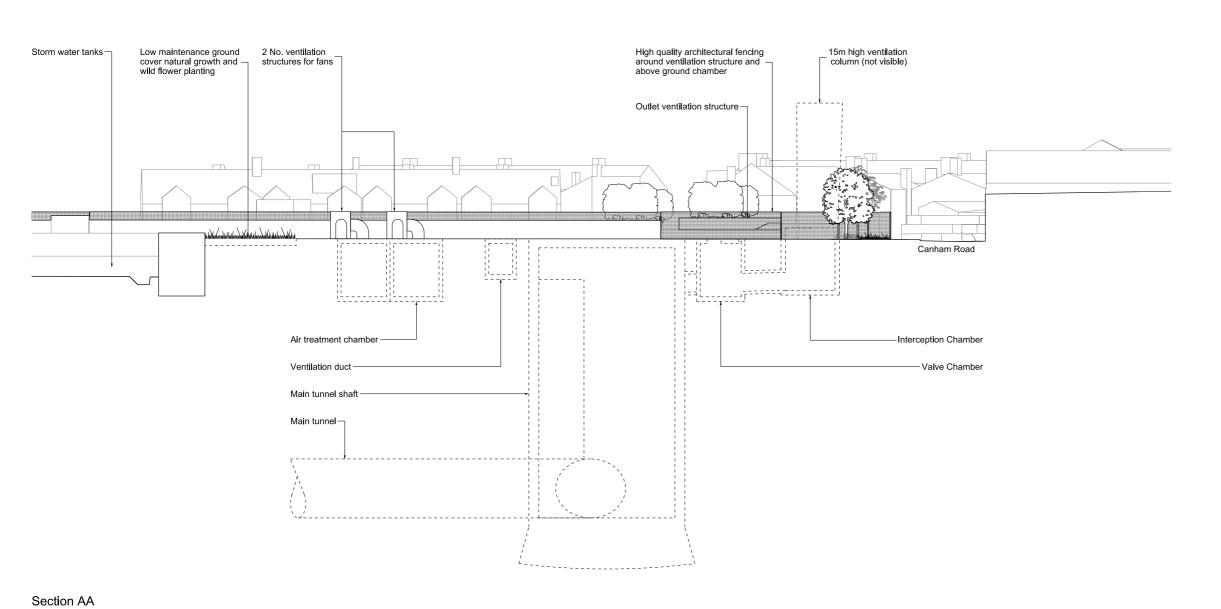












Mapping reproduced by permission of Ordnance Survey on behalf of HMSO. © Crown Copyright and Database right 2012. All rights reserved. Ordance Survey licence number 100019345

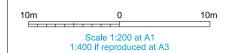
Keyplan:

This drawing

Coordinates are to be Ordance Survey Datum OSGB36. All levels are in metres and relate to the Tunnel Datum which is 100 metres below Ordnance Datum Newlyn.

#### Notes:

All dimensions and levels are approximate.
 The purpose of this section is to illustrate the scale of the below ground infrastructure to be provided.



### **ILLUSTRATIVE**

#### Location

Acton Storm Tanks London Borough of Ealing

#### Document Information

Application for Development Consent

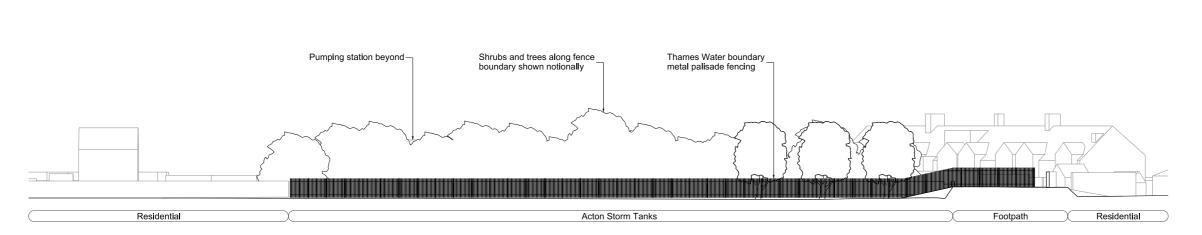
Section AA

Book of plans - section 5 DCO-PP-02X-ACTST-050012 January 2013

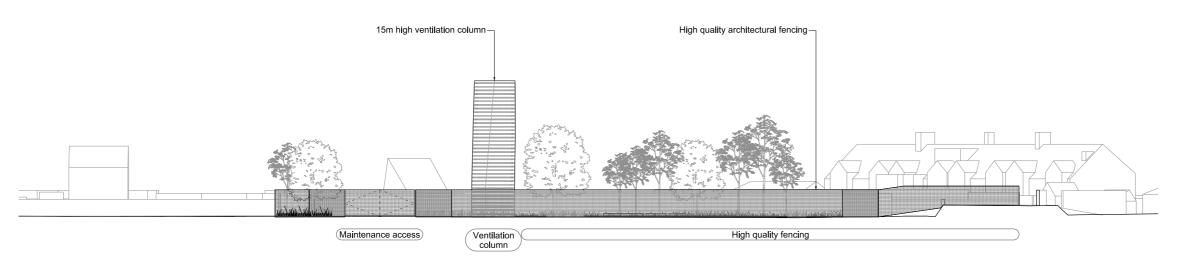
Thames Tideway Tunnel



Thames Water Utilities Ltd 2008

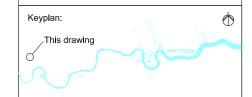


#### As existing North elevation



Proposed North elevation

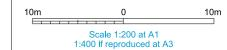
Mapping reproduced by permission of Ordnance Survey on behalf of HMSO. © Crown Copyright and Database right 2012. All rights reserved. Ordance Survey licence number 100019345



Coordinates are to be Ordance Survey Datum OSGB36. All levels are in metres and relate to the Tunnel Datum which is 100 metres below Ordnance Datum Newlyn.

#### Notes:

1. All dimensions and levels are approximate.



# ILLUSTRATIVE

#### Locatio

Acton Storm Tanks London Borough of Ealing

#### Document Information

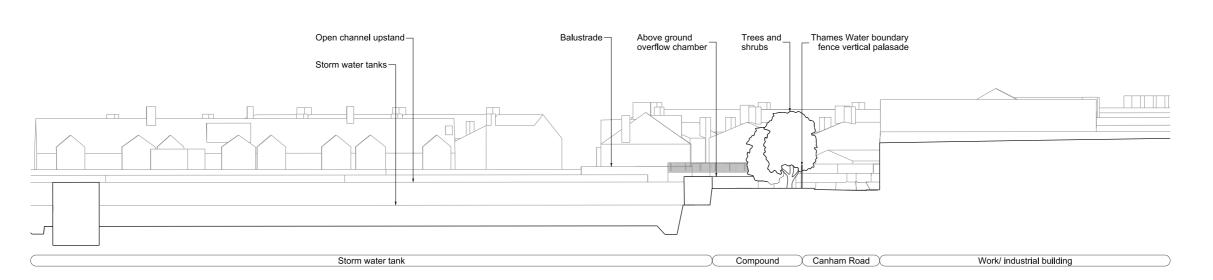
#### Application for Development Consent

As existing and proposed North elevation Book of plans - section 5 DCO-PP-02X-ACTST-050013 January 2013

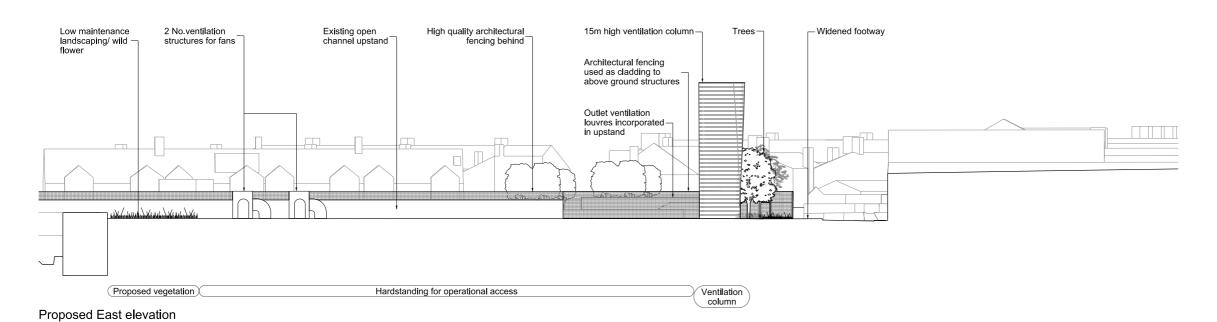




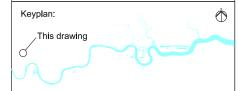
↑ Thames Water Utilities Ltd 2008



#### As existing East elevation



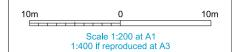
Mapping reproduced by permission of Ordnance Survey on behalf of HMSO. © Crown Copyright and Database right 2012. All rights reserved. Ordance Survey licence number 100019345



Coordinates are to be Ordance Survey Datum OSGB36. All levels are in metres and relate to the Tunnel Datum which is 100 metres below Ordnance Datum Newlyn.

#### Notes:

1. All dimensions and levels are approximate.



### **ILLUSTRATIVE**

London Borough of Ealing

#### Document Information


#### **Application for Development Consent**

East elevation Book of plans - section 5 DCO-PP-02X-ACTST-050014





**Acton Storm Tanks** As existing and proposed January 2013



Ventilation column profile rotates over its

Precast concrete panel cladding-

Bottom of ventilation column

North elevation

Top of ventilation column-

height

Plan

Scale 1:50

Mapping reproduced by permission of Ordnance Survey on behalf of HMSO. © Crown Copyright and Database right 2012. All rights reserved. Ordance Survey licence number 100019345


Keyplan:

This drawing

Coordinates are to be Ordance Survey Datum OSGB36. All levels are in metres and relate to the Tunnel Datum which is 100 metres below Ordnance Datum Newlyn.

#### Notes:

1. All dimensions and levels are approximate.



### **ILLUSTRATIVE**

#### Locat

Acton Storm Tanks London Borough of Ealing

#### Document Information

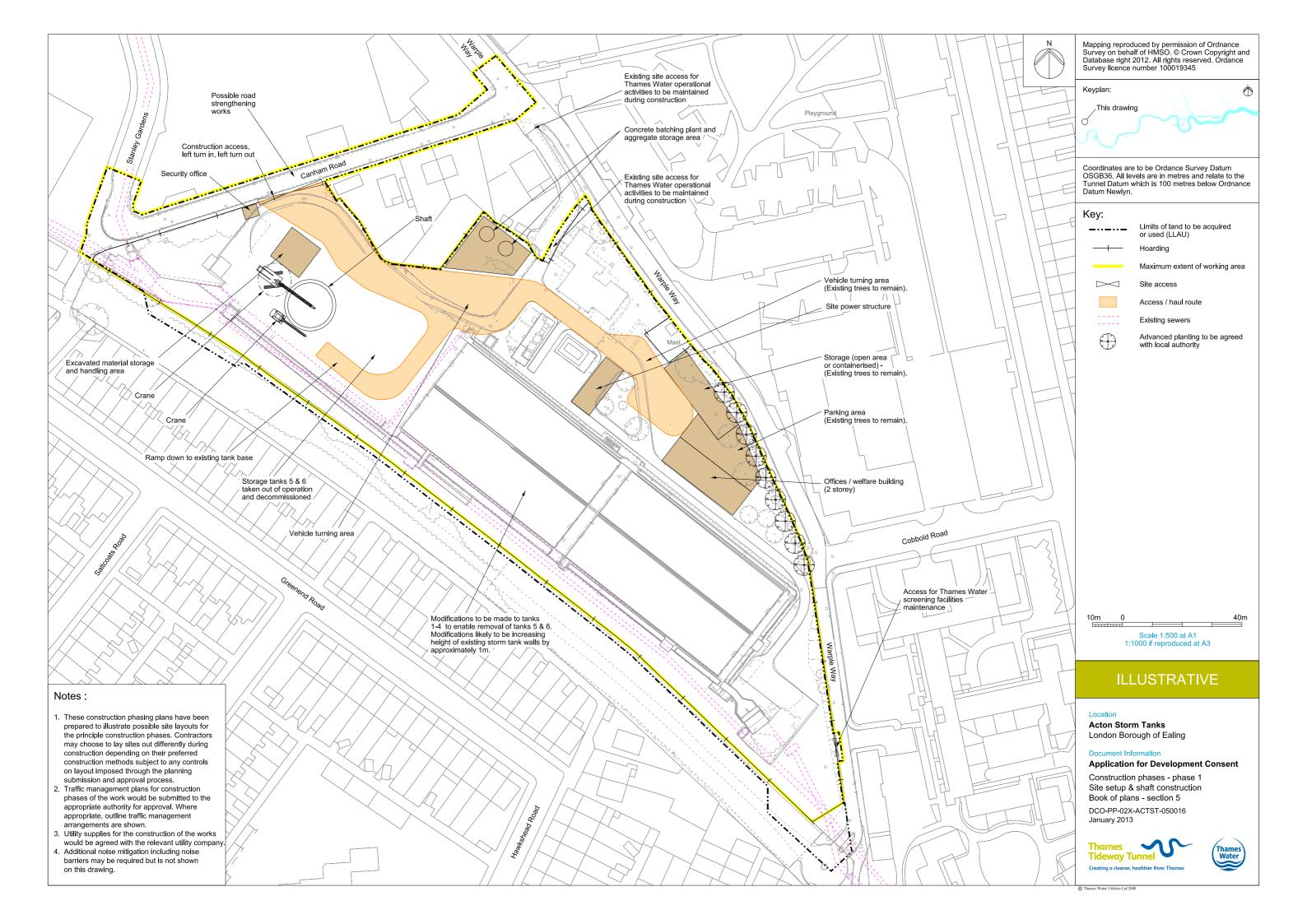
#### Application for Development Consent

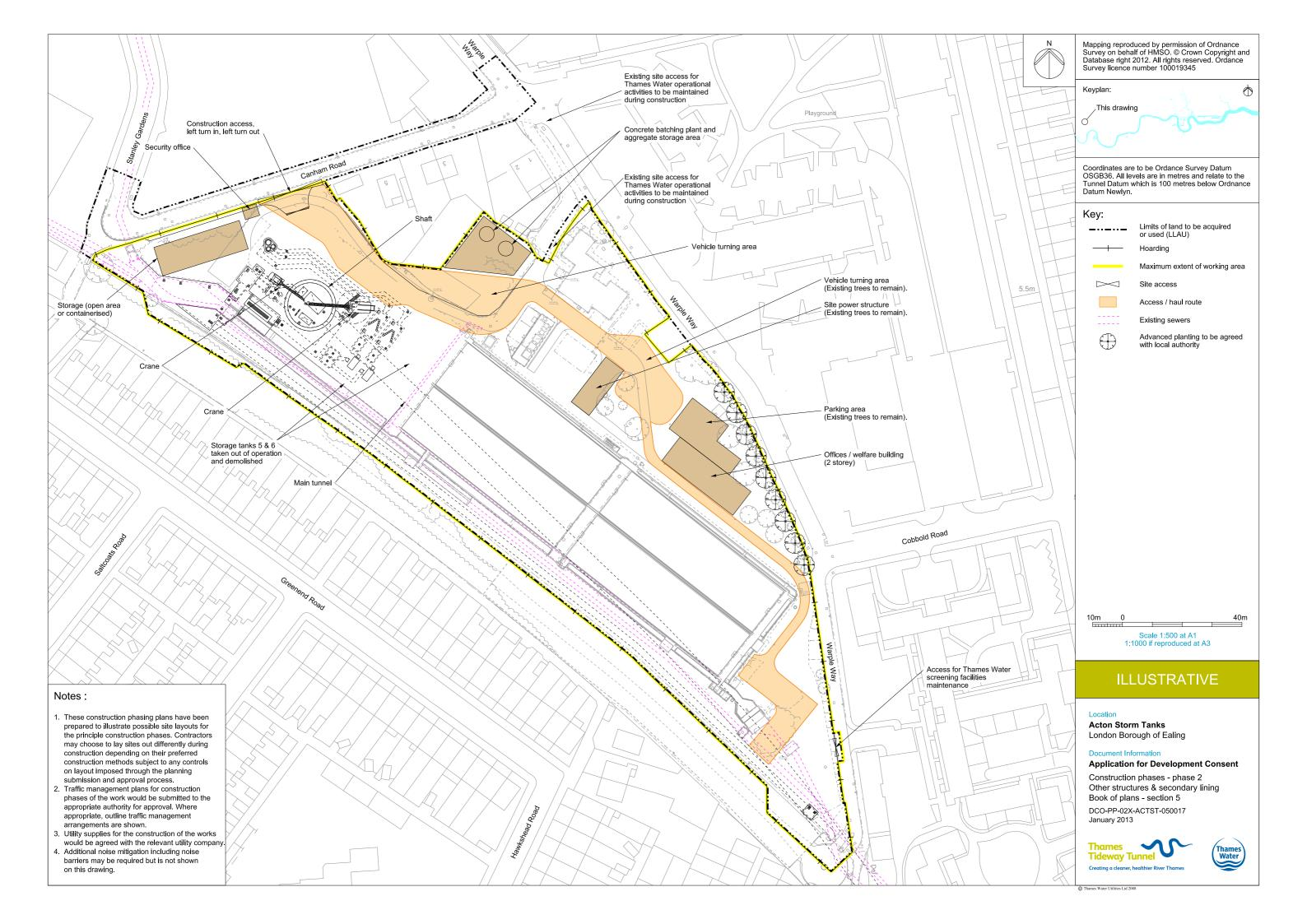
Ventilation column design intent

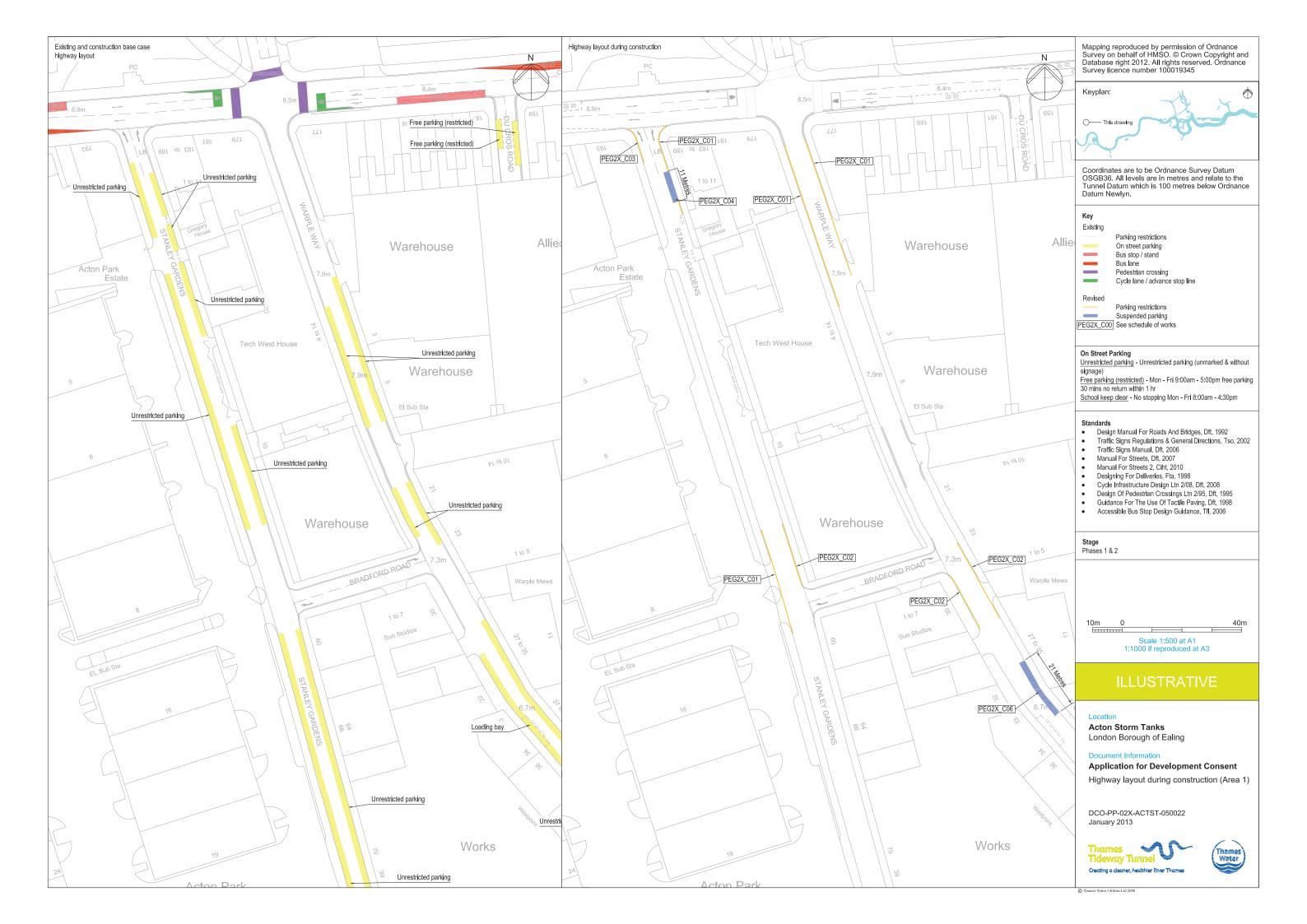
Book of plans - section 5 DCO-PP-02X-ACTST-050015 January 2013

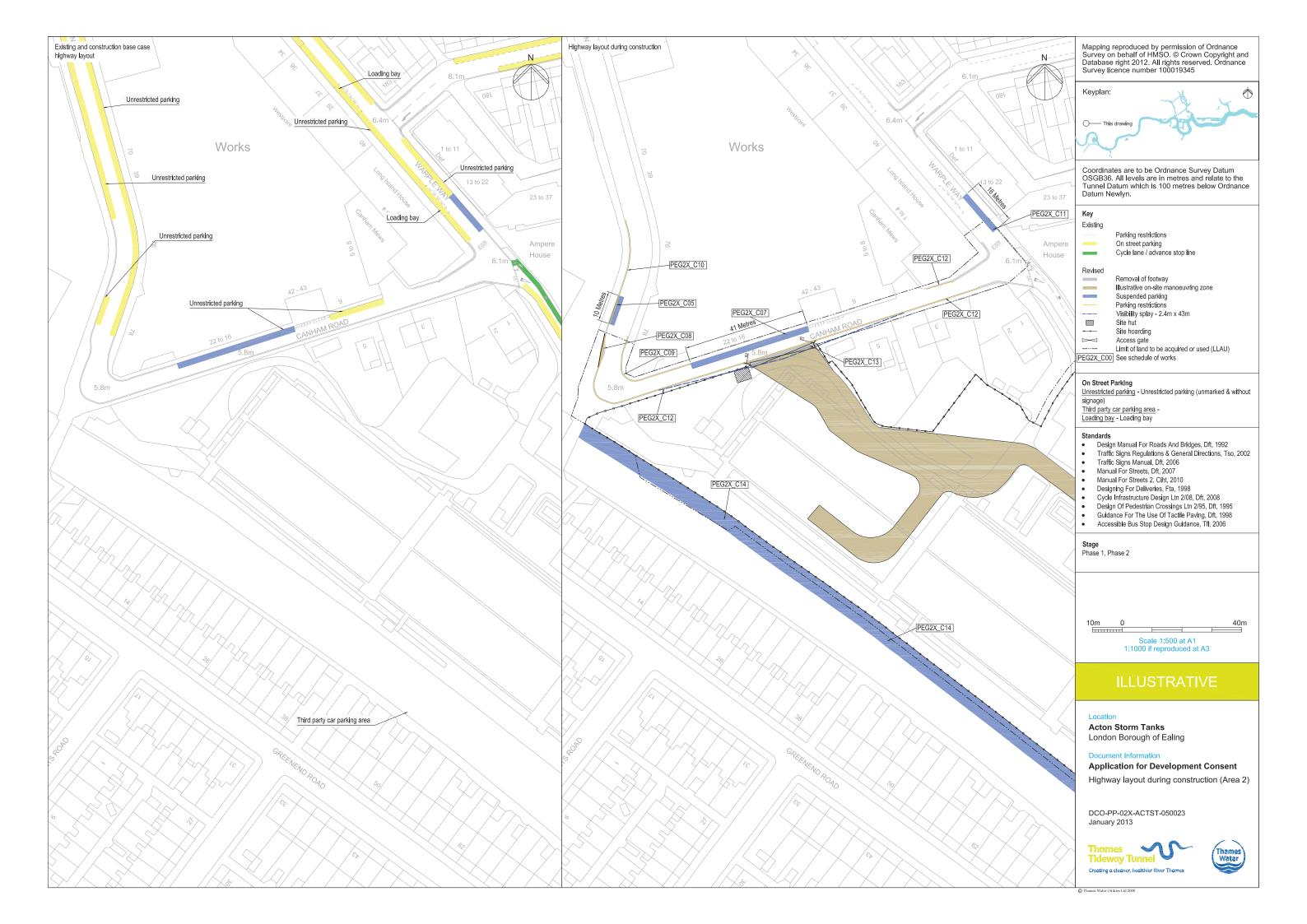


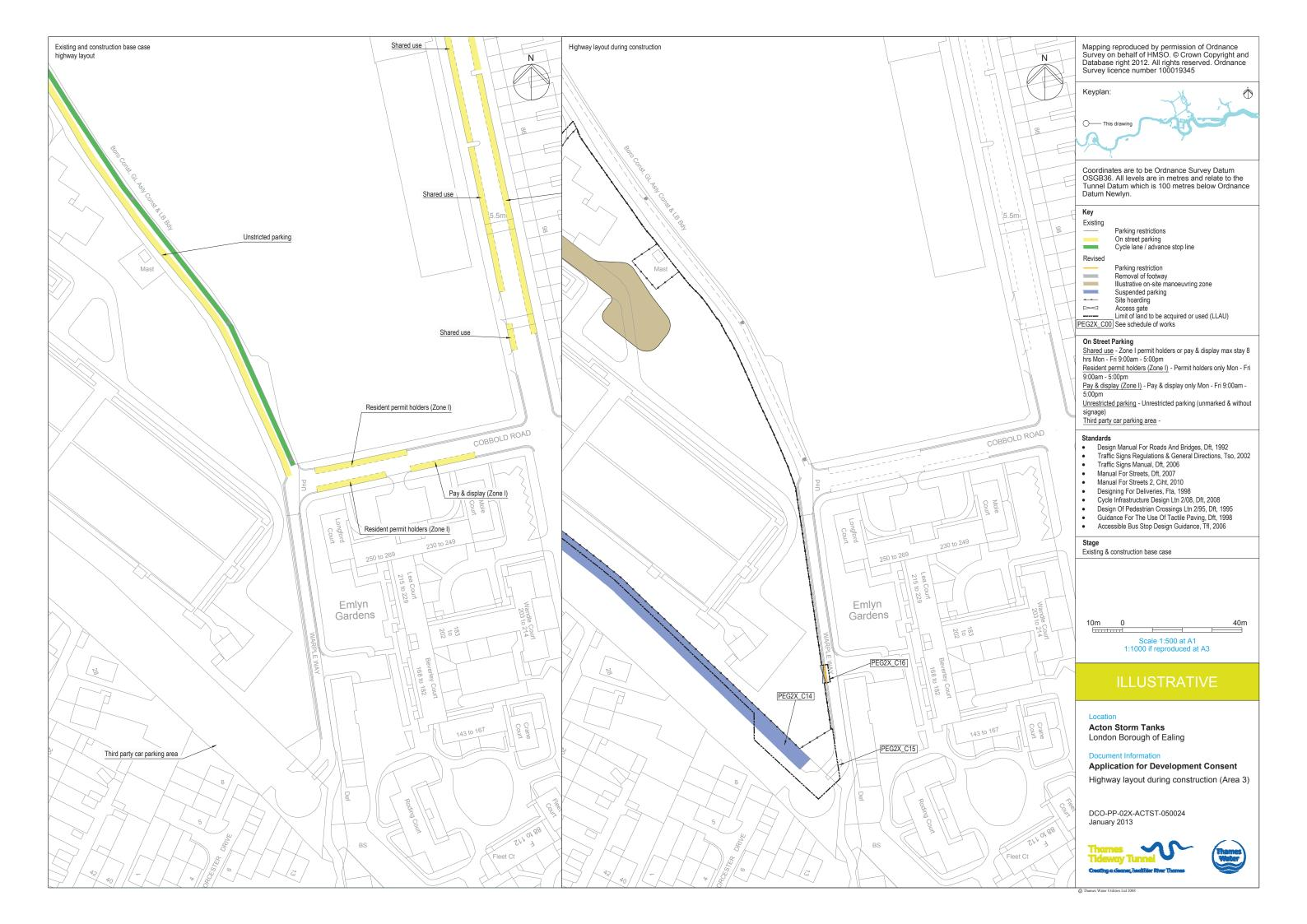


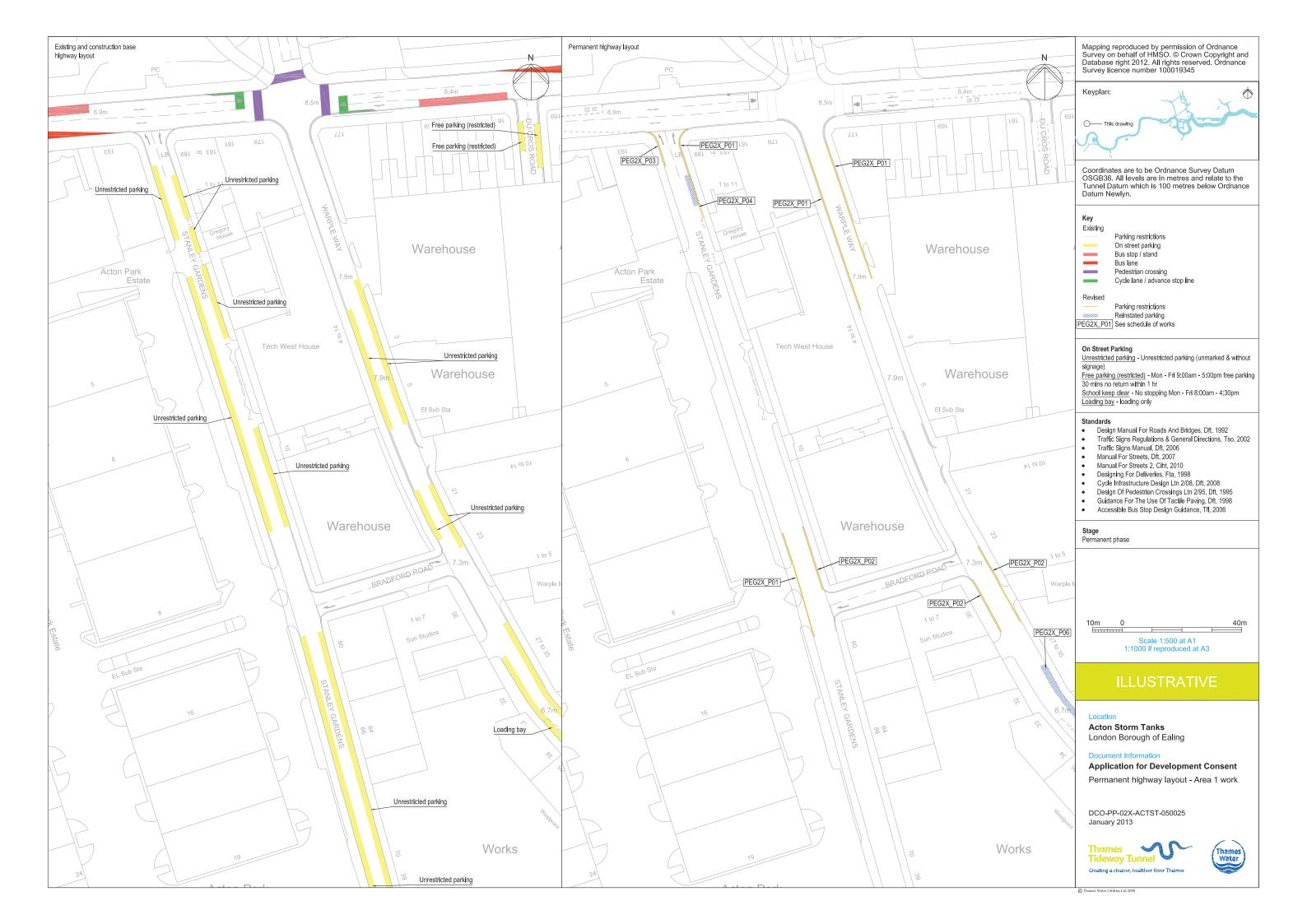


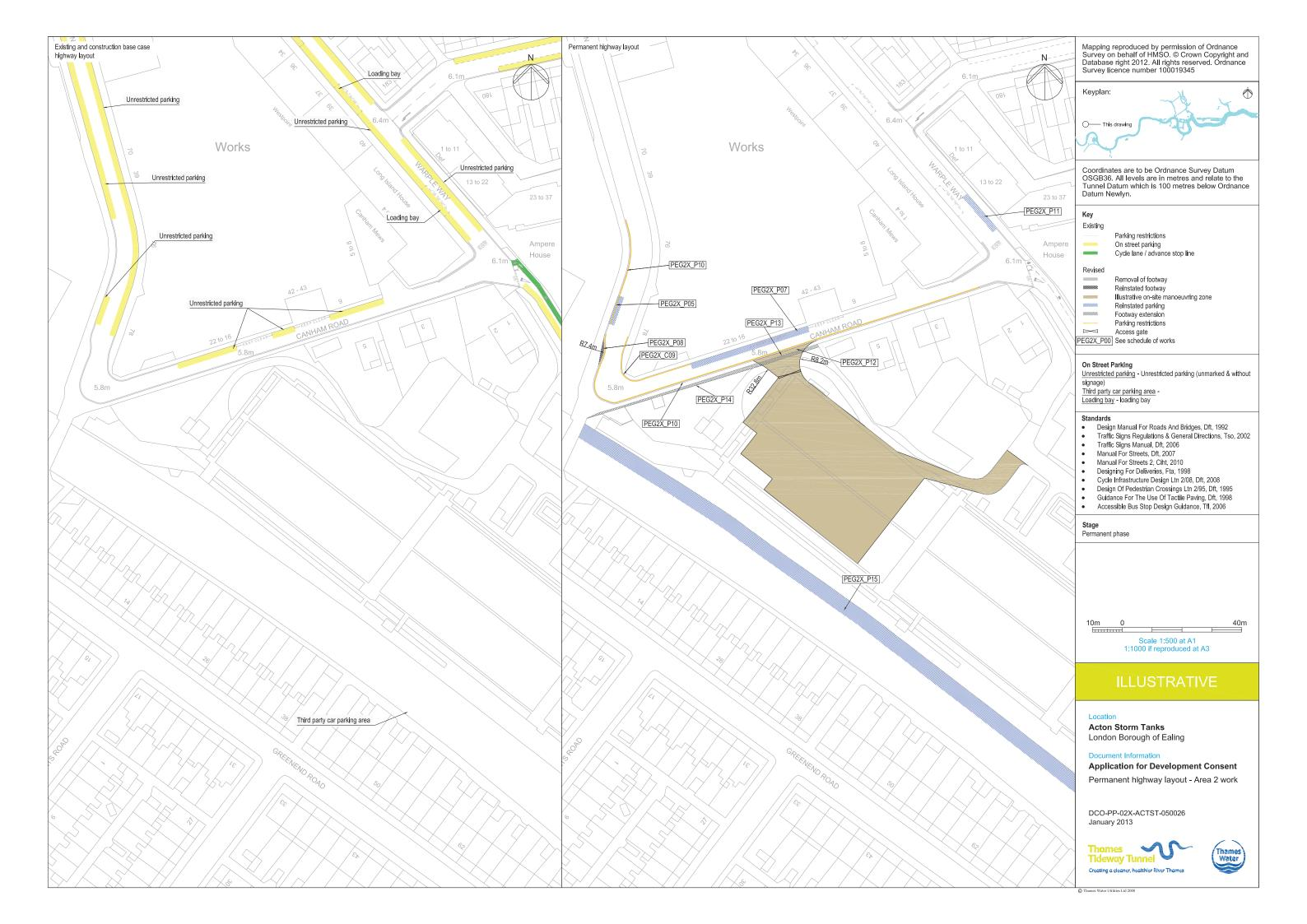


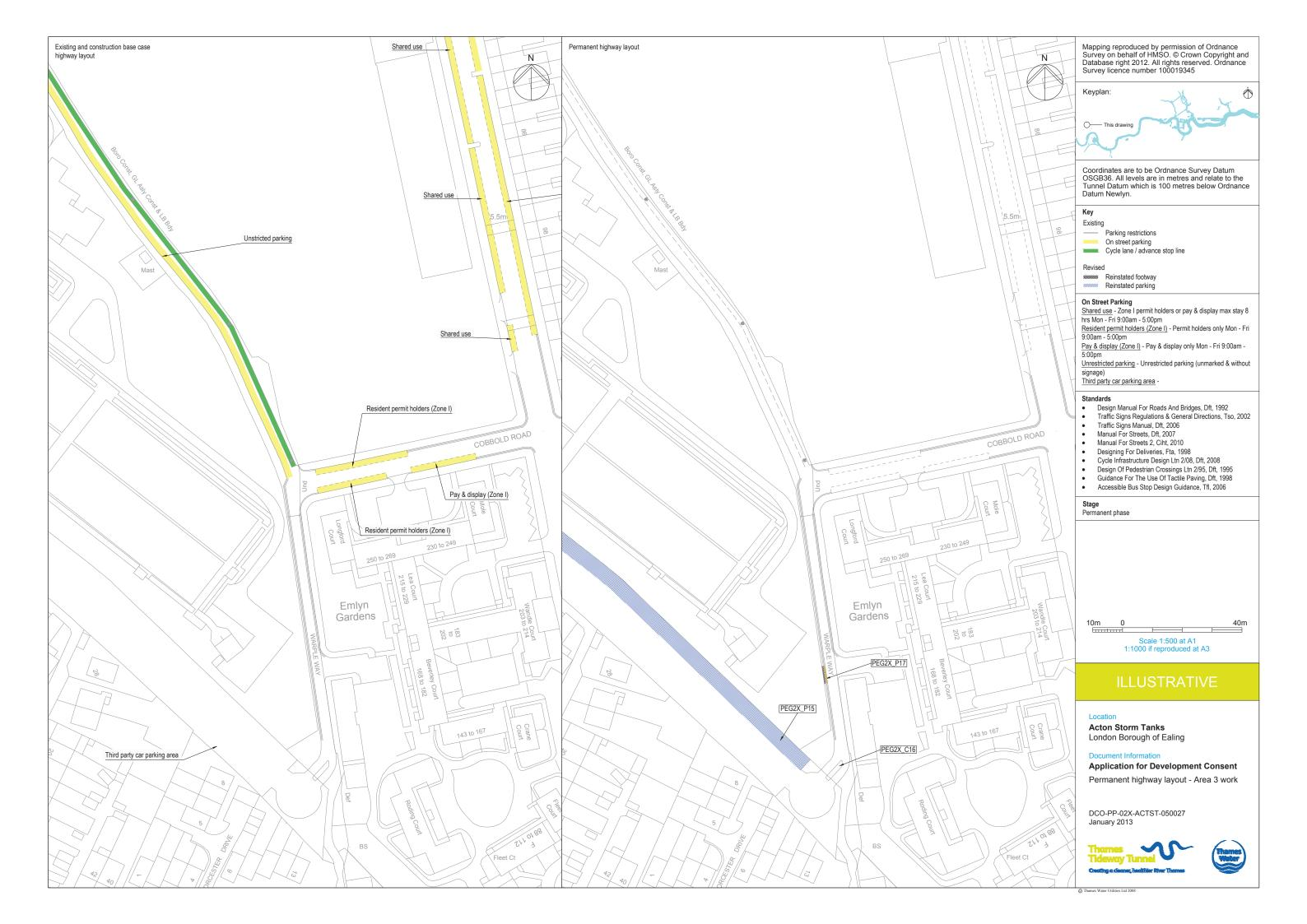












#### Copyright notice

Copyright © Thames Water Utilities Limited January 2013. All rights reserved.

Any plans, drawings, designs and materials (materials) submitted by Thames Water Utilities Limited (Thames Water) as part of this application for Development Consent to the Planning Inspectorate are protected by copyright. You may only use this material (including making copies of it) in order to (a) inspect those plans, drawings, designs and materials at a more convenient time or place; or (b) to facilitate the exercise of a right to participate in the pre-examination or examination stages of the application which is available under the Planning Act 2008 and related regulations. Use for any other purpose is prohibited and further copies must not be made without the prior written consent of Thames Water.

#### Thames Water Utilities Limited

Clearwater Court, Vastern Road, Reading RG1 8DB

The Thames Water logo and Thames Tideway Tunnel logo are © Thames Water Utilities Limited. All rights reserved.

