Thames Tideway Tunnel Thames Water Utilities Limited

Application for Development Consent

Application Reference Number: WWO10001

Book of Plans


Doc Ref: **2.23**

Deptford Church Street

APFP Regulations 2009: Regulation **5(2)(k), (o)**







Application for Development Consent: Book of Plans

List of Volumes

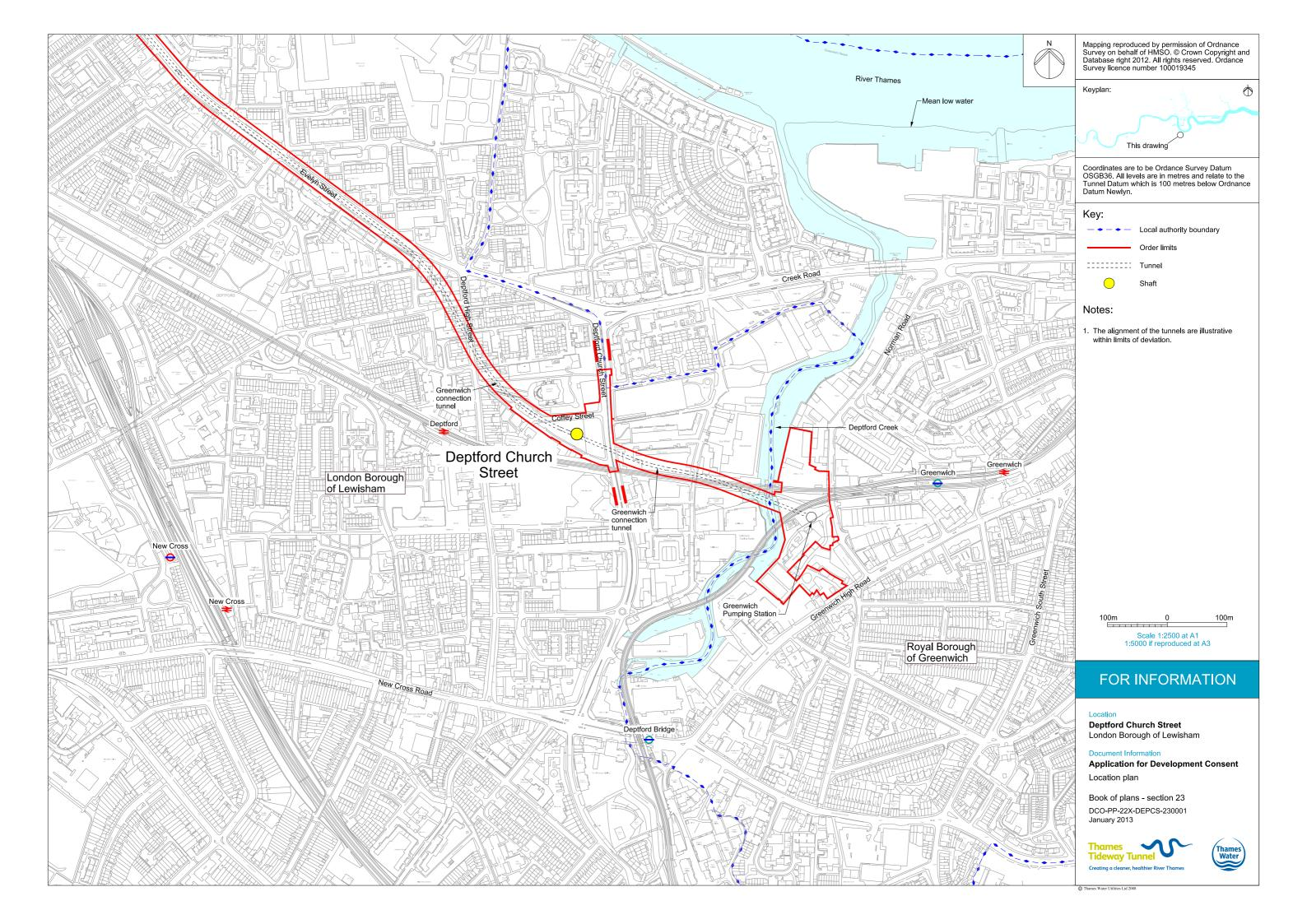
Вох	Folder/Volume	Section	Location	Drawing type or site location
61	1	1	Project-wide drawings	Works plan and sections
		2	Project-wide drawings	Land acquisition plans
		3	Project-wide drawings	Land plans
		4	Project-wide drawings	Crown and special category land plans
		5	Site drawings	Acton Storm Tanks
		6	Site drawings	Hammersmith Pumping Station
	2	7	Site drawings	Barn Elms
		8	Site drawings	Putney Embankment Foreshore
		9	Site drawings	Carnwath Road Riverside
	3	10	Site drawings	Dormay Street
		11	Site drawings	King George's Park
		12	Site drawings	Falconbrook Pumping Station
		13	Site drawings	Cremorne Wharf Depot
		14	Site drawings	Chelsea Embankment Foreshore
		15	Site drawings	Kirtling Street
	4	16	Site drawings	Heathwall Pumping Station
		17	Site drawings	Albert Embankment Foreshore
		18	Site drawings	Victoria Embankment Foreshore
		19	Site drawings	Blackfriars Bridge Foreshore
62		20	Site drawings	Shad Thames Pumping Station
	5	21	Site drawings	Chambers Wharf
		22	Site drawings	Earl Pumping Station
		23	Site drawings	Deptford Church Street
	6	24	Site drawings	Greenwich Pumping Station
		25	Site drawings	King Edward Memorial Park Foreshore
		26	Site drawings	Bekesbourne Street
		27	Site drawings	Abbey Mils Pumping Station
		28	Site drawings	Beckton Sewage Treatment Works.
		29	Project-wide drawings	Ventilation columns

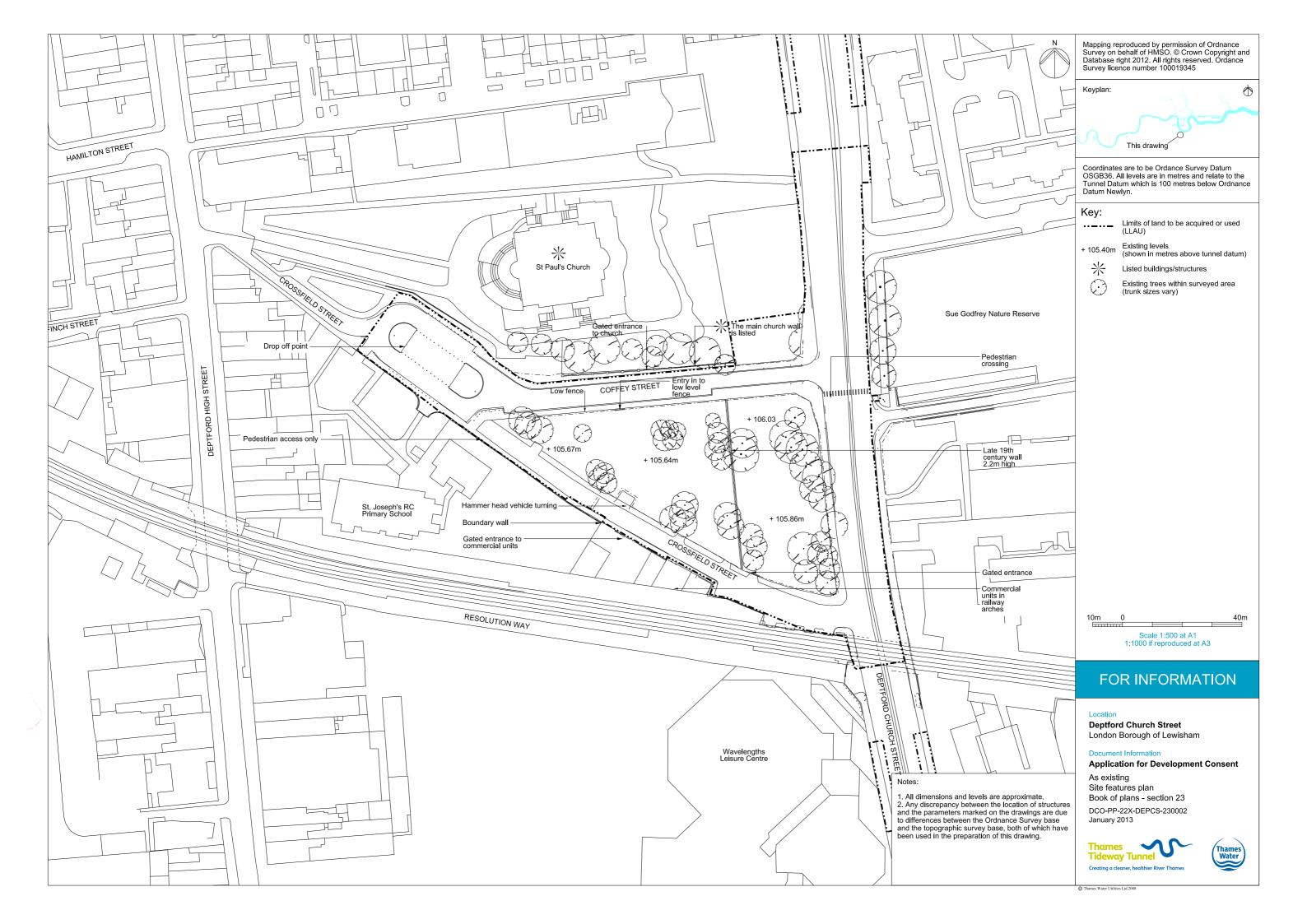
This volume is Volume 5

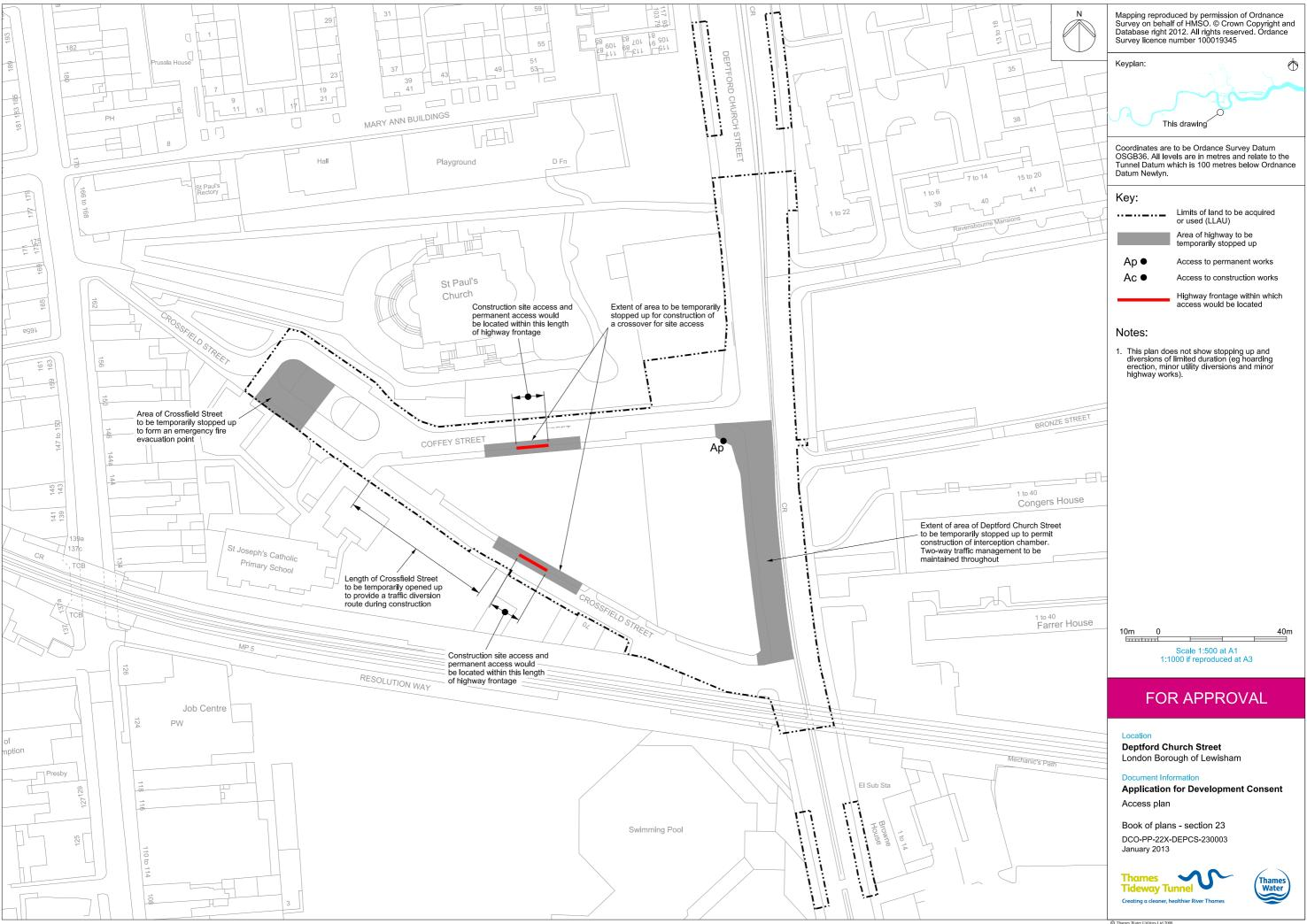
Volume 5

Drawing Title	Sheet No.	Drawing number			
Section 23: Deptford Church Street					
Location plan		DCO-PP-22X-DEPCS-230001			
As existing site features plan		DCO-PP-22X-DEPCS-230002			
Access plan		DCO-PP-22X-DEPCS-230003			
Demolition and site clearance		DCO-PP-22X-DEPCS-230004			
Site works parameter plan		DCO-PP-22X-DEPCS-230005			
Site works parameter key plan		DCO-PP-22X-DEPCS-230006			
Permanent works layout		DCO-PP-22X-DEPCS-230007			
Proposed landscape plan		DCO-PP-22X-DEPCS-230008			
Section AA		DCO-PP-22X-DEPCS-230009			
As existing and proposed east elevation		DCO-PP-22X-DEPCS-230010			
As existing and proposed south elevation		DCO-PP-22X-DEPCS-230011			
Kiosk design intent		DCO-PP-22X-DEPCS-230012			
Construction phases - phase 1 Site setup and shaft construction		DCO-PP-22X-DEPCS-230013			
Construction phases - phase 2 Construction of other structures		DCO-PP-22X-DEPCS-230014			
Highway layout during construction - Phase 1*		DCO-PP-22X-DEPCS-230017			
Highway layout during construction - Phase 2*		DCO-PP-22X-DEPCS-230018			
Permanent highway layout*		DCO-PP-22X-DEPCS-230019			

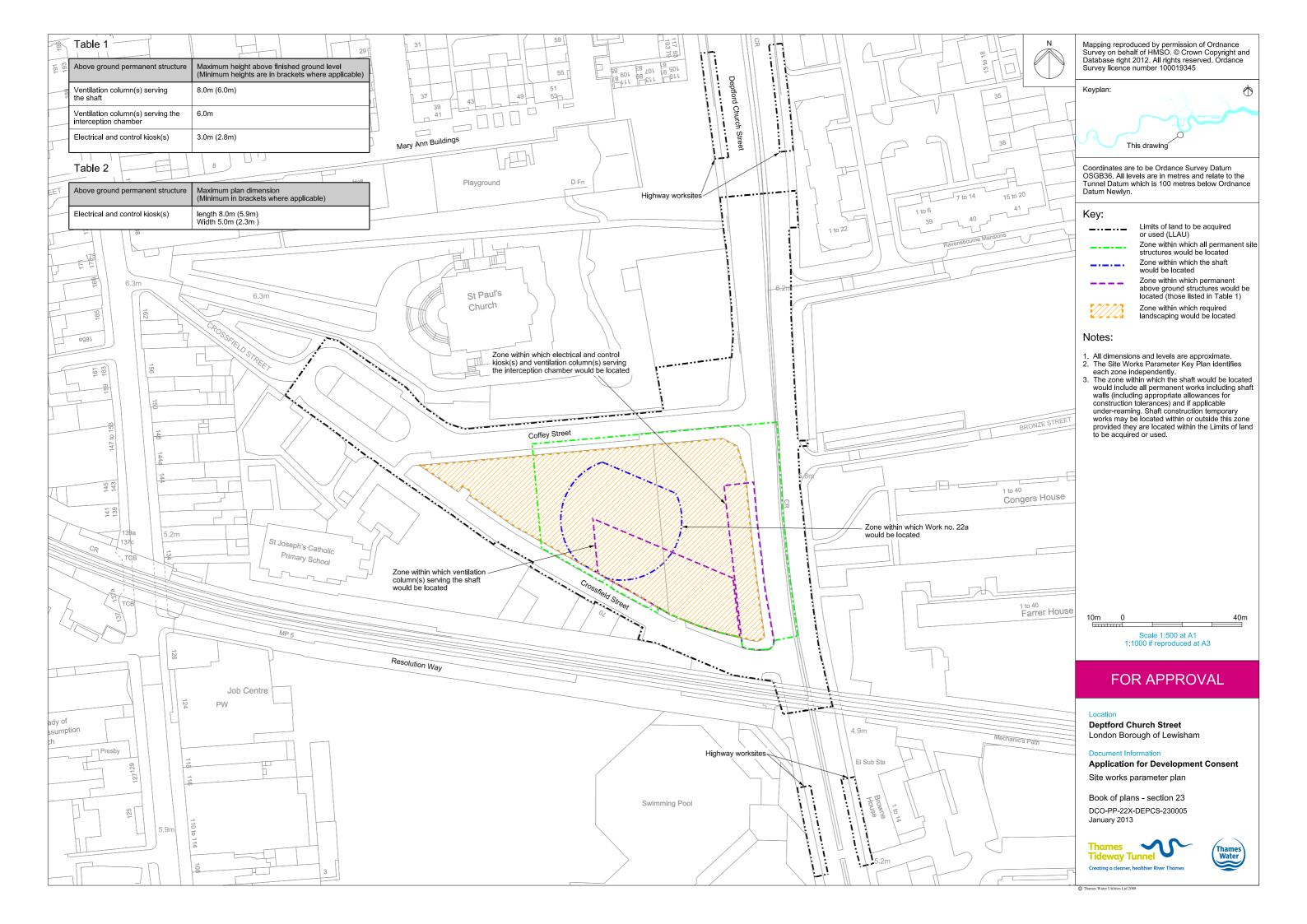
^{*} Schedules of associated highway works are located in the *Transport Assessment*



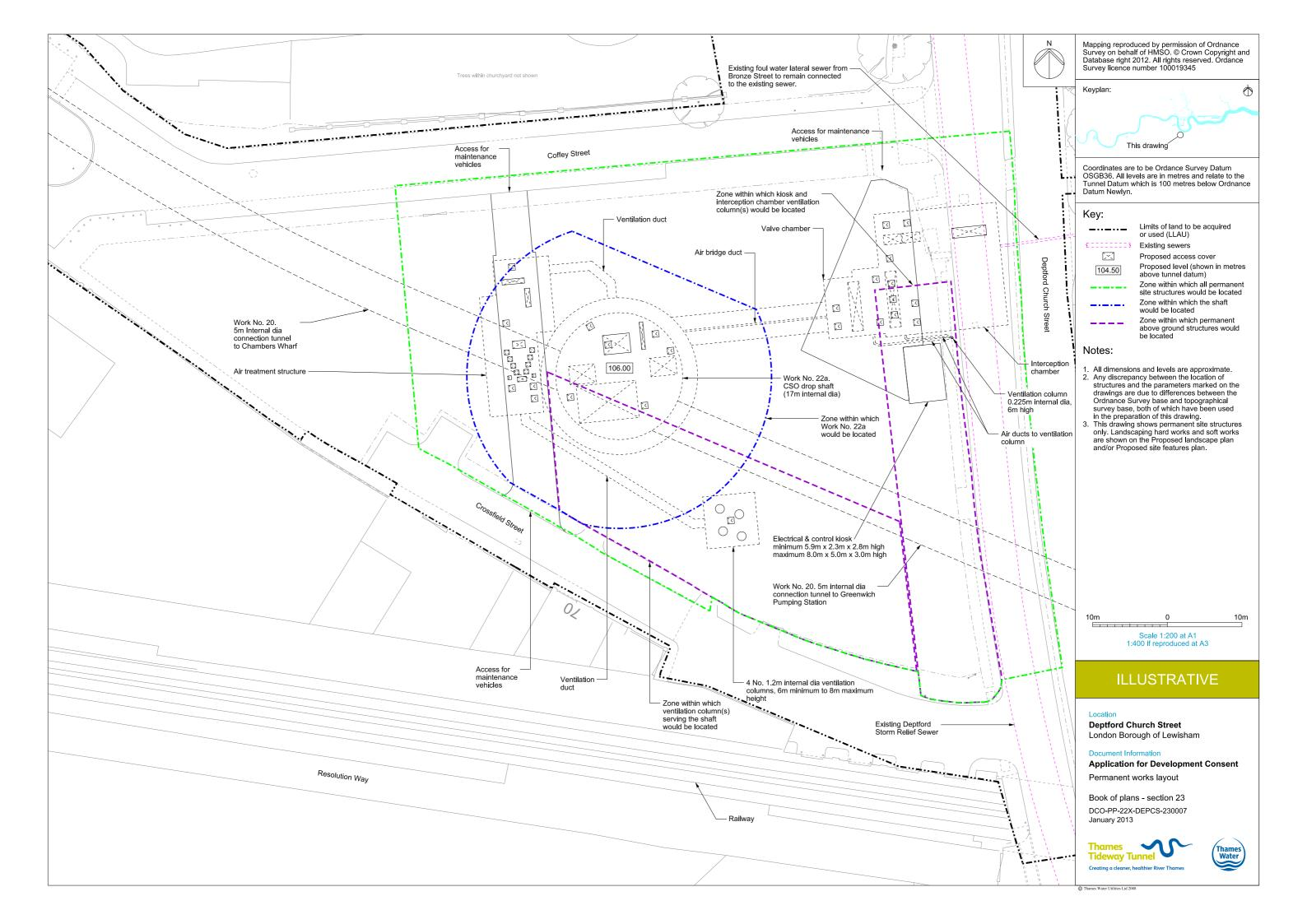


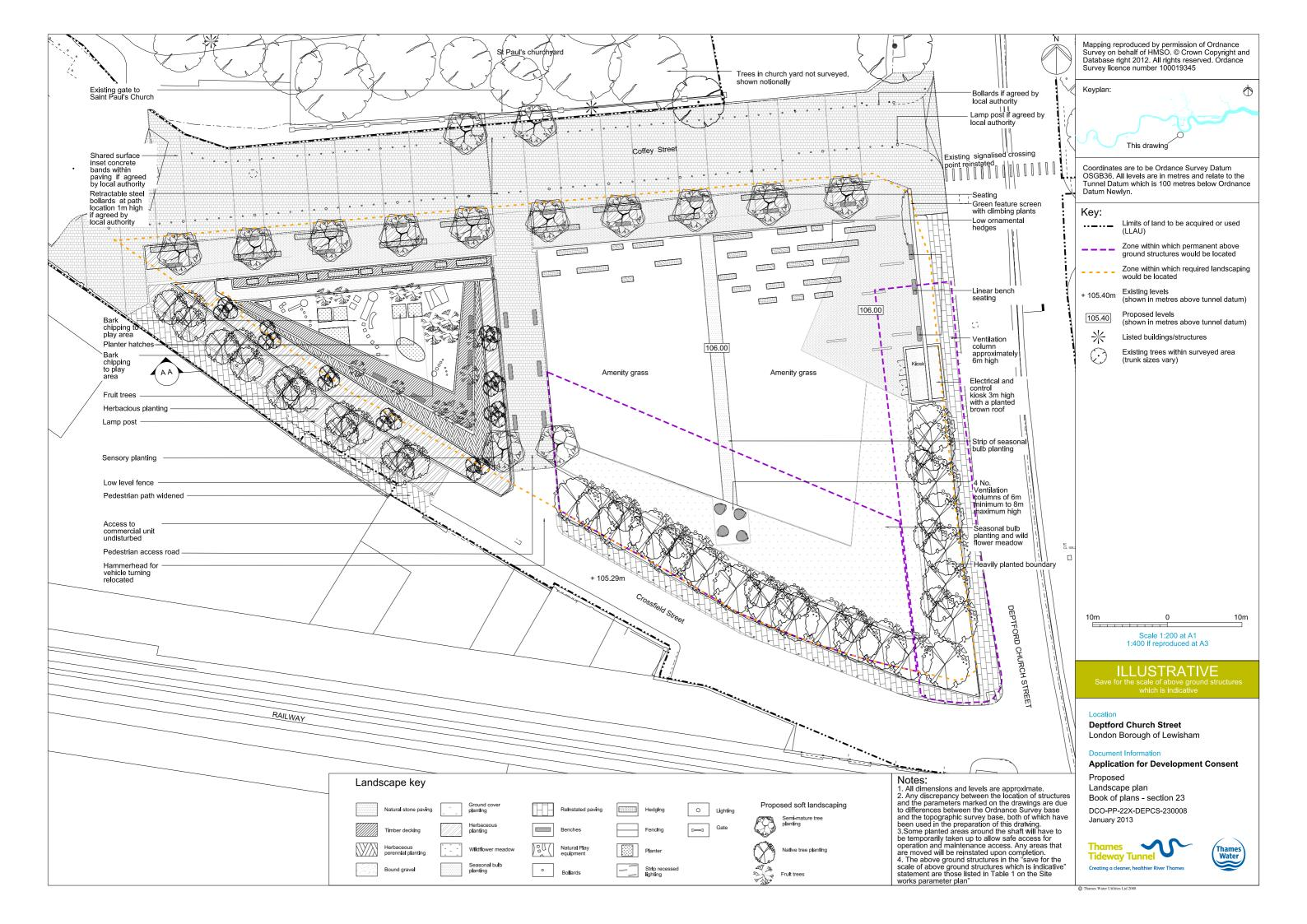


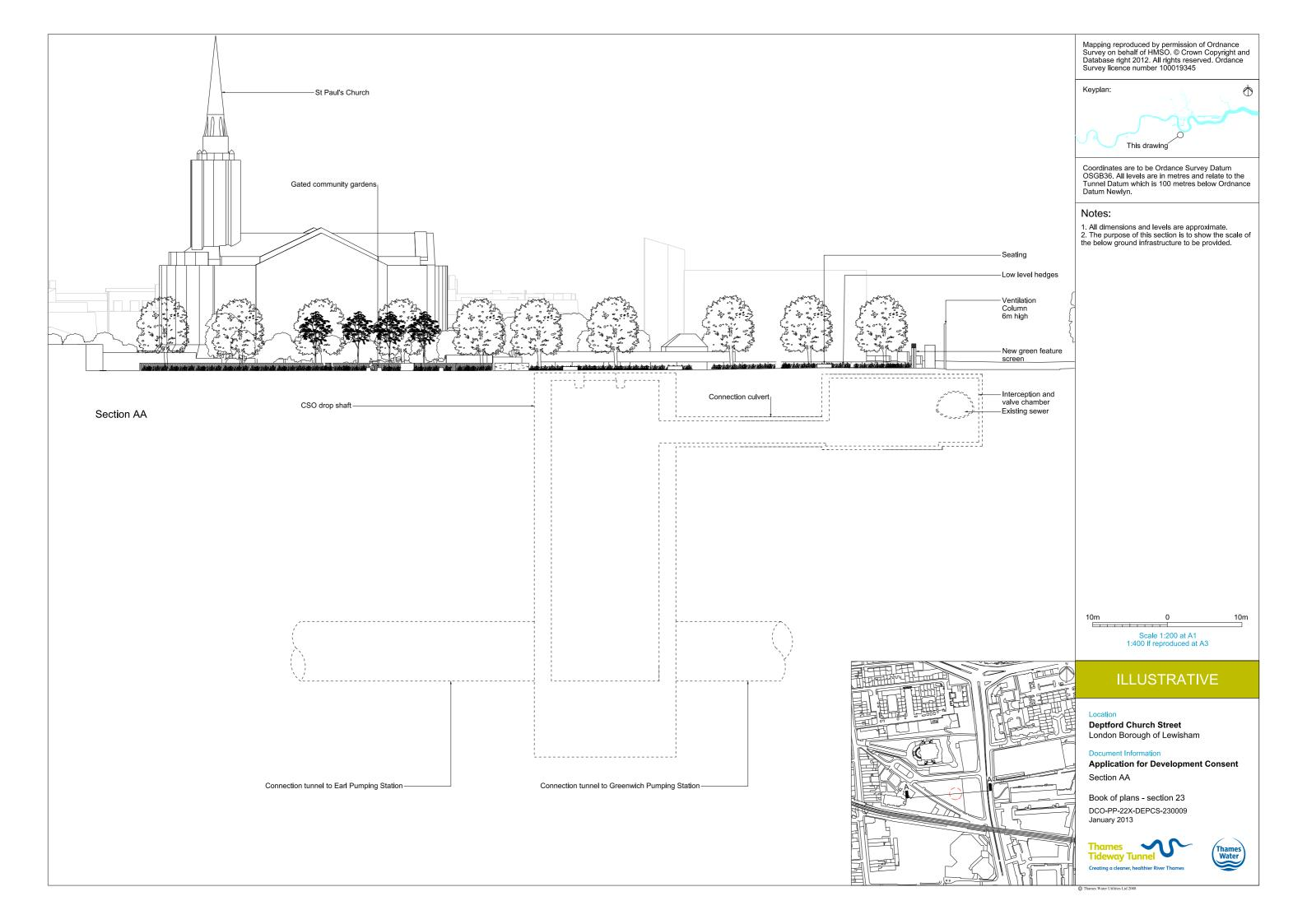


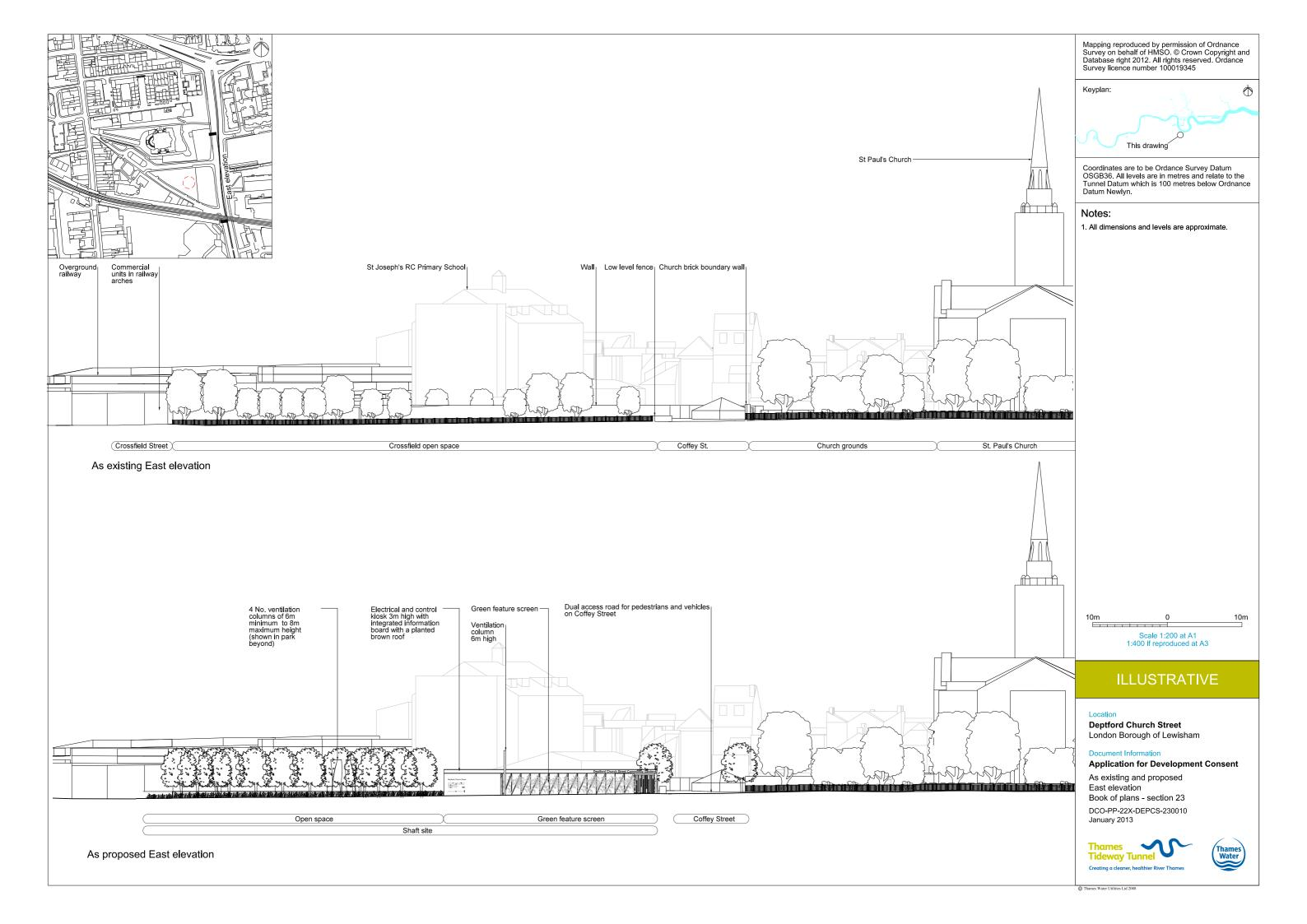


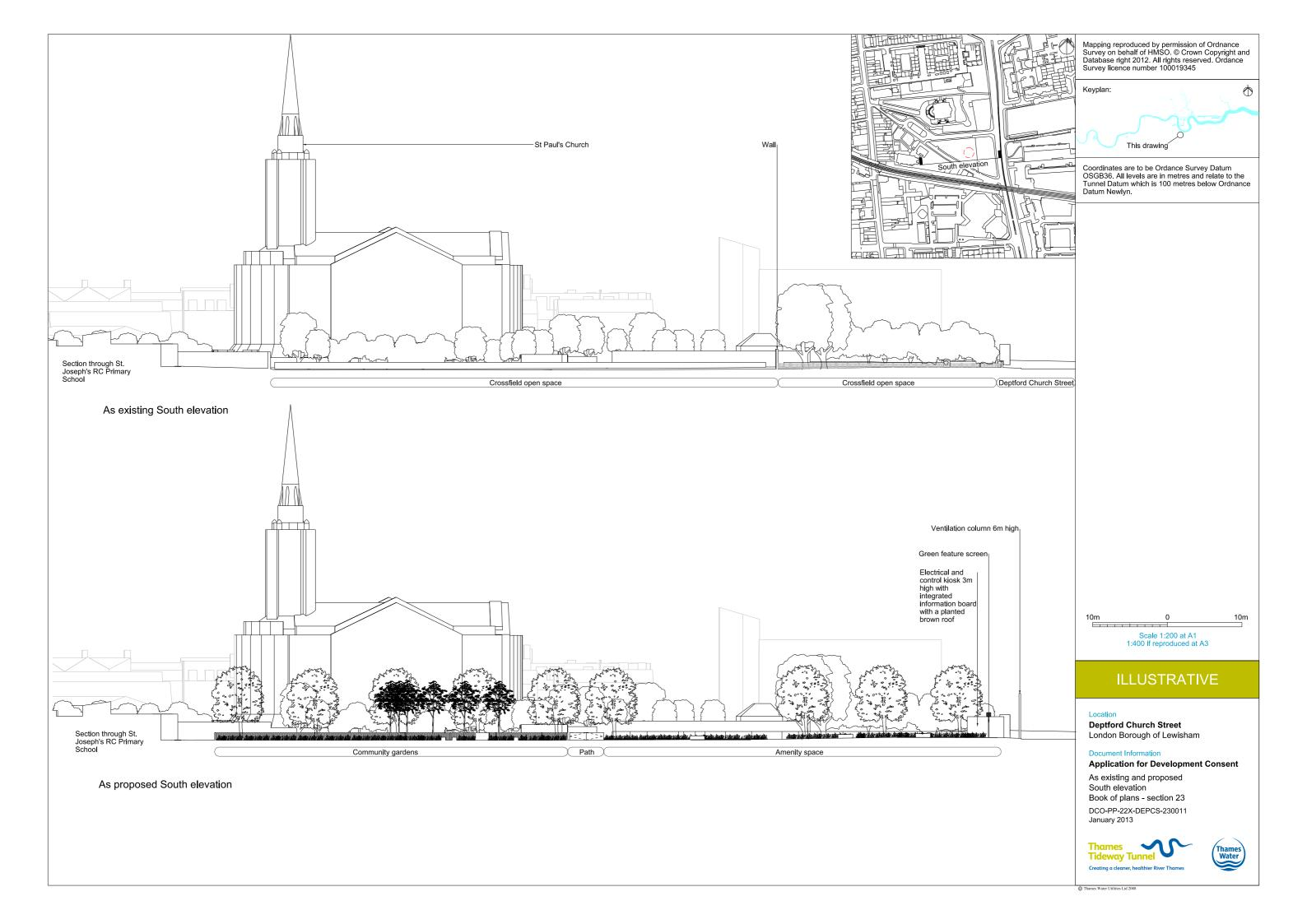


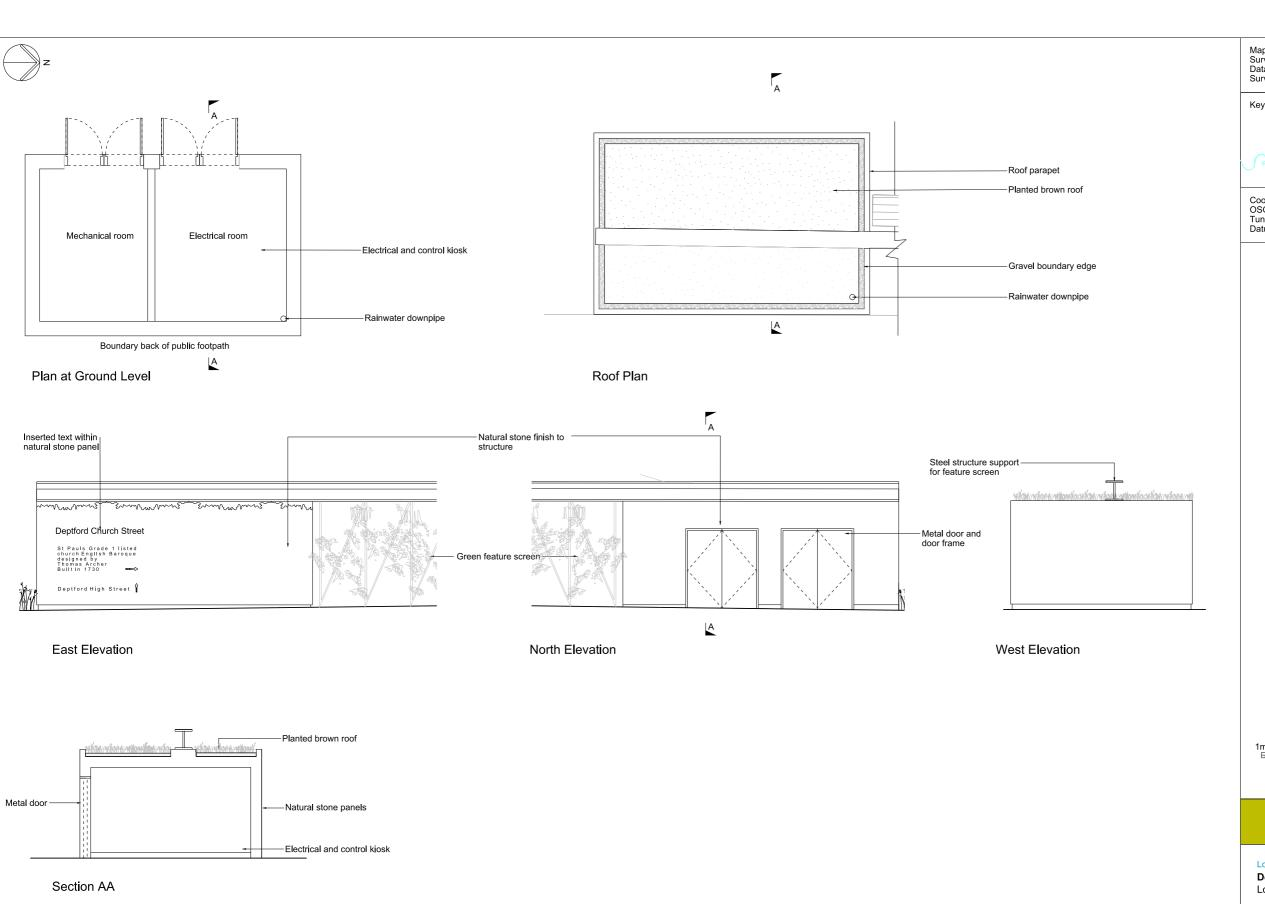












Mapping reproduced by permission of Ordnance Survey on behalf of HMSO. © Crown Copyright and Database right 2012. All rights reserved. Ordance Survey licence number 100019345

Keyplan:

This drawing

Coordinates are to be Ordance Survey Datum OSGB36. All levels are in metres and relate to the Tunnel Datum which is 100 metres below Ordnance Datum Newlyn.

Scale 1:50 at A1
1:100 if reproduced at A3

ILLUSTRATIVE

Locatio

Deptford Church Street London Borough of Lewisham

Document Information

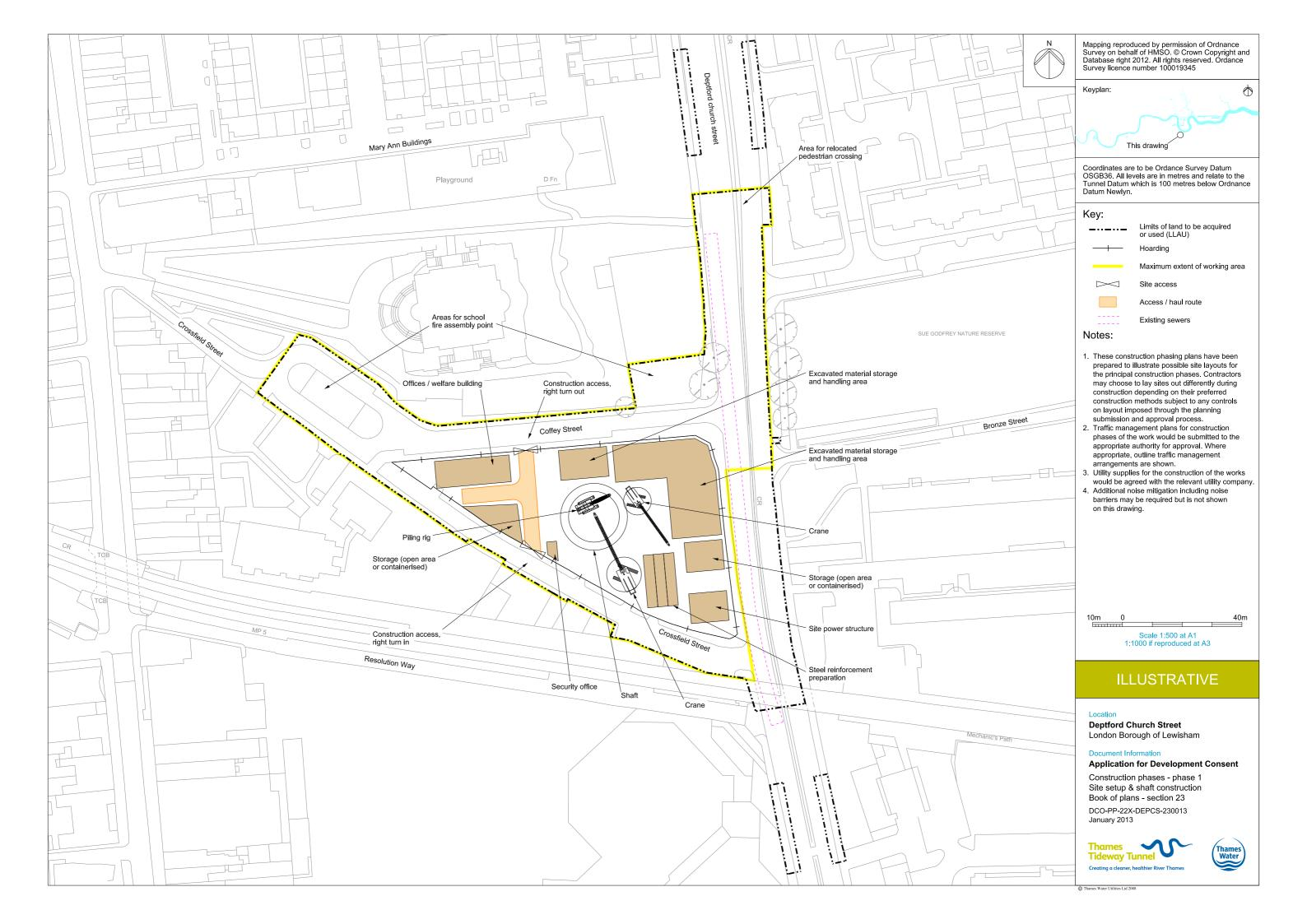
Application for Development Consent

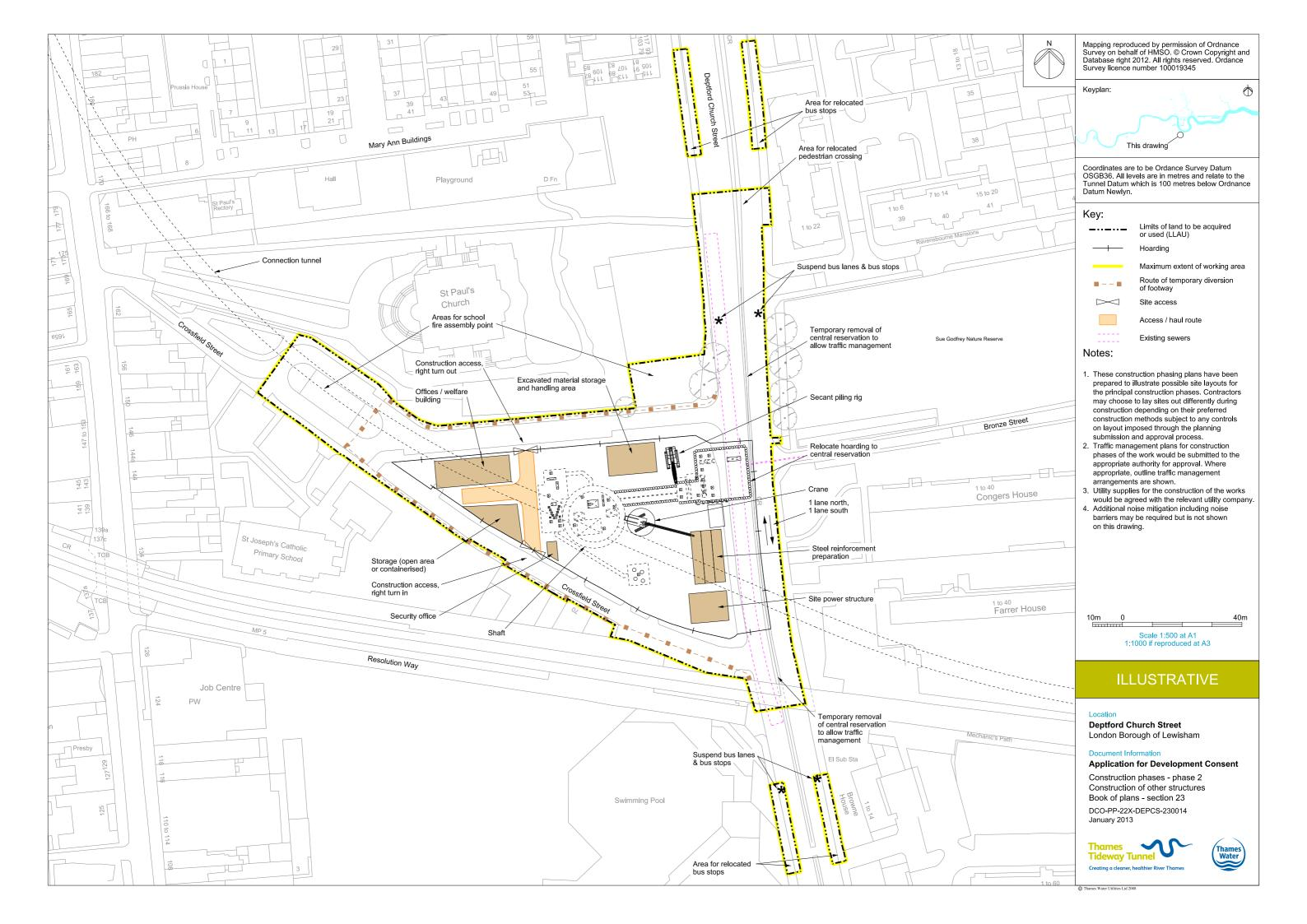
Kiosk design intent

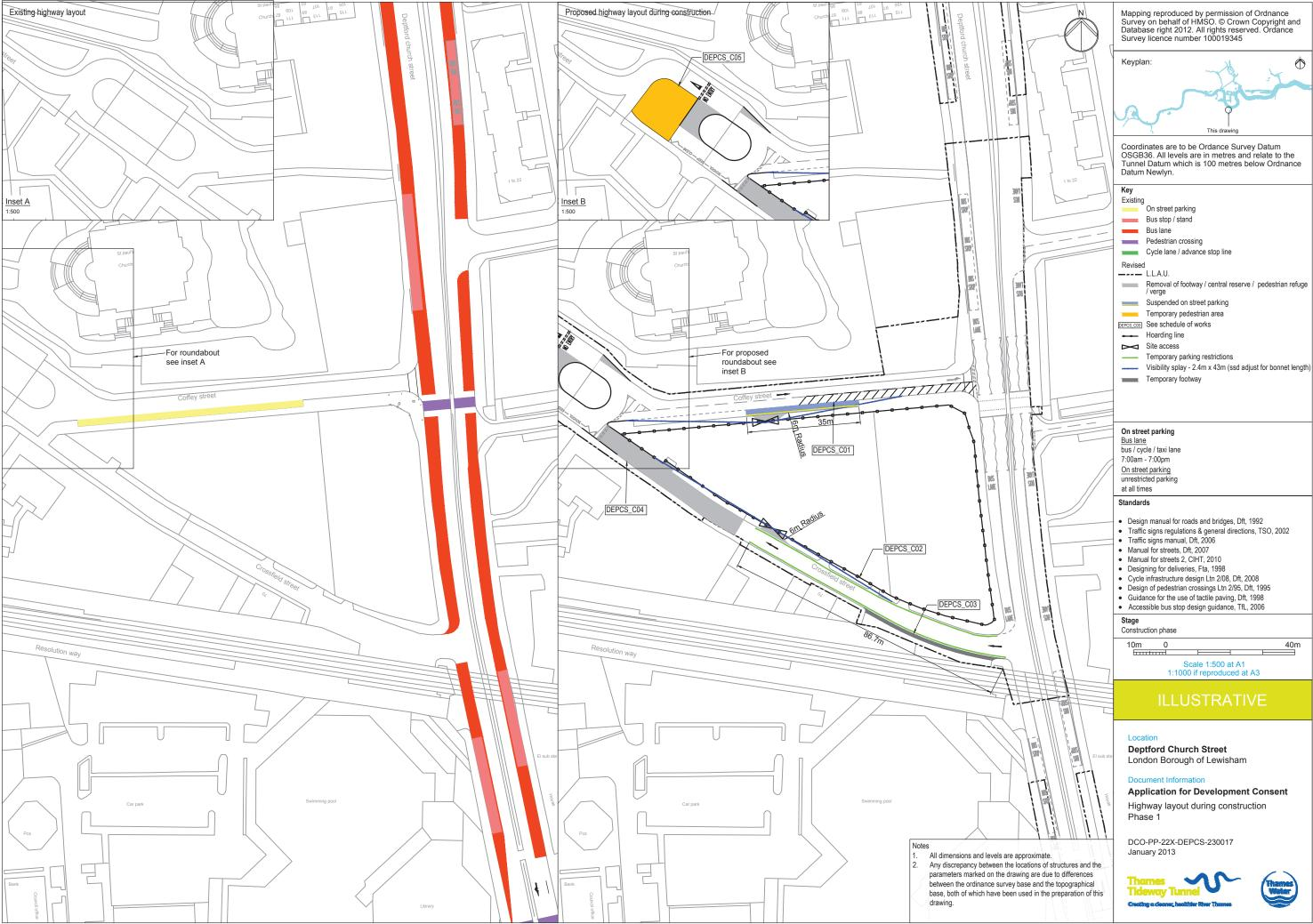
Book of plans - section 23 DCO-PP-22X-DEPCS-230012 January 2013

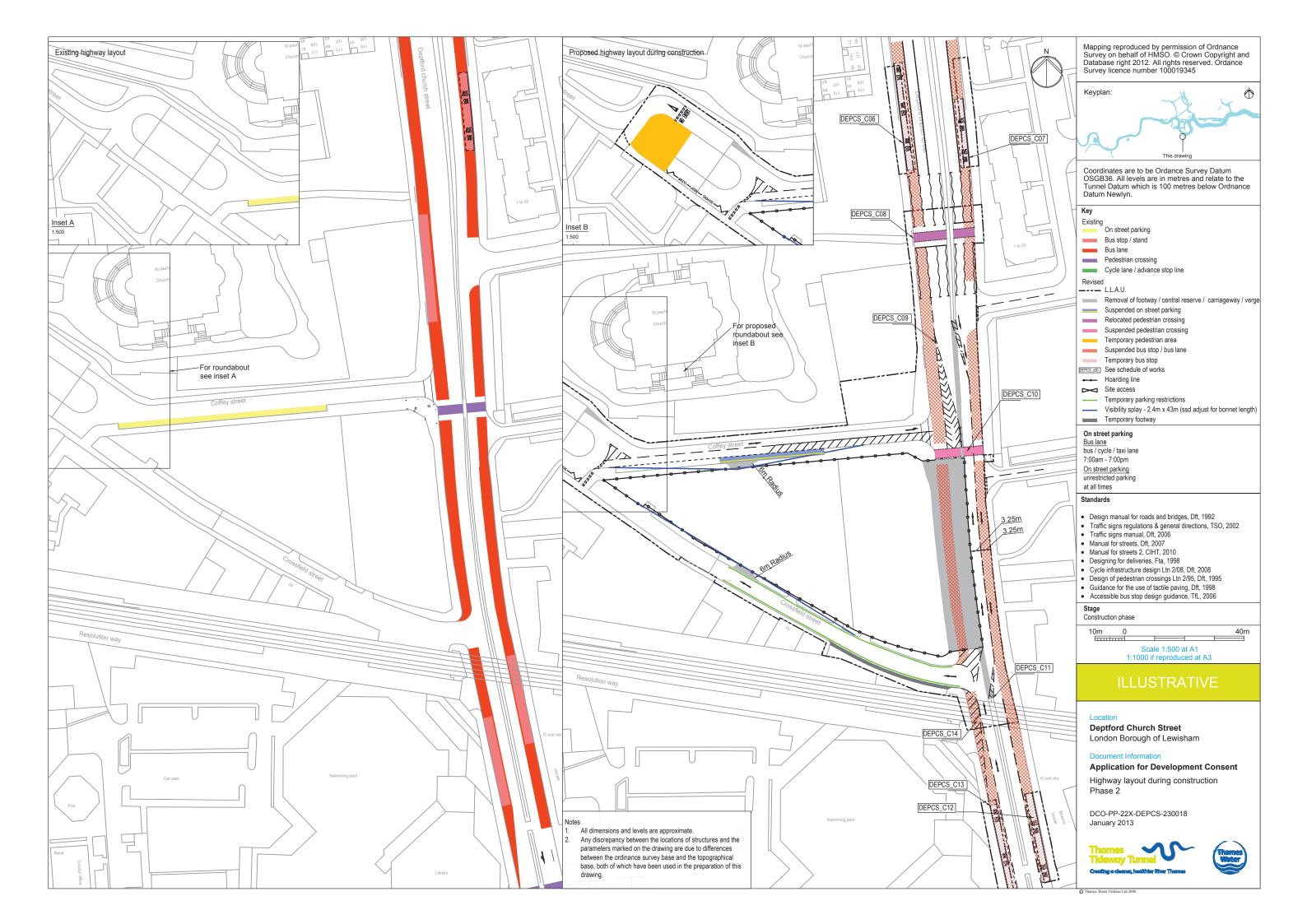


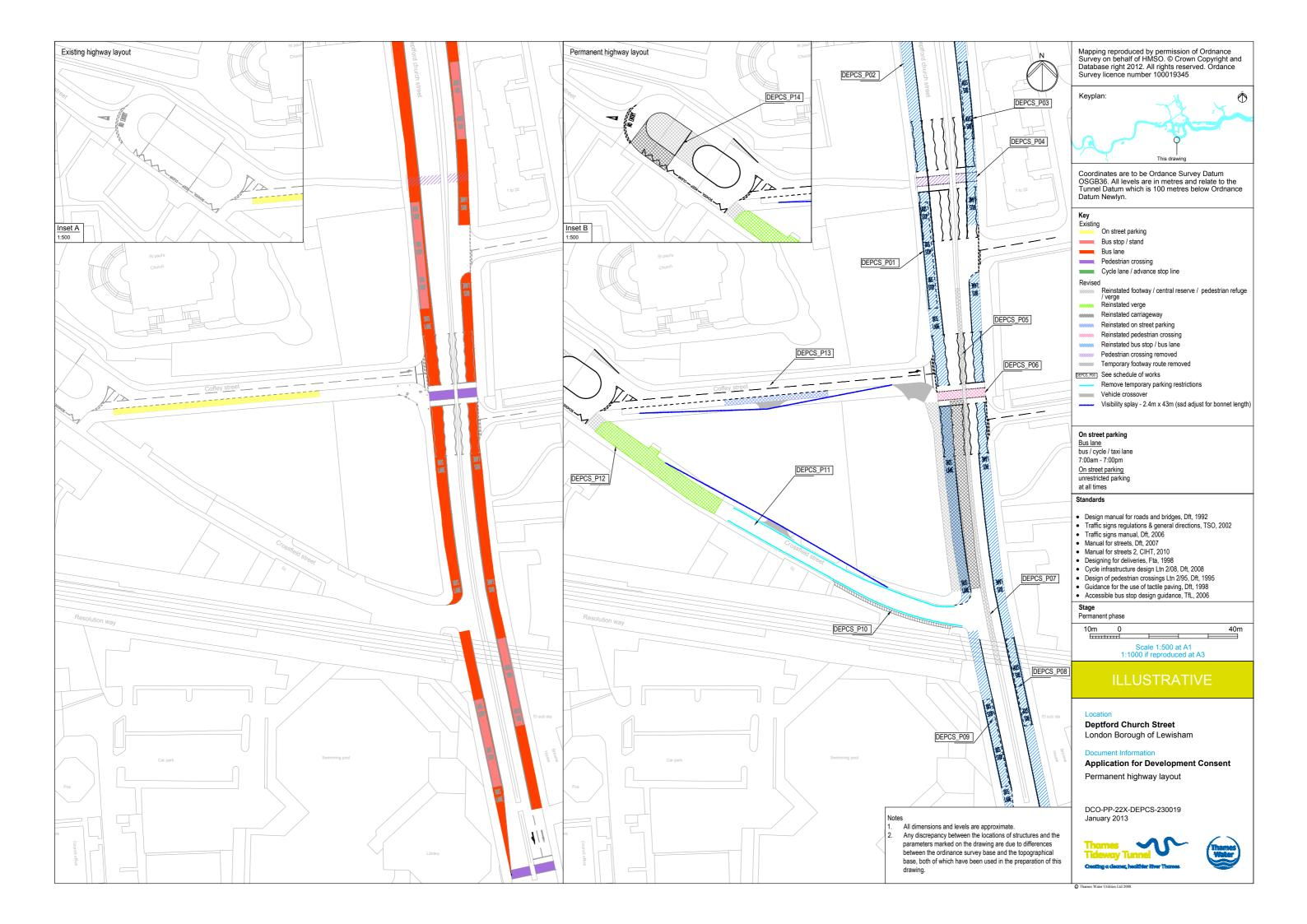












Copyright notice

Copyright © Thames Water Utilities Limited January 2013. All rights reserved.

Any plans, drawings, designs and materials (materials) submitted by Thames Water Utilities Limited (Thames Water) as part of this application for Development Consent to the Planning Inspectorate are protected by copyright. You may only use this material (including making copies of it) in order to (a) inspect those plans, drawings, designs and materials at a more convenient time or place; or (b) to facilitate the exercise of a right to participate in the pre-examination or examination stages of the application which is available under the Planning Act 2008 and related regulations. Use for any other purpose is prohibited and further copies must not be made without the prior written consent of Thames Water.

Thames Water Utilities Limited

Clearwater Court, Vastern Road, Reading RG1 8DB

The Thames Water logo and Thames Tideway Tunnel logo are © Thames Water Utilities Limited. All rights reserved.

