**Thames Tideway Tunnel** Thames Water Utilities Limited

# **Application for Development Consent**

Application Reference Number: WWO10001

# Book of Plans

Doc Ref: 2.12 Falconbrook Pumping Station

APFP Regulations 2009: Regulation **5(2)(k), (o)** 

Hard copy available in

Box **61** Folder **C** January 2013








This page is intentionally left blank

## **Application for Development Consent: Book of Plans**

Box	Volume	Section	Location	Drawing type or site location
61	1	1	Project-wide drawings	Works plan and sections
		2	Project-wide drawings	Land acquisition plans
		3	Project-wide drawings	Land plans
		4	Project-wide drawings	Crown and special category land plans
		5	Site drawings	Acton Storm Tanks
	2	6	Site drawings	Hammersmith Pumping Station
		7	Site drawings	Barn Elms
		8	Site drawings	Putney Embankment Foreshore
		9	Site drawings	Carnwath Road Riverside
	3	10	Site drawings	Dormay Street
		11	Site drawings	King George's Park
		12	Site drawings	Falconbrook Pumping Station
		13	Site drawings	Cremorne Wharf Depot
		14	Site drawings	Chelsea Embankment Foreshore
		15	Site drawings	Kirtling Street
62	4	16	Site drawings	Heathwall Pumping Station
		17	Site drawings	Albert Embankment Foreshore
		18	Site drawings	Victoria Embankment Foreshore
		19	Site drawings	Blackfriars Bridge Foreshore
	5	20	Site drawings	Shad Thames Pumping Station
		21	Site drawings	Chambers Wharf
		22	Site drawings	Earl Pumping Station
		23	Site drawings	Deptford Church Street
	6	24	Site drawings	Greenwich Pumping Station
		25	Site drawings	King Edward Memorial Park Foreshore
		26	Site drawings	Bekesbourne Street
		27	Site drawings	Abbey Mils Pumping Station
		28	Site drawings	Beckton Sewage Treatment Works.
		29	Project-wide drawings	Ventilation columns
	*			

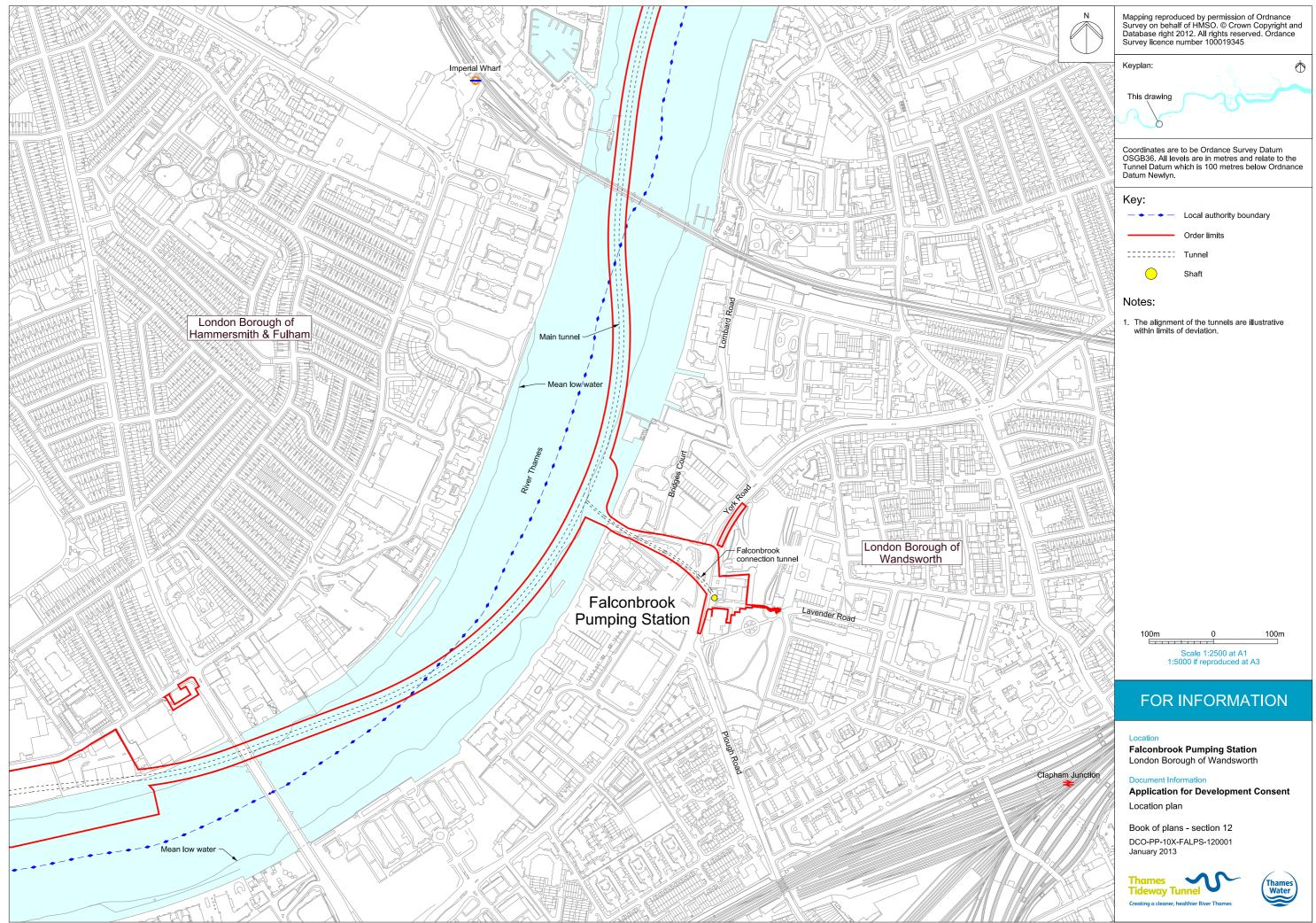
### List of Volumes

This volume is Volume 3

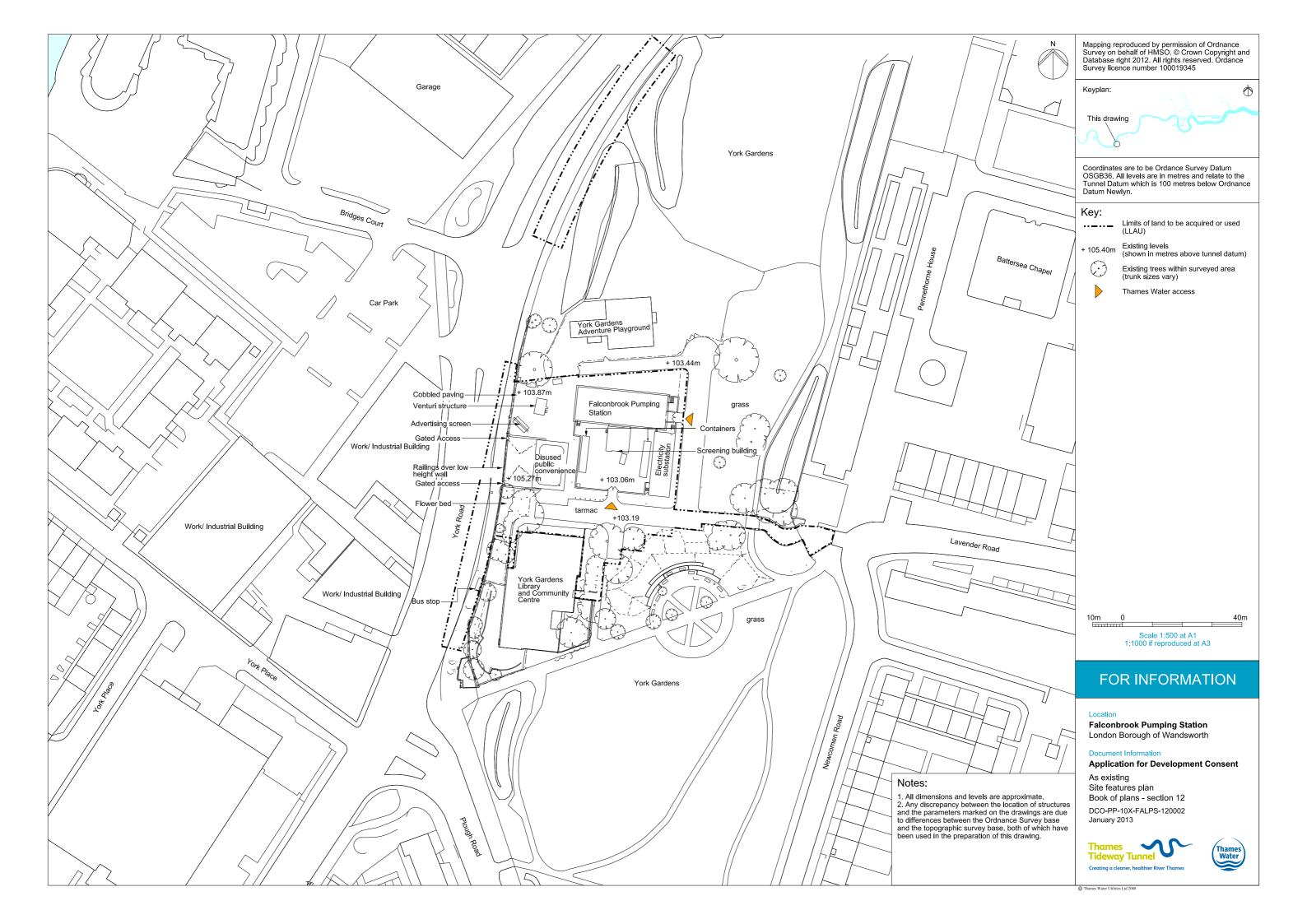


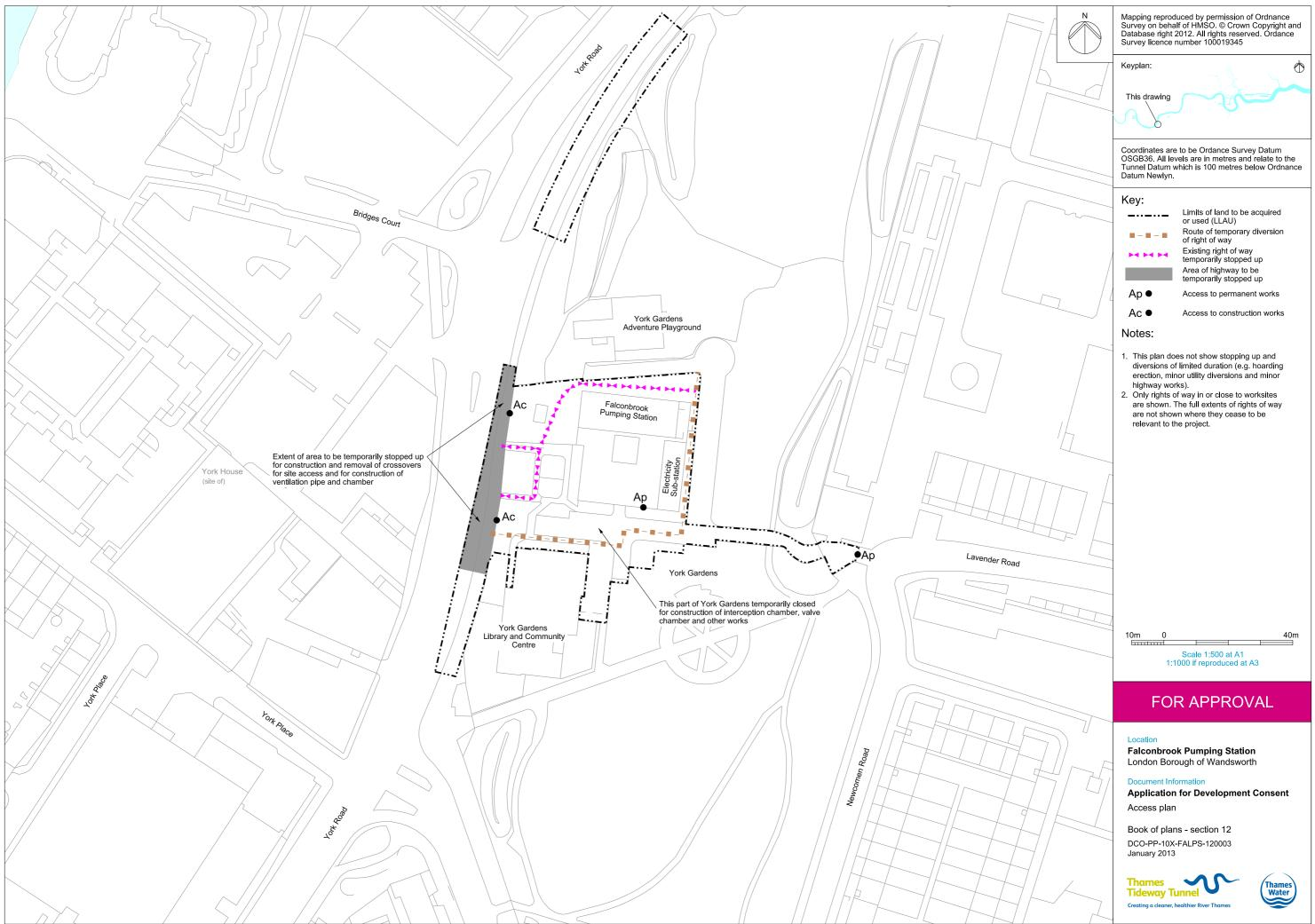
Drawing Title	Sheet No.	Drawing number				
Section 12: Falconbrook Pumping Station						
Location plan		DCO-PP-10X-FALPS-120001				
As existing site features plan		DCO-PP-10X-FALPS-120002				
Access plan		DCO-PP-10X-FALPS-120003				
Demolition and site clearance	1 of 2	DCO-PP-10X-FALPS-120004				
Demolition and site clearance	2 of 2	DCO-PP-10X-FALPS-120005				
Site works parameter plan		DCO-PP-10X-FALPS-120006				
Site works parameter key plan		DCO-PP-10X-FALPS-120007				
Permanent works layout		DCO-PP-10X-FALPS-120008				
Proposed landscape plan		DCO-PP-10X-FALPS-120009				
Section AA		DCO-PP-10X-FALPS-120010				
As existing and proposed south elevation		DCO-PP-10X-FALPS-120011				
As existing and proposed west elevation		DCO-PP-10X-FALPS-120012				
Kiosk, wall and valve chamber design intent		DCO-PP-10X-FALPS-120013				
Construction phases - phase 1 Site setup, shaft construction & tunnelling		DCO-PP-10X-FALPS-120014				
Construction phases - phase 2 Construction of other structures		DCO-PP-10X-FALPS-120015				
Highway layout during construction (Area 1)*		DCO-PP-10X-FALPS-120018				
Permanent highway layout - Area 1 Work*		DCO-PP-10X-FALPS-120019				

\* Schedules of associated highway works are located in the Transport Assessment

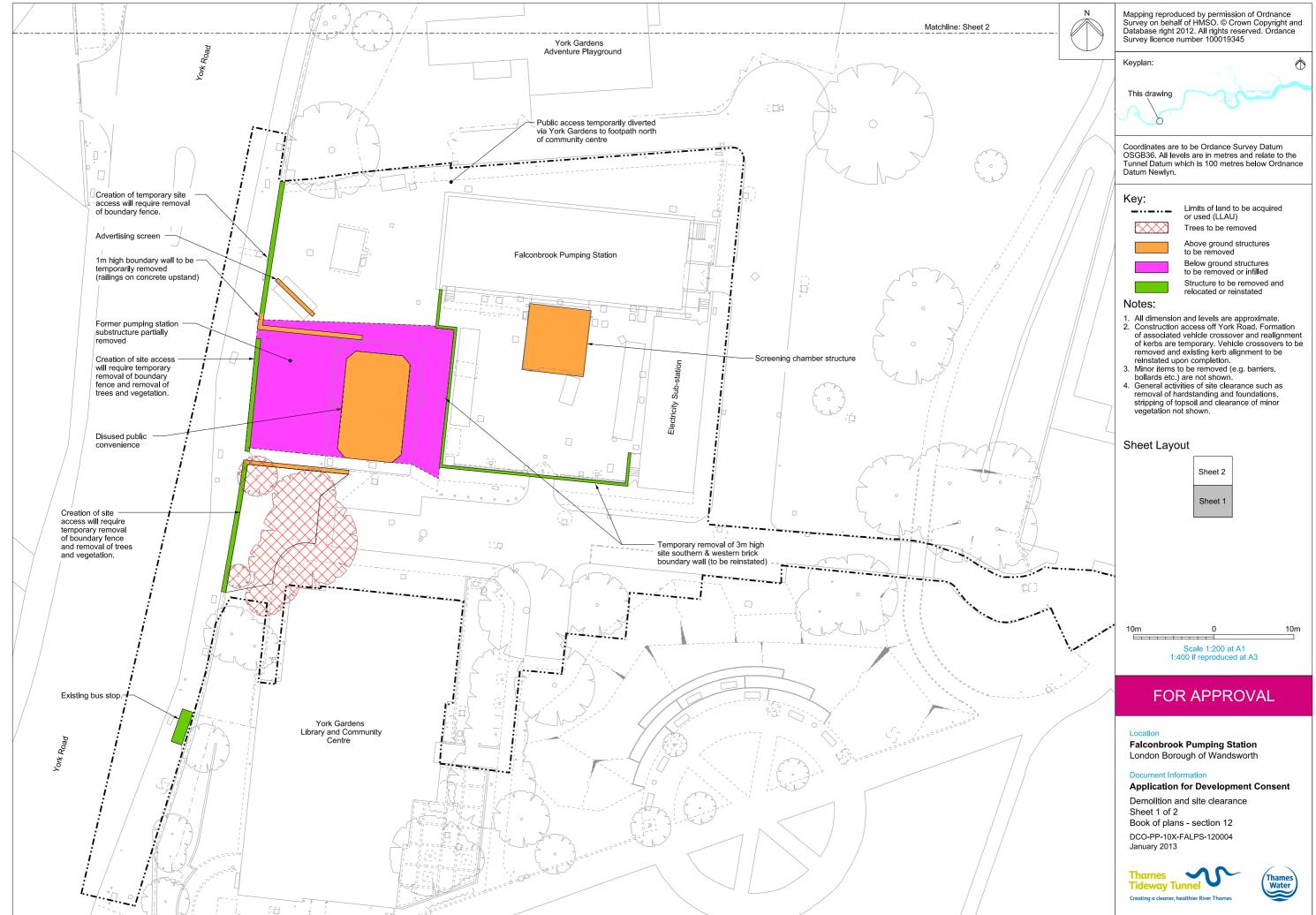


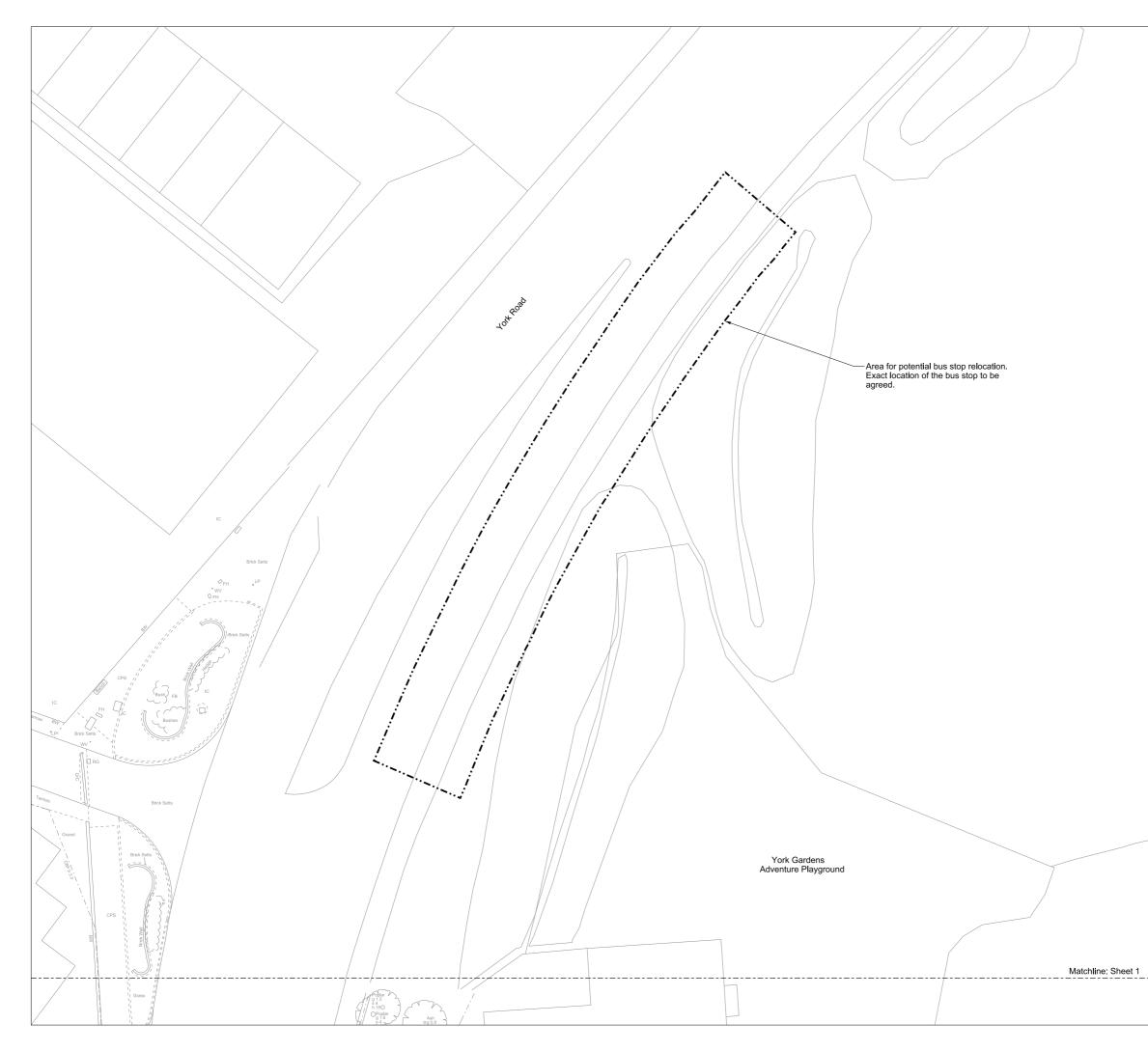
C Thames Water Utilities Ltd 2008

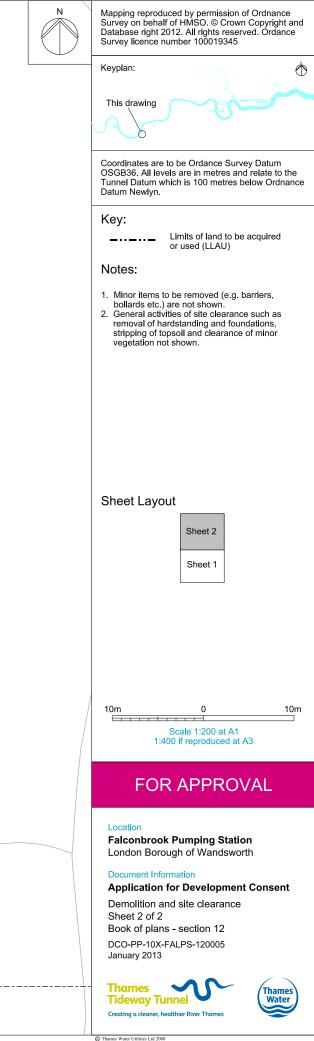


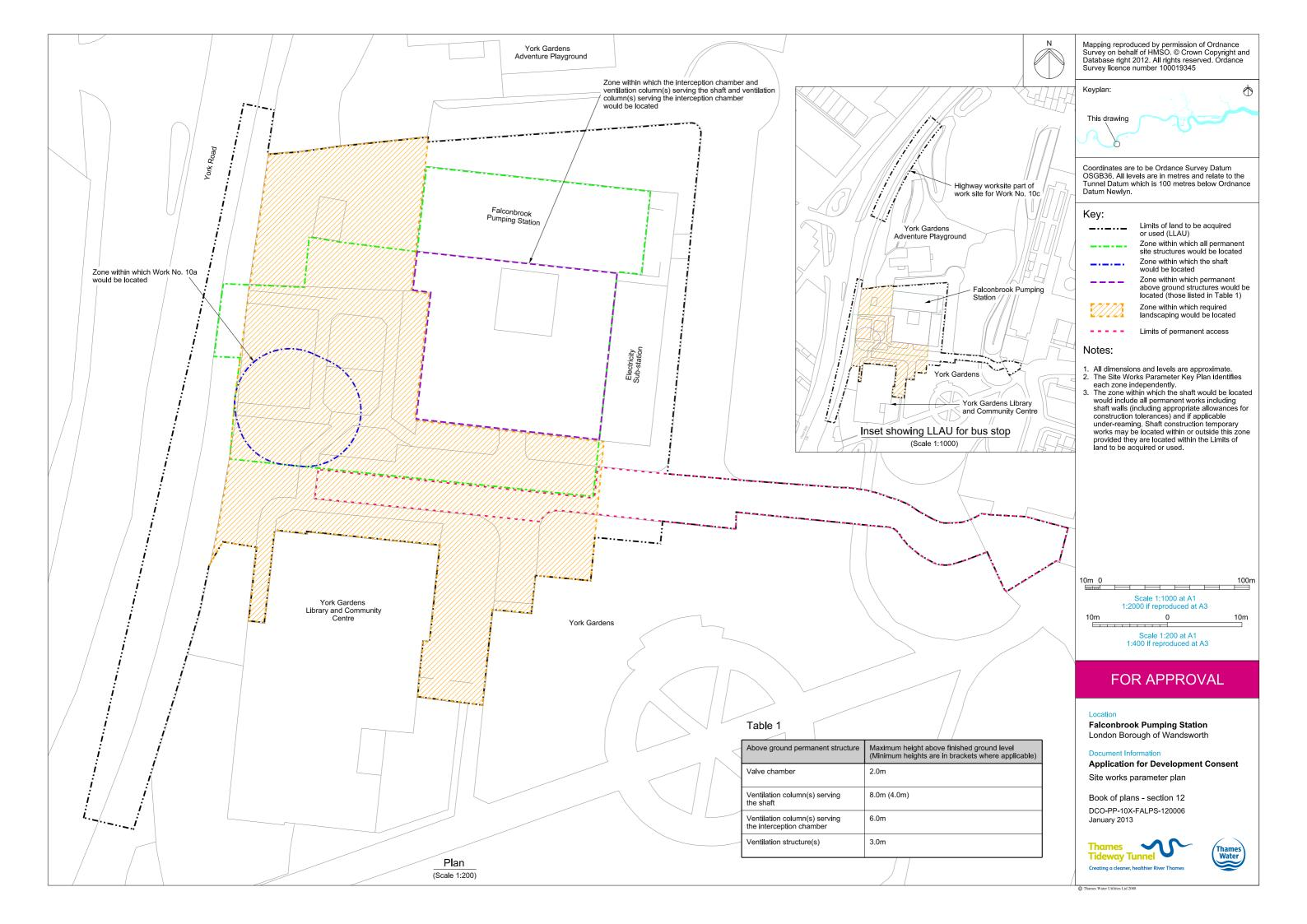


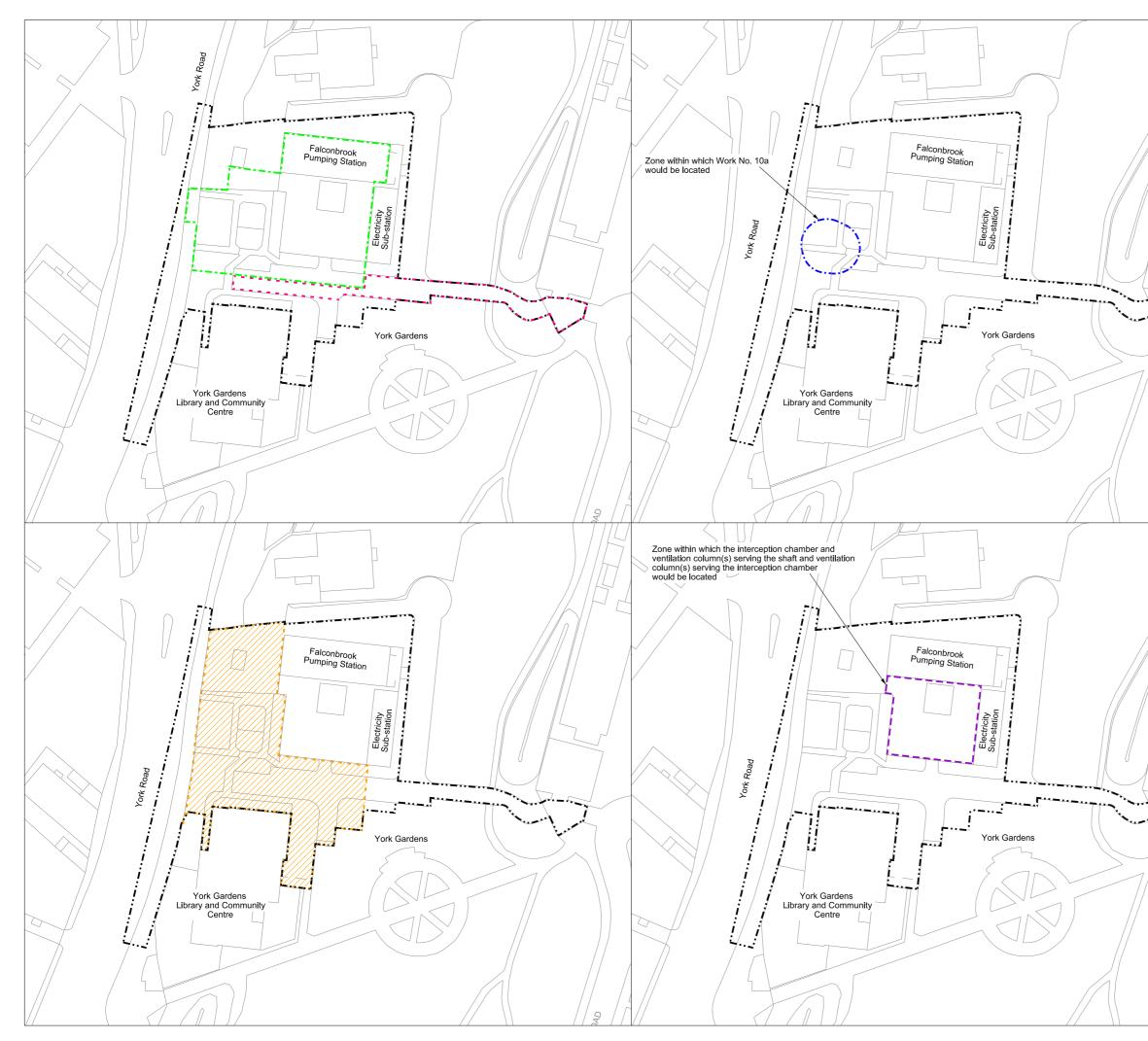
C Thames Water Utilities Ltd 2008

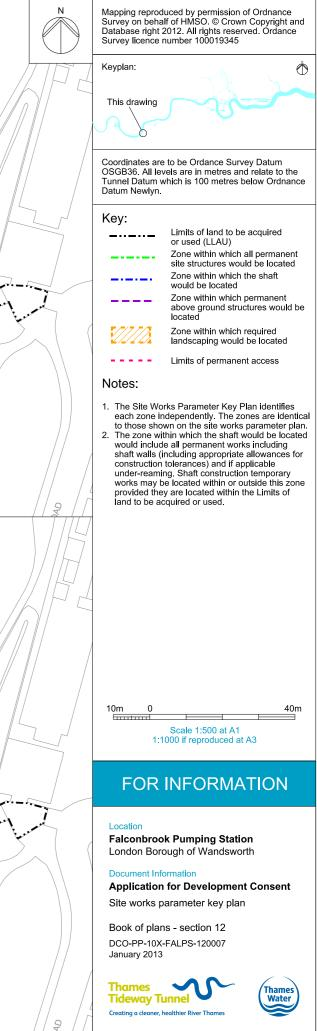




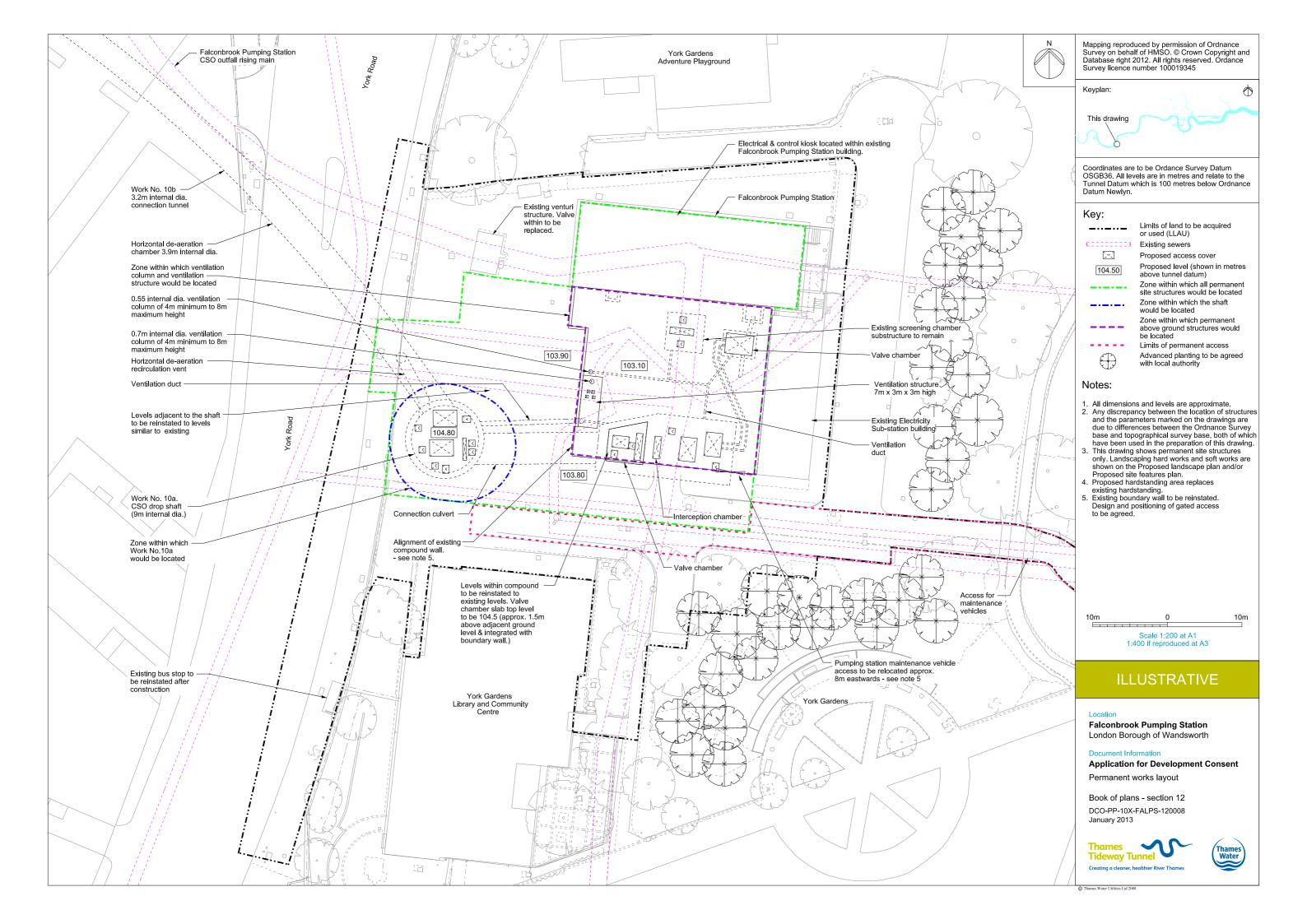


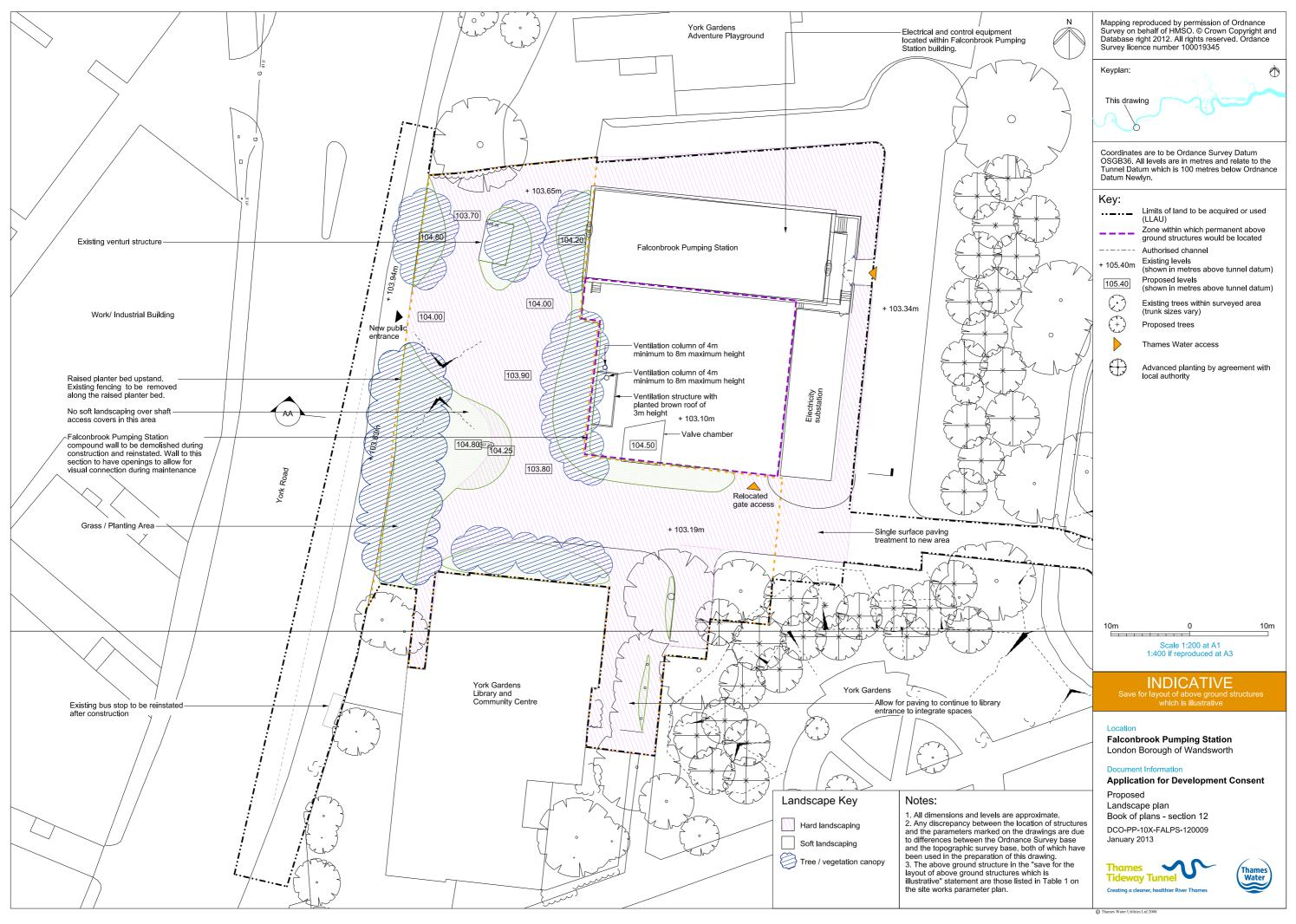


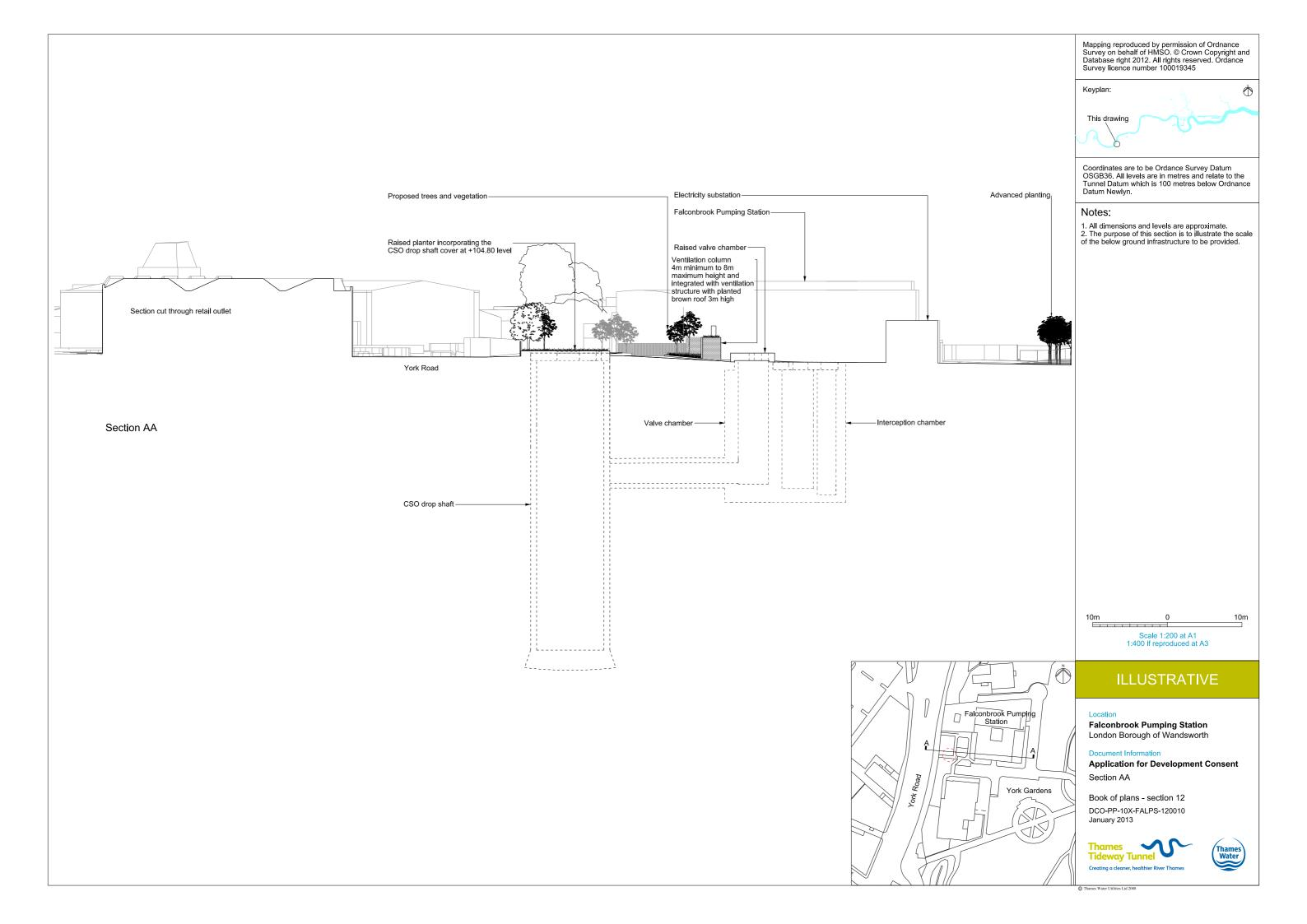


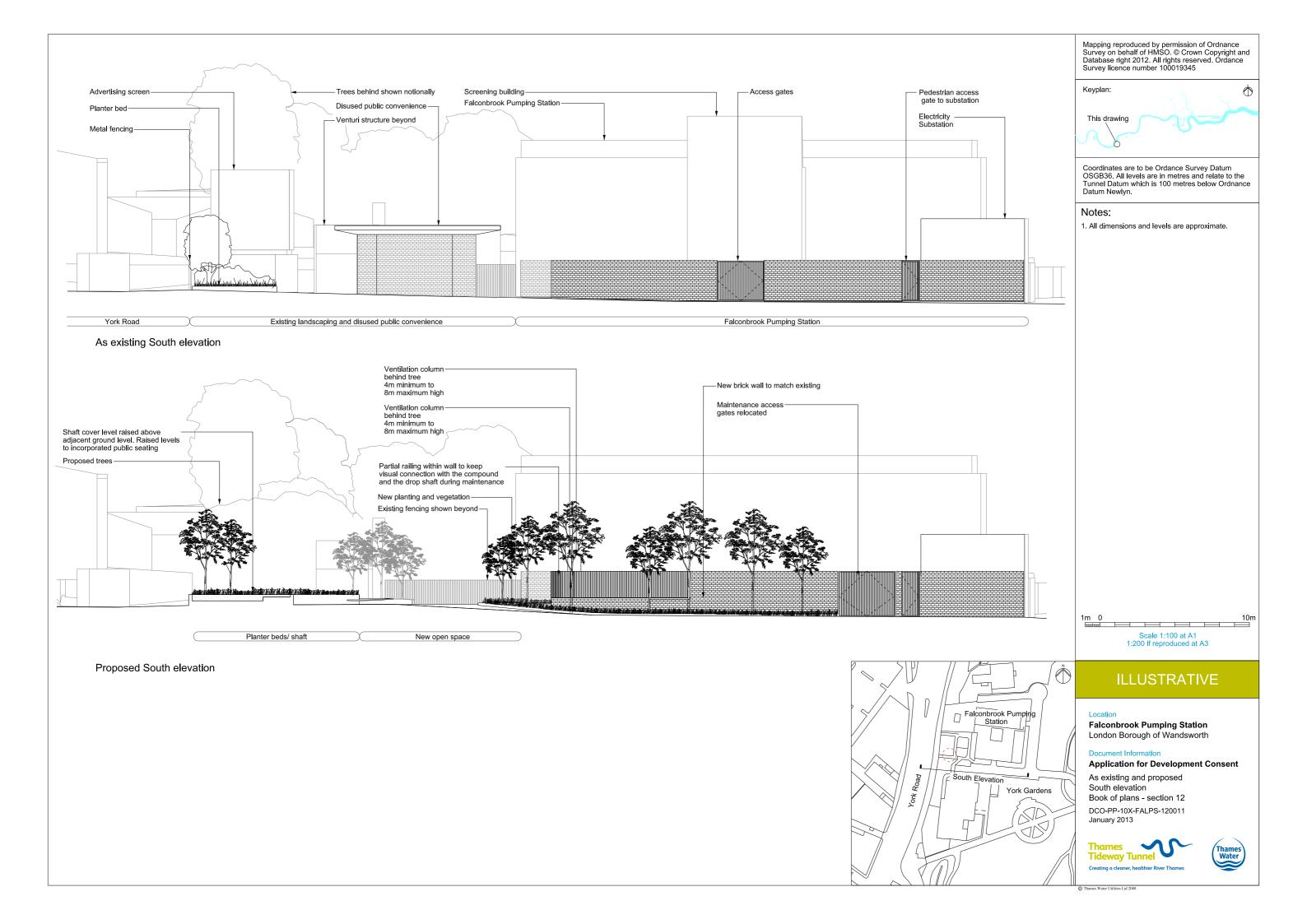


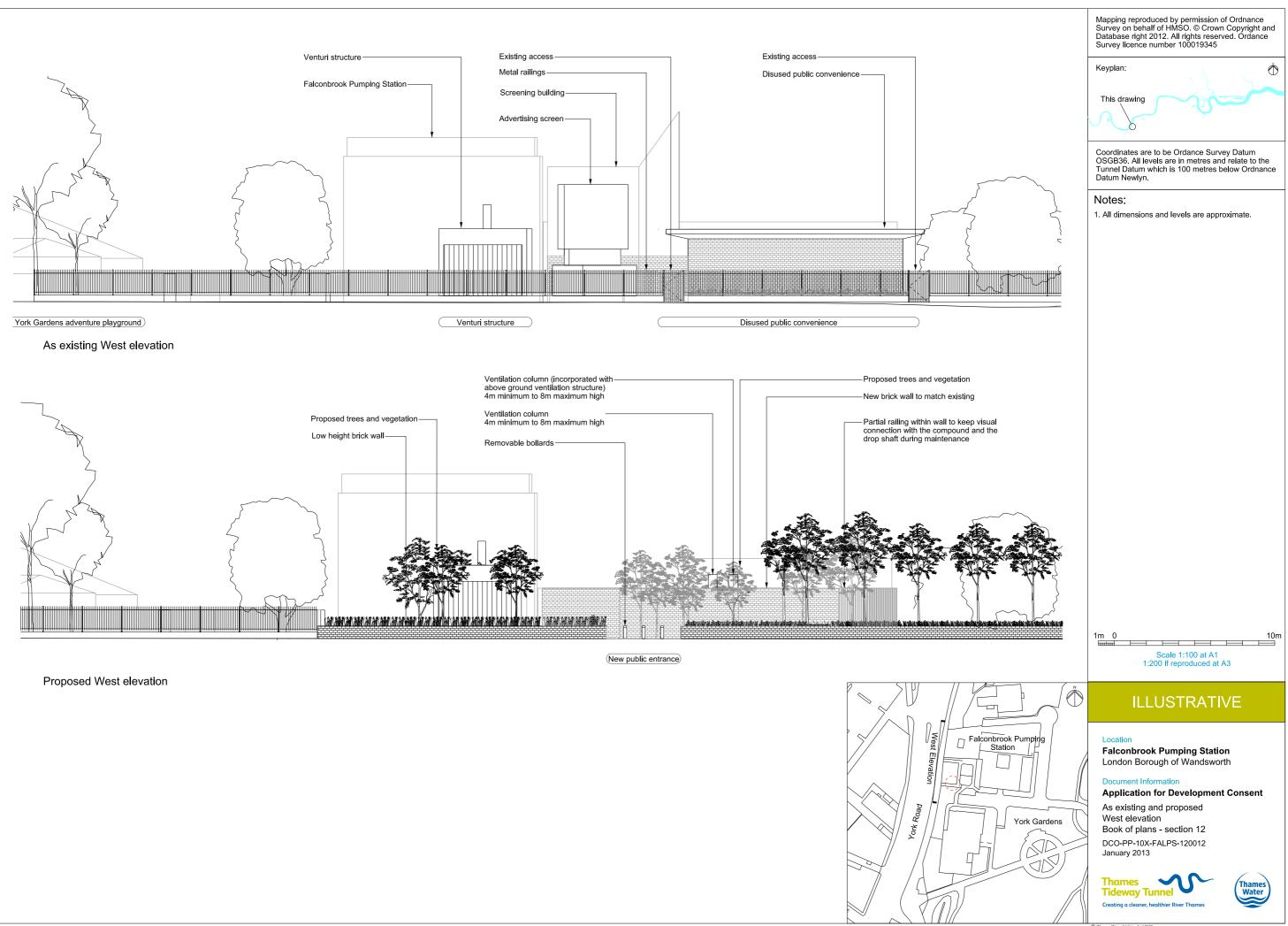
Thames Water Utilities Ltd 2008

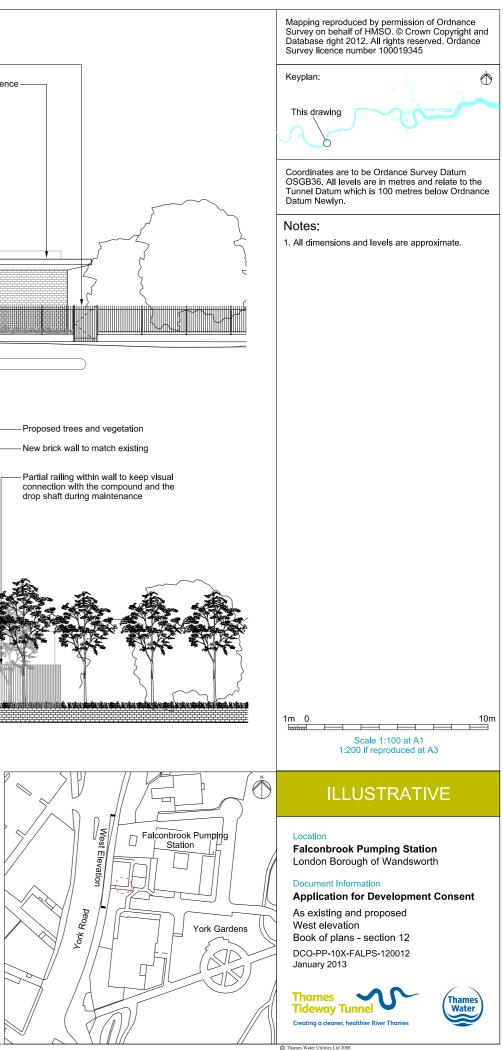


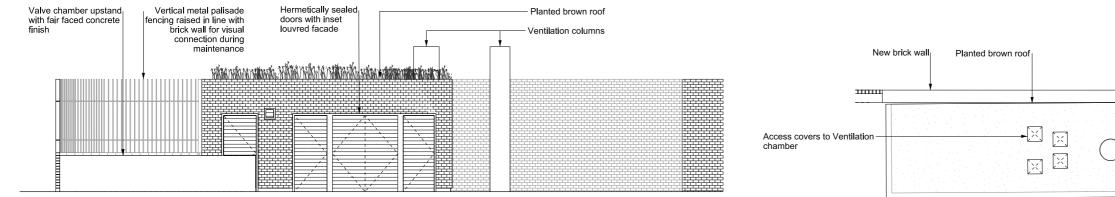


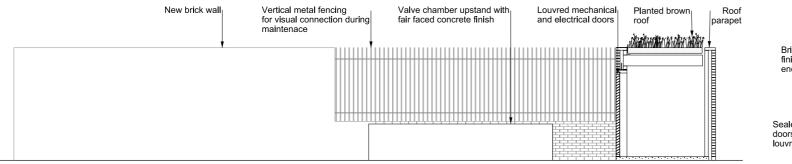


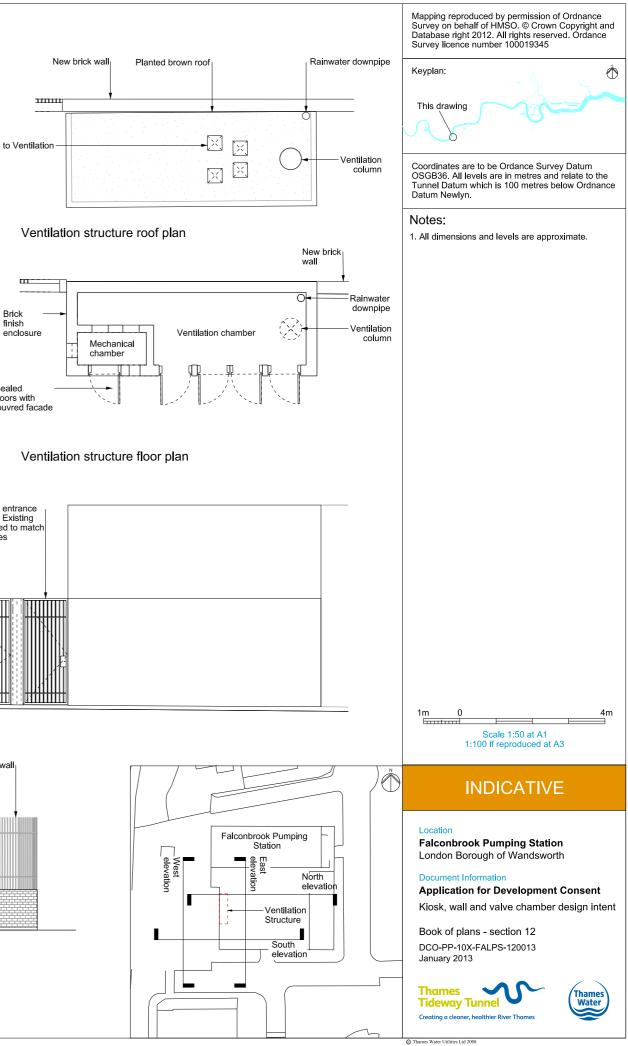


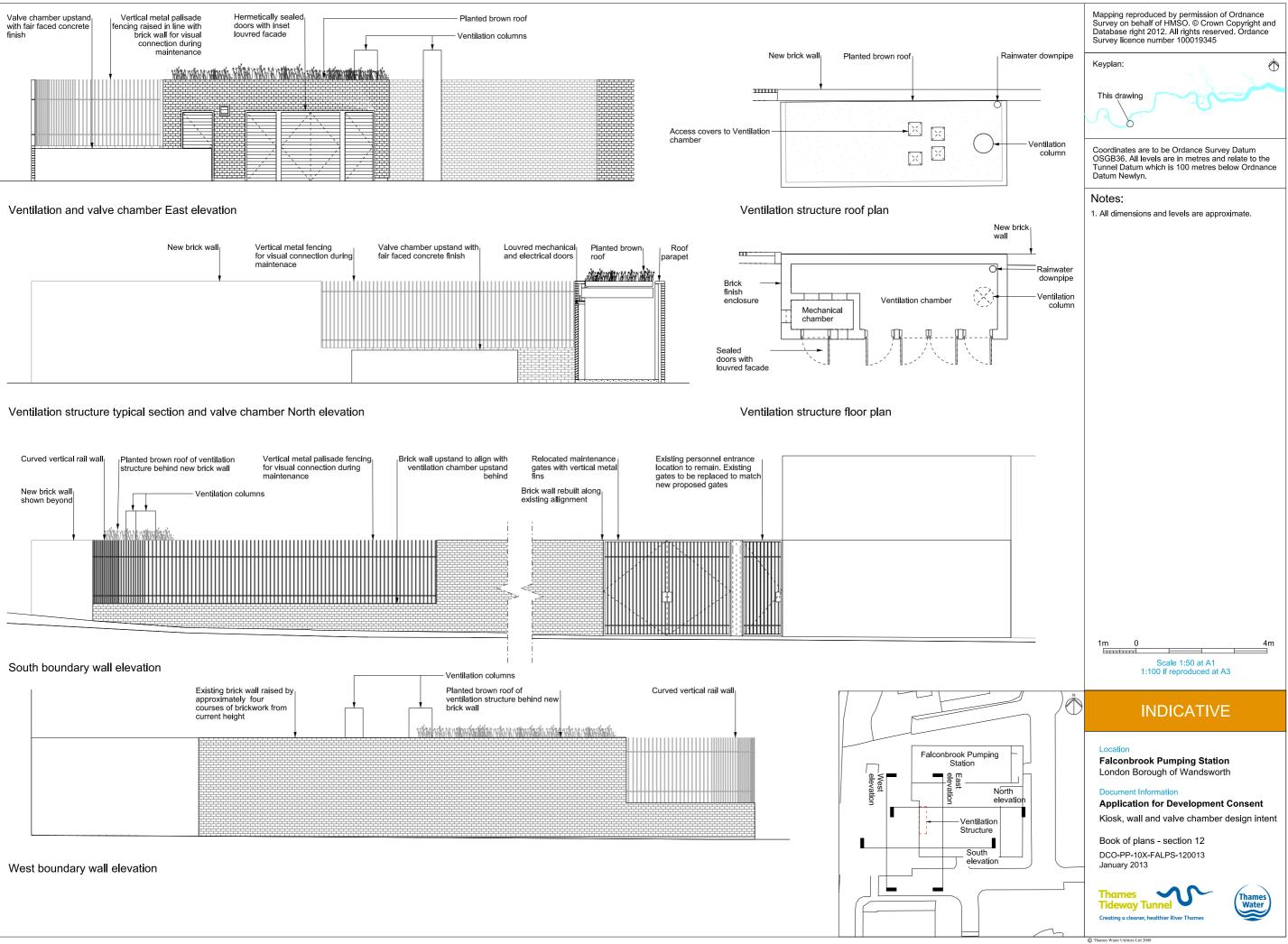


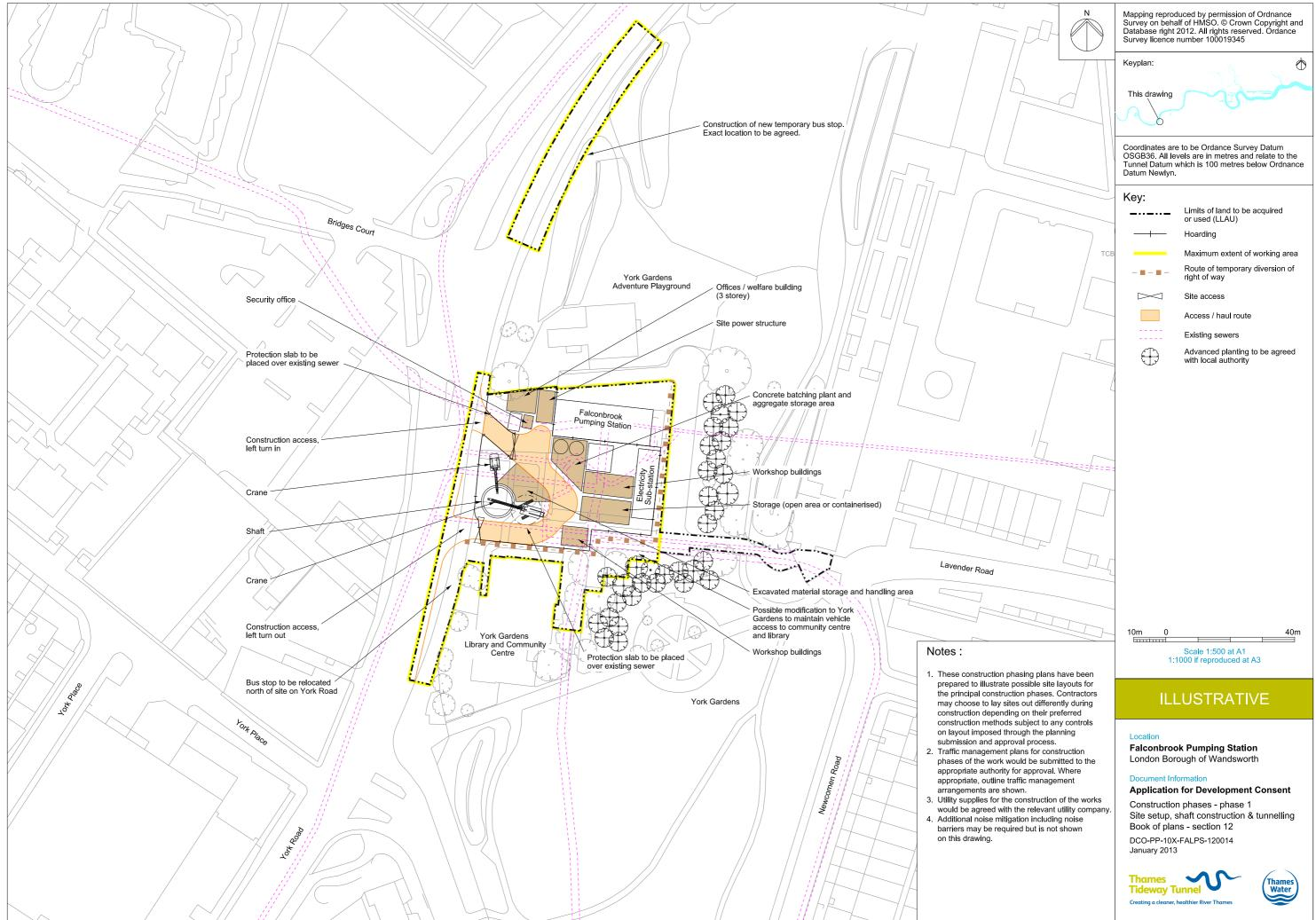


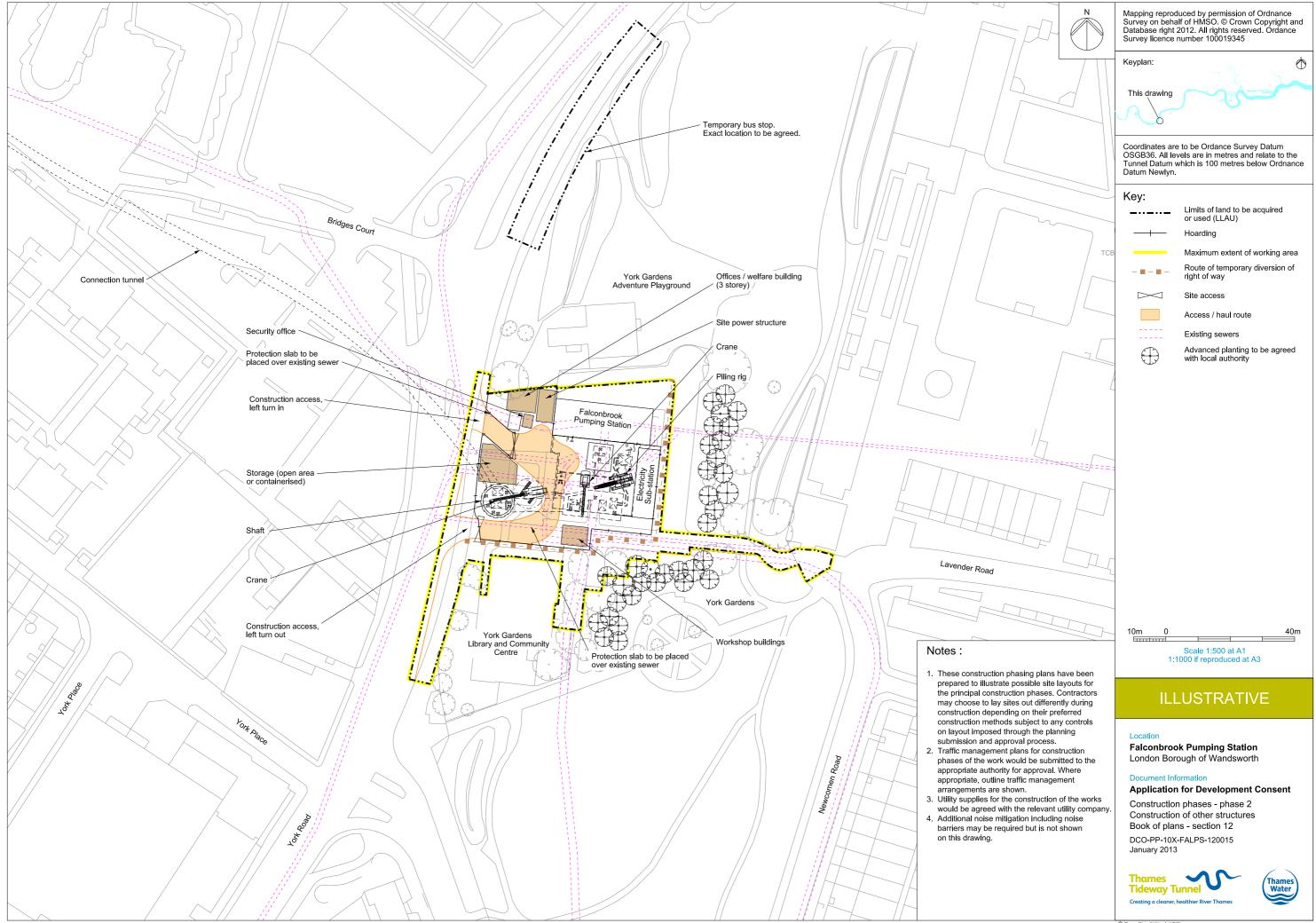




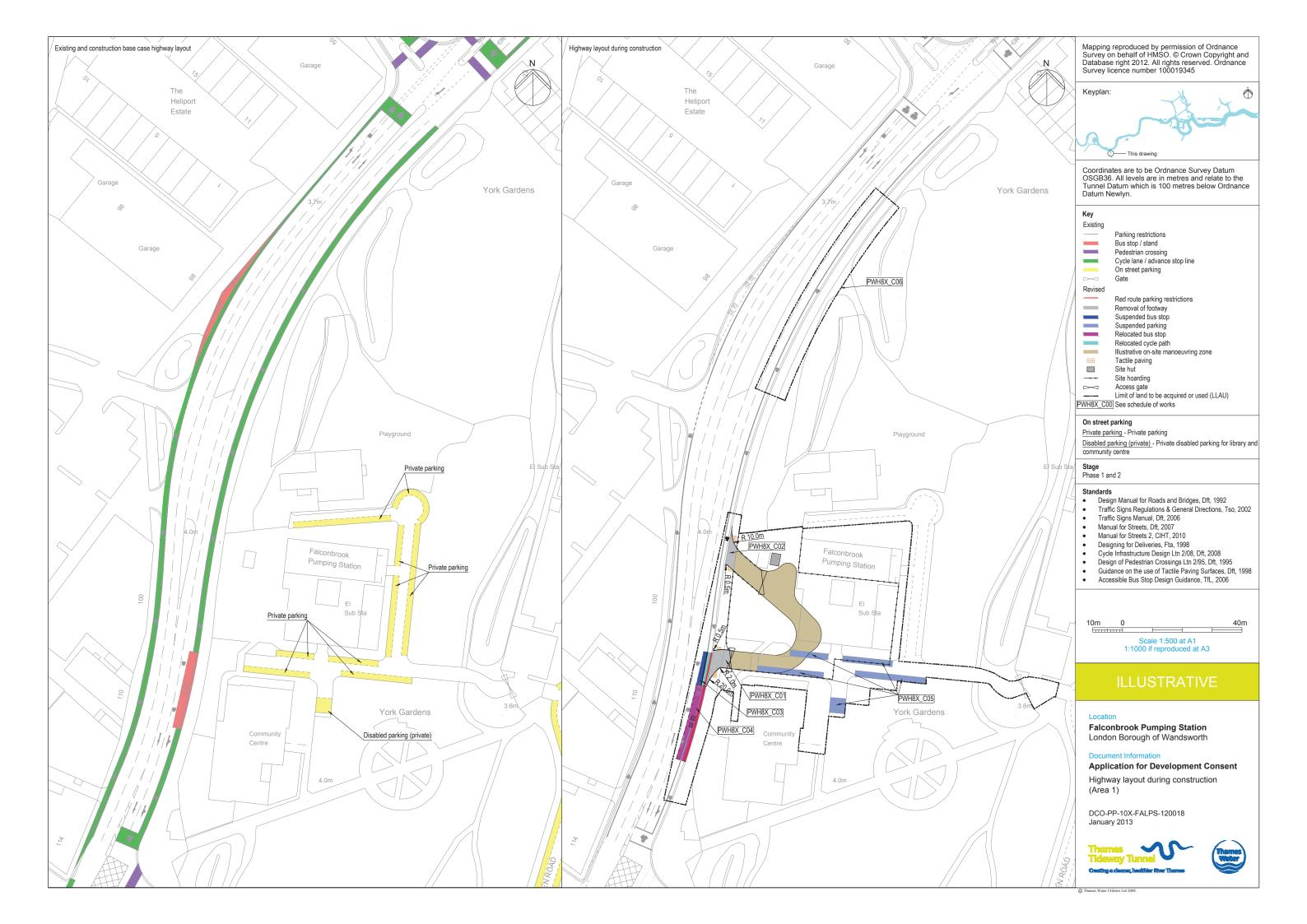


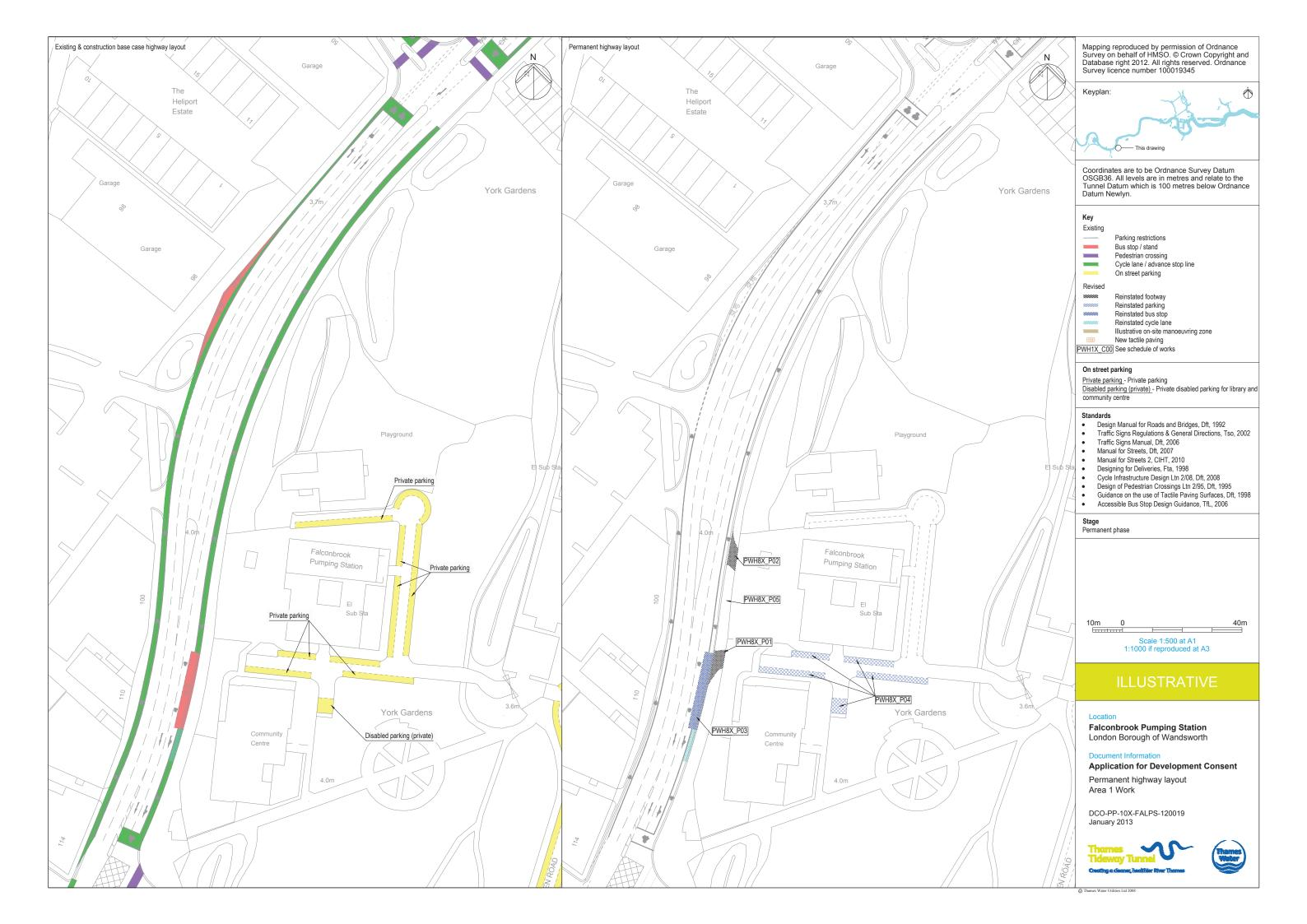






C Thames Water Utilities Ltd 2008





#### Copyright notice

Copyright © Thames Water Utilities Limited January 2013. All rights reserved.

Any plans, drawings, designs and materials (materials) submitted by Thames Water Utilities Limited (Thames Water) as part of this application for Development Consent to the Planning Inspectorate are protected by copyright. You may only use this material (including making copies of it) in order to (a) inspect those plans, drawings, designs and materials at a more convenient time or place; or (b) to facilitate the exercise of a right to participate in the pre-examination or examination stages of the application which is available under the Planning Act 2008 and related regulations. Use for any other purpose is prohibited and further copies must not be made without the prior written consent of Thames Water.

#### Thames Water Utilities Limited

Clearwater Court, Vastern Road, Reading RG1 8DB

The Thames Water logo and Thames Tideway Tunnel logo are © Thames Water Utilities Limited. All rights reserved.

DCO-DT-000-ZZZZZ-021200

