**Thames Tideway Tunnel** Thames Water Utilities Limited

# **Application for Development Consent**

Application Reference Number: WWO10001

# Book of Plans

Doc Ref: 2.24 Greenwich Pumping Station

APFP Regulations 2009: Regulation **5(2)(k), (o)** 

Hard copy available in

Box **62** Folder **C** January 2013








This page is intentionally left blank

## **Application for Development Consent: Book of Plans**

Box	Volume	Section	Location	Drawing type or site location	
	1	1	Project-wide drawings	Works plan and sections	
		2	Project-wide drawings	Land acquisition plans	
		3	Project-wide drawings	Land plans	
		4	Project-wide drawings	Crown and special category land plans	
	2	5	Site drawings	Acton Storm Tanks	
		6	Site drawings	Hammersmith Pumping Station	
		7	Site drawings	Barn Elms	
61		8	Site drawings	Putney Embankment Foreshore	
		9	Site drawings	Carnwath Road Riverside	
	3	10	Site drawings	Dormay Street	
		11	Site drawings	King George's Park	
		12	Site drawings	Falconbrook Pumping Station	
		13	Site drawings	Cremorne Wharf Depot	
		14	Site drawings	Chelsea Embankment Foreshore	
		15	Site drawings	Kirtling Street	
62	4	16	Site drawings	Heathwall Pumping Station	
		17	Site drawings	Albert Embankment Foreshore	
		18	Site drawings	Victoria Embankment Foreshore	
		19	Site drawings	Blackfriars Bridge Foreshore	
	5	20	Site drawings	Shad Thames Pumping Station	
		21	Site drawings	Chambers Wharf	
		22	Site drawings	Earl Pumping Station	
		23	Site drawings	Deptford Church Street	
	6	24	Site drawings	Greenwich Pumping Station	
		25	Site drawings	King Edward Memorial Park Foreshore	
		26	Site drawings	Bekesbourne Street	
		27	Site drawings	Abbey Mils Pumping Station	
		28	Site drawings	Beckton Sewage Treatment Works.	
		29	Project-wide drawings	Ventilation columns	

## List of Volumes

This volume is Volume 6

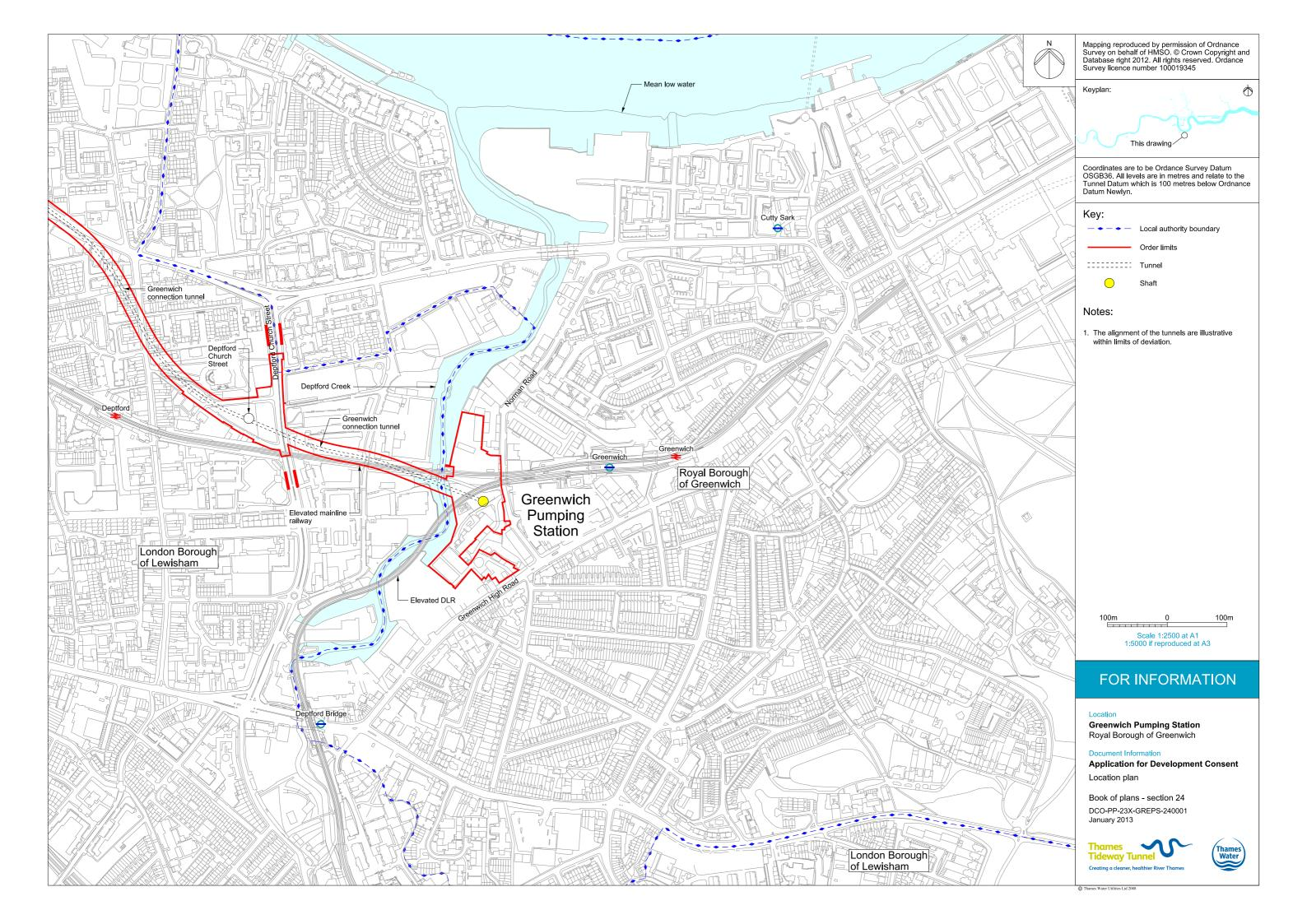


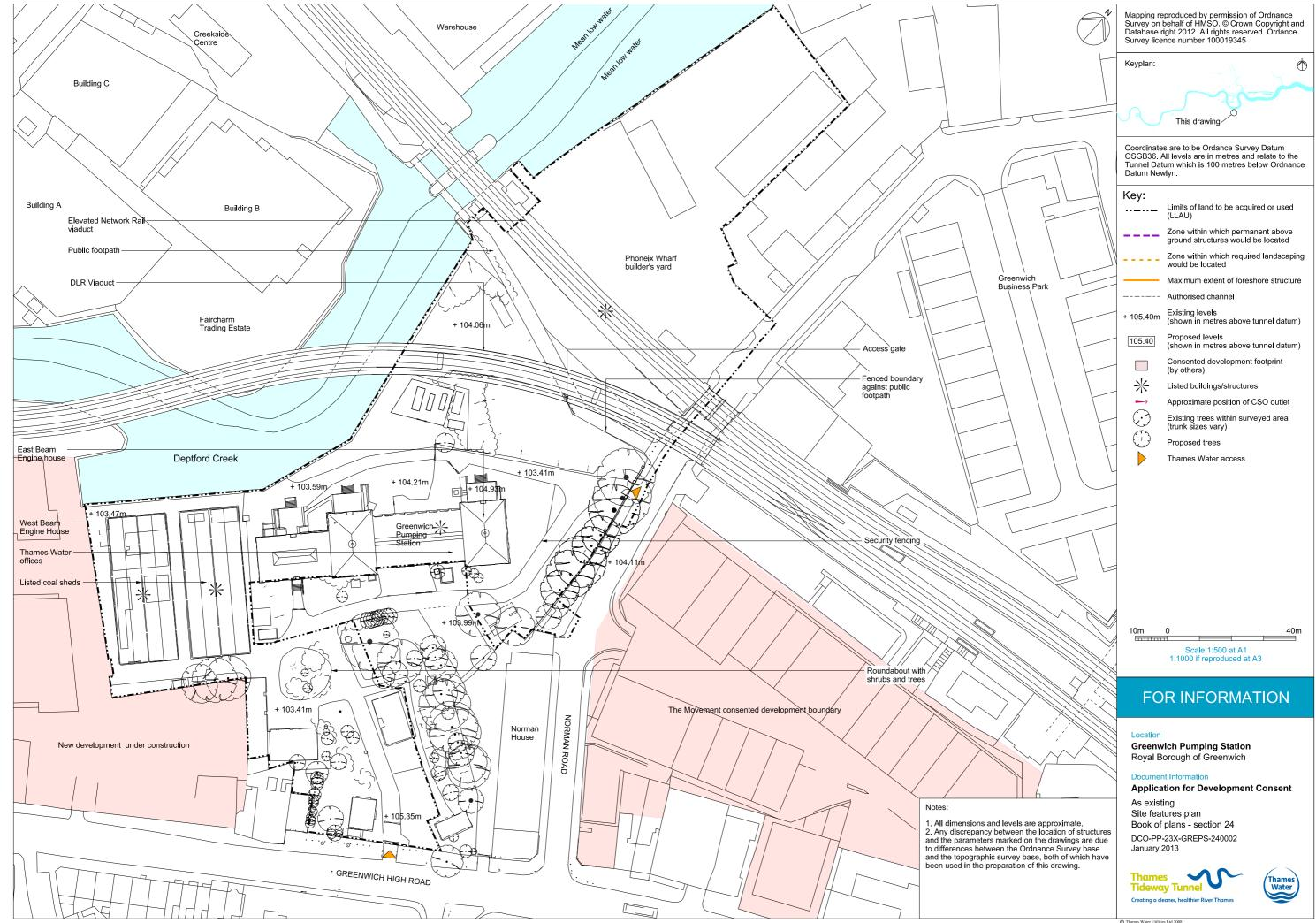
## Volume 6

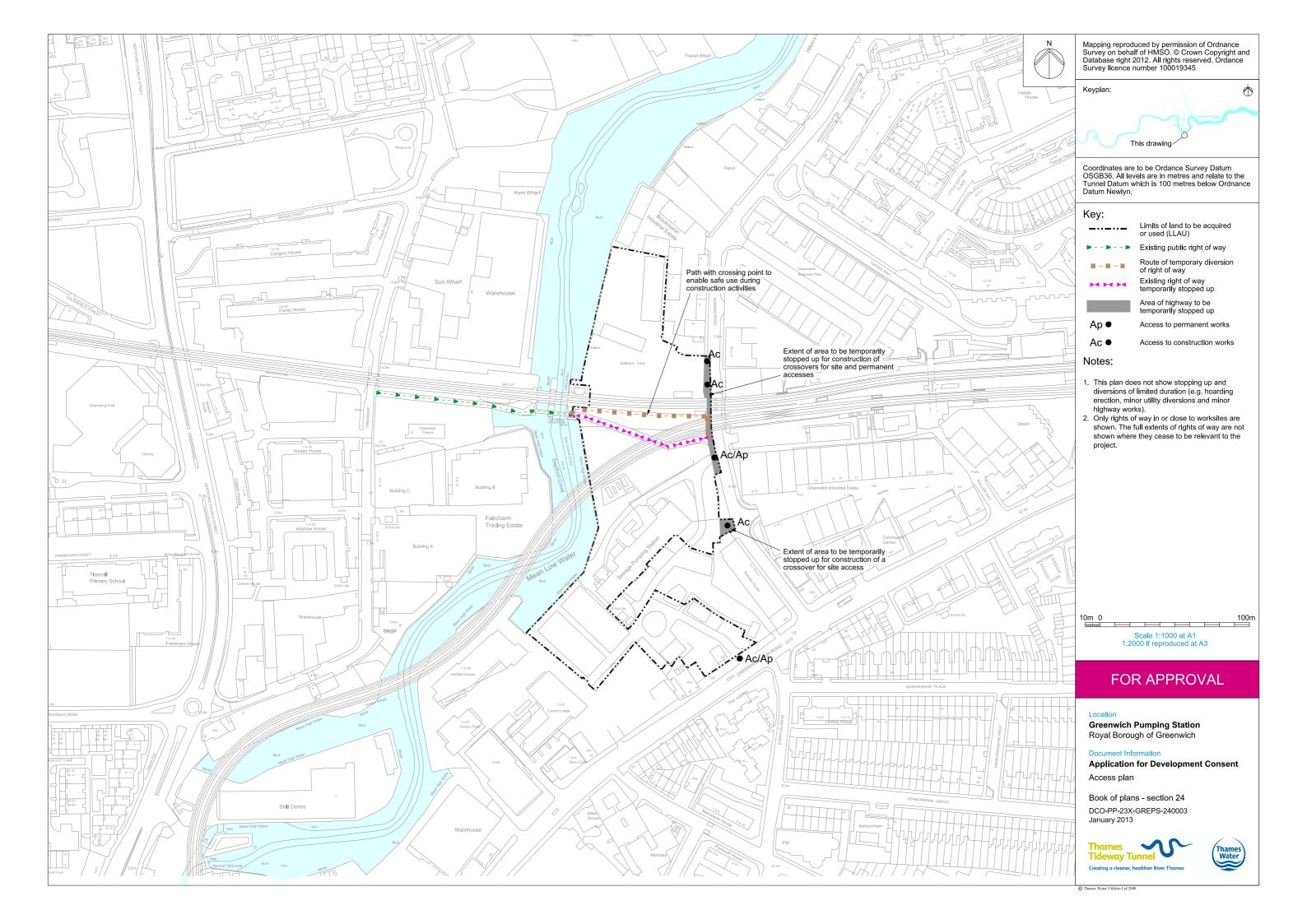
Drawing Title	Sheet No.	Drawing number	Drawing Title	Sheet No.	Drawing number
Section 24: Greenwich Pumping Station	n		Construction phases - phase 2 Tunnelling		DCO-PP-23X-GREPS-240028
Location plan		DCO-PP-23X-GREPS-240001	Construction phases - phase 3 Construction of other structures		DCO-PP-23X-GREPS-240029
As existing site features plan		DCO-PP-23X-GREPS-240002	Highway layout during construction*		DCO-PP-23X-GREPS-240033
Access plan		DCO-PP-23X-GREPS-240003	Permanent highway layout*		DCO-PP-23X-GREPS-240034
Demolition and site clearance	1 of 3	DCO-PP-23X-GREPS-240004	As existing and proposed east elevation		DCO-PP-23X-GREPS-240017
Demolition and site clearance	2 of 3	DCO-PP-23X-GREPS-240005	As existing beam engine house north elevation		DCO-PP-23X-GREPS-240018
Demolition and site clearance	3 of 3	DCO-PP-23X-GREPS-240006	Proposed beam engine house north elevation		DCO-PP-23X-GREPS-240019
Site works parameter plan		DCO-PP-23X-GREPS-240007	As existing beam engine house south elevation with extent of loss		DCO-PP-23X-GREPS-240020
Site works parameter key plan		DCO-PP-23X-GREPS-240008	Proposed beam engine house south elevation		DCO-PP-23X-GREPS-240021
Permanent works layout		DCO-PP-23X-GREPS-240009	Proposed beam engine nouse south elevation		
Proposed site features plan		DCO-PP-23X-GREPS-240010	Existing beam engine house east elevation		DCO-PP-23X-GREPS-240022
Existing floor plan with extent of loss		DCO-PP-23X-GREPS-240011	Proposed beam engine house east elevation		DCO-PP-23X-GREPS-240023
Proposed floor plan		DCO-PP-23X-GREPS-240012	Listed building internal elevations with extent of loss		DCO-PP-23X-GREPS-240024
Section AA		DCO-PP-23X-GREPS-240013	Listed structure interface - entrance door		DCO-PP-23X-GREPS-240025
Section BB		DCO-PP-23X-GREPS-240014	Listed structure interface - windows		DCO-PP-23X-GREPS-240026
Section CC		DCO-PP-23X-GREPS-240015	Construction phases - phase 1 Site setup and		
As existing and proposed north elevation		DCO-PP-23X-GREPS-240016	shaft construction		DCO-PP-23X-GREPS-240027

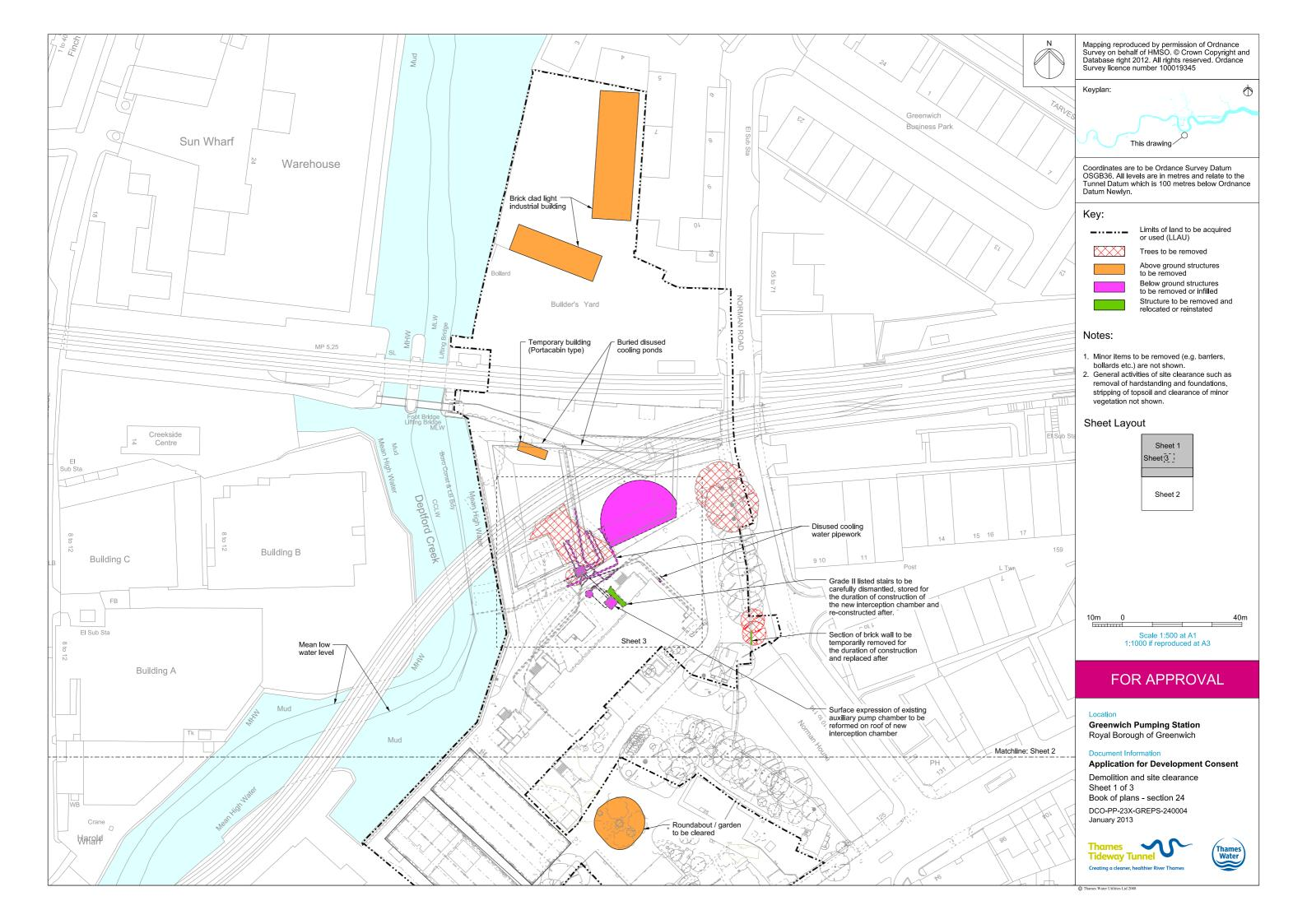
#### List of contents

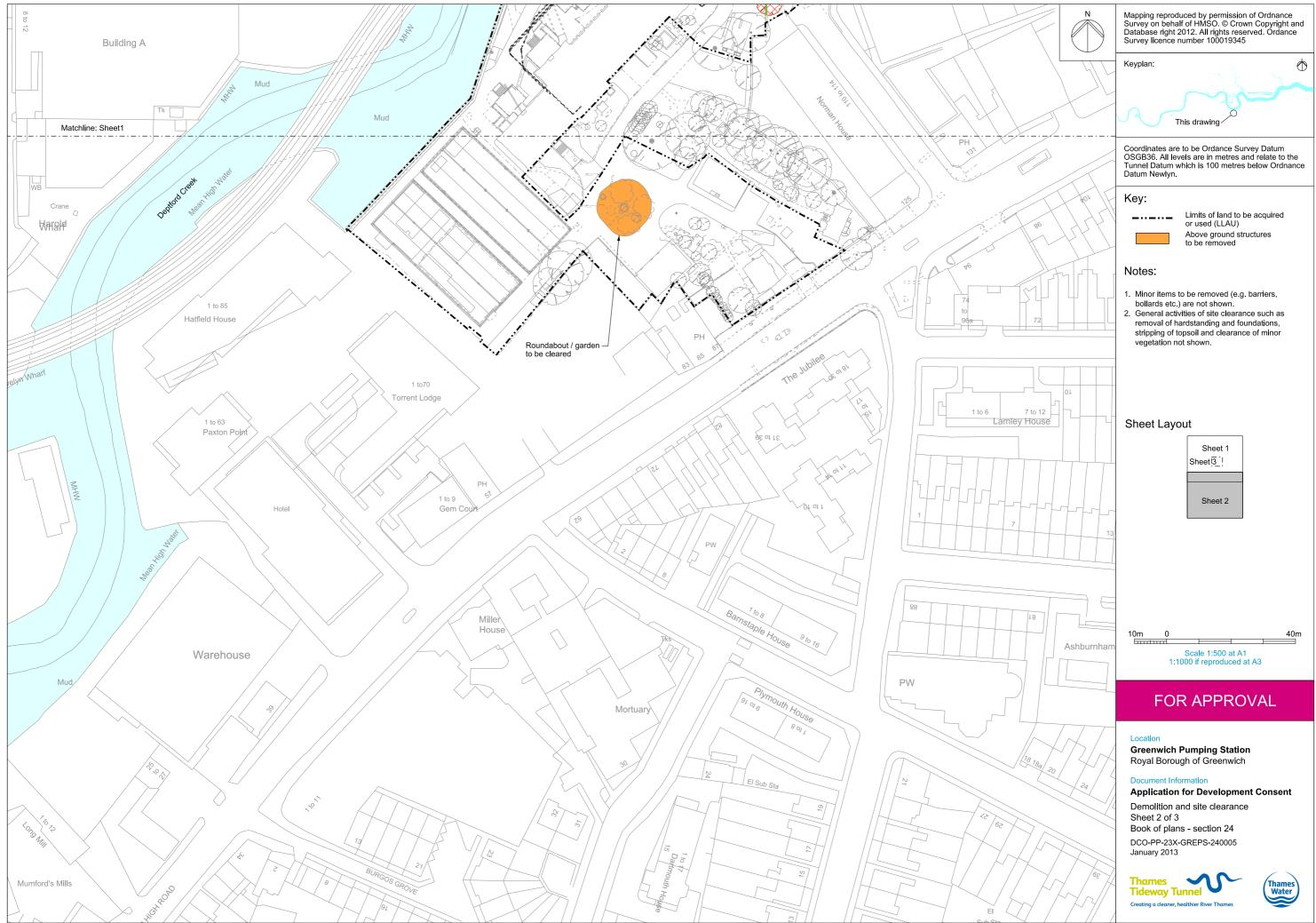
\* Schedules of associated highway works are located in the Transport Assessment



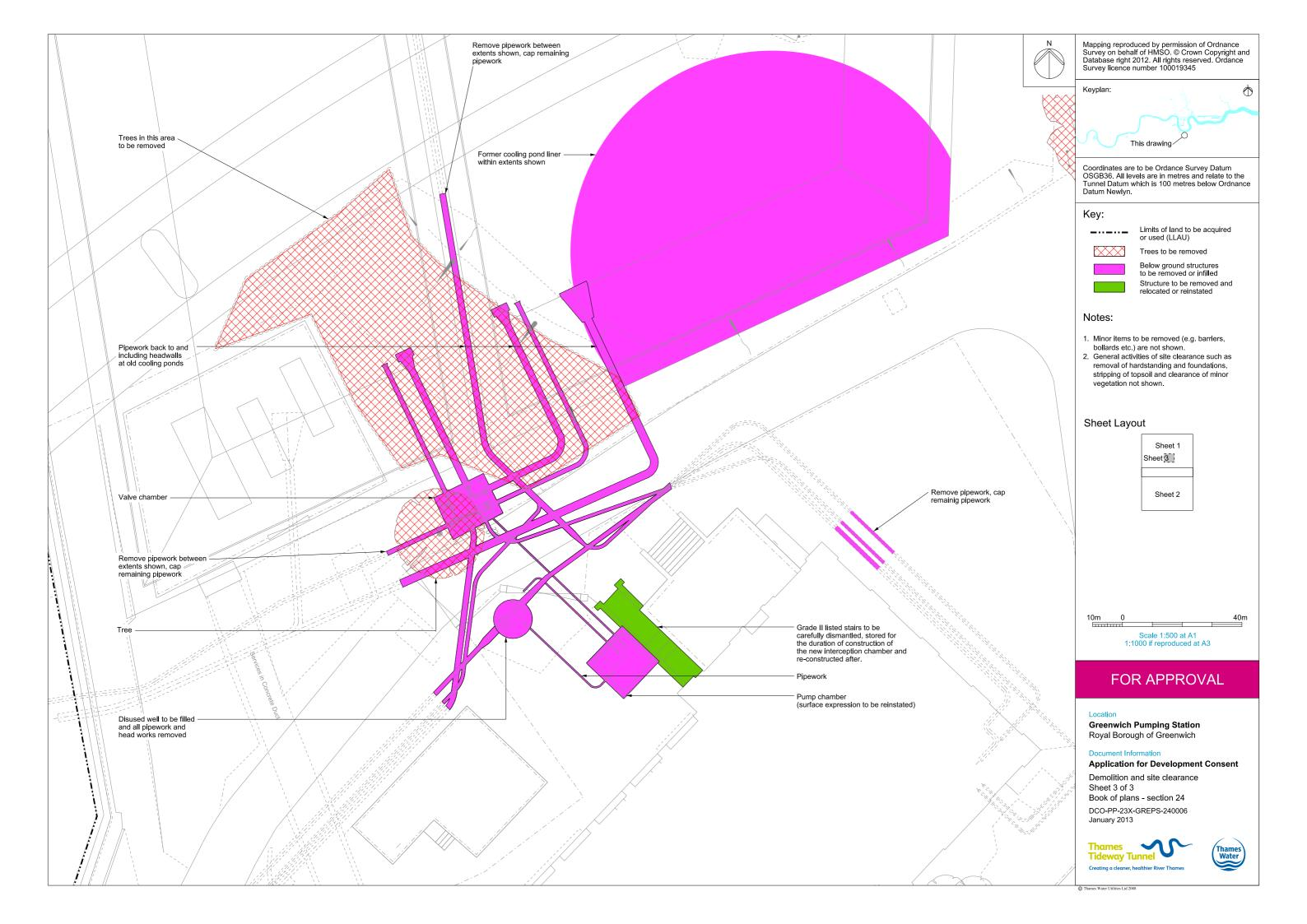


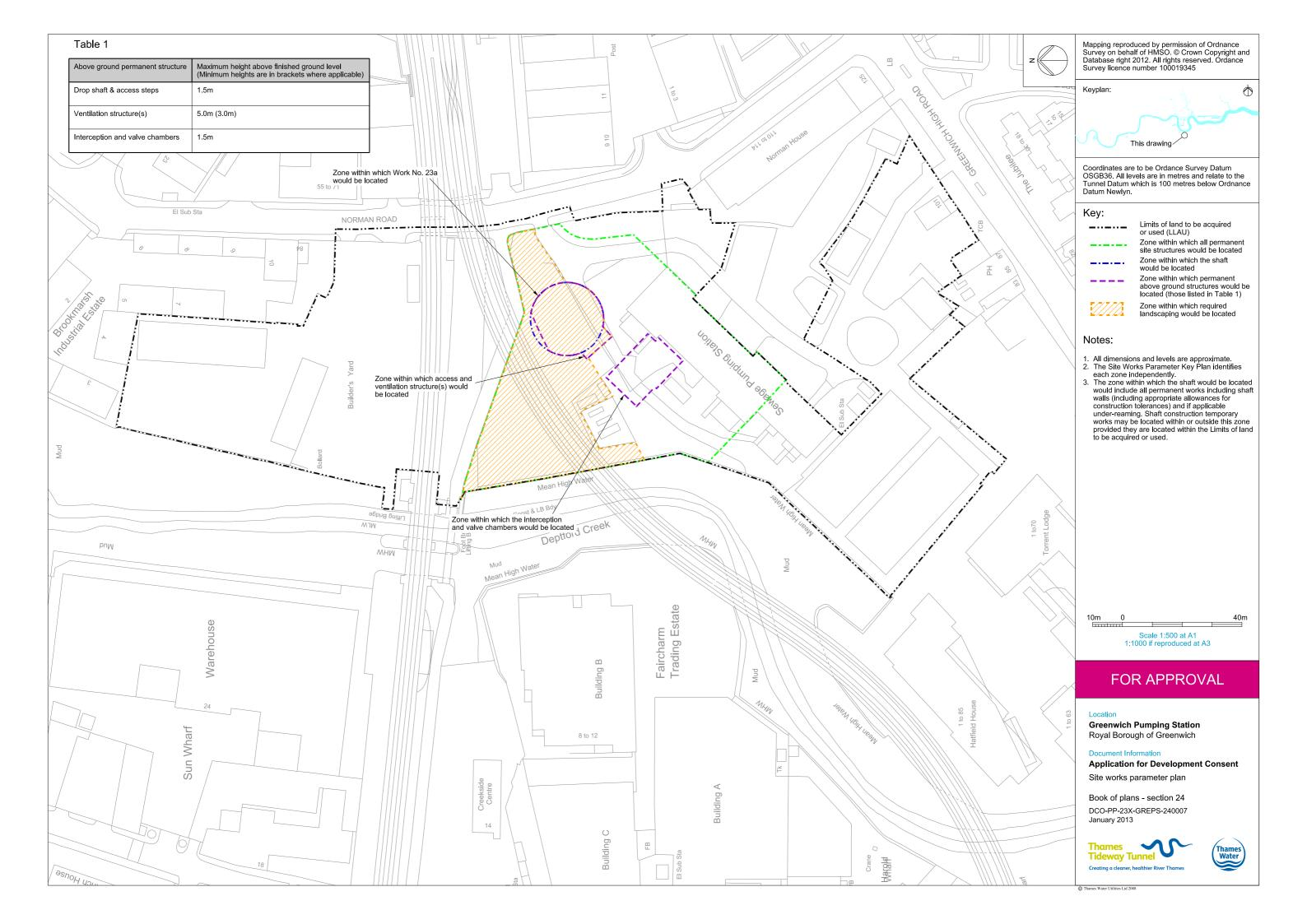




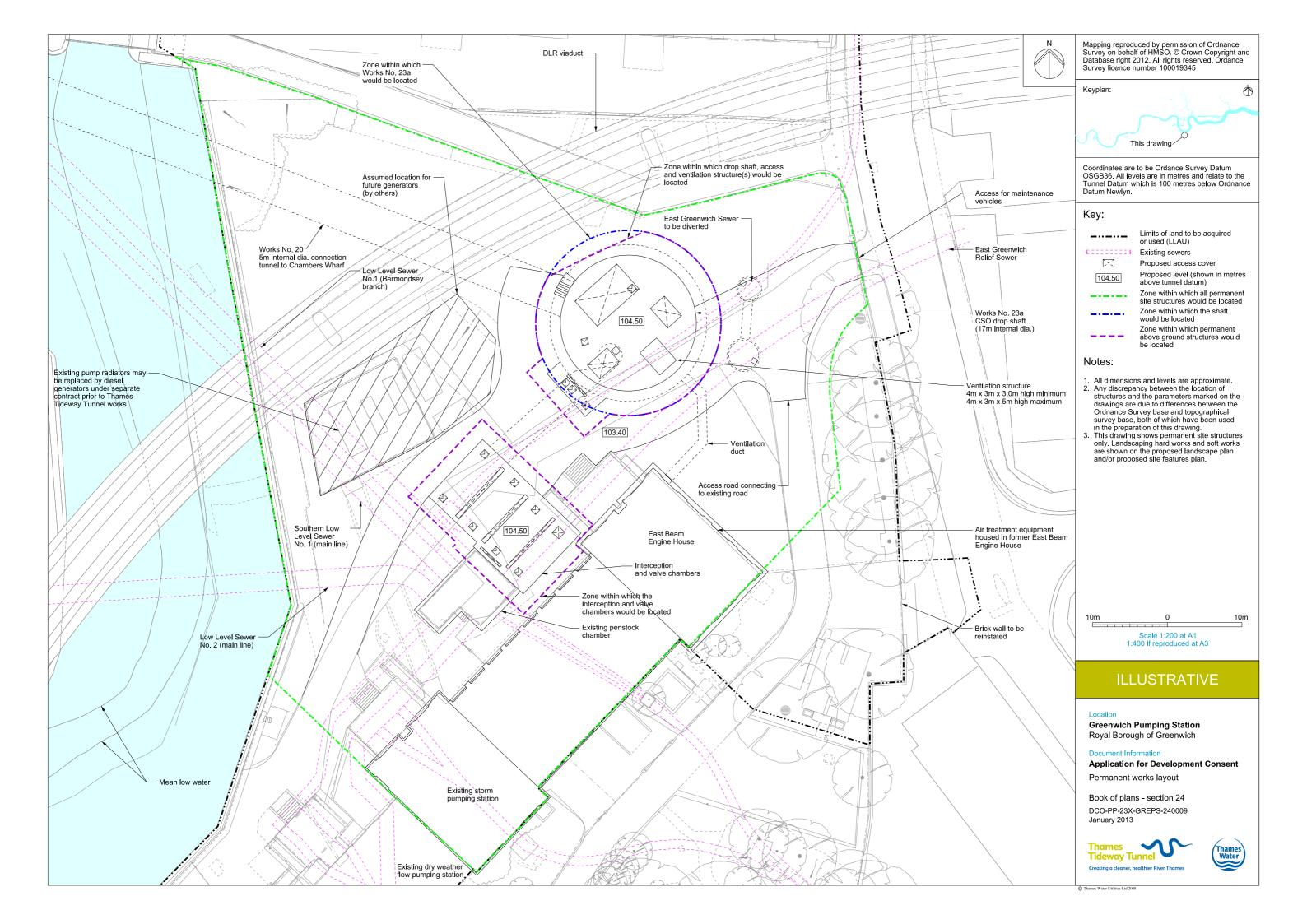


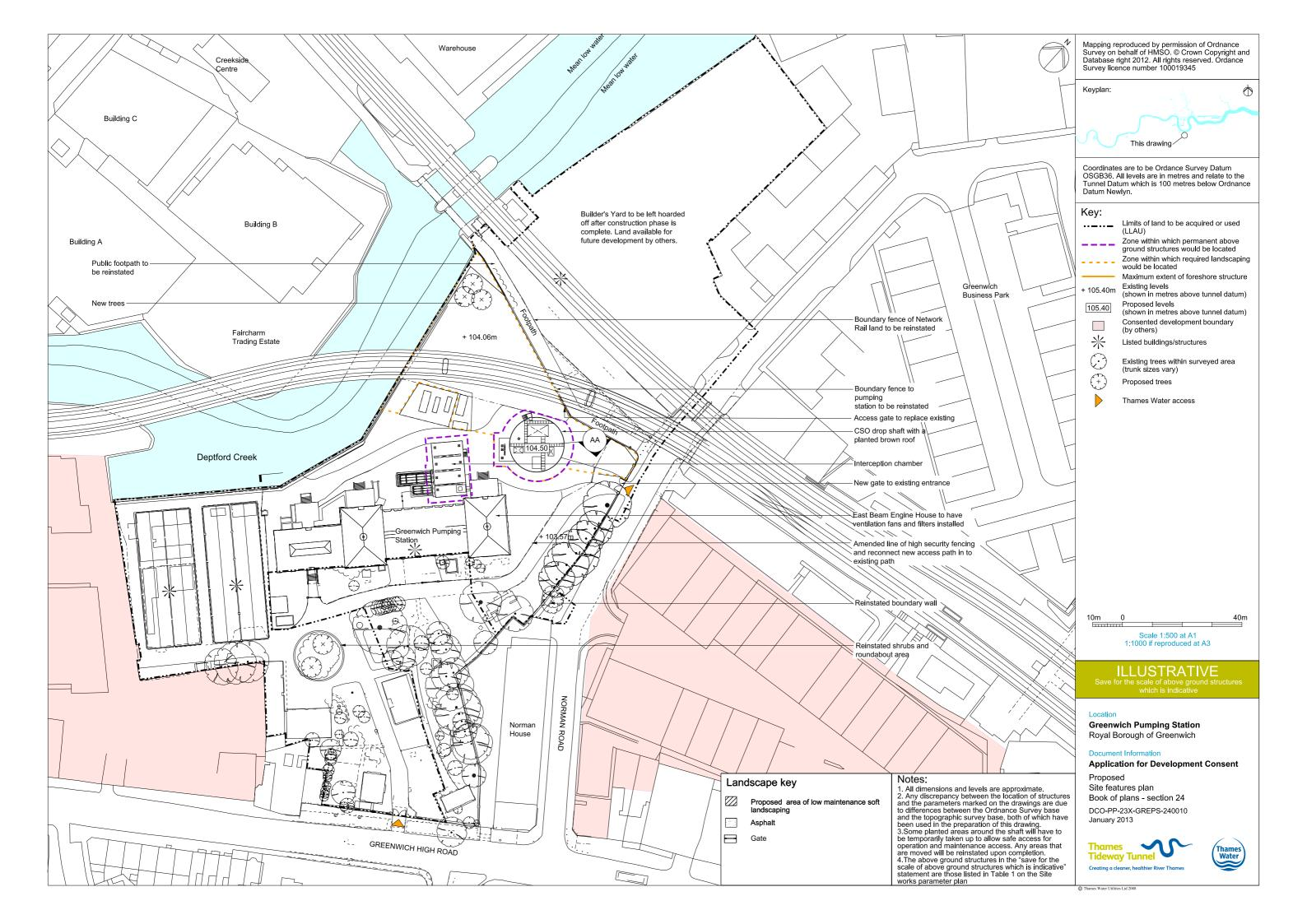
C Thames Water Utilities Ltd 2008

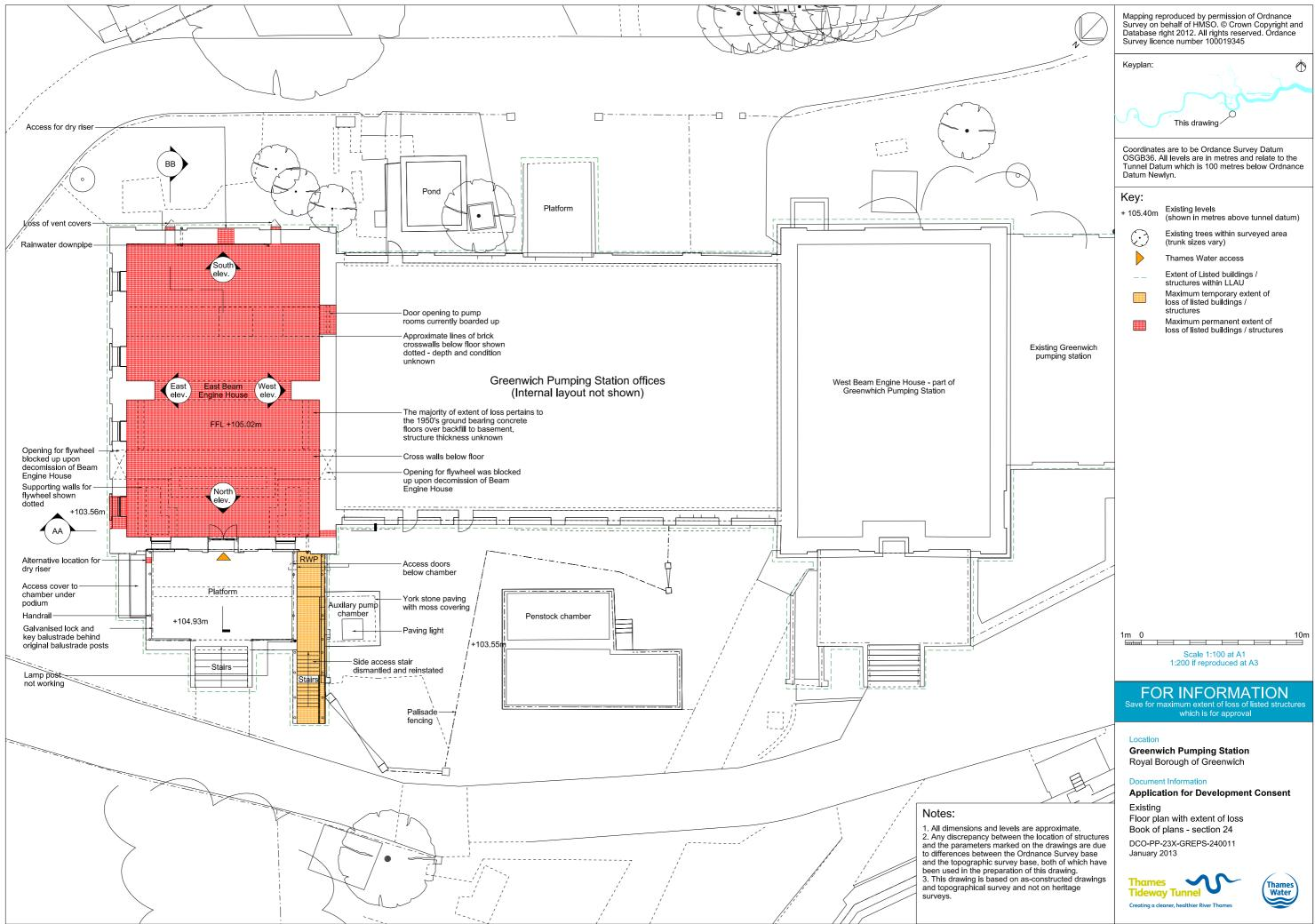




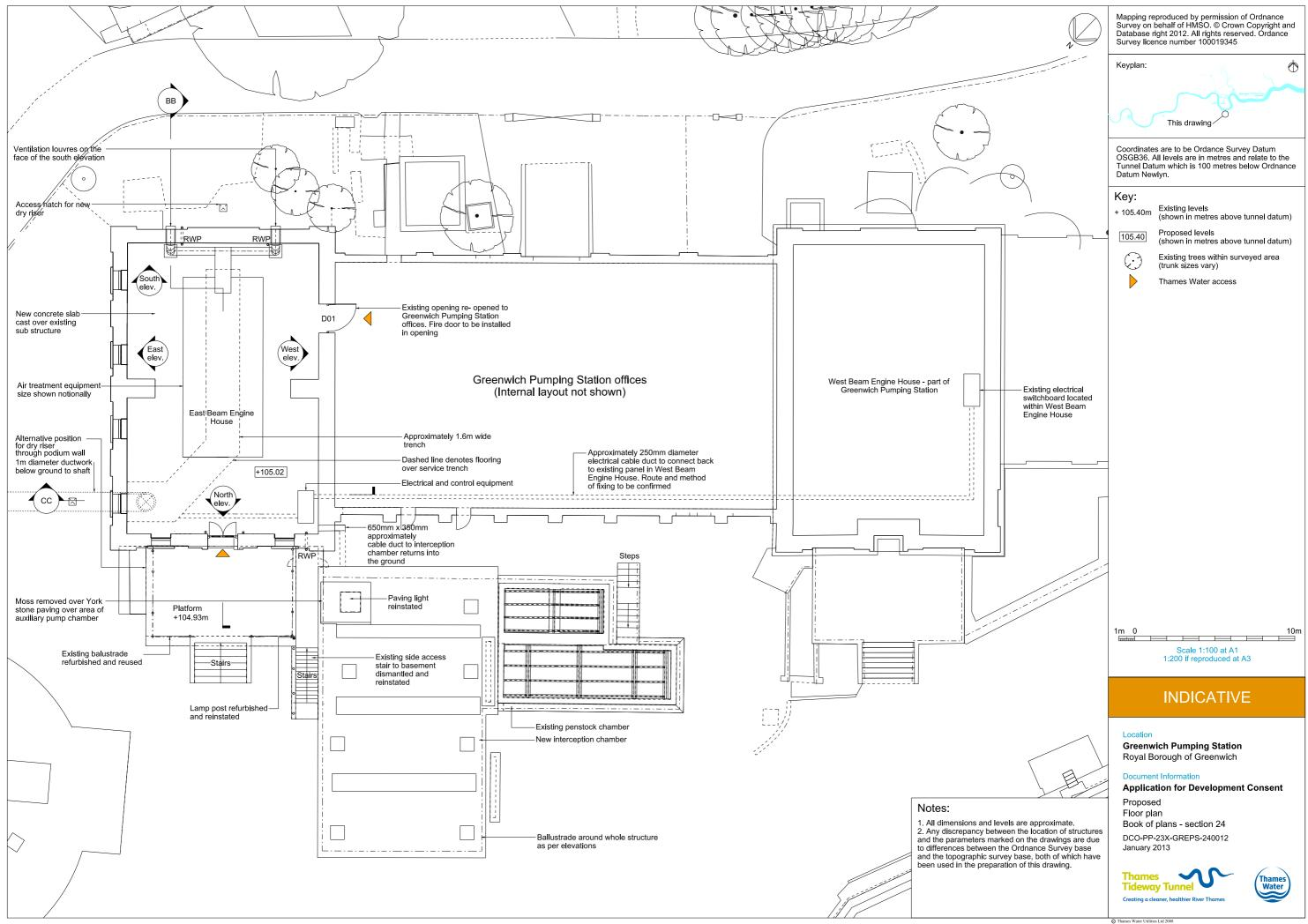


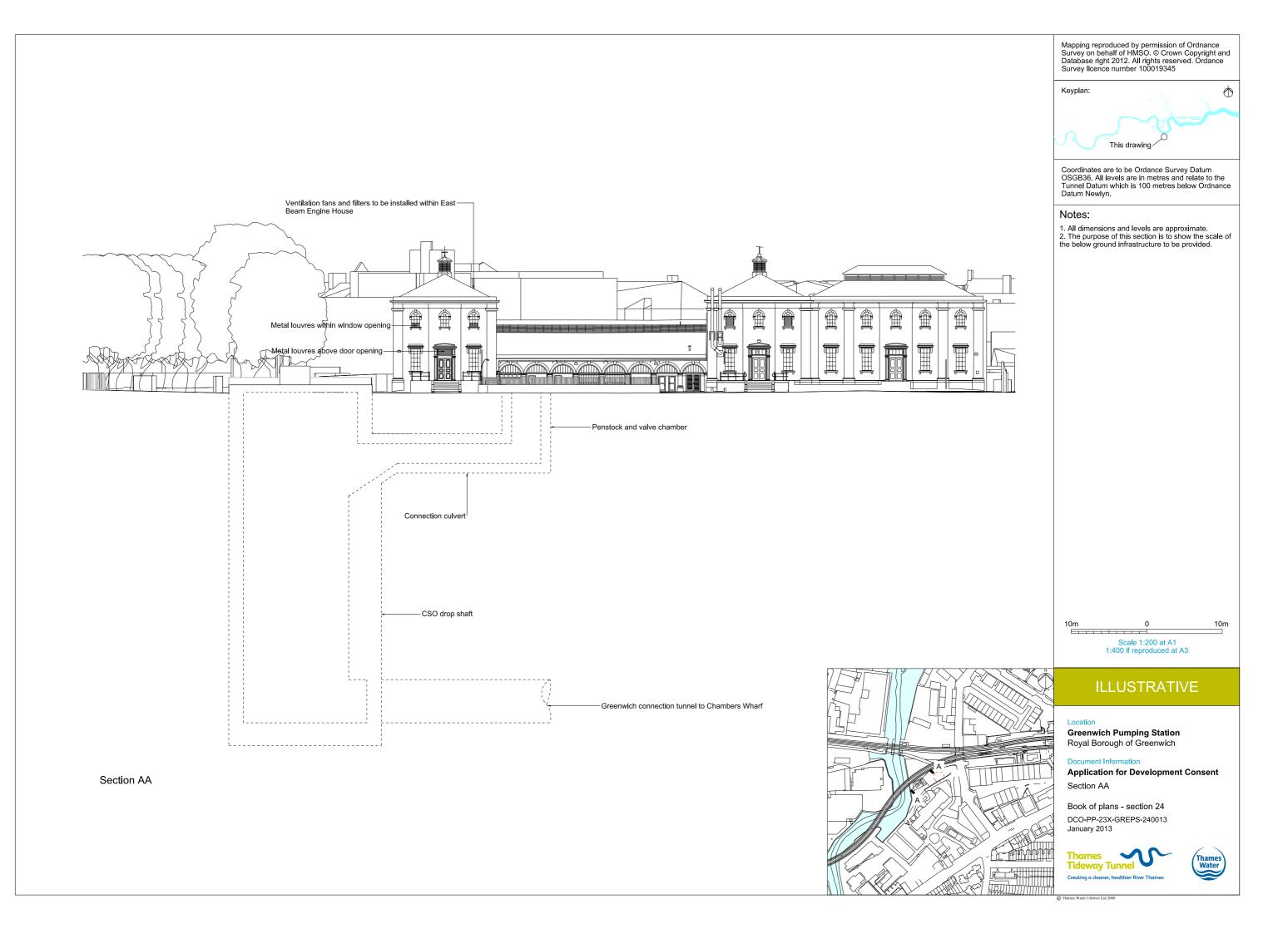


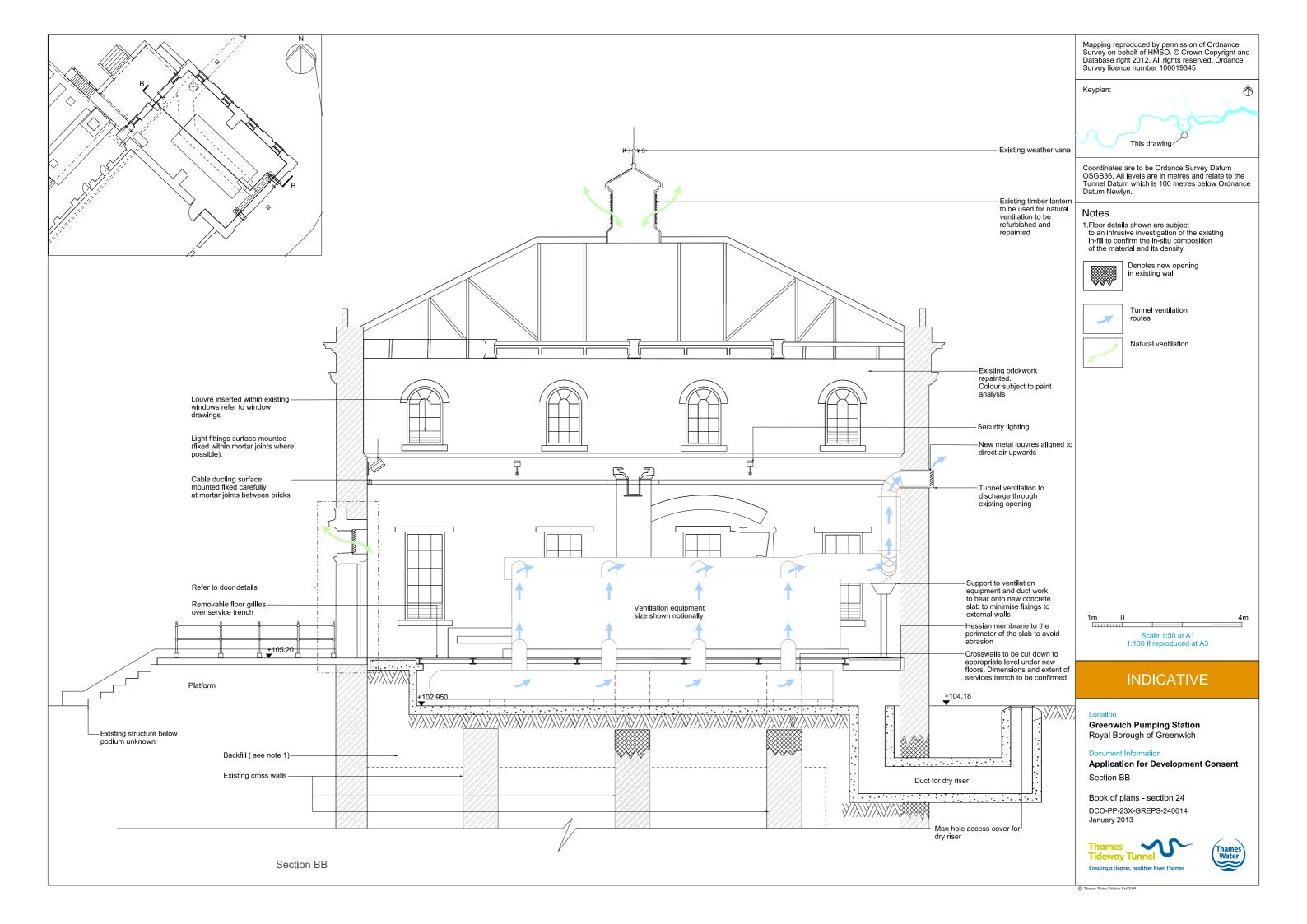


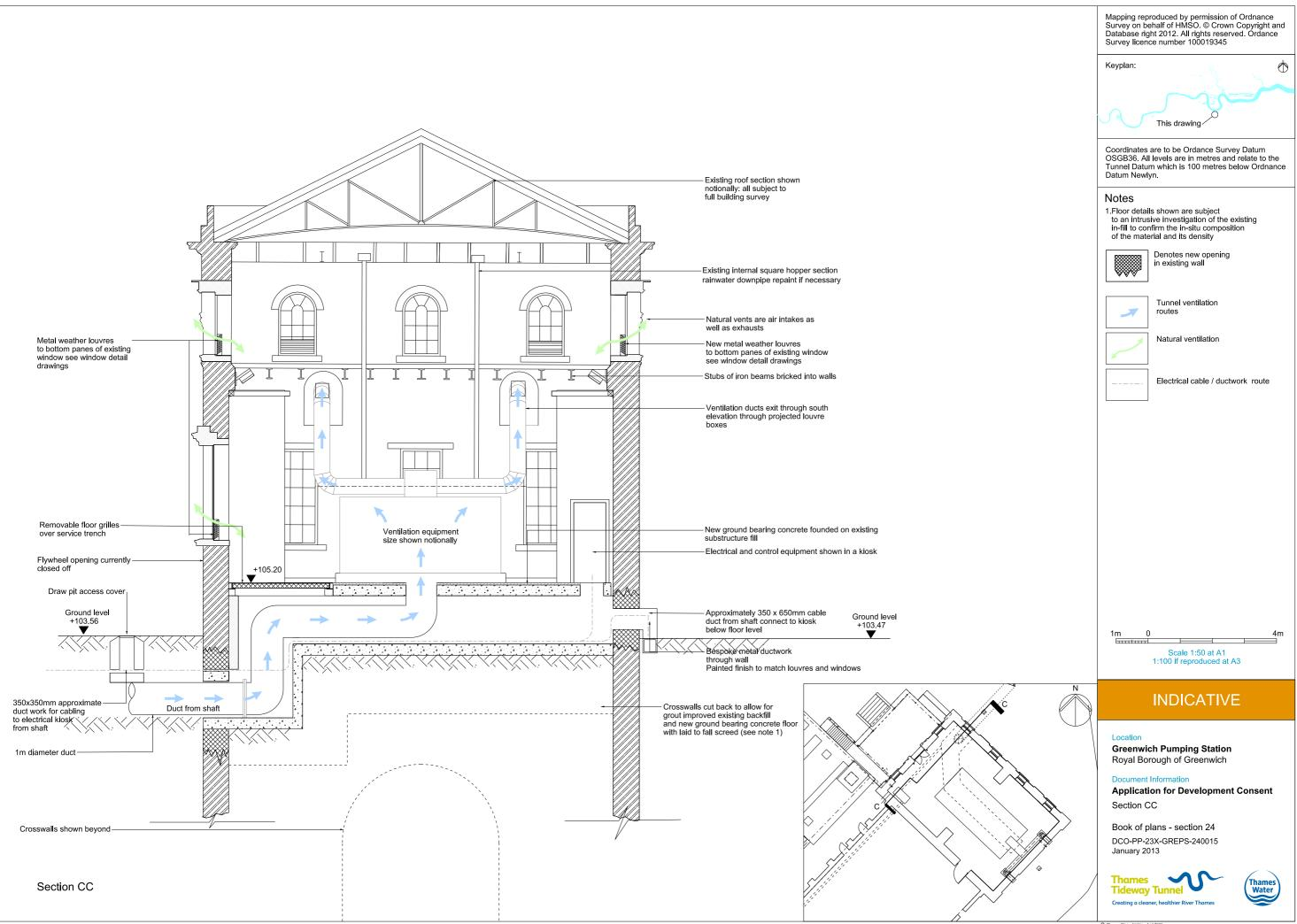


C Thames Water Utilities Ltd 2008



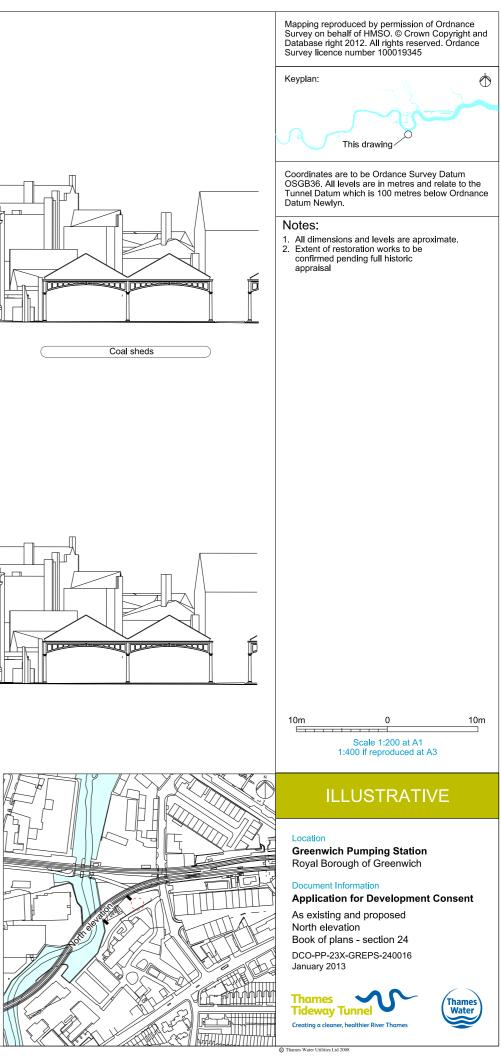


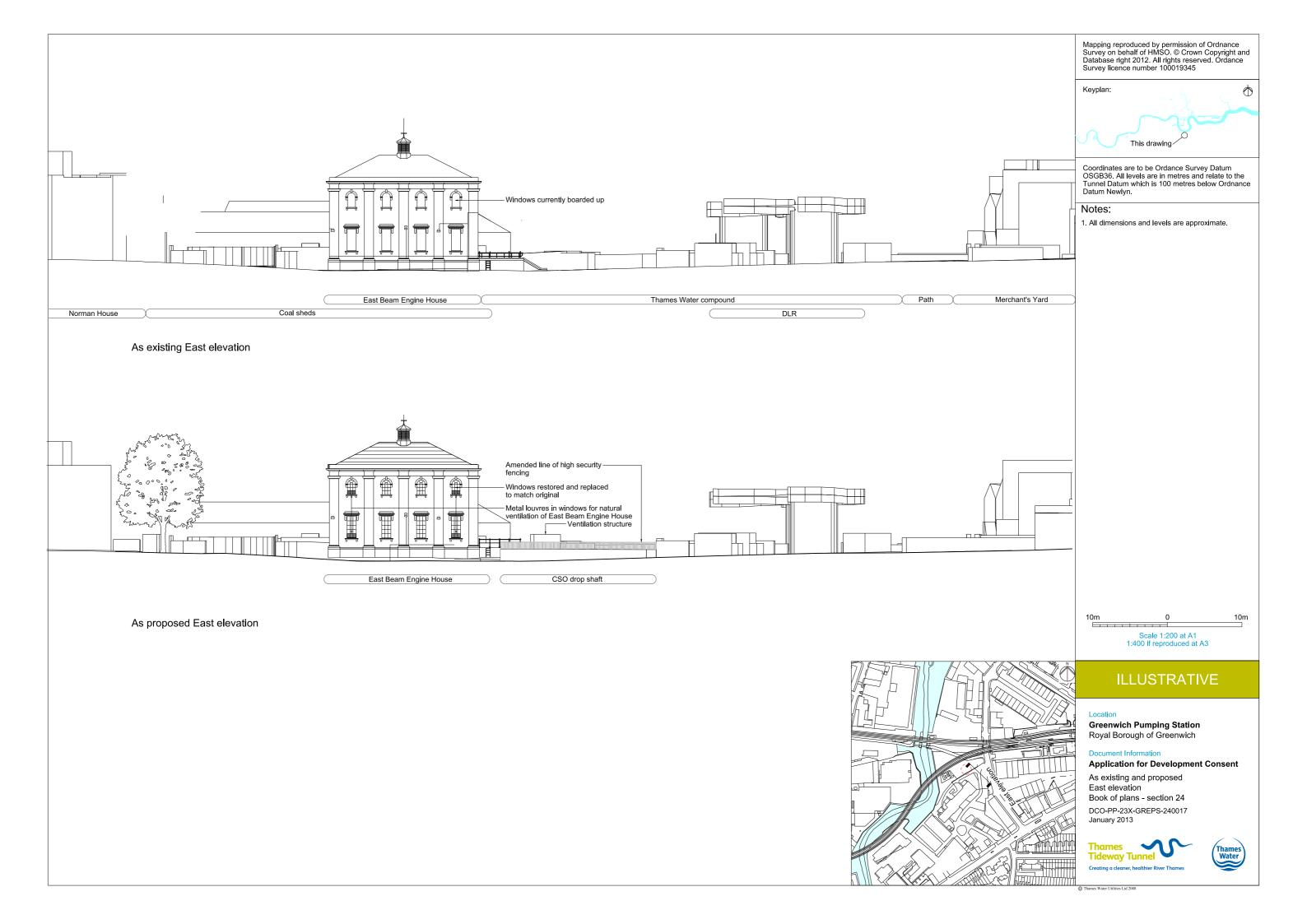


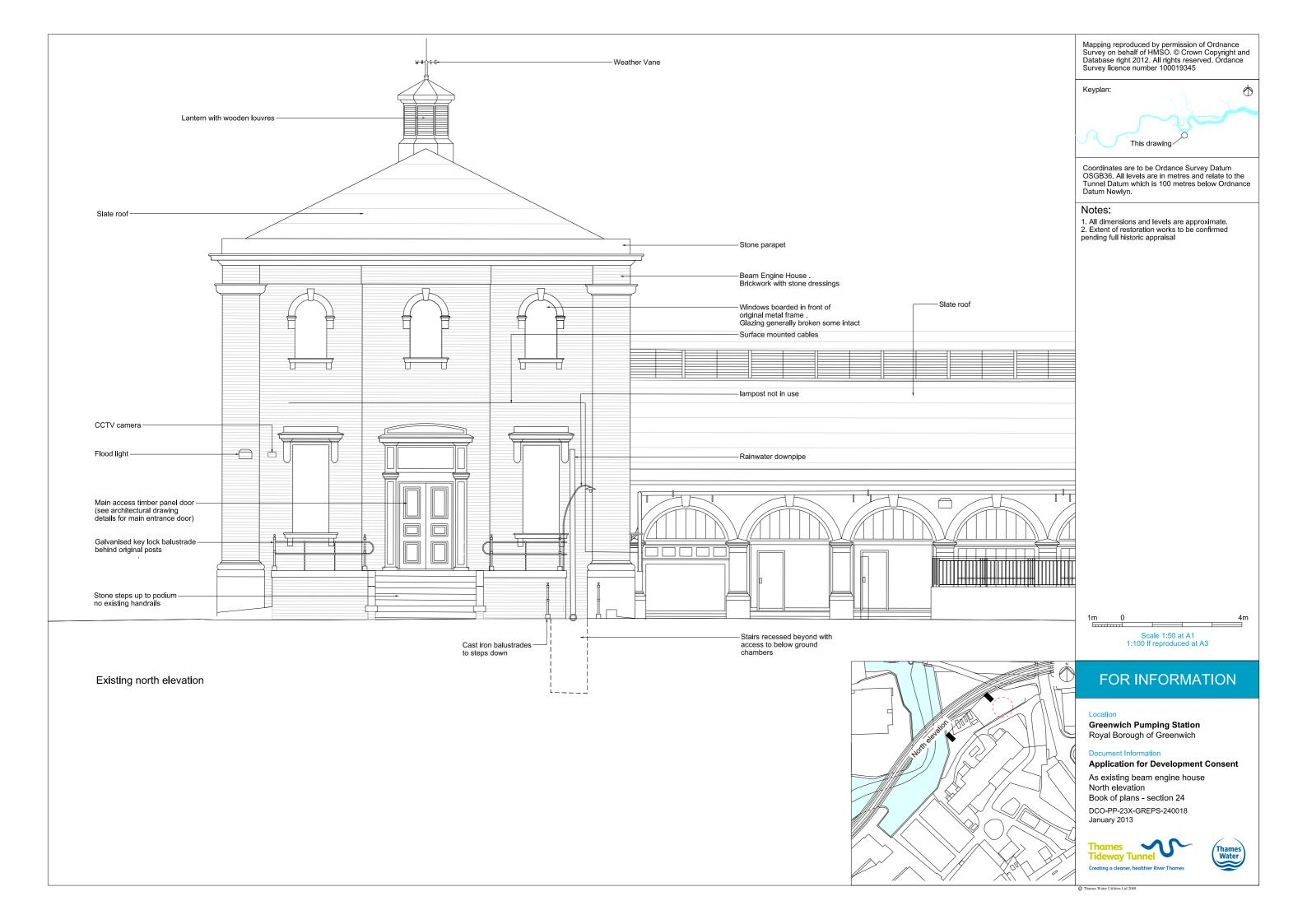


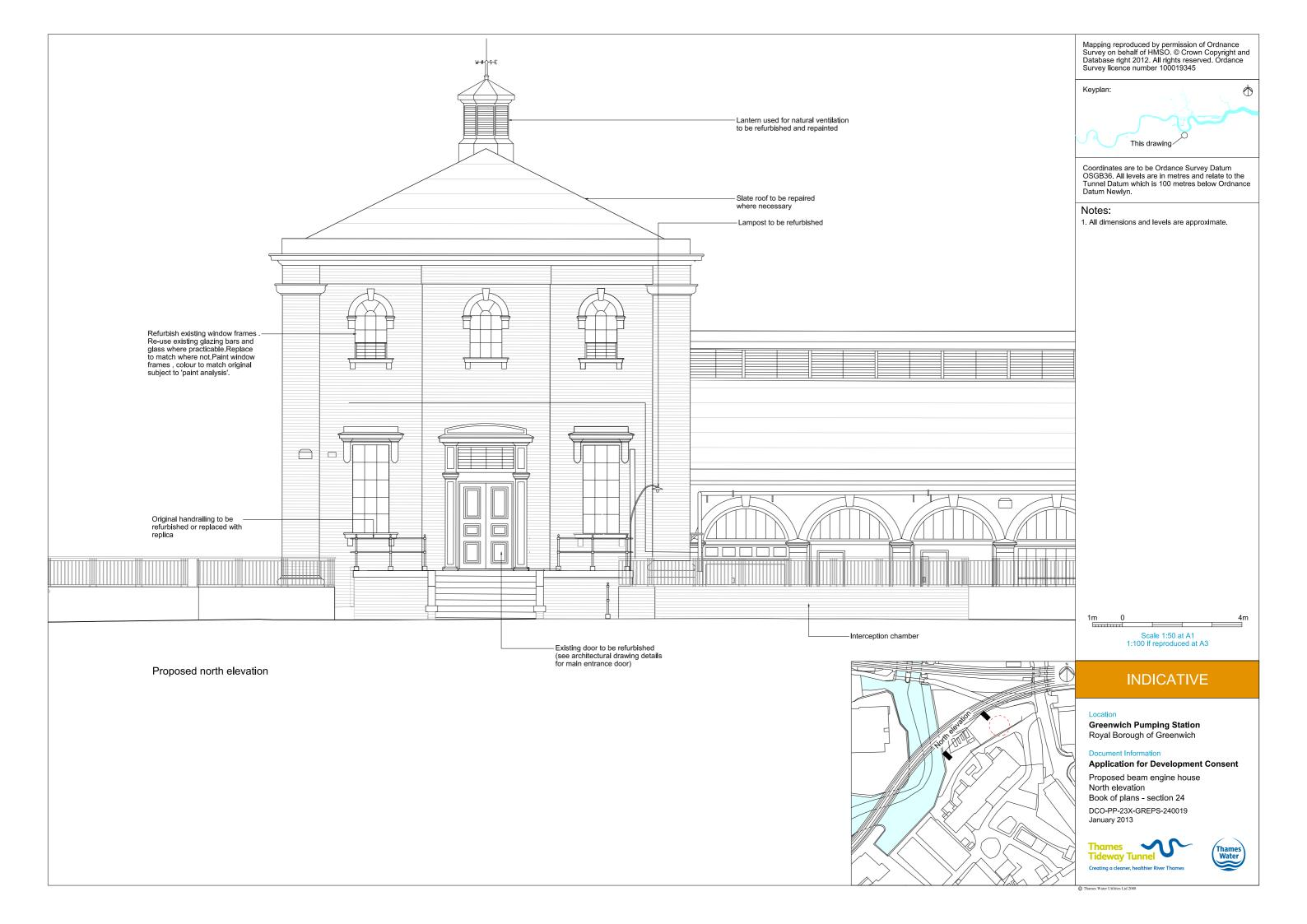
Thames Water Utilities Ltd 2008

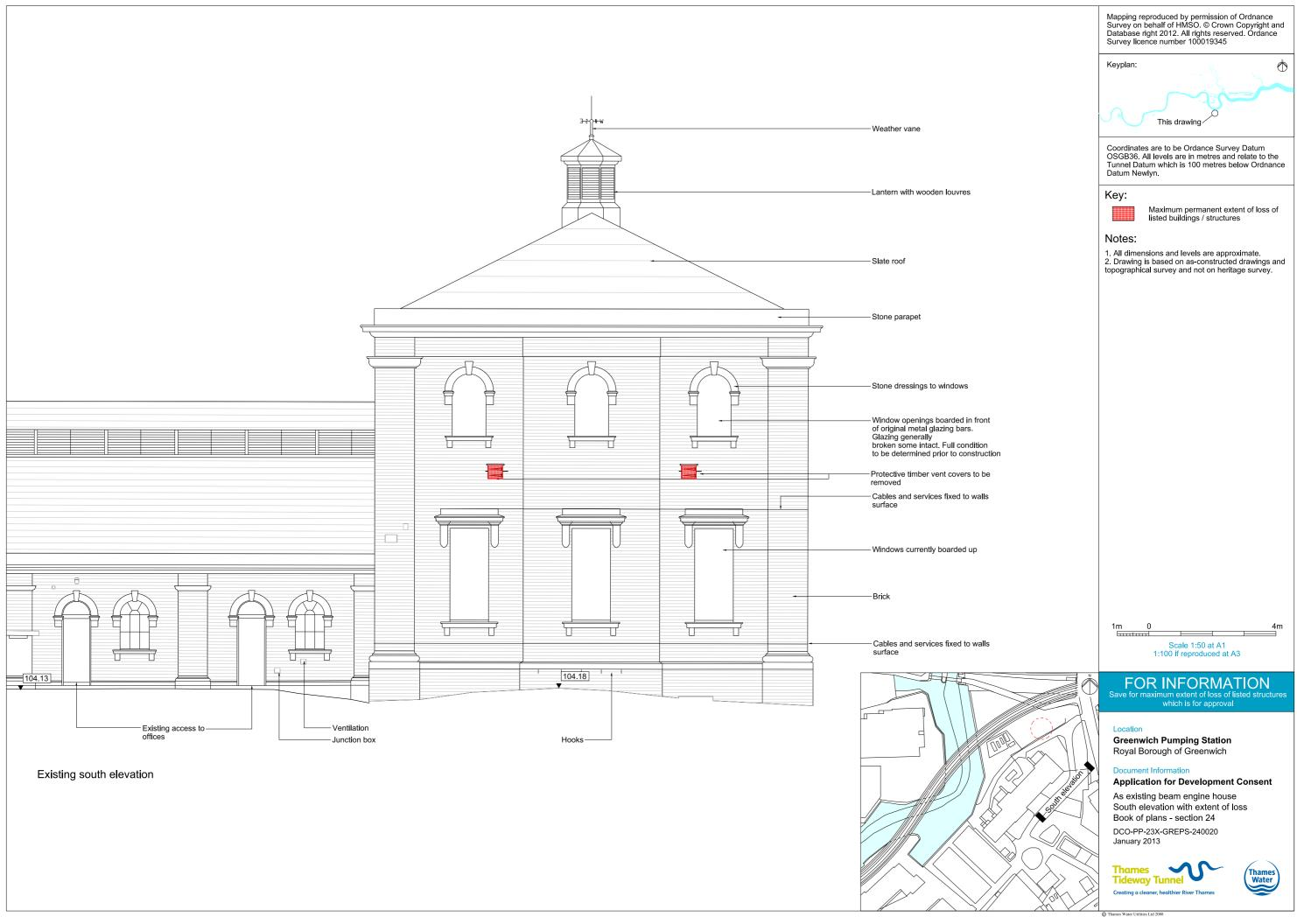




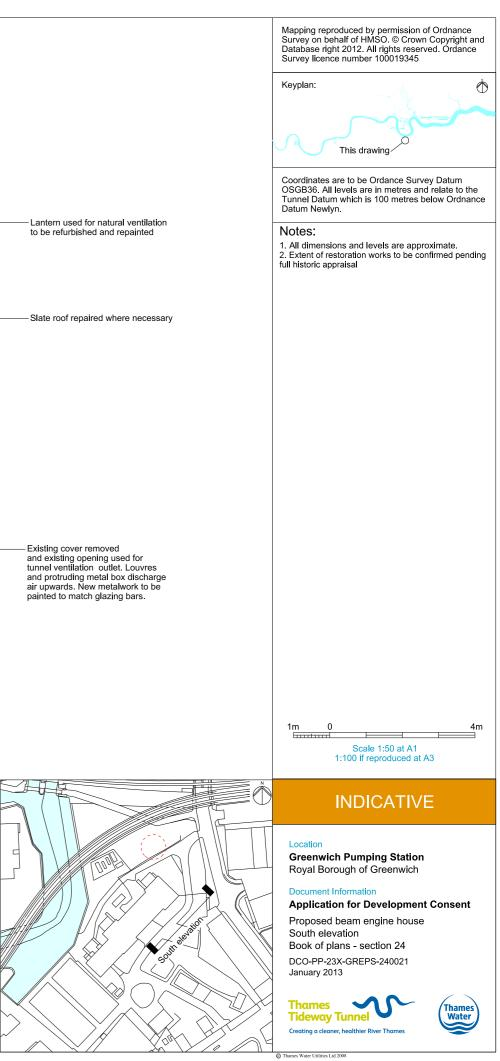


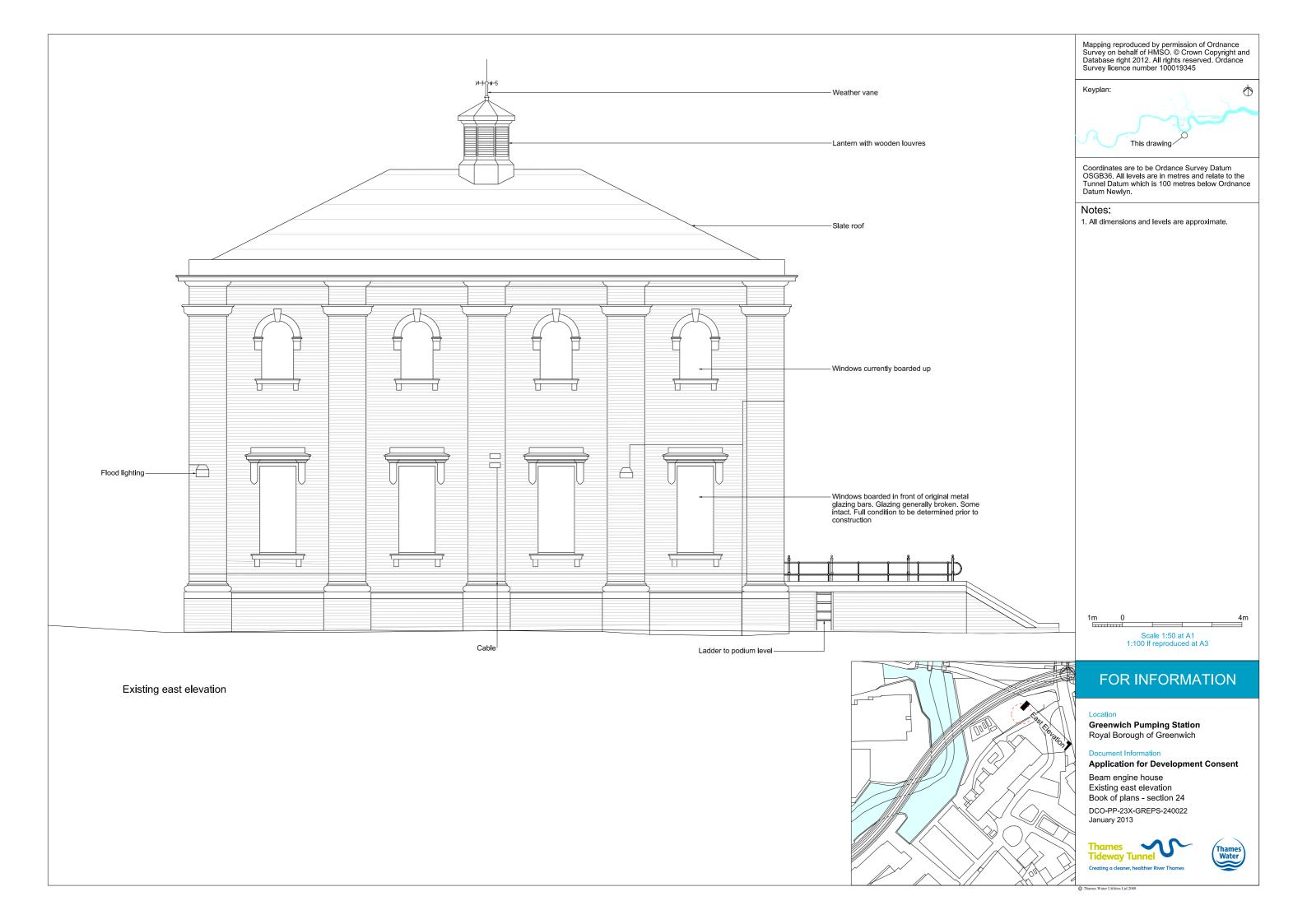


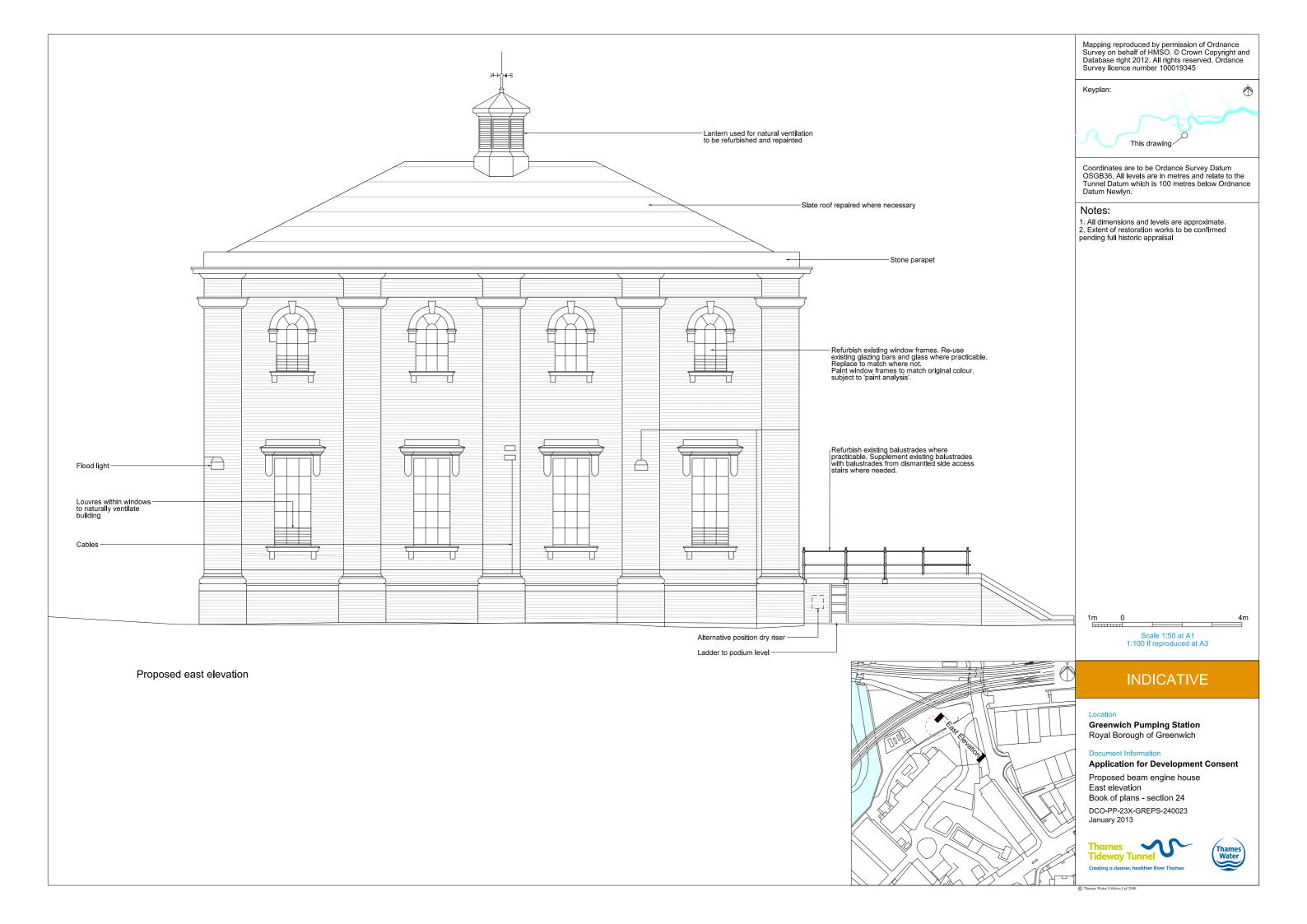


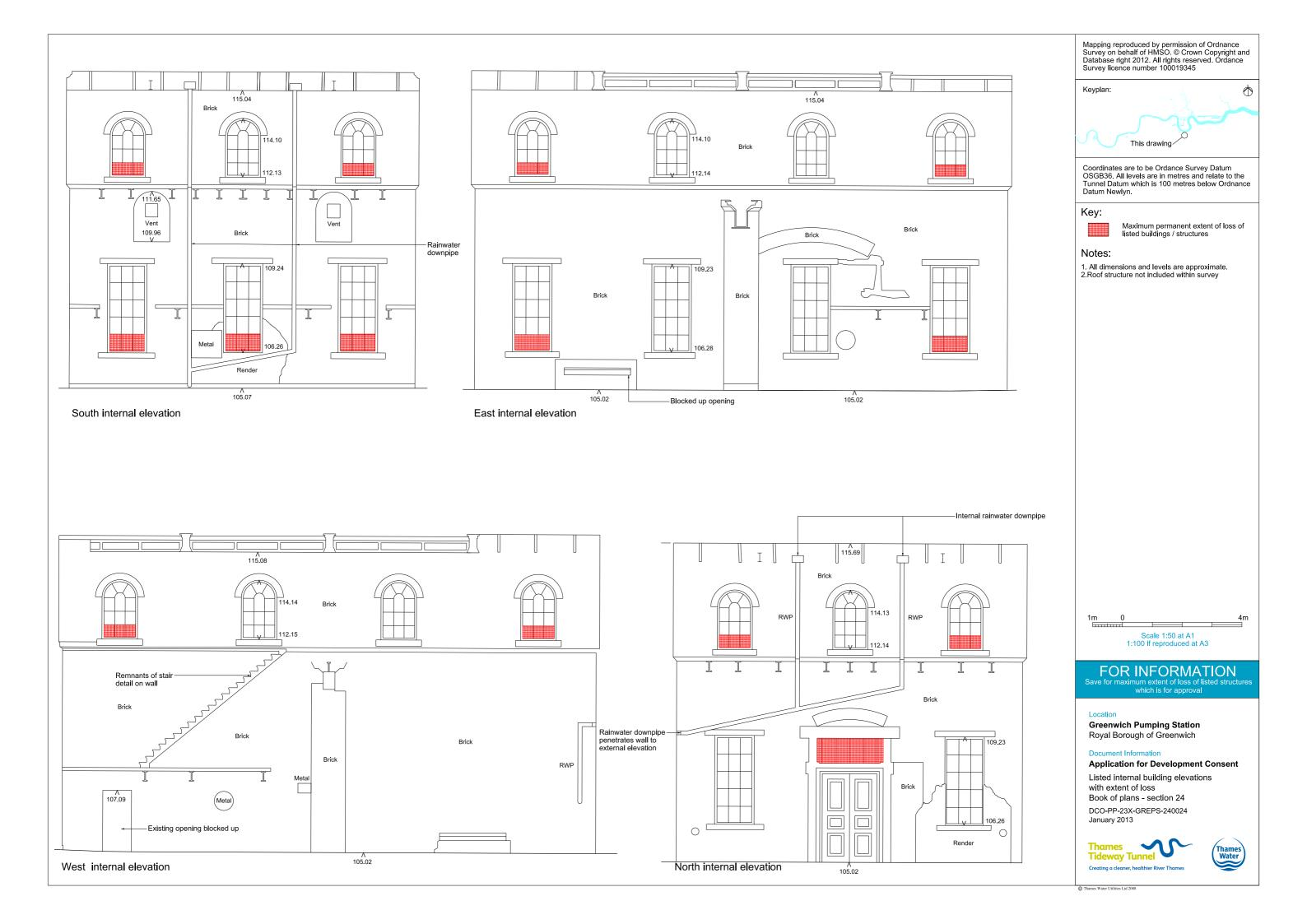


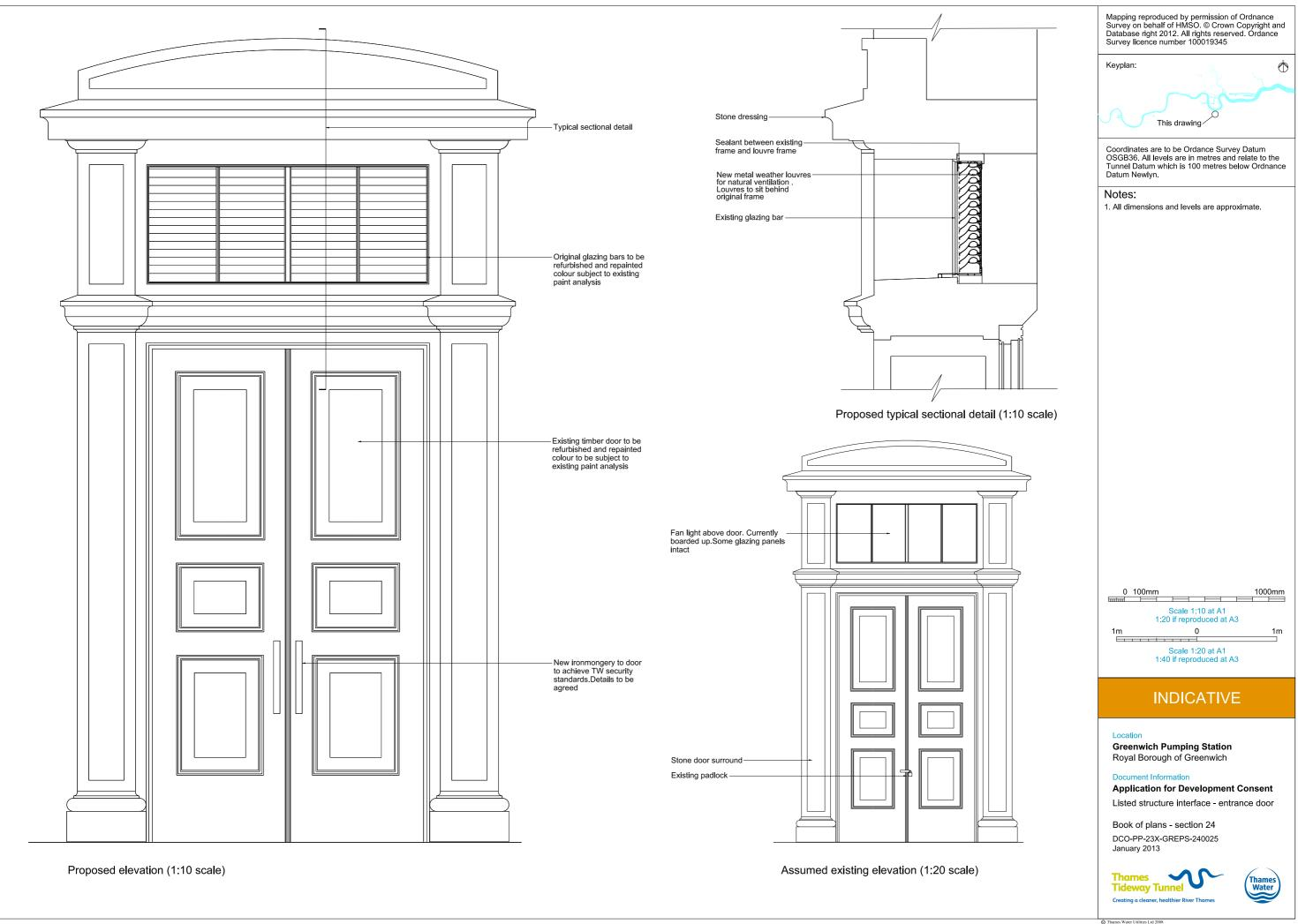


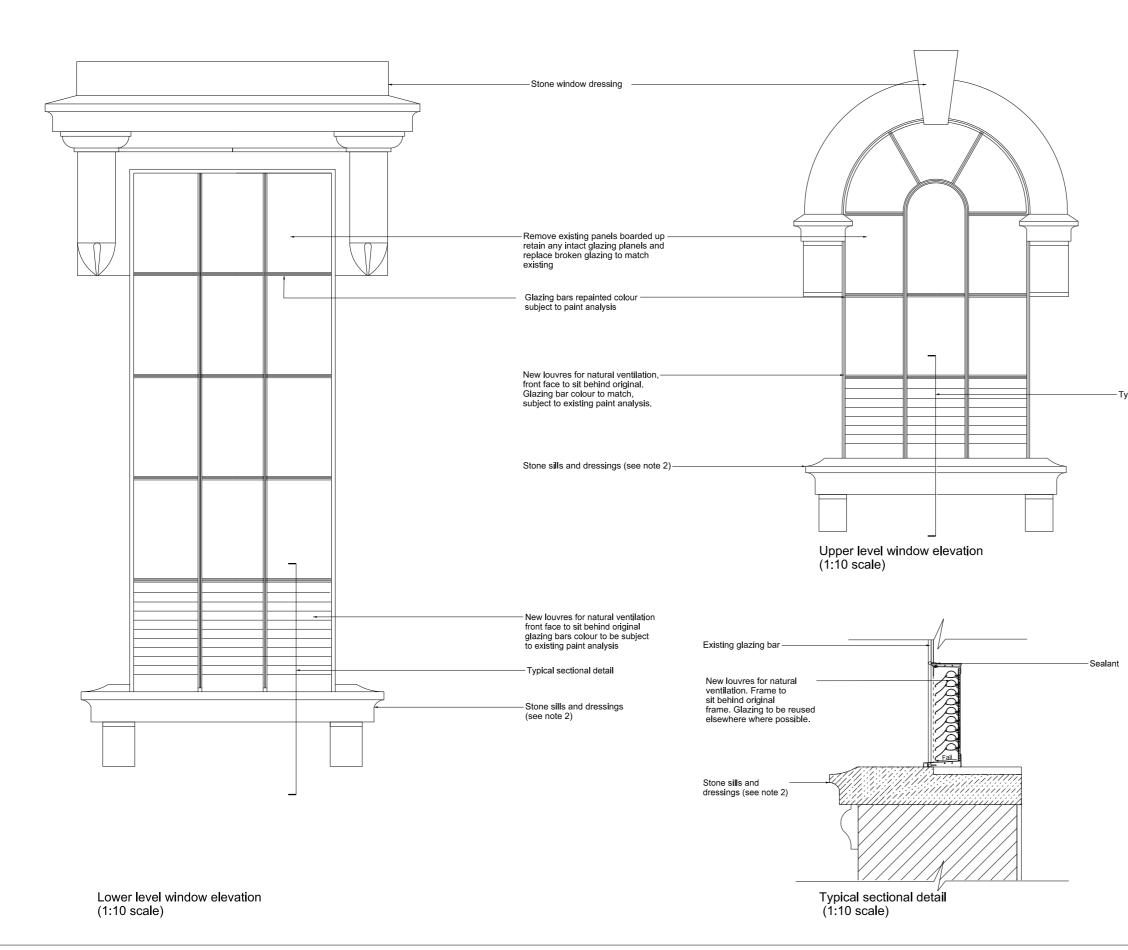





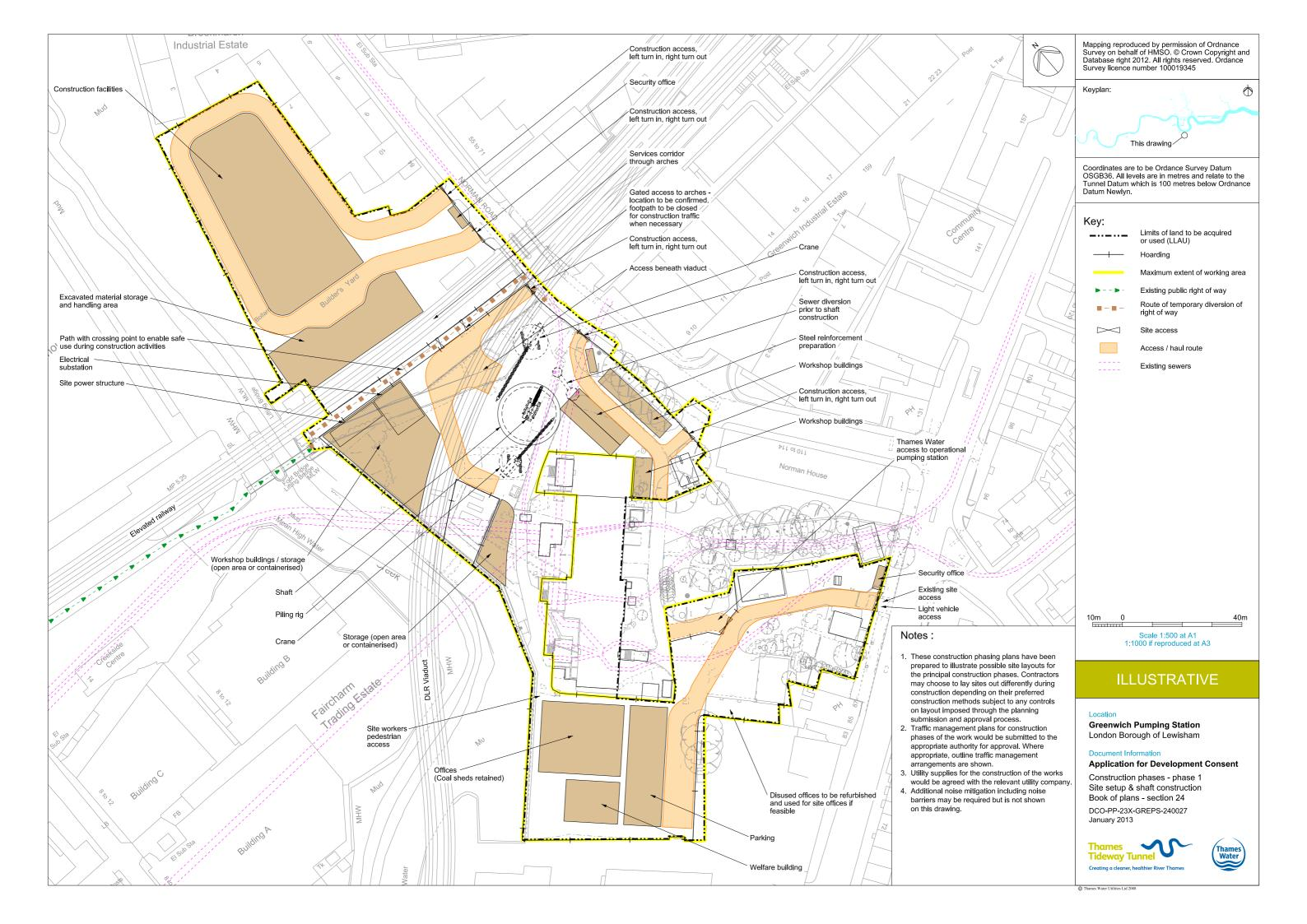


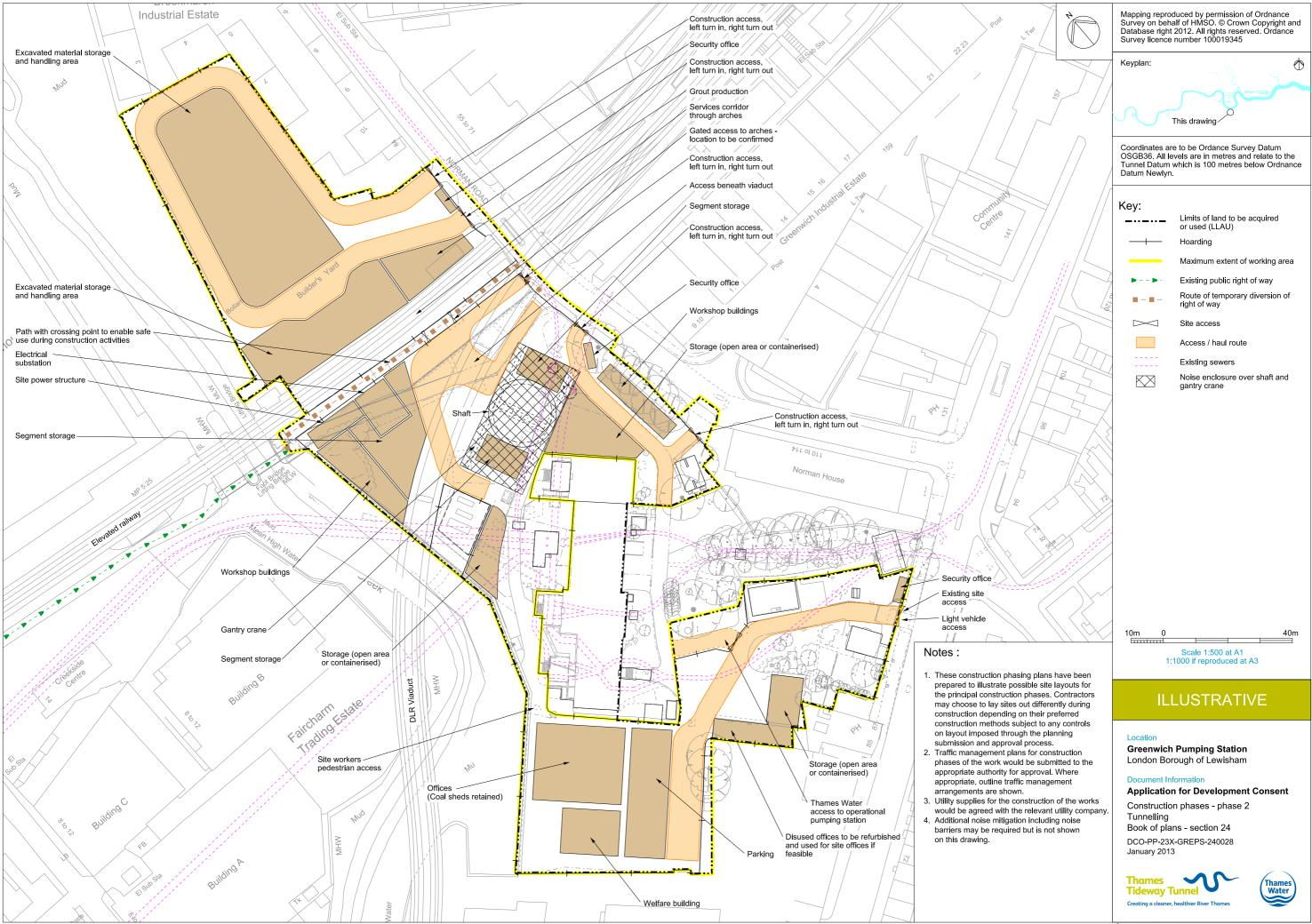


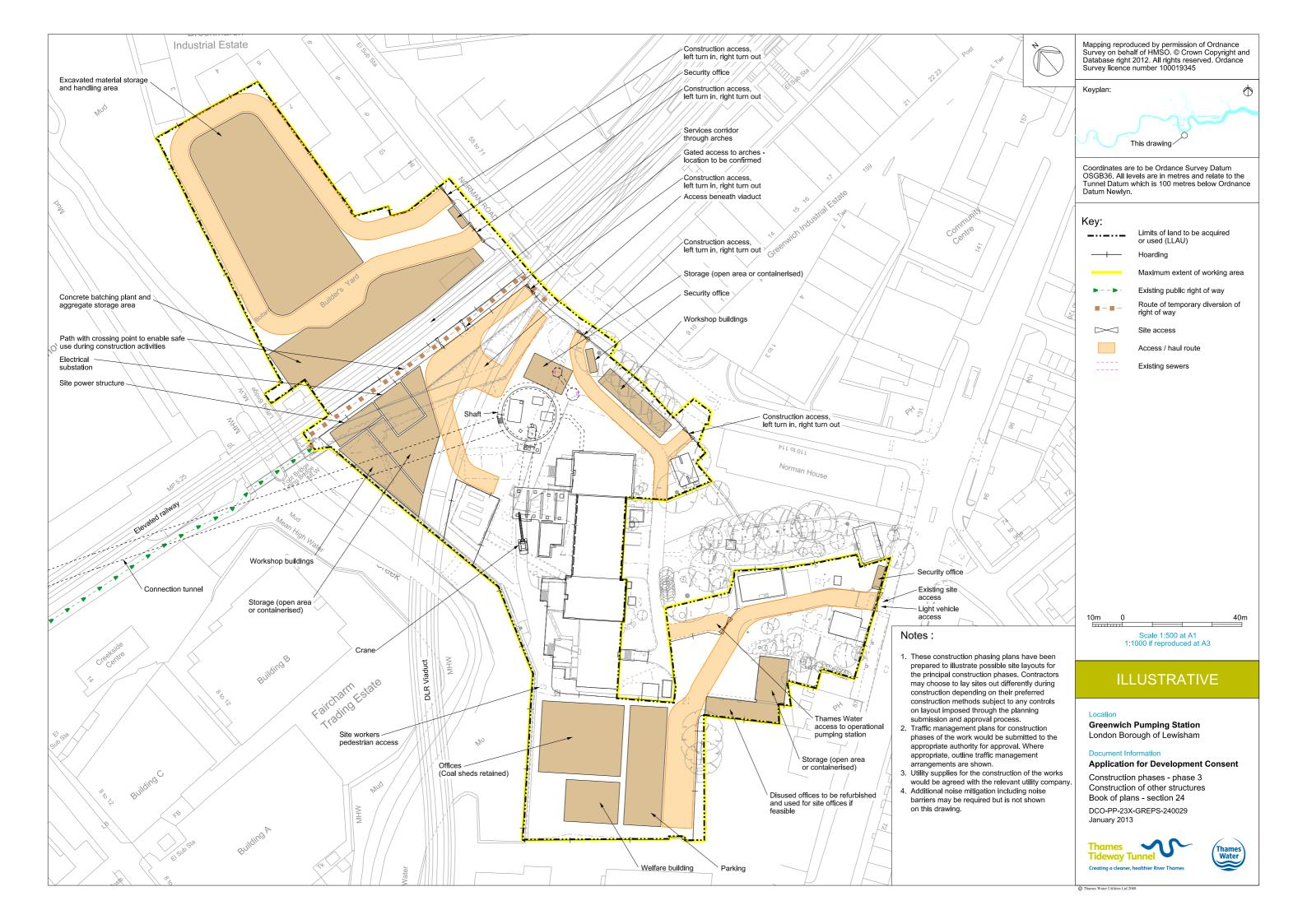


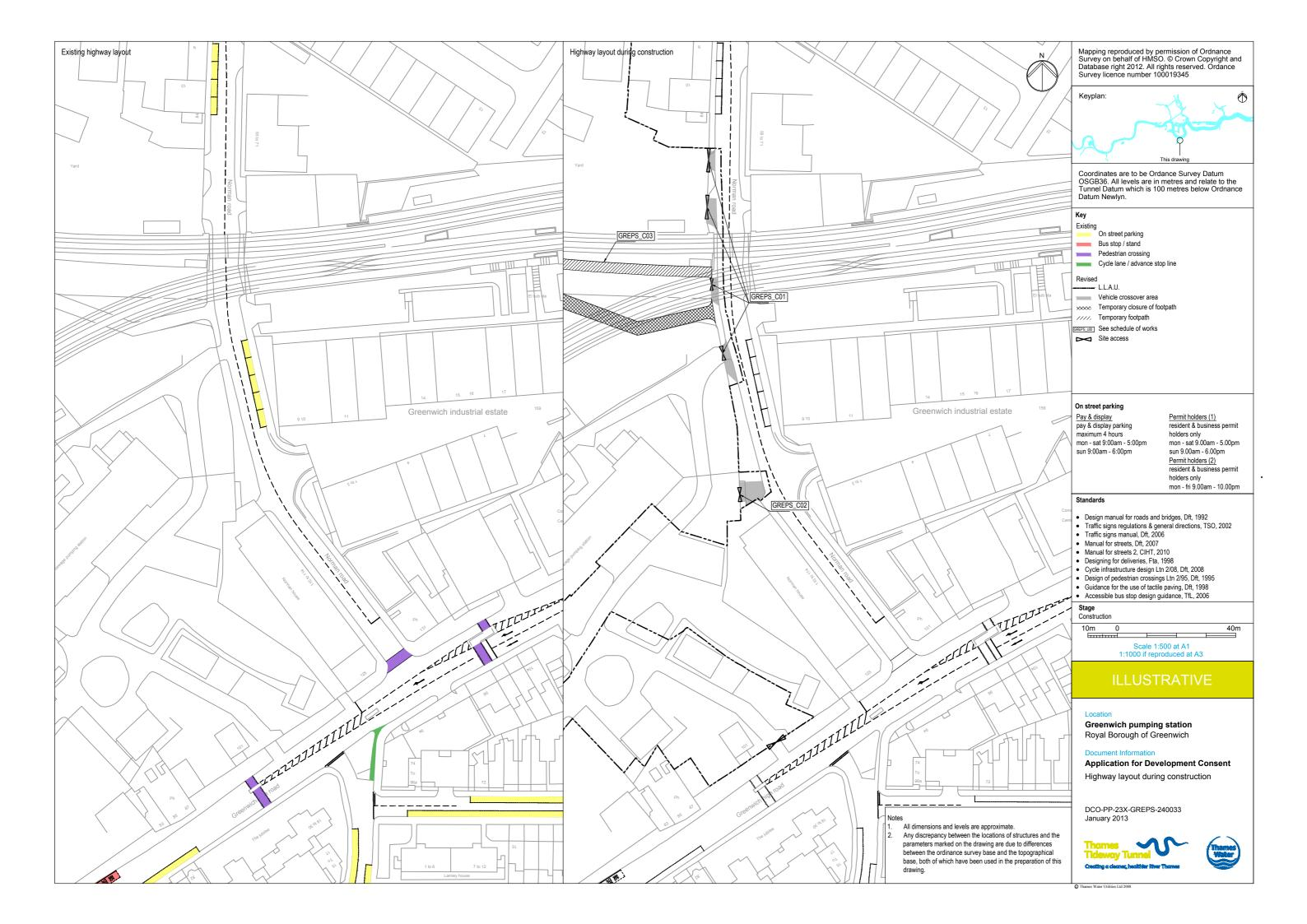


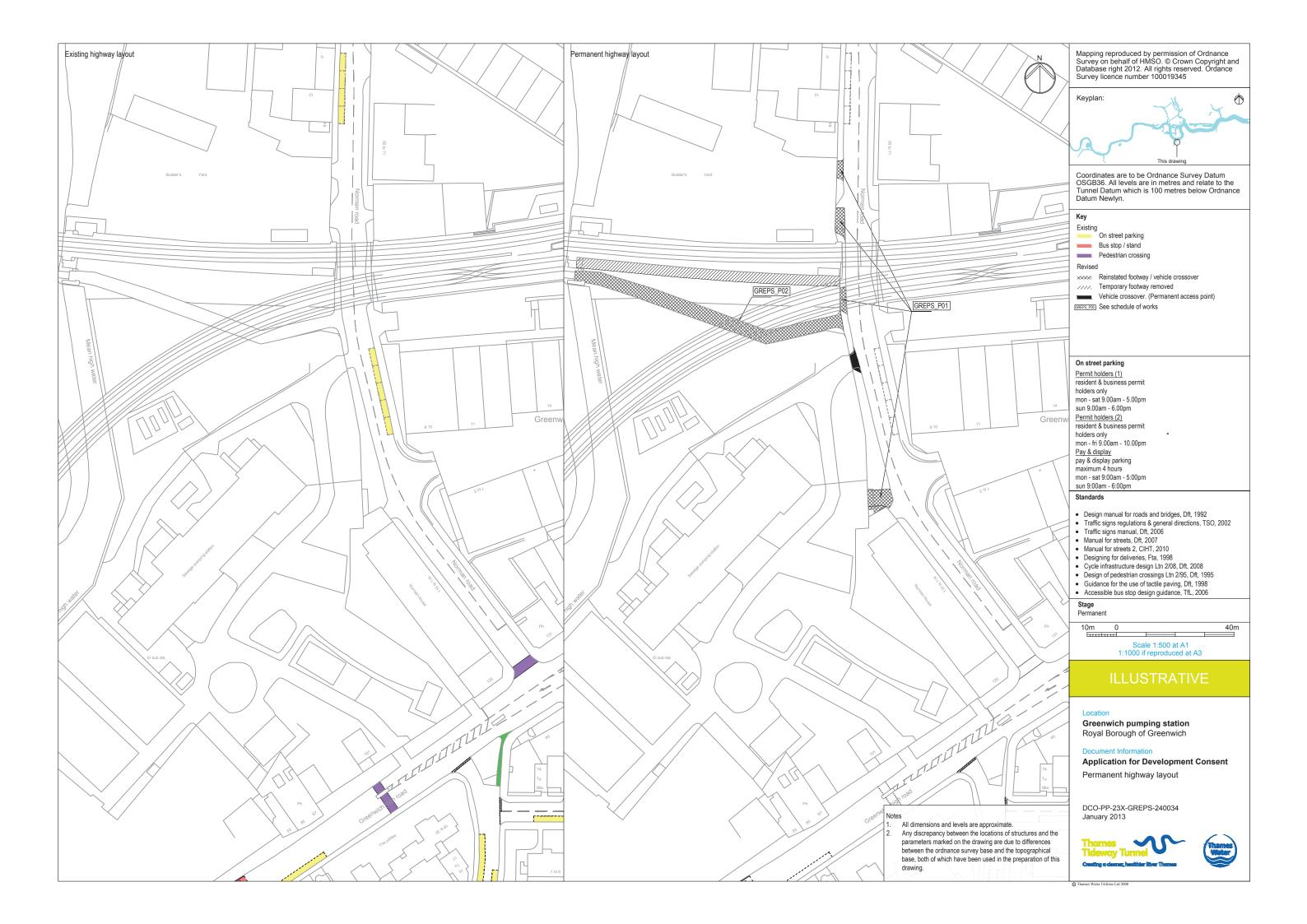












#### Copyright notice

Copyright © Thames Water Utilities Limited January 2013. All rights reserved.

Any plans, drawings, designs and materials (materials) submitted by Thames Water Utilities Limited (Thames Water) as part of this application for Development Consent to the Planning Inspectorate are protected by copyright. You may only use this material (including making copies of it) in order to (a) inspect those plans, drawings, designs and materials at a more convenient time or place; or (b) to facilitate the exercise of a right to participate in the pre-examination or examination stages of the application which is available under the Planning Act 2008 and related regulations. Use for any other purpose is prohibited and further copies must not be made without the prior written consent of Thames Water.

#### Thames Water Utilities Limited

Clearwater Court, Vastern Road, Reading RG1 8DB

The Thames Water logo and Thames Tideway Tunnel logo are © Thames Water Utilities Limited. All rights reserved.

DCO-DT-000-ZZZZZ-022400

