**Thames Tideway Tunnel** Thames Water Utilities Limited

# **Application for Development Consent**

Application Reference Number: WWO10001

# Book of Plans

Doc Ref: 2.11 King George's Park

APFP Regulations 2009: Regulation **5(2)(k), (o)** 

Hard copy available in

Box **61** Folder **C** January 2013





This page is intentionally left blank

## **Application for Development Consent: Book of Plans**

Box	Volume	Section	Location	Drawing type or site location
		1	Project-wide drawings	Works plan and sections
	1	2	Project-wide drawings	Land acquisition plans
		3	Project-wide drawings	Land plans
		4	Project-wide drawings	Crown and special category land plans
		5	Site drawings   Acton Storm Tanks	
		6	Site drawings	Hammersmith Pumping Station
	2	7	Site drawings	Barn Elms
61		8	Site drawings	Putney Embankment Foreshore
		9	Site drawings	Carnwath Road Riverside
		10	Site drawings	Dormay Street
		11	Site drawings	King George's Park
	3	12	Site drawings	Falconbrook Pumping Station
		13	Site drawings	Cremorne Wharf Depot
		14	Site drawings	Chelsea Embankment Foreshore
		15	Site drawings	Kirtling Street
		16	Site drawings	Heathwall Pumping Station
	4	17	Site drawings	Albert Embankment Foreshore
		18	Site drawings	Victoria Embankment Foreshore
		19	Site drawings	Blackfriars Bridge Foreshore
		20	Site drawings	Shad Thames Pumping Station
	5	21	Site drawings	Chambers Wharf
62		22	Site drawings	Earl Pumping Station
		23	Site drawings	Deptford Church Street
	6	24	Site drawings	Greenwich Pumping Station
		25	Site drawings	King Edward Memorial Park Foreshore
		26	Site drawings	Bekesbourne Street
		27	Site drawings	Abbey Mils Pumping Station
		28	Site drawings	Beckton Sewage Treatment Works.
		29	Project-wide drawings	Ventilation columns
	1			

## List of Volumes

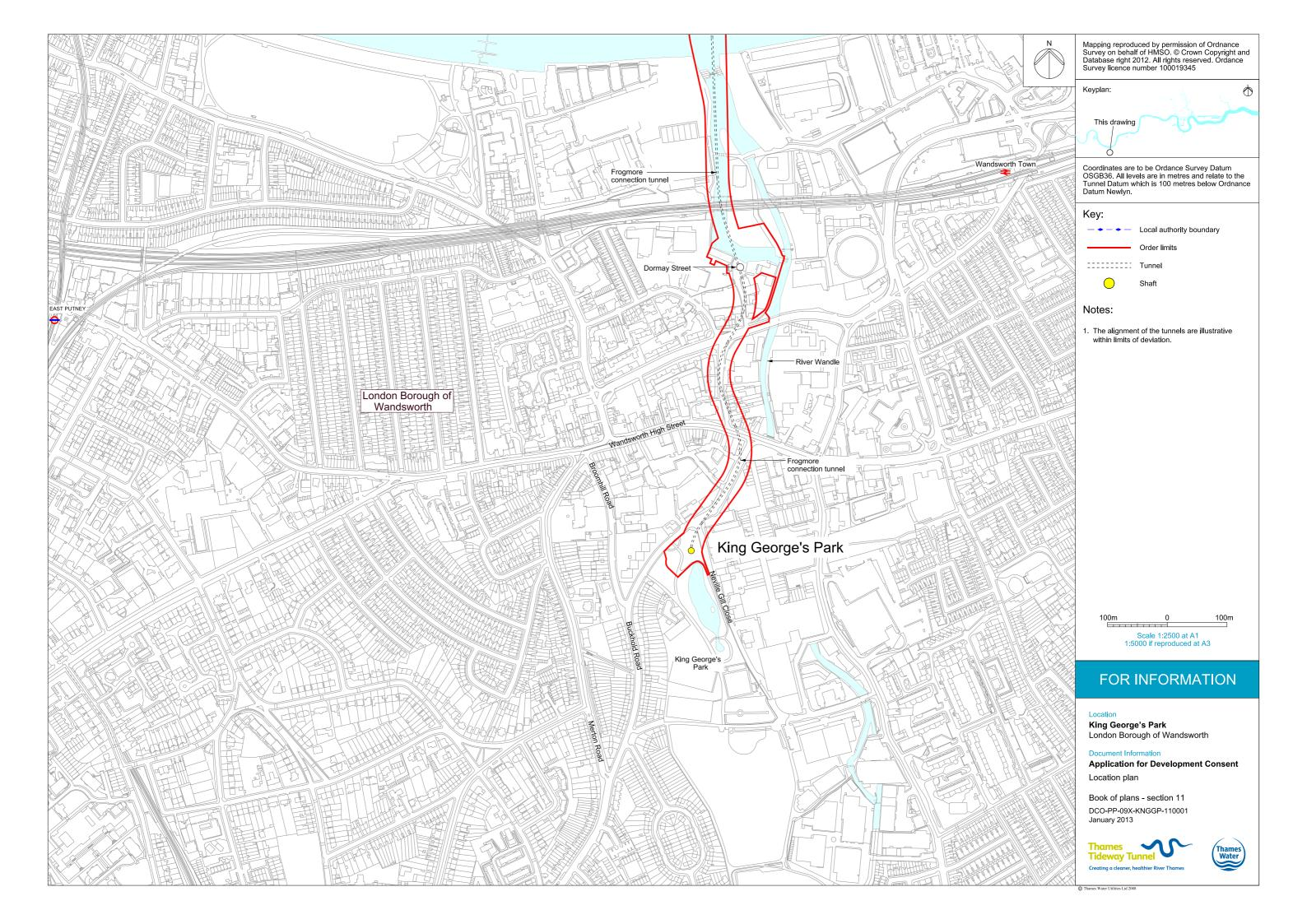
This volume is Volume 3

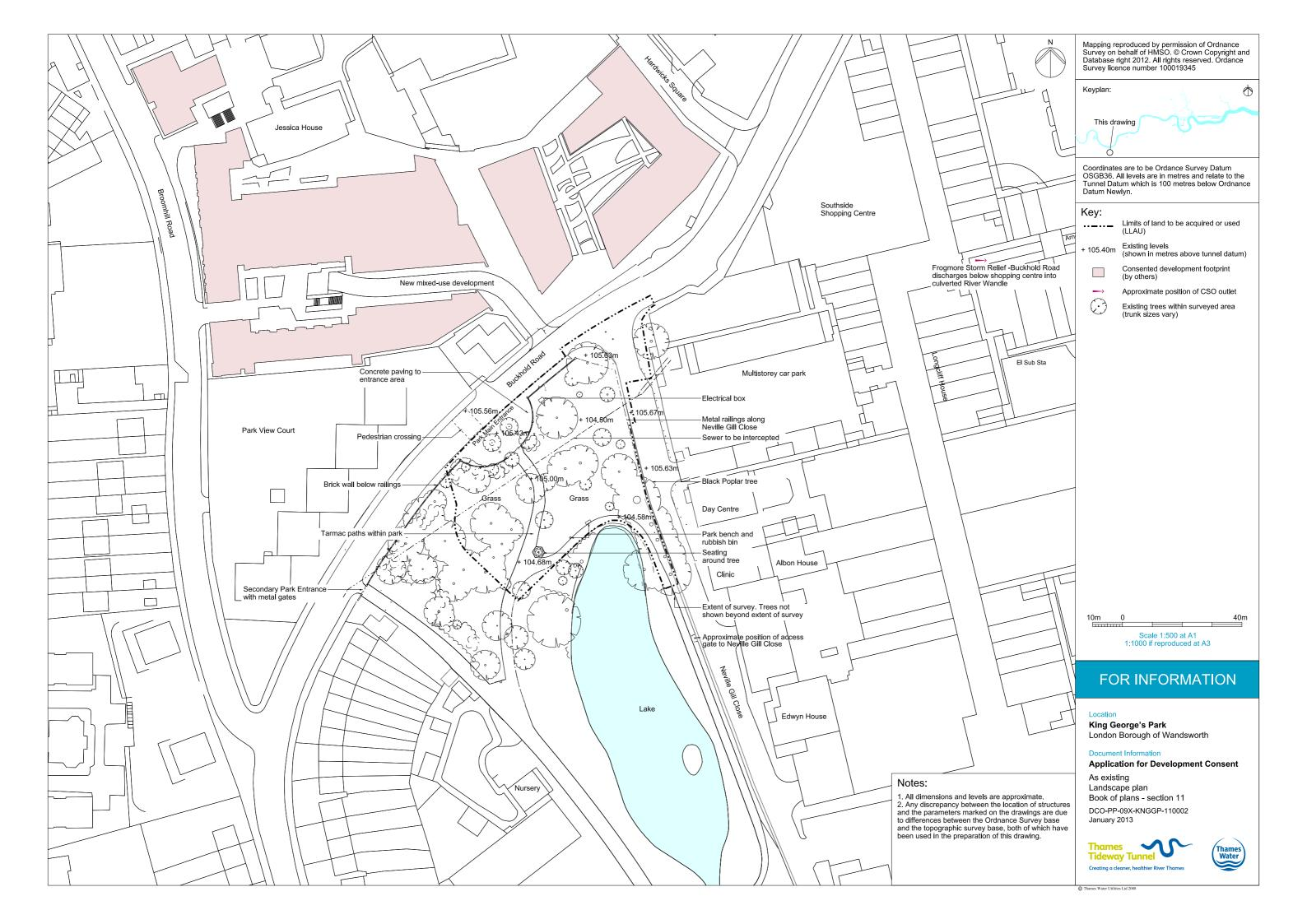


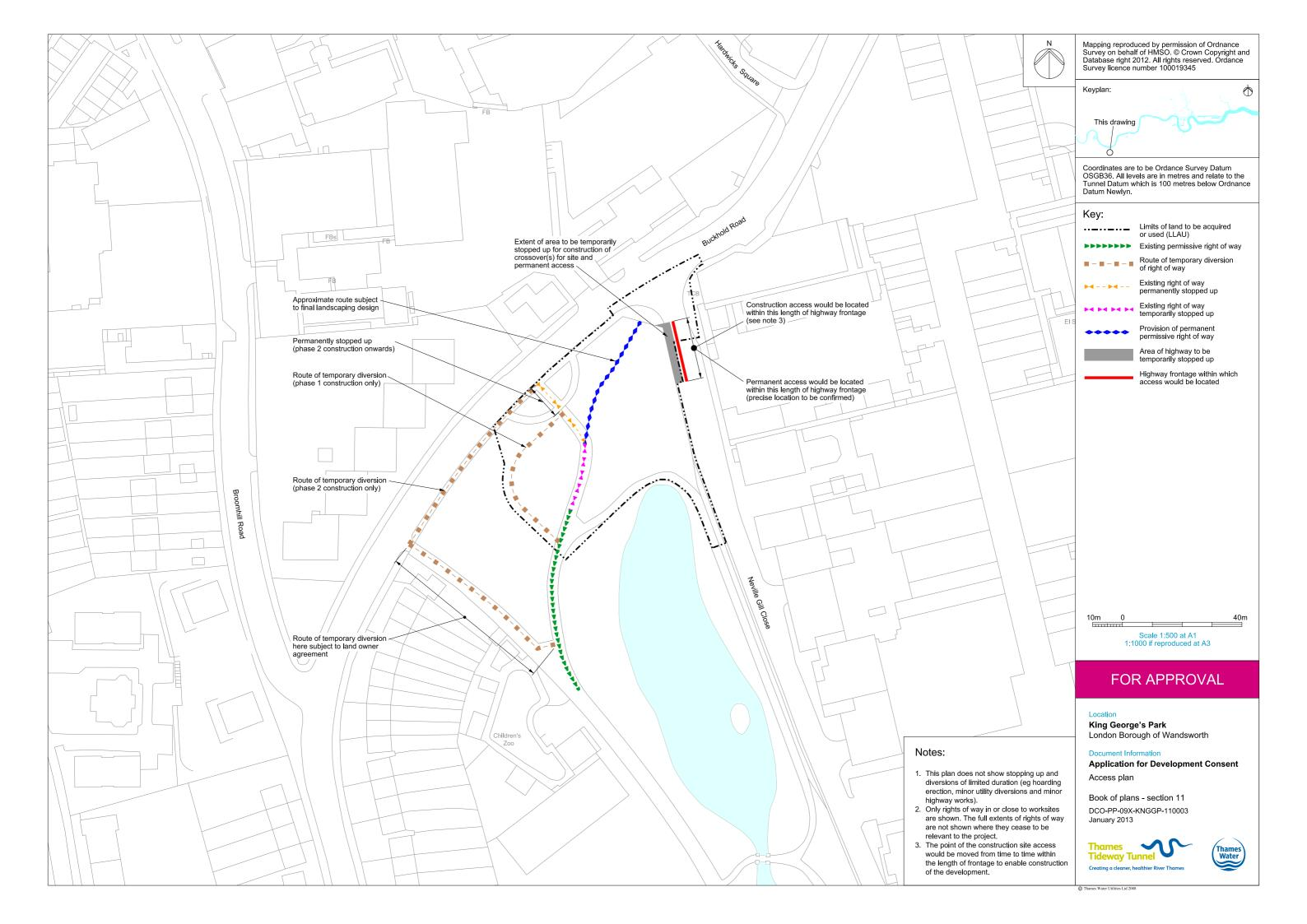
List	of	contents
LISt		oomento

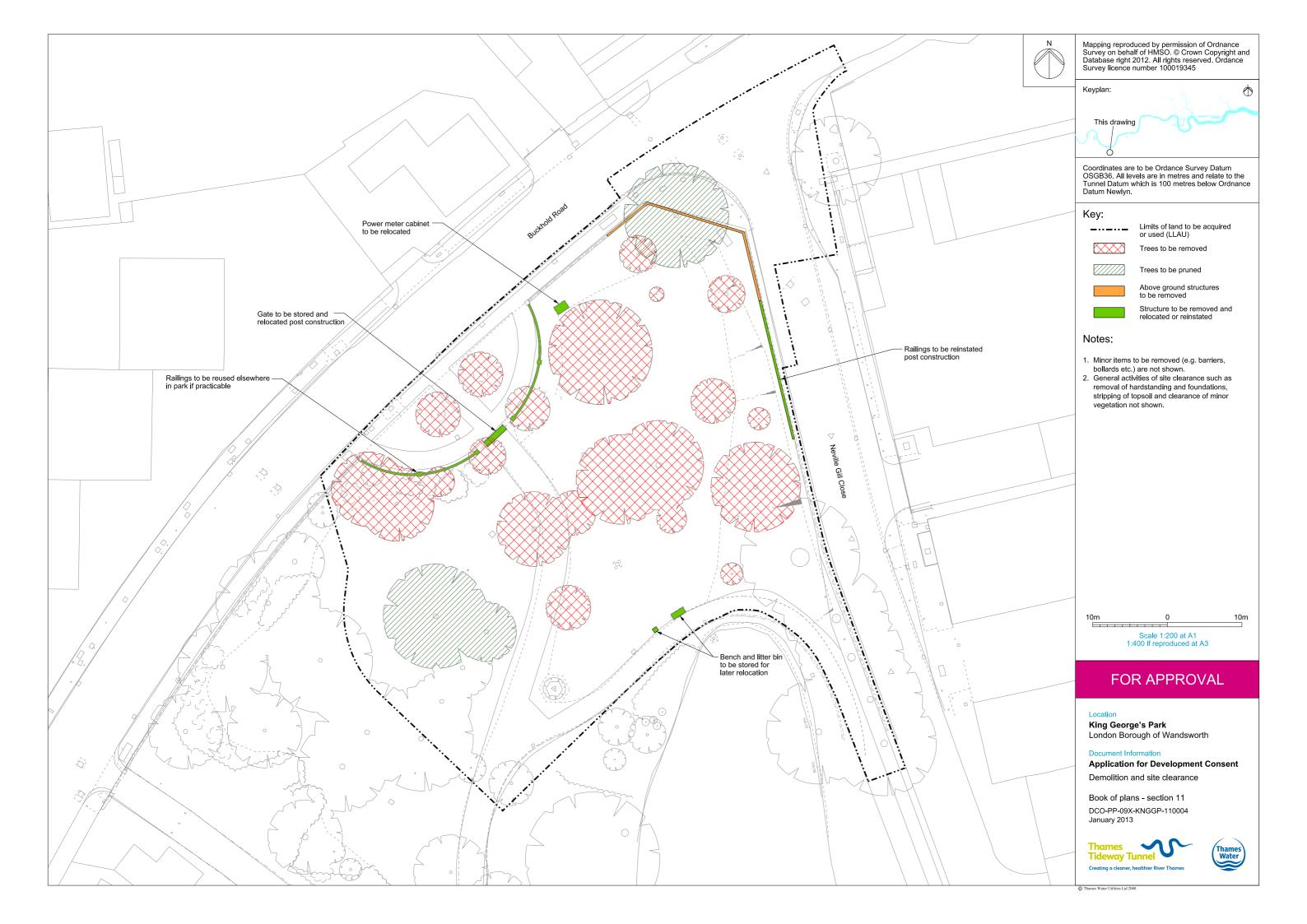
Drawing Title	Sheet No.	Drawing number
Section 11: King George's Park		
Location plan		DCO-PP-09X-KNGGP-110001
As existing landscape plan		DCO-PP-09X-KNGGP-110002
Access plan		DCO-PP-09X-KNGGP-110003
Demolition and site clearance		DCO-PP-09X-KNGGP-110004
Site works parameter plan		DCO-PP-09X-KNGGP-110005
Site works parameter key plan		DCO-PP-09X-KNGGP-110006
Permanent works layout		DCO-PP-09X-KNGGP-110007
Proposed site features plan		DCO-PP-09X-KNGGP-110008
Proposed landscape plan		DCO-PP-09X-KNGGP-110009
Section AA		DCO-PP-09X-KNGGP-110010
As existing and proposed west elevation		DCO-PP-09X-KNGGP-110011
As existing and proposed south elevation		DCO-PP-09X-KNGGP-110012
Kiosk design intent		DCO-PP-09X-KNGGP-110013
Construction phases - phase 1 Site setup and shaft construction		DCO-PP-09X-KNGGP-110014
Construction phases - phase 2 Construction of other structures		DCO-PP-09X-KNGGP-110015
Highway layout during construction (Area 1 work)*		DCO-PP-09X-KNGGP-110018
Permanent highway layout - Area 1 work*		DCO-PP-09X-KNGGP-110019

\* Schedules of associated highway works are located in the Transport Assessment





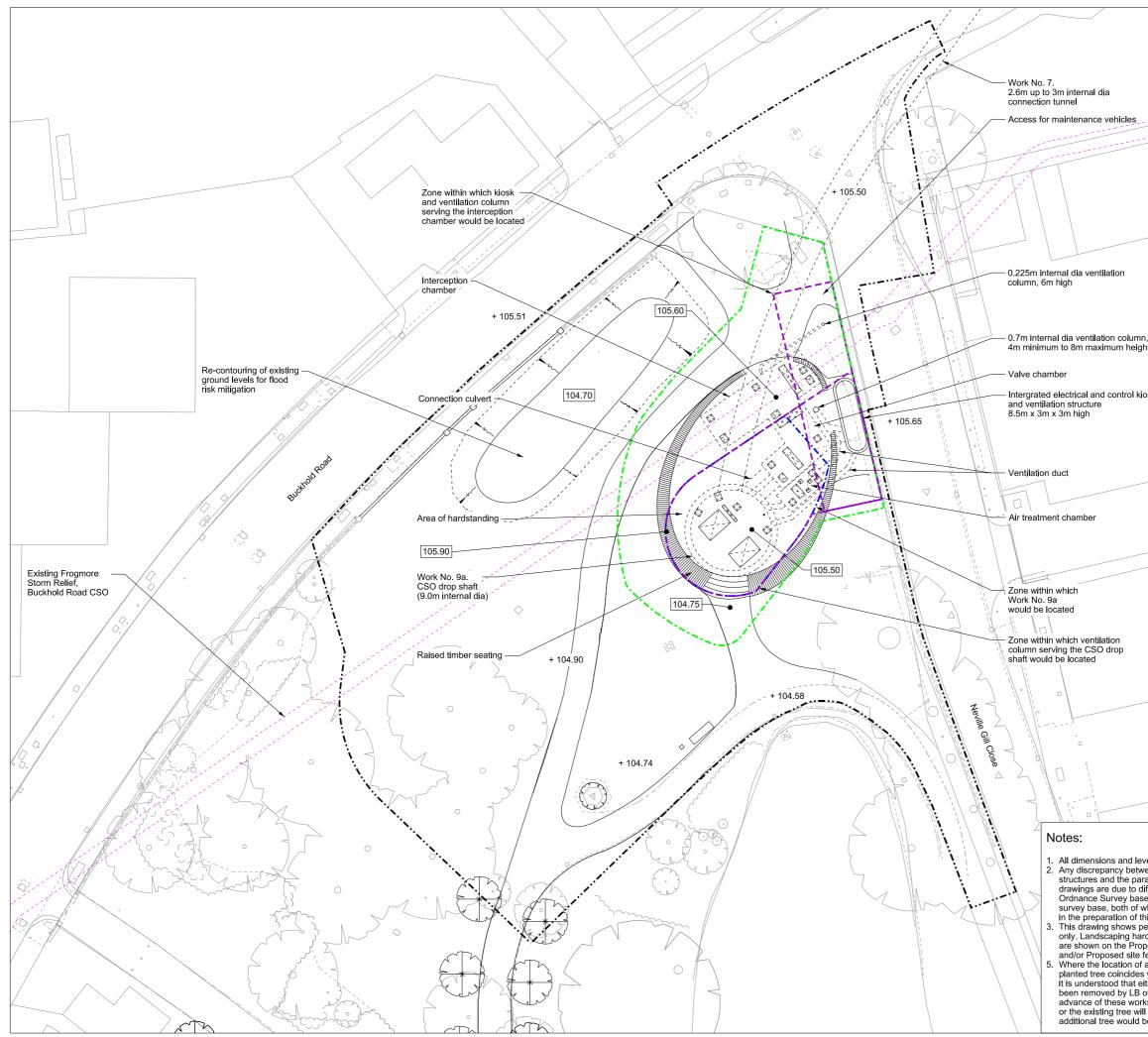






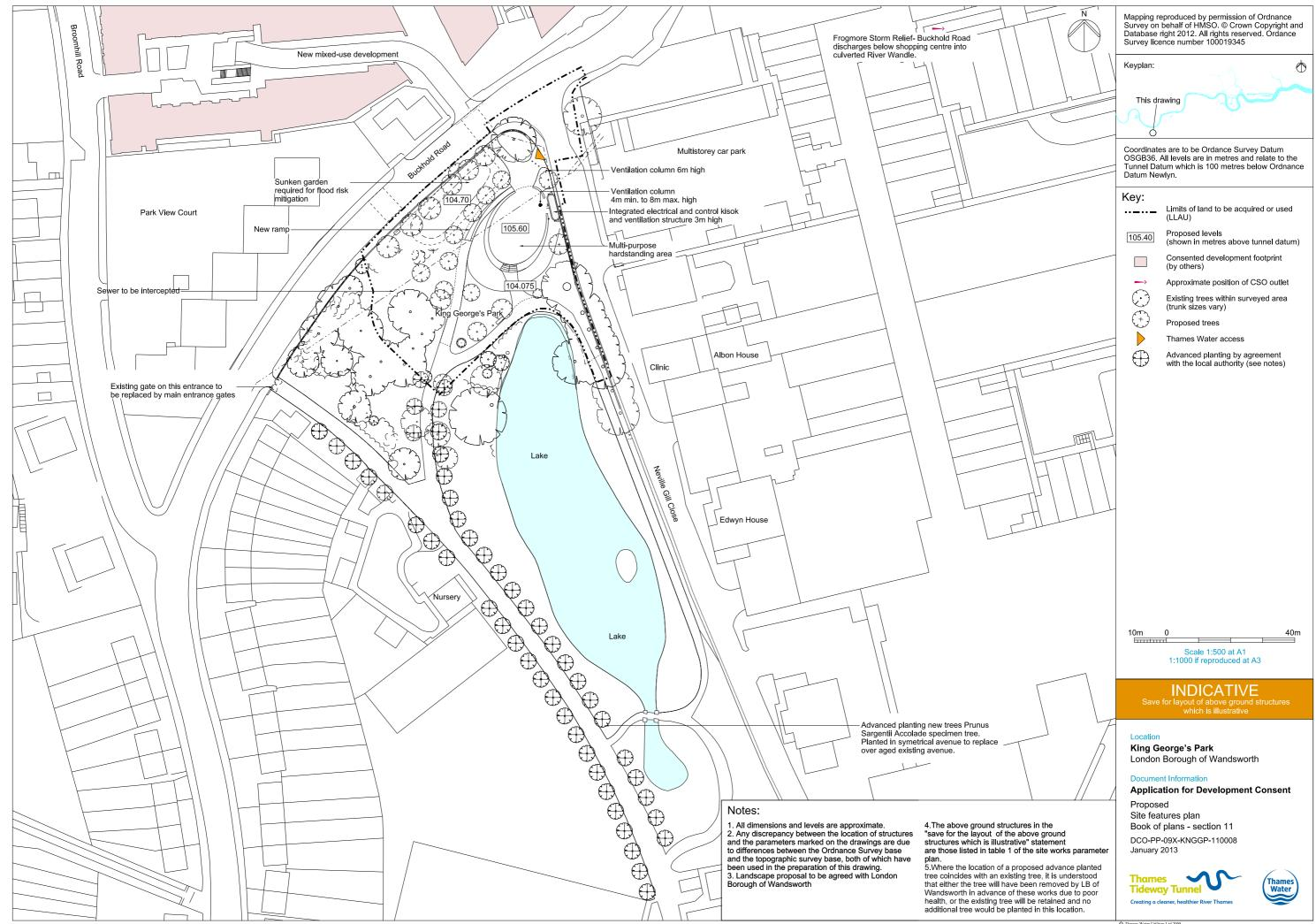
C Thames Water Utilities Ltd 2008



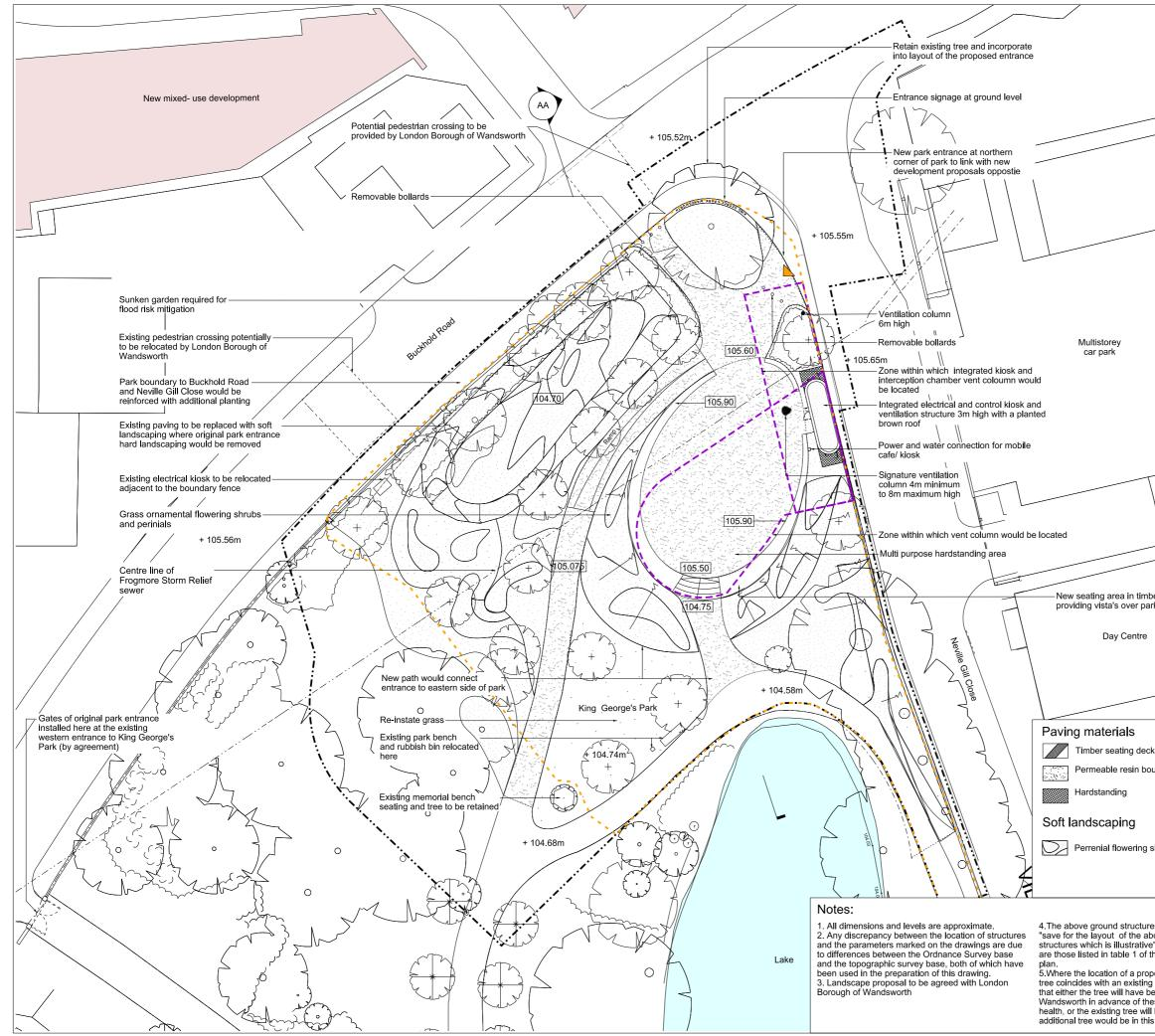


	N	Mapping reproduced by permission of Ordnance Survey on behalf of HMSO. © Crown Copyright and Database right 2012. All rights reserved. Ordance Survey licence number 100019345		
		Keyplan:		
		This drawing		
		Coordinates are to be Ordance Survey Datum OSGB36. All levels are in metres and relate to the Tunnel Datum which is 100 metres below Ordnance Datum Newlyn.		
n, ht		Key: Limits of land to be acquired or used (LLAU)   Existing sewers Existing sewers   Proposed access cover + 104.10   Existing ground level Proposed level (shown in metres above tunnel datum)   I04.50 Proposed level (shown in metres above tunnel datum)   Zone within which all permanent site structures would be located   Zone within which the shaft would be located   Zone within which the shaft would be located   Advanced planting to be agreed with local authority (see note 5)		
		10m 0 10m Scale 1:200 at A1 1:400 if reproduced at A3		
		ILLUSTRATIVE		
vels are approximate. reen the location of rameters marked on the ifferences between the e and topographical which have been used his drawing. ermanent site structures rd works and soft works posed landscape plan features plan. a proposed advance i with an existing tree, ither the tree will have of Wandsworth in ks due to poor health, I be retained and no be planted in this location.		LocationKing George's ParkLondon Borough of WandsworthDocument InformationApplication for Development ConsentPermanent works layoutBook of plans - section 11DCO-PP-09X-KNGGP-110007January 2013Chemes Development ConsentCreating a cleaner, healthier River Thames		

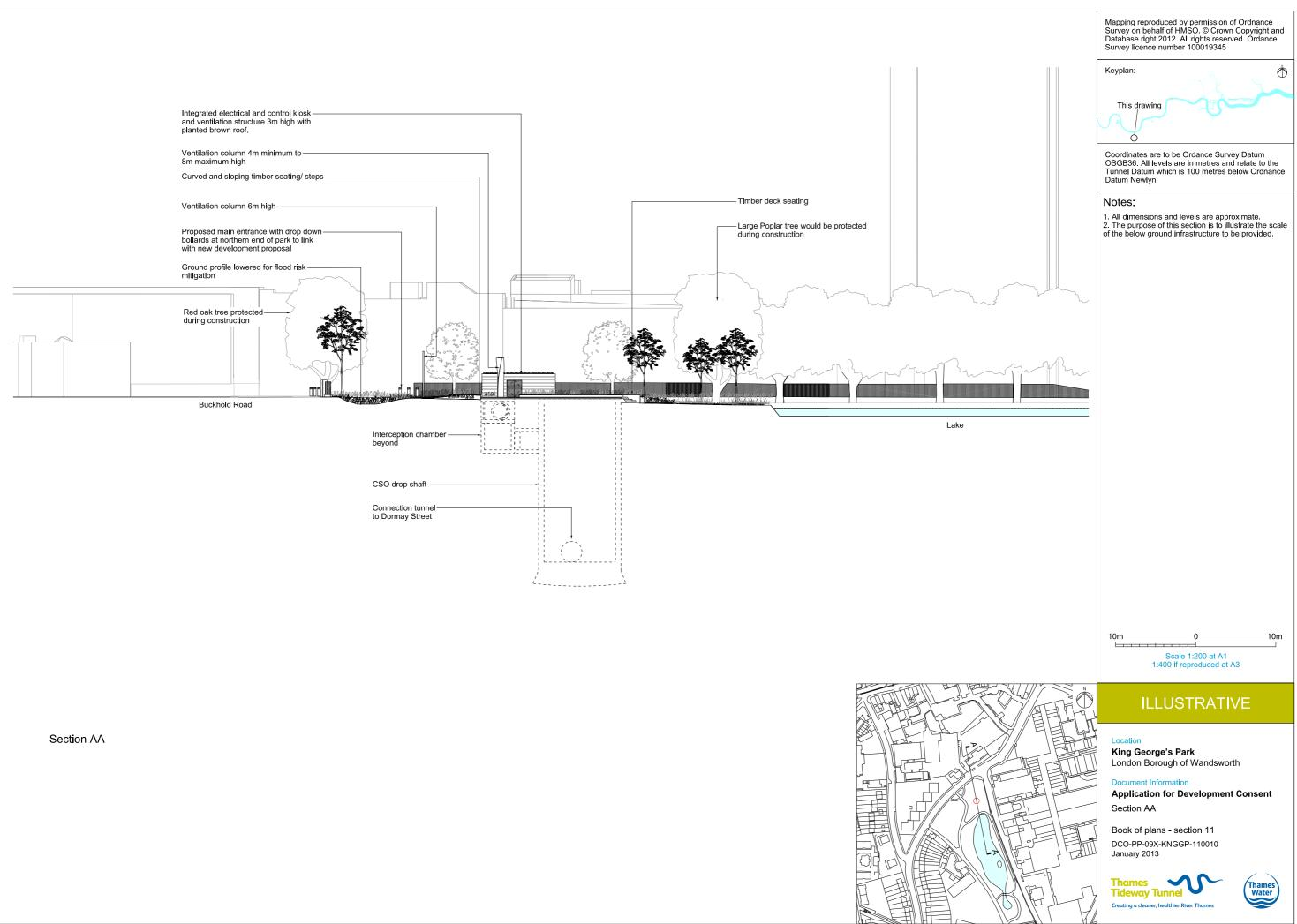
C Thames Water Utilities Ltd 2008




C Thames Water Utilities Ltd 2008

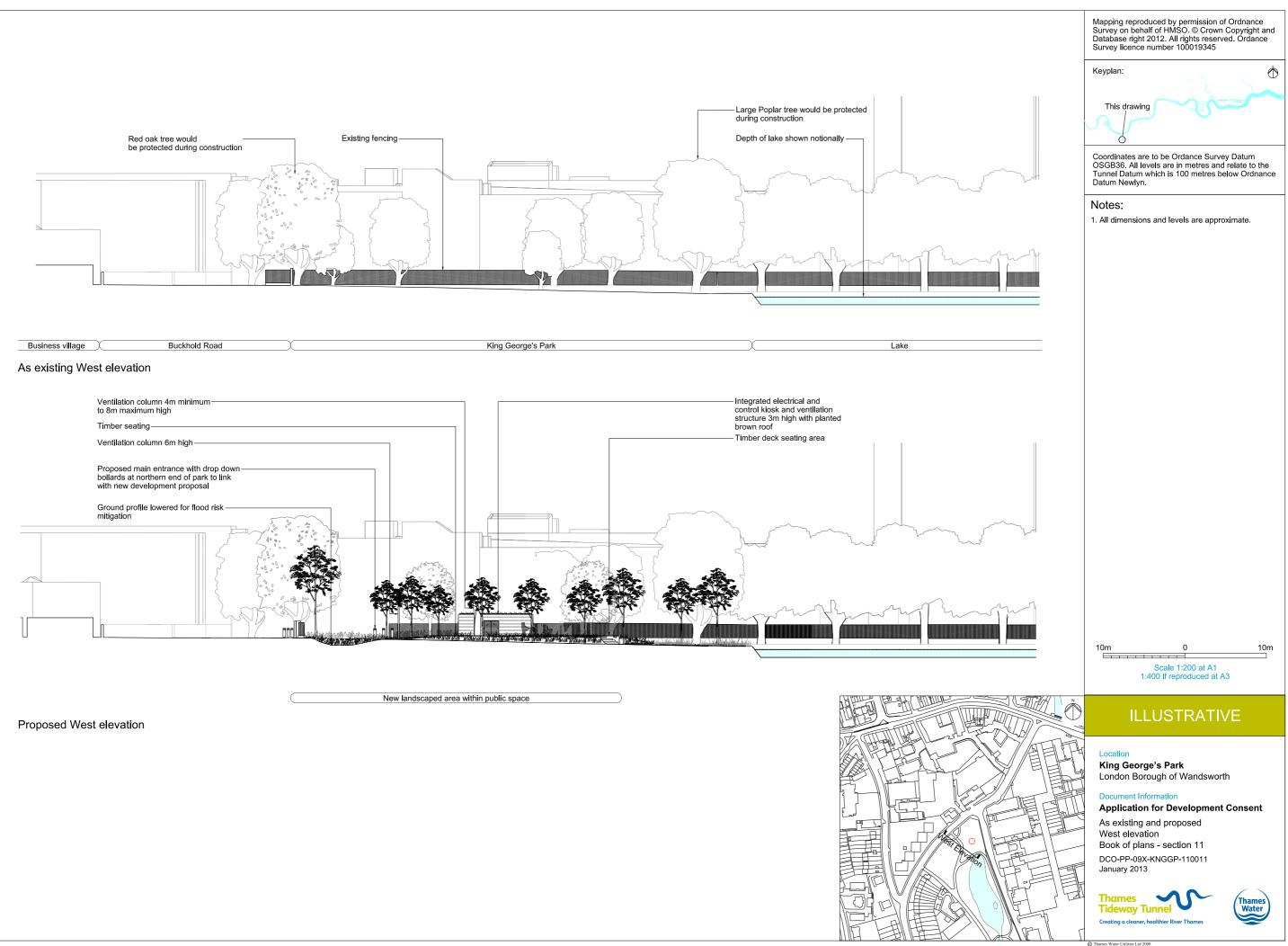


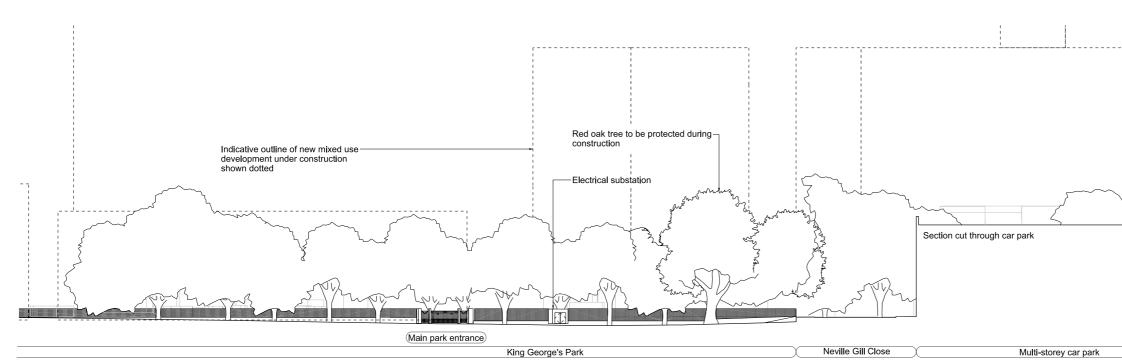
N	Mapping reproduced by permission of Ordnance Survey on behalf of HMSO. © Crown Copyright and Database right 2012. All rights reserved. Ordance Survey licence number 100019345			
	Keyplan:	€.		
		awing		
	OSGB36. A	s are to be Ordance Survey Datum III levels are in metres and relate to the um which is 100 metres below Ordnance /lyn.		
	Key:	Limits of land to be acquired or used		
		(LLAU) Zone within which permanent above ground structures would be located		
		Zone within which required landscaping would be located		
	+ 105.40m	Existing levels (shown in metres above tunnel datum)		
	105.40	Proposed levels (shown in metres above tunnel datum)		
		Consented development footprint (by others)		
	(·) (F)	Existing trees within surveyed area (trunk sizes vary)		
	لريخ	Proposed trees Thames Water access		
	$\bigcirc$	Advanced planting in agreement with the local authority (see notes)		
ber rk				
	10m	0 10m		
~		Scale 1:200 at A1 1:400 if reproduced at A3		
k over retaining structure				
	Save	INDICATIVE for layout of above ground structures which is illustrative		
shrubs	-	e <b>orge's Park</b> Borough of Wandsworth		
		t Information tion for Development Consent		
es in the bove ground o" statement the site works parameter		ape plan plans - section 11 09X-KNGGP-110009		
posed advance planted g tree, it is understood ween removed by LB of ese works due to poor I be retained and no s location.		s Thames y Tunnel Paner, healthier River Thames		
	C Thames Water Utilitie	s 1 ad 2008		



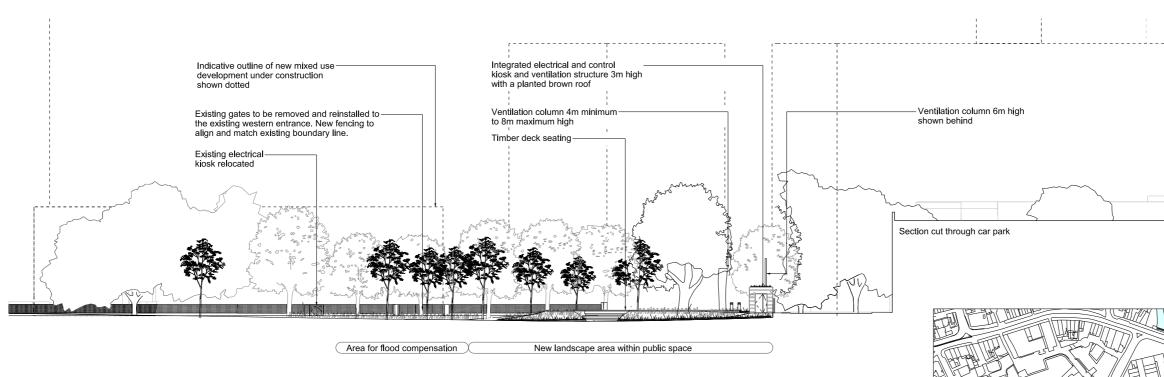


C Thames Water Utilities Ltd 2008



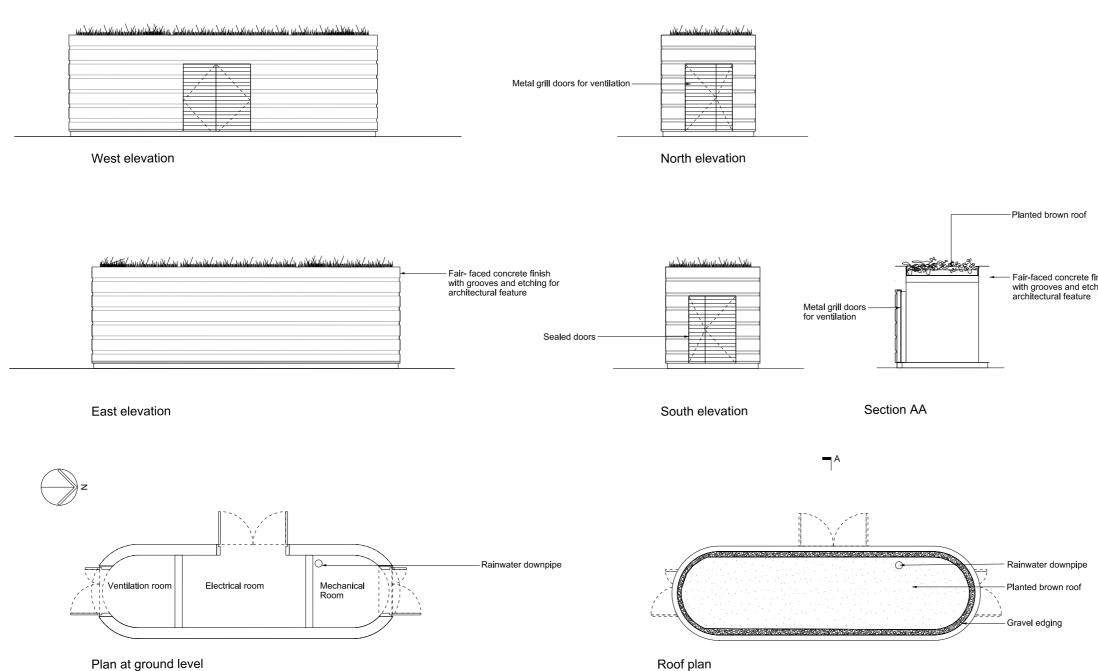


As existing South elevation



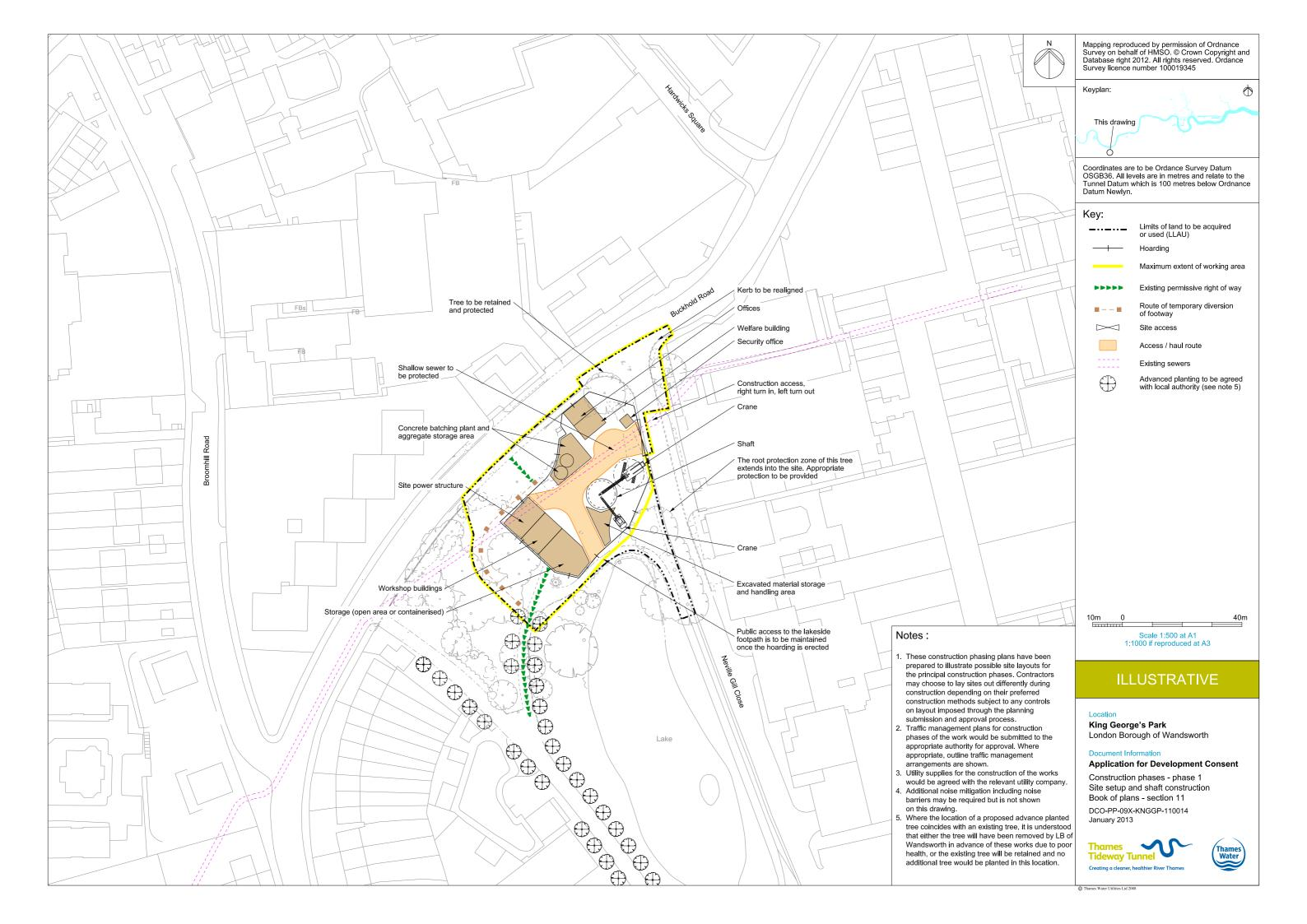
Proposed South elevation

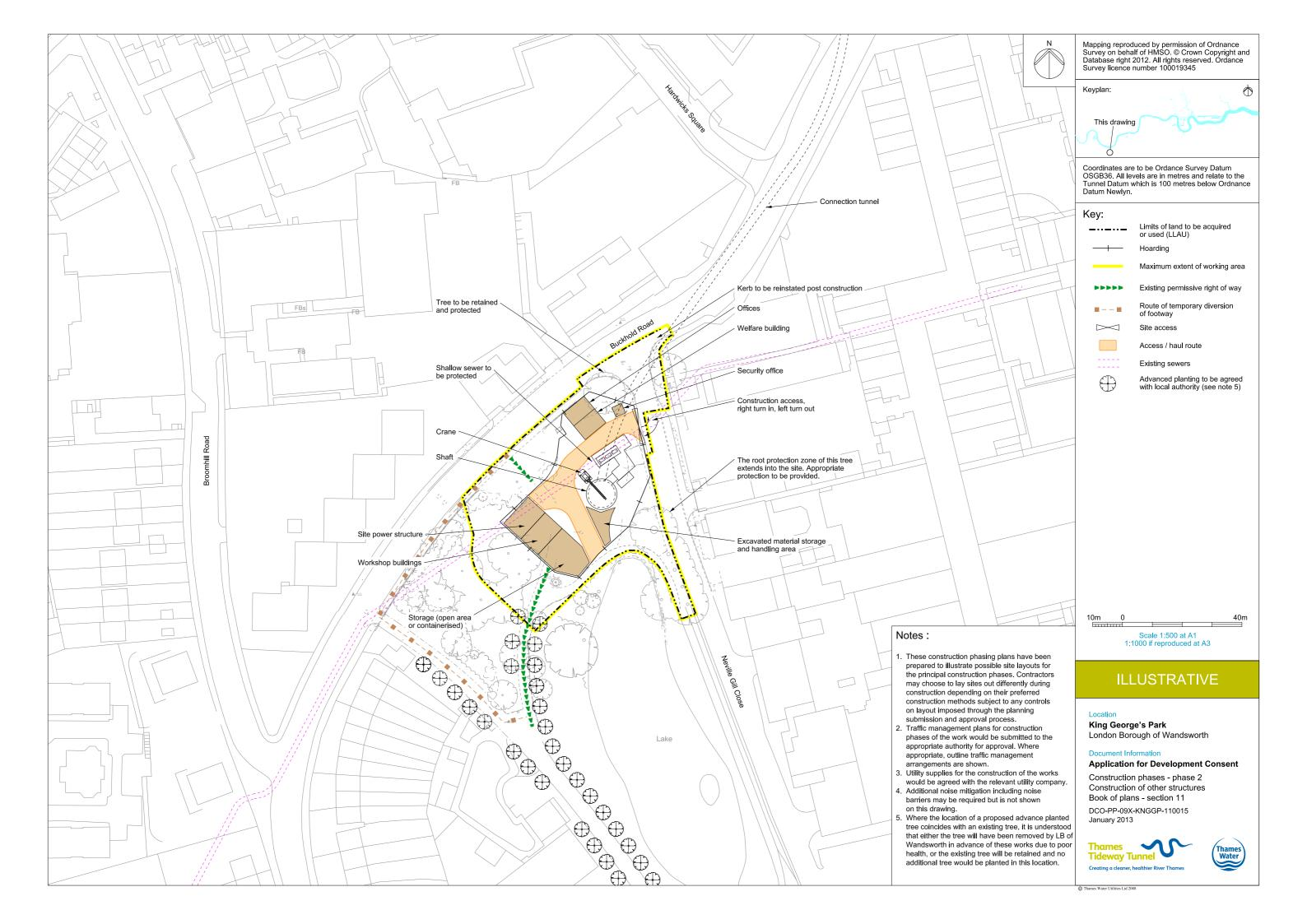




\_\_\_\_\_A

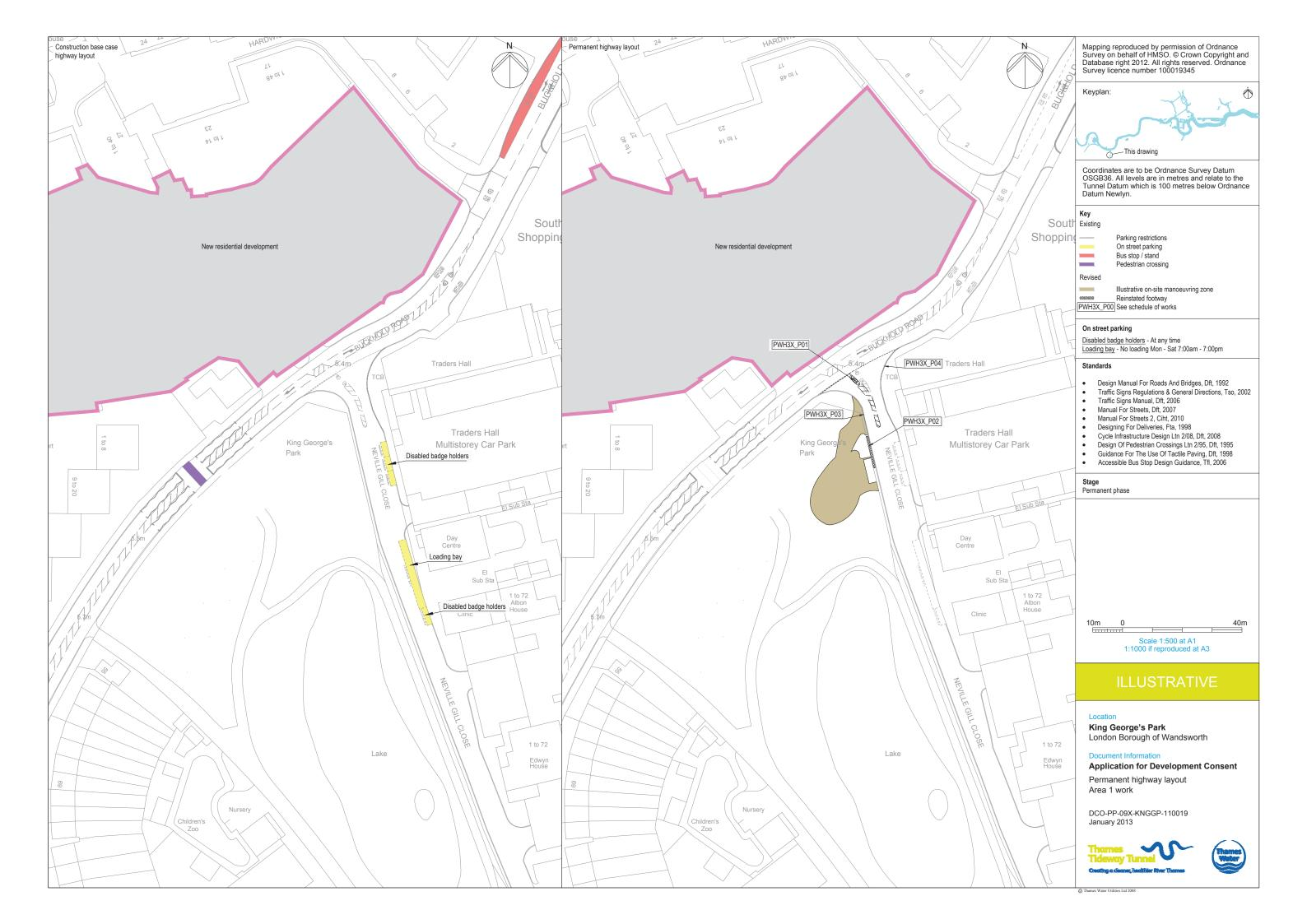
	Mapping reproduced by permission of Ordnance Survey on behalf of HMSO. © Crown Copyright and Database right 2012. All rights reserved. Ordance Survey licence number 100019345
	Keyplan:
	This drawing
	Coordinates are to be Ordance Survey Datum OSGB36. All levels are in metres and relate to the Tunnel Datum which is 100 metres below Ordnance Datum Newlyn.
brown roof	
ed concrete finish oves and etching for ural feature	
downpipe	
rown roof	
ging	1m 0 4m
	Scale 1:50 at A1 1:100 if reproduced at A3
	INDICATIVE
	Location King George's Park London Borough of Wandsworth
	Document Information Application for Development Consent Kiosk design intent
	Book of plans - section 11 DCO-PP-09X-KNGGP-110013 January 2013
	Thames the second secon
	C Thames Water Utilities Ltd 2008







Thames Water Utilities Ltd 2008



### Copyright notice

Copyright © Thames Water Utilities Limited January 2013. All rights reserved.

Any plans, drawings, designs and materials (materials) submitted by Thames Water Utilities Limited (Thames Water) as part of this application for Development Consent to the Planning Inspectorate are protected by copyright. You may only use this material (including making copies of it) in order to (a) inspect those plans, drawings, designs and materials at a more convenient time or place; or (b) to facilitate the exercise of a right to participate in the pre-examination or examination stages of the application which is available under the Planning Act 2008 and related regulations. Use for any other purpose is prohibited and further copies must not be made without the prior written consent of Thames Water.

#### Thames Water Utilities Limited

Clearwater Court, Vastern Road, Reading RG1 8DB

The Thames Water logo and Thames Tideway Tunnel logo are © Thames Water Utilities Limited. All rights reserved.

DCO-DT-000-ZZZZZ-021100

